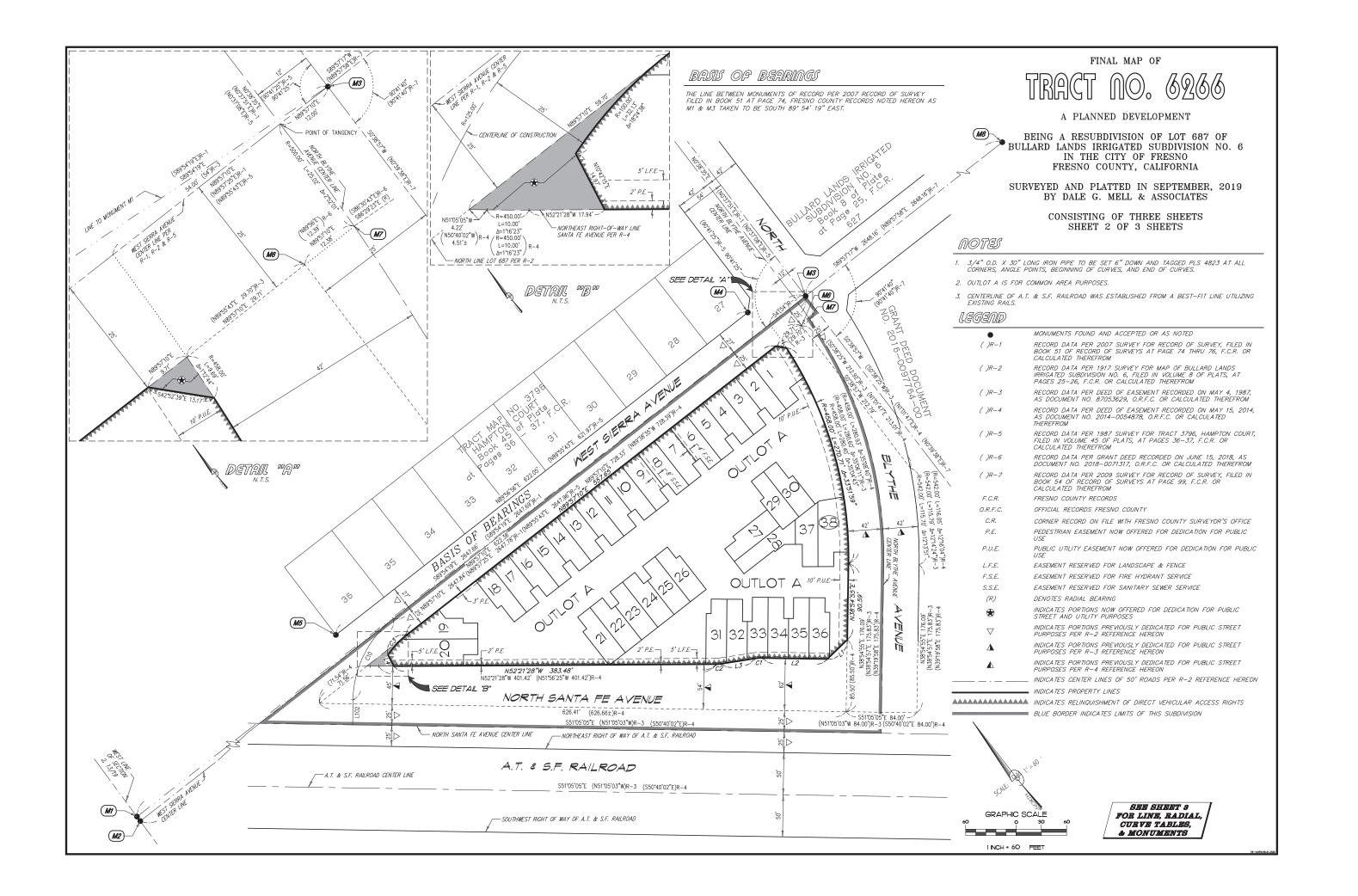
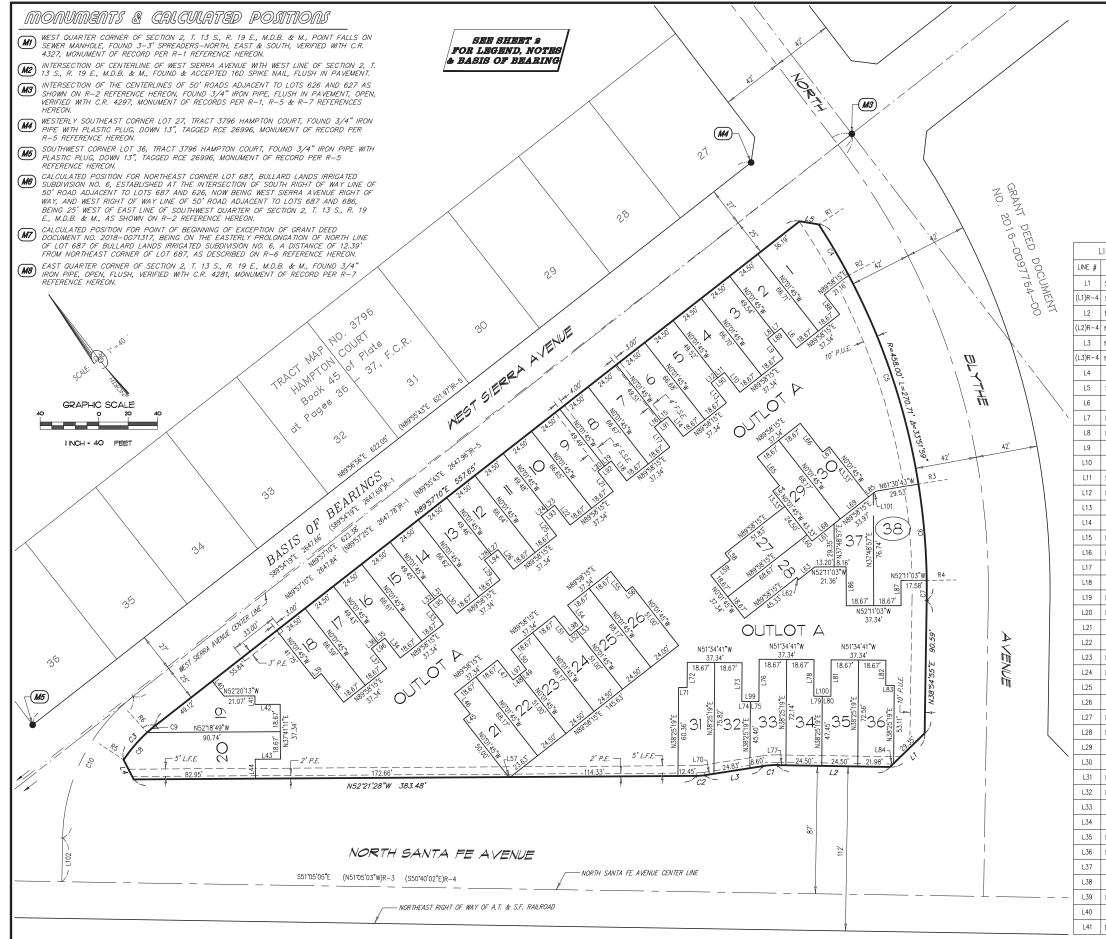
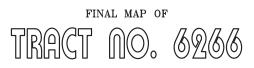
RECORD TITLE INTEREST STRTEMENT THE UNDERSIGNED, BEING ALL PARTIES HAVING ANY RECORD TITLE INTEREST IN THE LAND WITHIN THIS SUBDIVISION, HEREBY CONSENT TO THE PREPARATION AND RECORDATION OF THIS MAP AND OFFER FOR DEDICATION FOR PUBLIC USE THE PARCELS AND EASEMENTS SPECIFIED ON SAID MAP AS INTENDED FOR PUBLIC USE FOR THE PURPOSES SPECIFIED THEREIN. BY: BY: BY:	FINAL MAP OF TRACT MO. 6266 A PLANNED DEVELOPMENT BEING A RESUBDIVISION OF LOT 687 OF BULLARD LANDS IRRIGATED SUBDIVISION NO. 6 IN THE CITY OF FRESNO FRESNO COUNTY, CALIFORNIA SURVEYED AND PLATTED IN SEPTEMBER, 2019 BY DALE G. MELL & ASSOCIATES CONSISTING OF THREE SHEETS SHEET 1 OF 3 SHEETS	STATE OF CALL FORM	SURVEYOR'S STATEMENT THE SURVEY FOR THIS MAP WAS MADE BY ME OR UNDER MY DIRECTION AND IS TRUE AND COMPLETE AS SHOWN. THIS MAP WAS PREPARED BY ME OR UNDER MY DIRECTION, AND IS BASED UPON A FIELD SURVEY IN CONFORMANCE WITH THE REQUIREMENTS OF THE SUBDIVISION MAP ACT AND LOCAL ORDINANCE AT THE REQUEST OF HARMET RIVAR IN SEPTEMBER, 2019. I HEREBY STATE THAT ALL THE MONUMENTS ARE OF THE CHARACTER AND OCCUPY THE POSITIONS INDICATED, OR THAT THEY WILL BE SET IN THOSE POSITIONS ON OR BEFORE ONE YEAR OF THE DATE THIS MAP IS RECORDED, OR ANY TIME EXTENSION APPROVED BY THE CITY ENGINEER. THE MONUMENTS ARE, OR WILL BE, SUFFICIENT TO ENABLE THE SURVEY TO BE RETRACED, AND THAT THIS FINAL MAP SUBSTANTIALLY CONFORMS TO THE CONDITIONALLY APPROVED TENTATIVE MAP. DATE: DATE: DATE: DATE: I HEREBY STATE THAT I HAVE EXAMINED THIS MAP, THAT THE SUBDIVISION SHOWN IS SUBSTANTIALLY THEREBY STATE THAT I HAVE EXAMINED THIS MAP, THAT THE SUBDIVISION SHOWN IS SUBSTANTIALLY THEREBY STATE THAT I HAVE EXAMINED THIS MAP, THAT THE SUBDIVISION SHOWN IS SUBSTANTIALLY THEREBY STATE THAT I HAVE EXAMINED THIS MAP, THAT THE SUBDIVISION SHOWN IS SUBSTANTIALLY THEREBY STATE THAT I HAVE EXAMINED THIS MAP, THAT THE SUBDIVISION SHOWN IS SUBSTANTIALLY THEREBY STATE THAT I HAVE EXAMINED THIS MAP, THAT THE SUBDIVISION SHOWN IS SUBSTANTIALLY THEREBY STATE THAT I LAVE ON THE APPROVED TENTATIVE MAP, AND ANY APPROVED ALTERATIONS AT THE TIME OF APPROVAL OF THE TENTATIVE MAP HAVE BEEN COMPLIED WITH.
MOTTABLY'S ARCHMOUULEDGEMENTS: A NOTARY PUBLIC OR OTHER OFFICER COMPLETING THIS CERTIFICATE VERIFIES ONLY THE IDENTITY OF THE INDIVIDUAL WHO SIGNED THE DOCUMENT TO WHICH THIS CERTIFICATE IS ATTACHED, AND NOT THE TRUTHFULNESS, ACCURACY, OR VALIDITY OF THAT DOCUMENT. STATE OF CALIFORNIA COUNTY OF	UEGRI DESCRIPTION THE LAND DESCRIBED HEREIN IS SITUATED IN THE STATE OF CALIFORNIA, COUNTY OF FRESNO, CITY OF FRESNO, DESCRIBED HANDS IRRIGATED SUBDIVISION NO. 6, IN THE CITY OF FRESNO, COUNTY OF FRESNO, STATE OF CALIFORNIA, ACCORDING TO THE MAP THEREOF RECORDED IN BOOK 8 OF PLATS,		ANDREW J. BENELLI, PE 50022 LICENSE EXPIRES 06-30-2021 CITY ENGINEER CITY SURVEYOR'S STRTEMENT I HEREBY STATE THAT I HAVE EXAMINED THIS MAP AND THAT I AM SATISFIED THAT THE MAP IS TECHNICALLY CORRECT.
ON	PAGE 25, FRESNO COUNTY RECORDS. EXCEPTING THEREFROM ANY PORTION THEREOF LYING SOUTHEASTERLY OF THE FOLLOWING DESCRIBED LINE: BEGINNING AT A POINT ON THE EASTERLY PROLONGATION OF THE NORTH LINE OF SAID LOT 687, SAID POINT BEING NORTH 89' 56' EAST, A DISTANCE OF 12.39 FEET FROM THE NORTHEAST CORNER OF SAID LOT 687, SAID POINT BEING ON A CURVE CONCAVE TO THE NORTHWEST WITH A RADIUS OF 500.00 FEET (A RADIAL THROUGH SAID POINT BEARS SOUTH 86' 30' 43" EAST), SOUTHWESTERLY ALONG SAID CURVE THROUGH A CENTRAL ANGLE OF 35' 25' 47" AND AN ARC LENGTH OF 309.18 FEET TO THE POINT OF TANGENCY, THENCE SOUTH 38' 56' 03" WEST, A DISTANCE OF 175.08 FEET TO A POINT ON THE SOUTHWESTERLY LINE OF SAID LOT 687, SAID POINT BEING THE TERMINUS OF SAID LINE.		BY:
NAME:	 SAID LAND LIES WITHIN THE FRESNO METROPOLITAN FLOOD CONTROL DISTRICT AND IS SUBJECT TO DRAINAGE FEES AND/OR REQUIREMENTS TO CONSTRUCT PLANNED LOCAL DRAINAGE FACILITIES, AS DISCLOSED BY INSTRUMENT, ENTITLED: RESOLUTION NO. 1816 - THE BOARD OF DIRECTORS OF THE FRESNO METROPOLITAN FLOOD CONTROL DISTRICT, RECORDED JULY 31, 1995 AS SERIES NUMBER 95092128, OFFICIAL RECORDS FRESNO COUNTY. REFERENCE IS MADE TO SAID DOCUMENT FOR FULL PARTICULARS. MATTERS AS CONTAINED OR REFERRED TO IN AN INSTRUMENT, ENTITLED: STATEMENT OF COVEMANTS AFFECTING LAND DEVELOPMENT AND ANNEXATION TO THE CITY OF FRESNO, RECORDED APRIL 2, 1979, IN BOOK 7253 AT PAGE 335 AS SERIAL NUMBER 38001, OFFICIAL RECORDS FRESNO COUNTY. REFERENCE IS MADE TO SAID DOCUMENT FOR FULL PARTICULARS. 		
I CERTIFY UNDER PENALTY OF PERJURY UNDER THE LAWS OF THE STATE OF CALIFORNIA THAT THE FOREGOING PARAGRAPH IS TRUE AND CORRECT. WITNESS MY HAND. NAME:			DOCUMENT NO.







A PLANNED DEVELOPMENT

BEING A RESUBDIVISION OF LOT 687 OF BULLARD LANDS IRRIGATED SUBDIVISION NO. 6 IN THE CITY OF FRESNO FRESNO COUNTY, CALIFORNIA

SURVEYED AND PLATTED IN SEPTEMBER, 2019 BY DALE G. MELL & ASSOCIATES

CONSISTING OF THREE SHEETS SHEET 3 OF 3 SHEETS

1	INE TABL	E TABLE LINE TABLE LINE					INE TAB	IF	7		
¥	BEARING	LENGTH	Ш	INE #	BEARING	LENGTH		LINE #	BEARING	LENGT	-
	S83*54'55"W	32.89'	-	″ L42	S5218'49"E	17.17'	ł	" L86	N37*48'57"E	_	-
4	S8419'58"W	32.89'	-	L43	S5218'49"E	17.17'		L87	N37*48'57"		-
	N51'05'05"W	76.74'		L44	N37*39'47"E	13.25'	ł	L88	N0'01'45"W	-	-
4	N50'40'02"W	76.74'		L45	N89*58'15"E	5.83'	İ	L89	S89*58'15"V	/ 11.66	
	N60'54'25"W	39.63'		L46	N0'03'26"W	17.50'	Ì	L90	S89*58'15"V	/ 11.66	
4	N60'29'22"W	39.63'		L47	N0*01'45"W	17.17'	Ì	L91	S89*58'15"V	/ 11.66	-
	N10°42'15"E	14.97'		L48	N89*58'15"E	5.83'	Ī	L92	S89*58'15"V	/ 11.66	
	S42*52'39"E	13.17'		L49	N89*58'15"E	5.83'	Ī	L93	S89*58'15"V	/ 11.66	
	S0'01'45"E	17.17'		L50	N0*01'45"W	17.17'	ĺ	L94	S89*58'15"V	/ 11.66	
	N89*58'15"E	5.83'		L51	N0*01'45"W	17.17'	ĺ	L95	S89*58'15"V	/ 11.66	
	N89'58'15"E	5.83'		L52	N89*58'15"E	5.83'	ĺ	L96	S89*58'15"V	/ 11.66	
	N0'01'45"W	17.17'		L53	N89'58'15"E	5.83'	ĺ	L97	S89*58'15"V	/ 11.66	
	N0°01'45"W	17.17'		L54	N0*01'45"W	17.17'	ĺ	L98	S89*58'15"V	/ 11.66	
	S89*58'15"W	5.83'		L55	N0*01'45"W	17.17'	ĺ	L99	N51'34'41"V	/ 11.66'	
	N89*58'15"E	5.83'		L56	N89*58'15"E	5.33'	ĺ	L100	N51'34'41"V	11.66	
	N0°01'45"W	17.17'		L57	N52*21'28"W	1.09'	ĺ	L101	N89'58'15"E	2.10'	
	N0'01'45"W	17.17'		L58	N0*01'45"W	5.83'		L102	S38*54'55"V	29.78	,
	N89'58'15"E	5.83'		L59	N89*58'15"E	16.83'	ſ				_
	N89*58'15"E	5.83'		L60	N0*01'45"W	5.50'		RADI.	AL LINE	TABLE	
	N0'01'45"W	17.17'		L61	N89*58'15"E	19.10'		LINE #	DIRE	CTION	
	N0'01'45"W	17.17'		L62	N0*01'45"W	1.91'		R1	S84*5	7'03"E	
	N89'58'15"E	5.83'		L63	N89*58'15"E	14.00'		R2	S79*5	4'48"E	
	N89'58'15"E	5.83'		L64	N89*58'15"E	5.83'		R3	R3 S61*03		
	N0°01'45"W	17.17'		L65	N0*01'45"W	24.83'		R4 S52*48		8'18"E	
	N0°01'45"W	17.17'		L66	N0°01'45"W	24.83'		R5 N18*27		7'28"W	
	N89'58'15"E	5.83'		L67	N89*58'15"E	5.83'		R6 N417'0		7'01"W	
	N89'58'15"E	5.83'		L68	N89*58'15"E	24.50'	ſ				
	N0°01'45"W	17.17'		L69	N89*58'15"E	24.50'		CURVE 1		TABLE	
	N0'01'45"W	17.17'		L70	S60'54'25"E	6.20'		CURVE #	¥ RADIUS	LENGTH	DELTA
	N89*58'15"E	5.83'		L71	S51*34'41"E	5.83'		C1	60.00'	10.29'	9*49'20"
	N89*58'15"E	5.83'		L72	N38*25'19"E	17.17'		(C1)R-4	60.00'	10.29'	9*49'20"
	N0'01'45"W	17.17'	_	L73	N38*25'19"E	26.39'		C2	40.00'	5.97'	8*32'57"
	N0'01'45"W	17.17'		L74	S51*34'41"E	5.83'		(C2)R-4		5.97'	8*32'57"
	N89'58'15"E	5.83'	_	L75	S51'34'41"E	5.83'		C3	100.00'	32.13'	18*24'38"
_	N89'58'15"E	5.83'	-	L76	N38"25'19"E	28.87'		C4	458.00'	40.27'	5'02'15"
_	N0'01'45"W	17.17'	_	L77	S51*05'05"E	5.76'		C5	458.00'	150.76'	18'51'37"
_	N0'01'45"W	17.17'	-	L78	N38'25'19"E	24.91'		C6	458.00'	65.93'	8'14'54"
	N89'58'15"E	5.83'	-	L79	S51'34'41"E	5.83'		C7	458.00'	13.75'	1*43'13"
_	N89'58'15"E	5.83'	-	L80	S51'34'41"E	5.83'		C8	100.00'	24.74'	14'10'27"
	N0'01'45"W	17.17'	-	L81	N38*25'19"E	24.91'		C9	100.00'	7.39'	4"14'11"
	N0*01'45"W	24.83'	-	L82	N38*25'19"E	17.17'	l	C10	125.00'	111.35'	51'02'15"
_	N89'58'15"E	5.83'		L83	S51'34'41"E	5.83'					
_	N0'01'45"W	13.03'	-	L84	S83'54'55"W	3.54'					
	N37*39'47"E	5.83'		L85	N89*58'15"E	6.17'					18-124FM 09.21.2020
-							-				