

INTRODUCTION

active transportation plan

- The Active Transportation Plan is a comprehensive guide outlining the vision for active transportation in the City
- Strives to improve the accessibility and connectivity of the bicycle and pedestrian network for all residents



INTRODUCTION

purpose of the active transportation plan

- Update 2010 Bicycle, Pedestrian & Trails Master Plan
- Provide guidance and prioritization for the development of bicycle and pedestrian networks to better connect people to their destinations
- Meet funding requirements



INTRODUCTION

items of discussion

- Project Background and Goals
- Community Outreach & Participation
- Pedestrian and Bicycle Networks
- Plan Implementation
- General Plan Amendment & Environmental Assessment





DEVELOPING THE ACTIVE TRANSPORTATION PLAN



FEHR & PEERS

PROJECT **GOALS**

objectives for active transportation plan

- Equitably improve safety and perceived safety of walking and bicycling
- Increase walking and bicycling trips by creating user-friendly facilities
- Improve geographic equity of access to walking and bicycling facilities
- >> Fill key gaps in walking & bicycling network



PLAN **DEVELOPMENT**

planning process

Gather Existing
Data and Conduct
Initial Outreach

March – May

Develop
Draft Bike &
Walk Network

June – August

Develop Draft Active Transp. Plan

September-October Final Plan for Public Hearing & Adoption

November – December







Community & Stakeholder Outreach







FEHR PEERS

hearing from the community

- Stakeholder Meetings:
 - Apr 2016: Develop goals
 - July 2016: Feedback on draft networks
 - Oct 2016: Feedback on draft plan
- Public Workshops
 - May 2016: Desires for the plan
 - Aug 2016: Feedback on draft networks

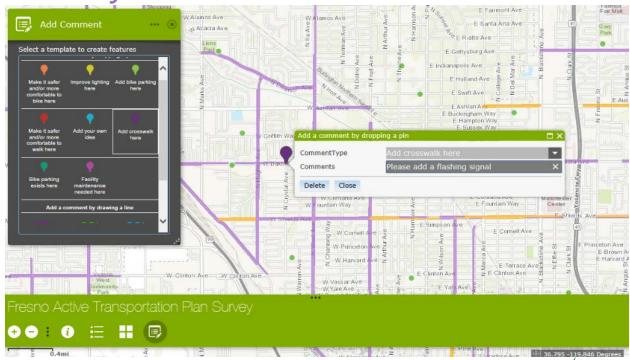






hearing_{from the} community

Online Map Survey





Summary of community input

- Add facilities to major streets/complete planned network
- Add protected bike lanes
- Improve lighting
- Disparities between North & South Fresno
- Maintenance Issues



Summary of community input

- Concerns with loose dogs
- Improve narrow sidewalks
- Make it safer to cross streets, especially near schools
- Add bicycle parking
- Add landscaping



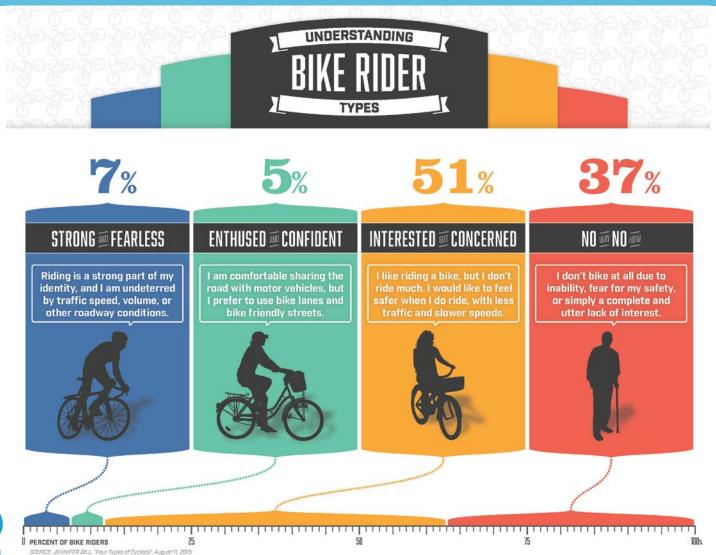


BICYCLE NETWORK



FEHR PEERS

BICYCLE **USERS**





BICYCLE FACILITIES

Class III



Class II Buffered



Class IV





Least Separation

➤ Most Separation



PLAN City of active transporta

bicycle build out network

Туре	Existing	Proposed	Total
Class I Bike Paths	38	166	204
Class II Bike Lanes	431	691	1,122
Class III Bike Routes	22	69	91
Class IV Separated Bikeways	0	21	21
Total miles	491	947	1,438



bicycle priority network

- >> Focus on connecting city & key destinations
- Create a backbone network of lower-stress facilities that attract more bicycle riders



PLANNED bicycl City of FRESNO active transportation plan



WALKING NETWORK

FRESH

FEHR PEERS

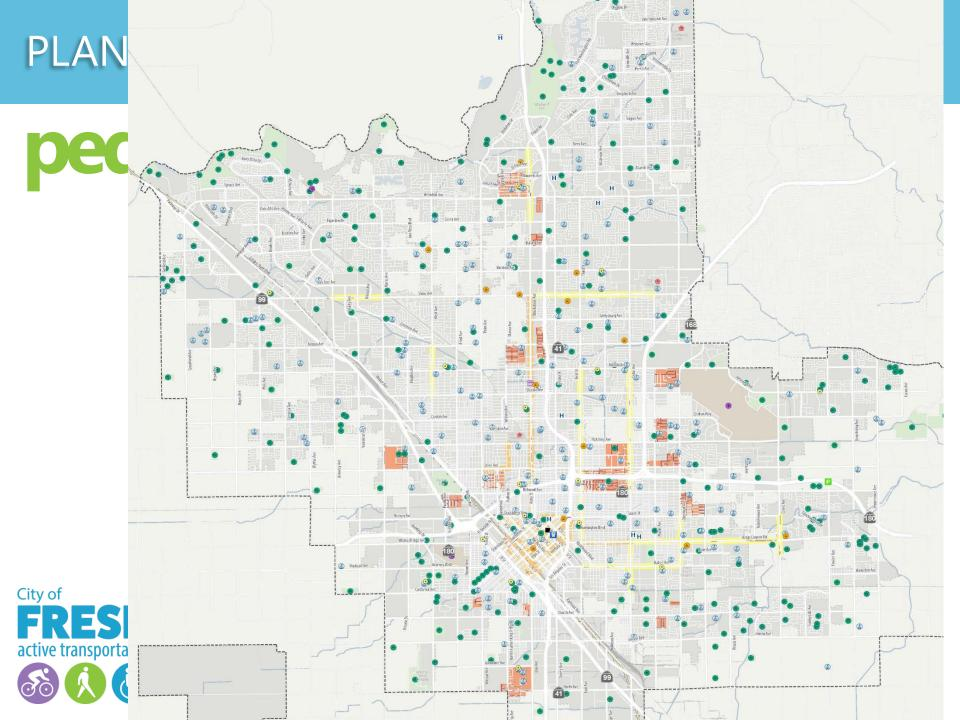
developing the pedestrian network

Identify missing sidewalks & pedestrian needs based on input from public workshops and

online map survey

Prioritize areas for pedestrian infrastructure improvements





pedestrian improvements



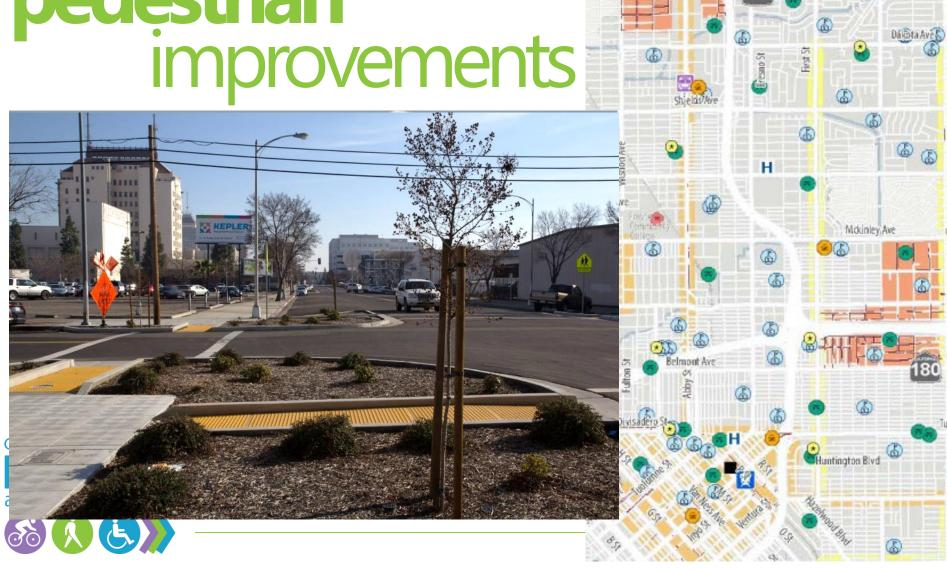




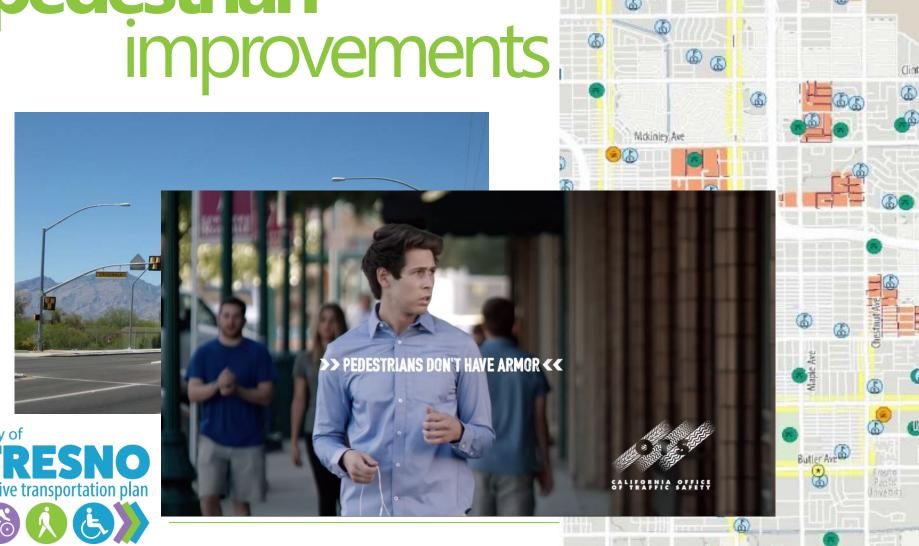




pedestrian improvements



pedestrian







PLAN IMPLEMENTATION

FRESH (%)

FEHR PEERS

PLAN IMPLEMENTATION

implementing the planned networks

- Priority is the priority networks
- Specific active transportation projects, such as Midtown Trail
- As part of development on adjacent properties through development code & city standards
- In conjunction with maintenance and roadway projects



PLAN IMPLEMENTATION

estimating the COSt

"Planning-level" cost estimate; not necessarily direct cost to City as some may be constructed by development

Type	High Priority	Medium Priority	Low Priority	Total
Bikeways (incl. trails)	\$89.8 million	\$264 million	\$602 million	\$955.8 M
Sidewalks	\$24.9 million	\$94 million	\$247 million	\$365.9 M
Total	\$114.7 M	\$358 M	\$849 M	\$1,321.7 M



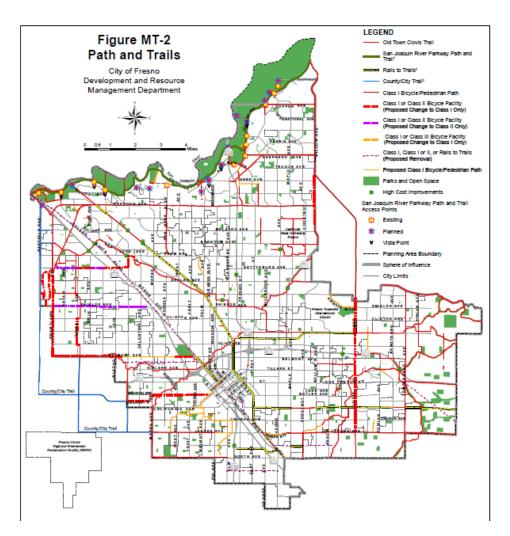


GENERAL PLAN AMENDMENT & ENVIRONMENTAL CLEARANCE

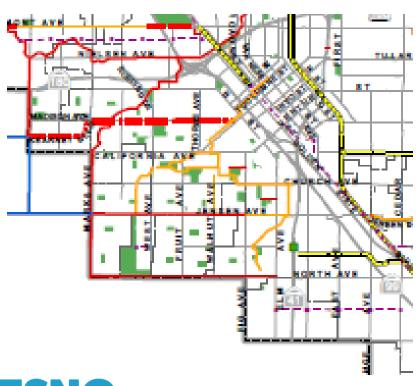


FEHR & PEERS









LEGEND

- Old Town Clovis Trail
- San Joaquin River Parkway Path and
- Rails to Trails³
- County/City Trail³
- Class | Bicycle/Pedestrian Path
- Class I or Class II Bicycle Facility (Proposed Change to Class I Only
- Class I or Class II Bicycle Facility (Proposed Change to Class II Only
- Class I or Class II Bicycle Facility (Proposed Change to Class I Only)
- .--.- Class I, Class I or II, or Rails to Trails (Proposed Removal)
- Proposed Class | Bicycle/Pedestrian Path
- Parks and Open Space
- High Cost Improvements



City of

public comment A-15-016

- Council District Project Review Committees
 - Districts 2 and 4: Recommended approval
 - District 3: Reviewed
 - Tower /Fulton Districts: Recommended Approval
 - Districts 1, 5, and 6: Lacked quorum, but informally supportive
- Airport Land Use Commission made finding of consistency



environmental analysis

- Mitigated Negative Declaration was prepared for the project.
- Project specific mitigation measures apply to:
 - Any sites with hazardous materials
 - Protecting the operation and maintenance of canals



staff recommendation

- ➤ ADOPT Environmental Assessment No. A-16-015 a Mitigated Negative Declaration dated November 17, 2016;
- RESOLUTION Adopting the Active Transportation Plan and Approving Plan Amendment Application No. A-16-015, to amend the Fresno General Plan Map (Figure MT-2: Paths and Trails) and related text, as described in Exhibit B;



NEXT **STEPS**

what's next?

- Coordinate with Parks Master Plan
- Pursue grant funding for ATP projects on priority network
- Update plan every five years



THANK YOU



QUESTIONS?



FEHR & PEERS

