Attachment B Housing Element Amendment March 2017 Public Review Draft



FRESNO General Plan 2015-2023 Housing Element

AMENDMENT PUBLIC REVIEW DRAFT-REVISED MARCH 2017 REDLINE

Development and Resource Management Department





Table of Contents

Chapter One – Introduction	1-1
Community Context	
State Housing Element Law and Intent	
Scope and Content of the Housing Element	
Relationship to Other General Plan Elements	
Public Participation	
Chapter Two – Housing Needs, Population, Household and Unit	Characteristics,
and Regional Housing Needs Evaluation	2-1
Population Characteristics	2-2
Household Characteristics	
Special Housing Needs	
Housing Characteristics	
Chapter Three – Land For Housing	
Introduction	
Residential Land Inventory	
Residential Sites by Development Area	
No Net Loss Provision	
Environmental Constraints	
Infrastructure Constraints	
Financial Resources	
Administrative Resources	
Energy Conservation Opportunities	
Chapter Four – Constraints to Housing Production	4-1
Market Constraints	
Governmental Constraints	
Conservation of At-Risk Housing	
	4-23
Chapter Five – 2008-2013 Program Accomplishments	5-1
Chapter Six – Housing Plan	6-1
Housing Plan	6-1
Objectives, Polices, and Programs	
Quantified Objectives	

Appendix A: Outreach Materials Appendix B: Sites Inventory Tables

Chapter One – Introduction

The Housing Element provides the City of Fresno with a coordinated and comprehensive strategy for promoting the production of safe, decent, and affordable housing for all community residents. The City of Fresnoc Housing Element specifically intends to:

- Provide direction for future planning programs to ensure that sufficient consideration is given to housing goals and policies;
- Establish and portray community goals and policies relative to housing through the identification of existing, stated, and implicit goals, and the identification of housing needs and problems; and
- Establish and identify programs intended to implement and attain the community's goals and policies, taking into consideration the feasibility of those programs, and act as a meaningful guide to decision-makers considering housing-related issues.



Cedar Courts, completed in 2015

The primary focus of the Housing Element goals, policies, and programs will be limited to the city of Fresno and the areas annexed into the city within this Housing Element plan period. Other jurisdictions within the Fresno Clovis Metropolitan Area (FCMA), City of Clovis, and County of Fresno will be responsible for housing program development and implementation within their respective jurisdictions.

Revisions contained in this Housing Element Amendment are indicated by redline text (for changes made to the adopted April 2016 Housing Element Amendment) and by redline text with yellow highlighting (for additional revisions made in March 2017).

Community Context¹

The city of Fresno, located in the Central Valley, covers an area of 113 square miles. Most of the land uses surrounding the city are rural residential and agricultural in nature, although the city of Clovis is adjacent to the northeast edge of Fresno. With a 2010 population of 495,000, Fresno is the largest city in Fresno County and fifth largest in California.

Fresno was founded by the Central Pacific Railroad Company in 1872. In 1875, the Central California Colony was established south of Fresno and set the model for a system of development that was used throughout the San Joaquin Valley. Tracts of land were subdivided into 20- to 40-acre parcels, irrigated from a system of canals and often landscaped with boulevards of palms, eucalyptus or other drought-tolerant trees. By 1903, 48 separate colonies or tracts in Fresno County drew farmers and their families from Scandinavia and from across the United States.

Fresno became the county seat in 1874 and incorporated in 1885. By 1890, the population was over 10,000. The first streetcars were introduced in 1892, and streetcar suburbs soon followed. Unlike the early 1890s, when it was estimated that roughly 40 percent of the city population lived southwest of Downtown, the dominant development pattern in the post-WWII era has been to extend to the north and to a lesser degree to the east. This development was partially spurred by the extended streetcar system, the rise of the automobile, relatively cheap and abundant supply of land, evolving retail trends, and federal programs that enabled people to purchase single-family homes. In 1957, a California Department of Highways plan called for construction of State Routes 99, 41, and 180 to form a freeway loop around Downtown, redirecting traffic around the city core rather than through it. The construction of the freeway loop system has had a devastating impact on the Downtown and its surrounding neighborhoods. Formerly unified neighborhoods were cut in two by freeways without surface crossings. Facilitated by the freeways, development continued to stretch onto inexpensive land to the north and east, aiding the flight of people and businesses away from the center of the city.

¹ Sources: City of Fresno General Plan and City of Fresno Website : www.fresno.gov/Government/DepartmentDirectory/DARM/HistoricPreservation/History.htm

Residential uses are the predominant land use in the city. Although agricultural uses continue to dominate much of the regional landscape, only 11 percent of the Planning Area (city limits plus sphere of influence) contains agriculture. The majority of the existing agriculture within the Planning Area is located in the southeast. The Fresno General Plan (adopted in 2014) emphasizes infill development and a revitalized central core area as the primary activity center for Fresno and the region by locating substantial growth in the Downtown, and along the corridors leading to the Downtown. The General Plan allows for greater densities for infill and revitalization along major corridors and in Activity Centers, to support greater use of transit in Fresno.

State Housing Element Law and Intent

The California Legislature has identified the attainment of a decent home and suitable living environment for every Californian as the States main housing goal. Recognizing the important part that local planning programs play in pursuit of this goal, the Legislature has mandated that all cities and counties prepare a Housing Element as part of their comprehensive general plans. The Housing Element, a mandatory general plan element, identifies ways in which the housing needs of existing and future residents can be met. State law requires that all cities adopt a housing element and describe in detail the necessary contents of the housing element. This Housing Element responds to those requirements, and responds specifically to conditions and policy directives unique to Fresno.

Section 65581 of the California Government Code reflects the legislative intent for mandating that each city and county prepare a housing element to:

- a. assure that counties and cities recognize their responsibilities in contributing to the attainment of the State housing goal;
- b. assure that counties and cities will prepare and implement housing elements which, along with federal and State programs, will move toward attainment of the state housing goals;
- c. recognize that each locality is best capable of determining what efforts are required by it to contribute to the attainment of the State housing goal, provided such a determination is compatible with the State housing goal and regional housing needs; and
- d. ensure that each local government cooperates with other local governments in order to address regional housing needs.

Scope and Content of the Housing Element

This Housing Element covers the planning period of December 31, 2015 to December 31, 2023 and identifies strategies and programs to: 1) encourage the development of a variety of housing opportunities; 2) provide housing opportunities for persons of lower

and moderate incomes; 3) address the quality of the existing housing stock in Fresno; 4) minimize governmental constraints; and 5) promote equal housing opportunities for all residents.

Toward these ends, this Housing Element consists of:

- An introduction of the scope and purpose of the Housing Element
- An analysis of the city demographic and housing characteristics and trends including an analysis of existing and projected housing needs per the requirements of California Government Code Section 65583
- A review of potential market, governmental, and environmental constraints to meet the city identified housing needs
- An evaluation of land, administrative, and financial resources available to address the housing goals
- A review of past accomplishments under the previous Housing Element
- A Housing Plan that includes housing goals, policies, and programs

Relationship to Other General Plan Elements

The Fresno General Plan consists of the following elements:

- Economic Development and Fiscal Sustainability
- Urban Form, Land Use and Design
- Mobility and Transportation
- Parks, Open Space and Schools
- Public Utilities and Services
- Resource Conservation
- Historic Resources
- Noise and Safety
- Healthy Communities
- Housing Element Consistency
- Implementation

When any element of the General Plan is amended, the City will review the Housing Element and if necessary, prepare an amendment to ensure continued consistency among elements. State law requires that the Safety and Conservation Elements include an analysis and policies regarding flood hazard and management information upon revisions to the Housing Element. The City adopted a comprehensive General Plan update in December, 2014. Information on flood hazard and management is up to date. Moving forward, the City will ensure compliance with this requirement by reviewing its Safety and Conservation Elements upon future Housing Element revisions.

The Housing Element contains policies and programs that are consistent with policy directives in all other General Plan elements. Hazards, the natural environment, and infrastructure considerations discussed in detail in the General Plan relate specifically in the context of potential constraints to future residential development. Development

policies contained in the Urban Form, Land Use and Design Element- which establishes the location, type, density, and distribution of local land uses, including housing- relate most directly to the Housing Element. The policies and priorities of the Housing Element and the Urban Form, Land Use and Design Element have been carefully balanced to maintain internal consistency.

The Fresno General Plan emphasizes increased land use intensity and mixed-use development at densities that will support greater use of transit in Fresno. The General Plan lays out the strategy to meet this challenge by directing growth to emerging mixed-use neighborhoods strategically located to provide opportunities for housing, jobs, transit, and amenities in cohesive districts. By integrating the housing strategies in place to reduce housing costs, minimize environmental impacts, and enhance the quality of life. The establishment of mixed land uses in the Urban Form, Land Use and Design Element and implementing development standards in the 2015/2016 comprehensive update of the Fresno Development Code are key tools for implementing General Plan goals.

Public Participation

In 2015, the City implemented a bilingual community outreach program to receive feedback during the drafting of the Housing Element. The outreach program included nine community workshops held in locations throughout the city. A summary of the community outreach process and results is included in Appendix A.

Community Workshops

To obtain public input at the initial stages of the Housing Element update, nine community workshops were held at the dates, times, and locations indicated:

- Workshop #1 (October 19, 2015, 6:30 P.M.): Cooper Middle School Cafeteria, 2277 W. Belaire Way
- Workshop #2 (October 20, 2015, 6:30 P.M.): Teague Elementary School Cafeteria, 725 N. Polk Avenue
- Workshop #3 (October 21, 2015, 6:30 P.M.): Center for New Americans Training Room, 4879 E. Kings Canyon
- Workshop #4 (October 26, 2015, 6:30 P.M): Duncan Polytechnical High School Cafeteria, 4330 E. Garland Avenue
- Workshop #5 (October 27, 2015, 6:30 P.M.): Ahwahnee Middle School Cafeteria, 1127 E. Escalon Avenue
- Workshop #6 (October 28, 2015, 6:30 P.M.): Mayfair Elementary School Cafeteria, 3305 E. Home Avenue
- Workshop #7 (October 29, 2015 at 6:30 P.M.): Figarden Elementary School, 6235 North Brawley Avenue
- Workshop #8 (November 2, 2015, 6:30 P.M.): Edison High School Cafeteria, 540
 E. California Avenue

 Workshop #9 (November 3, 2015, 6:30 P.M.): Fancher Creek Elementary School Cafeteria, 5948 E. Tulare Avenue



Participants at Meeting #6 at Mayfair Elementary

At least one meeting was held in each Council District to provide access to all areas of the city, and an additional meeting was held at the Center for New Americans specifically to engage the Hmong community. With the exception of this meeting, which was held at a community center, all of the meetings were held at elementary, middle, and high schools in HUD-designated low-income census tract areas.

All workshops were held in English with simultaneous Spanish translation provided, with the exception of Workshop #3, where simultaneous Hmong translation was provided. Spanish and Hmong interpreters were present at all nine workshops. Agendas and comment cards were provided in multiple languages. Refreshments and childrence activities were provided at all workshops to encourage participation by residents.



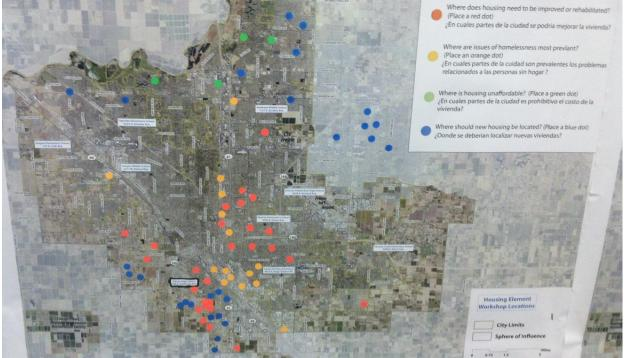
Attendees at Meeting #9 at Fancher Creek Elementary

Publicity

The City established a website page focused on the Housing Element update, including a summary of the process and workshop agenda, schedule, and presentation in English, Spanish, and Hmong. A flyer with trilingual (English-Spanish-Hmong) information about the community workshops was also distributed via email to over 500 residents, housing advocates, community organizations, and members of local commissions and City Council. Also, printed copies were provided to all students at schools where the workshops were held. The workshop schedule was emailed in mid-October, 2015, and reminder emails were provided on three later dates.

Trilingual (English-Spanish-Hmong) display advertisements for the workshops were also included in the *Fresno Bee* weekday and Sunday editions announcing the Housing Element update process and schedule and providing contact information to obtain more information. At each community workshop, participants were welcomed and introduced to the Housing Element through an informative PowerPoint presentation. Following the presentation, participants were asked to place a colored dot on a map of the City of Fresno answer to the following questions:

- Where does housing need to be improved or rehabilitated?
- Where are issues of homelessness most prevalent?
- Where is housing unaffordable?
- Where should new housing go?



Example of completed "dot exercise" from one of the nine community workshops

Following the % dot exercise, + City staff and consultants led participants in a facilitated discussion. Approximately 140 comments and questions were received (see Appendix

A for listing of comments). The following are key findings and themes from the workshops, as well as a response indicating how and where the concern is addressed in the Housing Element.

- Fresno needs more diverse housing types in closer proximity to one another, including % high end+ housing in some neighborhoods and modest/affordable housing in other neighborhoods, to provide choices in all neighborhoods.
 - Response: The General Plan and Development Code establish land use policy for Fresno focused on revitalizing existing neighborhoods, incentivizing infill development, and creating complete neighborhoods, among others. The Housing Element sites inventory shows that the distribution of residential sites at various densities is fairly evenly distributed throughout the city. See Chapter 3 and Tables 3-7 and Figures 3-1, 3-2 and 3-3 for more information about the geographic distribution and density of the sites inventory. The sites inventory, in combination with the programs proposed in Chapter 6, are designed to help the City provide more housing choice in all areas of Fresno.
- Fresno should focus resources on older neighborhoods to address abandoned homes and related crime, illegal dumping, and poorly maintained rental properties.
 - Response: See Chapter 6, Program 19. Comprehensive Code Enforcement, Program 21 - Housing Rehabilitation, and Program 24 - Enhanced Police Service to High Crime Neighborhoods.
- Homelessness is perceived as a continuing problem that is geographically spreading to all areas of the city.

Response: See Chapter 6, Program 9 . Homeless Assistance. The MAP program and other City programs have been established to address this issue.

- More affordable housing is needed.
 - Response: See Chapter 6, Program 5. Housing Funding Sources; Program 6. Strengthening Partnerships with Affordable Housing Developers; Program 7. Special Needs Housing; Program 8. Home Buyer Assistance; and Program 9: Homeless Assistance.
- Housing access is limited when the only option to apply for housing or a related benefit is via computer since not everyone has access to a computer or is computer literate.
 - Response: See Chapter 6, Program 25 . Fair Housing Services

Public Meetings with the Council, Commissions and Committees

During the Draft Housing Element public review period, which was January 7, 2016 through February 29, 2016, additional workshops/study sessions were held as described below.

City Council	January 14, 2016
Housing and Community Development Commission	January 27, 2016 February 10, 2016
Disability Advisory Commission	January 19, 2016 February 9, 2016
Planning Commission	February 3, 2016

These meetings were advertised in an outreach flyer and newspaper display ad, and were posted on the Cityos website in the Housing Element Page and City Clerk 72 hours prior to the meetings.

In addition, the following Council District Plan Implementation Committees and Design Review Committees reviewed the Public Draft on the dates noted below. The item was noticed through the public noticing requirements for these committees, which is agenda posting 72 hours prior to the meeting.

Council District 1 Plan Implementation Committee	January 19, 2016
Council District 2 Plan Implementation Committee	January 19, 2016 February 29, 2016
Council District 3 Plan Implementation Committee	January 25, 2016 February 22, 2016
Council District 4 Plan Implementation Committee	January 11, 2016 February 22, 2016
Council District 5 Plan Implementation Committee	January 11, 2016 February 22, 2016
Council District 6 Plan Implementation Committee	January 11, 2016 February 18, 2016
(Council District 7 does not have a committee)	Febluary 10, 2010
Fulton-Lowell Design Review Committee	January 11, 2016 February 19 2016

Tower District Design Review Committee:

January 15, 2016

The comments received at these meetings were addressed in this revised draft wherever feasible. The comments are described on the comment matrix in Appendix A.

Public Comment Letters

Eight comment letters were received. The letters are included in the comment matrix described above, along with responses. The letters are also included in Appendix A.

Revised Public Draft Summary of Changes:

This Revised Housing Element Draft has been updated to address as much of the public input on the draft as feasible. Specifically:

- 1. Chapter 1 (this chapter) was updated to include the public participation that occurred after the release of the first Housing Element Public Draft in January of 2016.
- 2. Chapter 2 was updated to include new information on various city programs as well as information provided by the Disability Advisory Commission on terminology, services and needs related to individuals with disabilities.
- 3. Chapter 3 was updated to include additional residential capacity in the sites inventory pursuant to Program 2.1.6A of the 2008 Housing Element and related description of the methodology.
- 4. Chapter 4 was revised to include clarifications to respond to comments about infrastructure and development requirements in Downtown.
- 5. Chapter 5 was revised to include clarifications, additional information about previous accomplishments, and Program updates.
- 6. Chapter 6 was revised to refine the proposed programs and add new programs to address concerns expressed by the public and stakeholders. Program descriptions and timelines were updated to better describe the details of the programs.

Future Meetings

Members of the public who submitted comments on earlier drafts of the Housing Element and the general public were also invited to provide comments at three public hearings: Housing and Community Development Commission (March 23, 2016), Planning Commission (March 30, 2016), and City Council (April 14, 2016 and April 28, 2016).

2017 Amendment Workshops and Public Meetings

The City of Fresno adopted the 2015-2023 Housing Element on April 28, 2016. The California Department of Housing and Community Development (HCD) reviewed the adopted Housing Element and provided the City with written comments through a letter received August 11, 2016 and updated on November 1, 2016. Subsequently, revisions to the Housing Element have been made. Specifically, the Land for Housing section (Chapter 3) was updated to revise the shortfall of adequate sites from the RHNA in the previous planning period (2008-2013). Several programs in the Housing Plan (Chapter 6) were also refined to provide more specific actions and timeframes for implementation. To receive input on the draft Housing Element Amendment, three additional workshops/study sessions were held. Two neighborhood workshops were held on December 6 and December 15, 2016. One was held at Cooper Academy Middle School and the second was at the Wesley United Methodist Church. A stakeholder workshop was held on December 14, 2016 at City Hall before the Housing and Community Development Commission. The Housing Element Amendment was available for public review for 30 days (December 13, 2016 . January 13, 2017).

Workshop notices were published in the *Fresno Bee* in three languages and in the *Vida en el Valle* weekly newspaper in Spanish. Additionally, the meeting flyer was distributed to eight schools in lower-income neighborhoods, emailed to 500 stakeholders, posted on the Cityos webpage (<u>www.fresno.gov/housingelement</u>) and social media page, posted at all Fresno public libraries. The City used local foreign language media (Hmong Radio and Radio Bilingue) to further advertise the workshops and encourage participation from local stakeholders. Information about the amendment was presented at the Cityos Housing & Community Development Commission, Planning Commission, and City Council.

Subsequent to local review and receipt of public comments, the Housing Element was further refined. The revised Amendment was reviewed at a February 1, 2017 Planning Commission Workshop and a February 8, 2017 Housing & Community Development Commission Workshop. The draft Housing Element Amendment will be submitted to HCD for that agency review and comment. Public hearings on the Housing Element Amendment are anticipated in April 2017.

Chapter Two – Housing Needs, Population, Household and Unit Characteristics, and Regional Housing Needs Evaluation

To best understand the types of housing that will be needed to meet future demand, Housing Element law (California Government Code Section 65583(a)(1) and 65583(a)(2) requires that this Housing Element assess population demographics and economic characteristics. Characteristics such as age, ethnicity, and employment influence the type and cost of housing needed or in high demand. Tracking changes in the demographics can also help City leaders better respond to or anticipate changing housing demand. This chapter also details the housing stock characteristics of Fresno to identify how well the current housing stock meets the needs of current and future city residents. The identified demographic patterns and trends will serve as the basis for crafting the City**q** housing policies and programs.



Bridges at Florence, completed in 2014

Population Characteristics

Housing needs are influenced by population and employment trends. This section provides a summary of changes to the population size, age, and racial/ethnic composition of the City of Fresno using the benchmark year of 2000.

Population Growth

The Department of Finance (DOF) provides population estimates for each jurisdiction, shown in Table 2-1. Analyzing population change can help assess where there may be a need for new housing and services. The county of Fresno had a total population of over 960,000 in 2014. More than half the countywide population resides in the city of Fresno (515,609). The countywide average annual growth was 1.3 percent between 2000 and 2014, compared to 0.9 percent statewide.

Jurisdiction	2000	2010	2011	2012	2013	2014	Total Change	Average Annual Growth
city of Fresno	427,719	494,665	497,560	503,825	508,453	515,609	87,890	1.3%
county of Fresno Total	799,407	930,450	936,089	943,493	952,166	964,040	164,633	1.3%

Table 2-1: Change in Total Population (2000-2014)

Source: Fresno Pre-Approved Data Package, State of California, Department of Finance, E-4 Population Estimates for Cities, Counties, and the State, 2011-2014, with 2010 Census Benchmark.

Table 2-2 identifies population by Council District as of April 2011 (total estimates for 2011 differ between Census and Department of Finance estimates).

Council District	Population
1	71,112
2 3	71,475
3	69,745
4	70,514
5 6	70,253
6	70,373
7	71,193
Total*	494,665

Table 2-2: Population by Council District

Source: 2010 U.S. Census and City of Fresno Development and Resource Management Department.

Population Forecast

Based on San Joaquin Valley Demographic Forecasts developed for the eight San Joaquin Valley regional planning organizations, the county of Fresnoos population is

anticipated to grow to 1,373,700 persons by the year 2040. This assumes an average annual growth rate of 1.8 percent between 2010 and 2040. In the past, county population has increased at rates of 2.4 percent a year from 1970 to 1990, and 1.7 percent a year from 1990 to 2010. During the next three decades (2010-2040) 443,229, or 48 percent, more people are expected to reside in the county of Fresno. It is anticipated that the city of Fresno will continue to receive approximately half of that growth, consistent with its population size and recent trends.

Age

Age characteristics can influence housing needs. Typically, younger households look for more affordable rental opportunities as they begin their careers and accumulate wealth. As adults begin to form families, the demand increases for larger rentals or more affordable single-family homes that can accommodate children. The prime age group for entrance into the rental market is 20 to 29 and the primary age group for purchasing homes is 30 to 45. Demand for move-up housing is strongest as residents approach the peak earning years of 45. 64. As retirement approaches, seniors may wish to downsize into smaller units that are more easily maintained and accessible. Table 2-3 compares age group changes between 2000 and 2010 for the city and county.

Trends associated with the various age groups are summarized as follows:

- From 2000 to 2010, the Under 18, 18 to 29, and 30 to 61 age groups decreased slightly in the city and the Under 18 age group increased slightly in the county. The county also experienced a slight decrease in 18 to 29 and 30 to 61 age groups. Both the city and county show a significant increase in the 62 and Over age groups.
- The percentage of persons in the 30 to 61 age groups overall shows a significant increase from 2000 to the 2010 timeframe.

rubic 2 0. ropulation Age onarabites 2000 2010							
Population	200	0	2010				
Fopulation	Number	%	Number	%			
city of Fresno							
Under 18	140,791	32.9%	168,472	32.4%			
18 - 29	82,926	19.4%	95,155	18.3%			
30 - 61	157,751	36.8%	188,231	36.2%			
62 and Over	46,184	10.8%	68,117	13.1%			
Total	427,652	100%	519,975	100%			
county of Fresno							
Under 18	256,425	32.1%	316,354	32.2%			
18 - 29	144,899	18.1%	165,770	16.8%			
30 - 61	304,795	38.1%	367,511	37.4%			
62 and Over	93,287	11.7%	133,843	13.6%			
Total	799,406	100%	983,478	100%			

 Table 2-3: Population Age Characteristics 2000 – 2010

Source: U.S. Department of Commerce, Bureau of the Census, United States Census of Population . 2000 and 2010.

The median age within the city of Fresno in 2010 was 29.3 years, compared to 30.6 years for county of Fresno as a whole.

Certain historical factors continue to have an impact on the community g age structure. Persons born in the post World War II baby-boom (between 1956 and 1965) were in the 45 to 54 year old age group at the time of the 2010 Census and continue to create a bulge in the population pattern. Data for persons born prior to 1945 continues to be impacted by the depression-era birth rate decline. There appears to be a smaller bubble in the 18 to 29 year old category which would complement the **%** aby-boomer+ bulge showing when those individuals started their own families.

The city of Fresno itself attracts a larger proportion of varying age groups than do suburban and rural portions of the county. The trends between 2000 and 2010 show a stable pattern with no distinct surges in any age group. The city also continues to expand on its educational and job opportunities to attract the young adult age group.

Race/Ethnic Composition

Race and ethnic population is included as part of the population trends analysis required California Code Section 65583(a)(1). The nature and extent of a community housing needs can be influenced by the racial/ethnic composition of its population. The size and type of housing preferred can vary based on many factors, including a household racial or ethnic background. The local ethnic composition within the city and county shows distinct changes between 2000 and 2010. As shown in Table 2-4, Hispanic residents made up close to half of the city population in 2010, a seven percent increase from 2000. This increase in the Hispanic population also occurred at the county level where, in 2010, Hispanic residents made up slightly more than half of the county population.

Population	200	0	2010				
Population	Number	%	Number	%			
city of Fresno							
Hispanic	170,330	39.9%	232,055	46.9%			
White (Not Hispanic)	158,199	37.0%	148,598	30.0%			
Black	33,851	7.9%	37,885	7.7%			
Asian/Pacific Islander	47,905	11.2%	61,602	12.5%			
American Indian/Alaska Native	3,262	0.8%	3,127	0.6%			
Other	13677	3.2%	11398	2.3%			
Total Population	427,224	100.0%	494,665	100.0%			

Table 2-4: Race and Ethnicity, 2000-2010

Bonulation	200	0	2010				
Population	Number	%	Number	%			
county of Fresno							
Hispanic	352,205	44.1%	468,070	50.3%			
White (Not Hispanic)	316,488	39.6%	304,522	32.7%			
Black	39,659	5.0%	45,005	4.8%			
Asian/Pacific Islander	63,074	7.9%	87,922	9.4%			
American Indian/Alaska Native	6,394	0.8%	5,979	0.6%			
Other	21,587	2.7%	18,952	2.0%			
Total Population	799,407	100.0%	930,450	100%			

Table 2-4: Race and Ethnicity, 2000-2010

Source: U.S. Census Bureau, 2000 and 2010 Census.

In 1990, the Hispanic population in the city was almost 30 percent; by 2000 it had grown to almost 40 percent, and by 2010 grew to almost 47 percent. By 2020, the county projections indicate that the Hispanic population will comprise a greater percentage of the total population than any other race group. Demographic forecasts for the eight counties in the San Joaquin Valley indicate that a sizeable out-migration of the white non-Hispanic population and an even large increase in the Hispanic population is expected. In both the city and county, the Black population has remained relatively consistent and is expected to decrease slightly going into 2020. The Black population within the city of Fresno. The Asian/Pacific Islander population increased slightly at both the city and county level.

Employment

Fresno has an expanding economy. During the last two decades, total wage and salary employment in the county nearly doubled, with each industrial sector sharing in the growth. Economic forecasts show a continuation of rising employment levels and diversification of the economy.

Since the entire county is the most commonly identified labor market area, data within this section represents countywide information. Any smaller geographic area would ignore the labor force flow between the city of Fresno and the county of Fresno and downgrade the importance of agriculture, which is the prime industrial sector of the region. In addition, more detailed employment data are available for the county of Fresno than for smaller planning areas such as the Fresno-Clovis Metropolitan Area and the city of Fresno.

The employment sector trends for the city of Fresno are closely linked to countywide trends. For more than 30 years, the county of Fresno has one of the highest gross values of agricultural crops produced annually in the United States. Since 1975, agricultural production has exceeded \$1 billion each year, reaching the three billion mark in 1993. Steady growth in the value of agricultural products has been sustained since 1993, reaching a record high of over \$4.8 billion in 2006. The value of agricultural production is a significant indicator of the local economy, as many other sectors of the economy serve the needs of the agricultural community. Between 1980 and 2000,

agricultural production in the county increased dramatically, with the gross value of crops increasing by more than 40 percent. However, the water shortage that began with the 2014 drought caused many farmers to fallow otherwise productive land, which cost thousands of farmworker jobs, and impacted consumers throughout the region.

Table 2-5 shows the trends in employment growth in county of Fresno for all sectors of employment from 2000 to 2014. Continued steady economic expansion is expected to affect almost all employment sectors. In 2014, the largest proportion of employment (28.5 percent) was in the Professional, Business, Education, Health, Leisure, and Hospitality Industries followed by Government employment (20.8 percent).

la du cóm.	000	•	2007-2011 estimates		0014	
Industry	200	-			2014	
	Number	Percent	Number	Percent	Number	Percent
Agricultural Wage and	44,700	13.1%	35,993	9.8%	41,200	11.0%
Salary Employment						
Non-Agricultural Wage and	297,600	86.9%	331,865	90.2%	333,100	89.0%
Salary Employment						
Construction/Mining	16,900	4.9%	22,404	6.1%	26,600	7.1%
Manufacturing	31,300	9.1%	25,162	6.8%	29,900	8.0%
Transportation & Utilities	14,100	4.1%	17,388	4.7%	64,800	17.3%
Trade	70,500	20.6%	57,439	15.6%	combined w/	
Trade					Transportation	
Finance, Insurance, Real	14,500	4.2%	18,723	5.1%	20,100	5.4%
Estate						
Professional, Business,	not		30,018	8.2%	106,900	28.5%
Educational, Health,	separate in		85,659	23.3%		
Leisure and Hospitality	2000		29,614	8.1%		
Other Services	77,900	22.8%	23,132	6.3%	11,400	3.0%
Government	72,300	21.1%	22,326	6.1%	78,100	20.8%
Total Employed	342,200	100%	367,858	100%	374,300	100%

 Table 2-5: Employment by Industry 2000-2014

Source: California Department of Finance, 2000, 2006, projections 2004-2014, and 2007-2011 American Fact Finder.

Although the city of Fresno is dependent on the larger county market area, agriculture being the base industry, there are some minor differences in the employment patterns of the two populations. This may be attributed to the fact that the City of Fresno is the major provider of urban services. Proportionally, the city has less of its population directly employed in agriculture than does the county as a whole, 4 percent compared to 20 percent. According to the Fresno Economic Development Corporation, the county top three private employers are located in the city of Fresno and are medical facilities (Community Regional Medical Center, Saint Agnes Medical Center, and Kaiser Permanente Fresno). The top three public employers are also located in the city of Fresno).

Changes in employment patterns have evolved gradually over time. For the most part, the local economy is not expected to create any unanticipated pattern of housing demand. The city's population projections are based on an established and stable agricultural economy and employment patterns. However, the absorption rates for the

unemployed or underemployed and immigrant groups are of some concern, particularly as special government subsidies expire. Housing demand is expected to change consistent with population trends. Although employment levels are expected to increase, the Fresno General Plan has designated adequate residential land near emerging employment centers. As a result, growth can be easily accommodated.

Household Characteristics

Household characteristics can impact the type of housing needed. For instance, singleperson households often occupy smaller apartment units or condominiums, such as studio and one-bedroom units. Married couples often prefer larger single-family homes, particularly if they have children. The U.S. Census has different definitions for households and family: household is the number of related and unrelated person living together in one unit and family is the number of related persons living together in one unit.

In 2010, the Census reported 158,349 households in Fresno, which is over half (55 percent) of all households in the county. Most of Fresnot households are family households (69 percent between 2009 and 2013). The remaining 31 percent are non-family households of individuals living alone or with unrelated persons. Among Family households, 61 percent were headed by married couples and 39 percent were single-parent families. In 2010, a slight majority of Fresnot households were renters (51 percent) while 49 percent lived in owner-occupied housing units. Between 2009 and 2013, the Census Bureau estimated that the percentage of renters in Fresno had risen to 52 percent.

One of the ways to classify households, and to relate their characteristics to housing needs, is to evaluate changes in the average number of persons that they contain. These persons need not be related and the average household size is not the same as an average family size. Average household size is most commonly used to assess the number of persons per unit. Table 2-6 shows household size for 2010 as follows:

Household Size	city of Fresno %	county of Fresno %			
1-person HH	22.1	19.8			
2-person HH	26.4	26.7			
3-person HH	16.6	16.4			
4-person HH	15	15.7			
5-person HH	9.5	10.3			
6-person HH	4.9	5.3			
7-person HH or more	5.5	5.6			
Source 2010 Census: QT-H2: Tenure, Household size, and Age of					

Source 2010 Census: QT-H2: Tenure, Household size, and Age of Householder

Table 2-7 shows household size continued to grow from the 2000 to 2010. The average household size in the city was 2.99 persons per unit in 2000 and grew to 3.07 persons per unit in 2010. The County of Fresno also experienced an increase from 3.09 persons

per unit to 3.16 persons per unit during the same time period. Some reasons for this increase may include the following:

- Family members may be remaining at home longer due to economic factors related to cost of housing and/or affordable rental housing availability, or
- Family members may be returning home after a few years of independent living due to economic necessity, or
- Family groups or other associated groups may be pooling funds in order to provide a better standard of living for the group, or
- Personal, cultural, or religious preferences encourage larger households.

Table 2-7. Household Size and Housing Onit Types 2000-2010							
Households and	city	y of Fresno	county of Fresno				
Housing Units	2000	2010	2000	2010			
Number of households	140,079	158,349	252,940	289,391			
Average household size	2.99	3.07	3.09	3.15			
Total number of housing units	148,931	169,066	270,767	310,219			
Single-family detached	86,537	102,894	175,380	208,335			
Single-family attached	6,024	4,583	10,068	7,337			
2 units	4,442	6,294	6,766	9,631			
3-9 units	22,309	32,458	30,986	46,261			
10-19 units	5,651	6,525	7,352	8,392			
20 or more units*	20,047	11,626	26,859	15,799			
Mobile homes	3,696	4,465	12,737	14,054			
Other	225	221	619	410			

Table 2-7: Household Size and Housing Unit Types 2000-2010

* A significant reduction in housing units is most likely due to a data collection methodology change by the Census Bureau. Housing Unit Type collected for all addresses during the 2000 Census data. In 2010, Housing Unit Type data was estimated based on sample of the population from 2006 to 2010. Source: U.S. Census Bureau, 2000 Census; American Community Survey 2006-2010.

Table 2-7 also compares household size trends for the city and county. As of 2010, the county had a larger average household size (3.16 persons) than the City (3.07 persons). From 2010 to 2020, the average household size for Fresno County is expected to increase to 3.24 per person, and the city average household size is expected to remain the same at 3.07 per person.

Demographic forecasts prepared by the Fresno Council of Governments estimate that between 2010 and 2050, the number of housing units in Fresno County is expected to increase by 1.1 percent annually with multi-family housing units increasing at a slightly faster rate than single-family housing units.

Household Income Characteristics

Household income level is probably the most significant factor limiting housing choice. According to the 2009-2013 American Community Survey (ACS) Census data, the median household income for the city of Fresno was \$45,563, about 8 percent higher than the County median of \$42,015. In 2013, the median income for owner-occupied households (\$63.998) was more than double that of renter-occupied households (\$27,499). As shown on Figure 2-1, in 2013, about 60 percent of renter households

earned less than \$35,000 compared with just 24 percent of owner-occupied households. In the higher income ranges, owner-occupied households largely outnumber renter-households.

For the purposes of the Housing Element, the State Department of Housing and Community Development (HCD) have established five income groups based on Area Median Income (AMI)¹:

- Extremely Low Income: up to 30 percent of AMI
- Very Low Income: 31-50 percent of AMI
- Low Income: 51-80 percent of AMI
- Moderate Income: 81- 120 percent AMI
- Above Moderate Income: >120 percent AMI

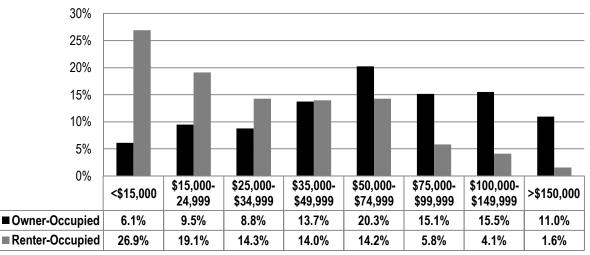


Figure 2-1: Household Income by Tenure

In State and federal regulations, the AMI refers to the median income for the Metropolitan Statistical Area. For the city of Fresno, this area refers to the county of Fresno. County Median Income as published by HCD must be used to establish income groups for the purpose of the Housing Element. The State 2015 AMI for a four-person household in Fresno County is \$57,900 (compared to the Federal estimate of \$47,600). By the States standards, a four-person household earning \$46,300 or less would be considered low-income. Table 2-8 shows that about 46 percent of Fresno residents are considered lower income compared to 43 percent of all county residents.

Source: 2009-2013 American Community Survey

¹ State income definitions are different than federal income definitions. For federal housing programs, eligibility is established for households with incomes up to only 80 percent of the AMI. These households, under the federal definition, are considered moderate income. For housing plans that are required by federal regulations, such as the Consolidated Plan and Analysis of Impediments to Fair Housing Choice, the federal income definitions are used.

Jurisdiction	Total HHs	Extremely Low Income (0-30% MFI)	Very Low Income (31- 50% MFI)	Low Income (51-80% MFI)	Moderate/ Above Moderate Income (81% + MFI)
city of Fresno	157,655	23,845 (15.1%)	22,410 (14.2%)	26,230 (16.6%)	85,170 (54.0%)
county of Fresno	287,085	37,435 (13.0%)	38,475 (13.4%)	47,860 (16.7%)	163,315 (56.9%)

Table 2-8: Household Distribution by Income Group

Note: Because HUD programs do not cover households with incomes above 80 percent of the County Area Median Income (AMI), Comprehensive Housing Affordability Strategy (CHAS) data does not provide any breakdown of income groups above 80 percent MFI (Median Family Income).

Sources: HUD CHAS Data, 2007-2011

Special Housing Needs

Certain groups have more difficulty finding decent, affordable housing due to their special circumstances. Special circumstances may be related to one's income earning potential, family characteristics, the presence of physical or mental disabilities, or age-related health issues. As a result, certain groups typically earn lower incomes and have higher rates of overpayment for housing, or overcrowding. A central goal of the Housing Element is to identify persons with special needs who need assistance in meeting their housing needs. Housing Element law specifically requires quantification of the housing need for seniors, persons with disabilities, female-headed households, large families, farmworkers, and persons and families experiencing homelessness.

Senior Population

Various portions of the Housing Element describe characteristics of the senior population, the extent of their needs for subsidized housing, housing complexes developed especially for this population, and the Cityos provisions to accommodate their needs. Table 2-9 shows the 2000 and 2010 senior households which had occupants 60 years of age and older and 65 years of age and older. From 2000 to 2013, there was a 31 percent increase in the 65+ age group, increasing from 36,324 householders to over 47,500 households in 2013. The senior age category is expected to increase significantly over the next two to three decades as those born between 1955 though 1970 continue to age.

	2000		201	0		
	Age 60+		Age 60+			
Jurisdiction	Households	Percent	Households	Percent		
city of Fresno	36,324	26%	47,559	30%		
county of Fresno	71,740	28%	94,245	33%		

Table 2-9: Households with Senior Occupants,	2000 – 2010
--	-------------

Source: 2000, 2010 Census and American Fact Finder

Table 2-10 provides more information on senior households by tenure (whether a household rents or owns their home), based on the age of the householder. Householders age 65 and over own approximately a quarter of all owner-occupied housing. This data may indicate that there are many elderly homeowners with a need

for financial assistance in making necessary repairs or accessibility improvements to their home.

,						
	Owner - Occupied		Renter O	ccupied		
	Age 65+	Percentage	Age 65+	Percentage		
Jurisdiction	Households		Households			
city of Fresno	18,995	24%	9,378	12%		
County of Fresno	40,900	26%	15,792	12%		

Table 2-10: Tenure by Age of Householder, 2010

Source: 2010 Census and American Fact Finder

Regardless of tenure, elderly housing needs are wide considering income, mobility constraints, employment unavailability and stigmatization. In an effort to meet the needs of the senior community the City of Fresno and other local agencies strive to provide housing and related services to seniors of all income groups. In 2011, the City of Fresno partnered with The Be Group to construct Sierra Gateway Senior Residence II, a 68-unit senior affordable rental housing project in northwest Fresno. Also, in 2011, the City of Fresno partnered with the Bridges at Florence, LP to construct the Bridges at Florence senior apartments. The City also partnered with Ashwood Construction Inc. to build Oak Park Senior Villas, a 64-unit senior affordable rental housing project in southeast Fresno. Oak Park Senior Villas opened its doors to low-income seniors in May 2008 and continues to have a 200-name waiting list. Subsidized senior rental housing in Fresno is identified in Table 2-11 below.

Apartment Name	Tenants	Units
Californian Hotel	62+, Disabled	217
California League Fresno/Senior Citizens Village	62+	720
Delno Terrace	62+, Disabled	60
Fig Garden Villa	55+	93
Glen Agnes Apts.	62+, Disabled	149
Kings View Manor	55+	222
Las Casitas Village	55+, Disabled	74
Lula Hayes Plaza Apts.	62+	46
Masten Towers	62+, Mobility Impaired	206
Mono Hilltop Manor	62+, Disabled	59
Sierra Gateway I	62+	80
Silvercrest Residence	62+, Disabled	158
Sunnyside Glen Apts.	62+, Disabled	74
Oak Park Senior Villas	55+	65
Sierra Gateway II	62+	68
Bridges at Florence	62+	34

Table 2-11: Subsidized Senior Rental Housing

Source: February 2014, City of Fresno Housing and Community Development Division

There are a number of complexes specifically developed for seniors within the city of Fresno. However, affordability is still an issue and seniors comprise of approximately 20 percent of those waiting for Housing Choice Vouchers (formerly Section 8) rent subsidies.

The local agency Fresno Madera Area Agency on Aging (FMAAA) seeks to provide leadership in addressing issues that relate to older Californians; to develop communitybased systems of care that provide services that support independence within California's interdependent society, and which protect the quality of life of older persons and persons with functional impairments; and to promote citizen involvement in the planning and delivery of service. The FMAAA¢ role is to establish and coordinate an integrated comprehensive community based system of care for seniors by targeting services towards low-income minority, rural, and functionally impaired seniors, provide nutrition and supportive services to assure maximum independence and dignity at home for the elderly in order to prevent premature institutionalization; educate the community on the issue of elder abuse and how it might be prevented; and provide opportunities for seniors to demonstrate their commitment to improving their communities.

The FMAAA provides a Senior Information & Assistance Program that links to community services, both public and private, for older adults. This service is available to seniors, their families, and others who need to become aware of the available resources in Fresno and Madera counties. Resource links include, but are not limited to, the following: adult day care, Alzheimeros long-term care, care management, disability services, education, eldercare services, financial aid, hospice, housing, insurance, law enforcement, medical referrals, recreation, veteranos services and support groups.

Persons with Disabilities

Table 2-12 identifies the number and percent of the persons with disabilities by disability type within the city of Fresno.

Table 2-12. Persons with Disabilities by Disability Type					
Disability	Number	Percent of Total Disabilities			
Total Disabilities Tallied	129,321	100%			
Total Disabilities Ages 5-64	78,833	60%			
Hearing Disability	7,773	6%			
Vision Disability	9,603	7%			
Cognitive Disability	21,173	16%			
Ambulatory Difficulty	18,775	15%			
Self Care Disability	7,628	6%			
Independent Living Difficulty	13,881	11%			
Total Disabilities Ages 65 and Over	50,488	39%			
Hearing Disability	9,184	7%			
Vision Disability	4,293	3%			
Cognitive Disability	6,307	5%			
Ambulatory Difficulty	13,847	11%			
Self Care Disability	6,353	5%			
Independent Living Difficulty	10,504	8%			

Table 2-12: Persons with Disabilities by Disability Type

Source: 2010 Census, 2011 American Fact Finder

U.S. Census data for 2010 indicates that for the city, approximately 10 percent of the working population, ages 18 to 64, have some form of disability that may hamper their

ability to earn an adequate income. This figure increased by 0.4 percent from that reported in 2000. Based on the Census information, it is likely that many of the heads of households in this population group may be in need of some form of housing assistance. Households that included individuals with disabilities may also need housing with special features to allow better physical mobility for occupants. The 2015-2019 Consolidated Plan estimates that 1,820 units would adequately accommodate those individuals in the community with special needs.

The 2010 Census identifies a mental disability as a cognitive disability and reported that the 5 to 64 age group had a higher percent of cognitive disabled (27 percent) than that of the persons in the 65 and over age group, with 12 percent of the population group. The total includes homeless individuals who also suffer from a mental illness. Persons with mental disabilities are severely under-served with respect to housing. To help address this need, the County of Fresno Behavioral Health Department developed a Mental Health Services Act, and has engaged local stakeholders to develop programs available to those with mental health issues. The programs and policies identified in this Housing Element are designed to complement the needs to be identified under the Mental Health Services Act Plan.

Developmental Disabilities

According to Section 4512 of the California Welfare and Institutions Code, a "developmental disability" means a disability that originates before an individual attains age 18 years, continues or can be expected to continue indefinitely, and constitutes a substantial disability for that individual, which includes intellectual disabilities, cerebral palsy, epilepsy, and autism. This term also includes disabling conditions found to be closely related to intellectual disabilities or to require treatment similar to that required for individuals with intellectual disabilities, but does not include other handicapping conditions that are solely physical in nature.

Many persons with developmental disabilities can live and work independently within a conventional housing environment. More severely disabled individuals require a group living environment where supervision is provided. The most severely affected individuals may require an institutional environment where medical attention and physical therapy are provided. Since developmental disabilities exist before adulthood, the first issue in supportive housing for the developmentally disabled is the transition from the persons living situation as a child to an appropriate level of independence as an adult.

The California Department of Developmental Services (DDS) currently provides community-based services to approximately 243,000 persons with developmental disabilities and their families through a statewide system of 21 regional centers and two community-based facilities. The Central Valley Regional Center is one of 21 regional centers in the State of California that provides point of entry to services for people with developmental disabilities. The center is a private, non-profit community agency that

contracts with local businesses to offer a wide range of services to individuals with developmental disabilities and their families.

Table 2-13 identifies the number of persons with developmental disabilities by age category and zip code within the city of Fresno receiving Regional Center services.

In the 0-14 age category, zip codes 93702, 93705, 93722, 93726, and 93727 have the highest concentration of developmentally disabled children. In the 15-22 age category, zip codes 93722 and 93727 have the highest concentration of developmental disabled youths. In the 23-54 age category, zip codes 93702, 93705, 93710, 93722, 93726, and 93727 have the highest concentration of developmental disabled adults. In the 55-64 age category, zip codes 93710, 93722, and 93727 have the highest concentration of developmental disabled adults. In the 55-64 age category, zip codes 93710, 93722, and 93727 have the highest concentration of developmental disabled seniors. In the 65+ age category, zip codes 93722 and 93727 have the highest concentration of developmental disabled elderly population.

The zip codes with the highest population of developmental disabled individuals are 93722 and 93727. These zip codes are located in the southwest and southeast portions of the city.

Aye and z					
Zip Code	0-14 yrs	15-22 yrs	23-54 yrs	55-64 yrs	65+ yrs
93724	1	0	0	-0-	-0-
93650	14	8	8	2	0
93701	42	23	38	2	0
93702	177	59	142	10	7
93703	120	58	80	9	4
93704	84	22	53	11	4
93705	144	59	109	11	1
93706	106	41	88	3	5
93710	84	55	104	20	11
93711	78	16	72	17	7
93721	12	1	20	2	6
93722	309	133	242	36	17
93725	81	39	61	8	4
93726	132	43	162	13	7
93727	288	87	204	24	17
93728	51	15	30	4	5
93729	0	0	0	0	0
93792	1	0	0	0	0
Total	1,724	648	1,413	172	95

Table 2-13: Persons with Developmental Disabilities byAge and Zip Code

Source: Central Valley Regional Center, February 2016.

Resources for Persons with Disabilities

The City of Fresnoc Department of Public Works has a long history of seeking input from persons with disabilities. Since the early 1990c, citizen advisory groups made up of persons with disabilities have met regularly to consult on city transit, para-transit, infrastructure and compliance with the Americans with Disabilities Act. In 2008, the City

decided to formalize and expand these efforts through the formation of the City of Fresno Disability Advisory Commission. This Commission is a seven-member body selected by the Mayor and confirmed by City Council, designed to bring community leaders together to advise on issues affecting people with disabilities. Four of the seven voting members are persons with disabilities, and every effort is made to include members with expertise in a broad range of disability issues.

Additionally, the Cityc Community Development Block Grant (CDBG) and HOME Investment Partnerships (HOME) Programs require that all multi-family residential development projects of more than 5 units contain accessibility accommodations. Special features may include: appropriate ramps, doorways, bathrooms, kitchen facilities, etc., to meet the needs of persons with physical, mobility and hearing related disabilities.

Periodically, the City sets aside funds to implement a Disabled Accessibility Grant Program. The program, when available, provides for individuals with physical disabilities to make accessible improvements to their owner-occupied home. Funds for the grant program are made available through the U.S. Department of Housing and Urban Development (HUD), HOME Investment Partnerships (HOME) Program. Grant amounts vary from \$4,000.00 to \$10,000.00.

Additionally, the Resources for Independence, Central Valley Center (RICV), previously known as the Center for Independent Living Fresno (CIL Fresno), provides peer counseling, information and referral, independent living skills training, individual advocacy for a particular individual and systems advocacy for the community. RICV is also a vital link between disabled persons and service providers; providing linkages for Central Valley Regional Center, ARC Fresno, United Cerebral Palsy of Central California, Valley Center for the Blind and the Talking Book Library for the Blind, the Deaf and Hard of Hearing Service Center, Inc. (DHHSC) and Exceptional Parents Unlimited (EPU), among other services. RICV is also partnering with CSU Fresno Rehabilitation Counseling Program and the San Joaquin District DOR office to implement the Central Valley Institute for Disability and Rehabilitation. The Institute will be a totally unique organization that will combine research in best practices for services for people with disabilities, the education of graduate level students in Rehabilitation Counseling and university students in other disability-related fields, and direct services to people with disabilities through RICV, job placement services, and counseling services.

Finally, there are also a number of resources for individuals with Autism, including the California Autism Center and Learning Group, Families for Early Autism Treatment (FEAT) and The Sequoia Area Board.

Table 2-14 identifies the number of persons with physical disabilities by employment status.

Age	Number	Percent
5 to 64 Employed w/disability	5,394	27%
5-64 Not Employed w/disability	14,648	73%
Total persons 5-64 w/disability	5,394	100%

Table 2-14: Persons with Physical Disabilities by Employment Status	Table 2-14: Persons	with Physical	Disabilities by	v Emplo	vment Status
---	---------------------	---------------	-----------------	---------	--------------

Source: 2000 Census PCT028. Note: Employment data for all disabilities not considered physical is not provided and creates a shortage in total count.

Single-Parent Households

Single-parent households, and in particular female-headed households, face significant challenges in meeting the daily needs of their families. These households are typically low-income families as they count on only one paycheck to cover housing and living expenses. Female-headed households are met with difficult decisions such as paying for housing or buying food or prescription medicines. These families also face an extreme hardship in obtaining childcare, securing medical insurance, finding well paying jobs and locating safe and decent affordable housing.

As a percentage of all households, families within the city have increased during the 2000 to 2010 period. The 2010 Census reported a total of 158,349 households, including 111,529 family households. According to Tables 2-15 and 2-16, in 2010, 42,245 or 27 percent of all City households were headed by a single individual. Within the City, female-headed households with children under 18 years of age comprised 11.6 percent of the total households.

These household characteristics have required gradual changes in the local housing stock, slightly increasing the need for family housing and slightly decreasing the need for single-person housing.

Jurisdiction	Total Households	Female Headed Households (No Spouse)	Percent of all Households	Female Households with Children Under 18	Percent of all Households
city of Fresno	158,349	30,547	19.2	18,424	11.6
county of Fresno	289,391	48,882	16.8	28,575	9.8

 Table 2-15: Female Heads of Household, 2010

Source: 2010 U.S. Census

Table 2-16: Male Heads of Household, 2010

Jurisdiction	Total Households	Male Headed Households, No Spouse)	Percent of all Households	Male Headed Households with children under 18	Percent of all Households
city of Fresno	158,349	11,698	7.3	6,160	3.8
county of Fresno	289,391	21,041	7.2	10,933	3.7

Source: 2010 U.S. Census

One important housing resource for female-headed households is the Housing Choice Voucher Program. The Housing Authority of the City and County of Fresno is extremely oversubscribed for the Voucher Program but is accepting new applicants and has moved to a lottery system to try and accommodate the large number of applicants.

To assist in meeting the needs of female-headed households, the City has identified Programs in Chapter 6 of this Housing Element, to assist in the development of affordable multi-family housing. City-sponsored multi-family housing is encouraged to provide childcare facilities on-site, recreation rooms, tot-lots and media rooms which are expected to provide direct assistance to female-headed households.

Large Families/Households

Large families or large households are defined as those families or groups of people containing five or more persons. Analysis of changes in the number of large families/groups is essential because of their distinctive demand on local housing resources.

Table 2-17 provides 2000 and 2010 comparative information on the number and percentage of large families within the city of Fresno and Fresno County. Of the total 158,349 occupied housing units in the city of Fresno, 31,490 or 19.8 percent represented family or households that contained five or more members. Of the total 289,391 occupied housing units in the County of Fresno, 61,781 (21 percent) were occupied by family or households that contained five or more members.

	20	00	20	10
	Number of	Percent of	Number of	Percent of
	Large	Total	Large	Total
Area	Households	Households	Households	Households
city of Fresno	25,853	18%	31,490	20%
county of Fresno	49,921	20%	61,781	21%

Table 2-17: Large Households 2000 and 2010

Source: 2000 and 2010 Census and American Fact Finder

It appears from the 2010 Census data that the city and county of Fresno are trending toward larger families. Analysis of the changes in the number of large families/households is important to determine the needs of the large family or household unit. Families or household with five or more would be considered living in overcrowded conditions when living in units having less than five rooms (not including kitchens and bathrooms).

As shown in Table 2-18, approximately 40 percent of all households live in a 3-bedroom unit and approximately 24.9 percent live in a 2-bedroom unit. Table 2-19 shows that large households (5+ persons) are slightly more likely to be renters.

Low-income families have a great housing need due to the hardships faced in obtaining decent and low-cost housing opportunities. While the city may have a large stock of

rental housing, experience has shown that most affordable facilities do not include sufficient 3+ bedroom units to accommodate large families. Additionally, a large number of affordable housing units (specifically un-subsidized units) have been found to be unsafe, unsanitary and/or structurally deficient.

The City of Fresno encourages the development of subsidized and private multi-family rental units citywide that incorporate services and facilities to assist large families with housing and other related services. Most City-subsidized housing facilities include computer rooms, media centers, tot lots and community rooms. The City Development and Resource Management Department seeks to encourage similar amenities in private multi-family projects.

	All Households			
Bedroom Type	Number	Percent		
Zero	6,419	3.8		
1 BR	17,804	10.4		
2 BR	50,190	29.4		
3 BR	68,393	40.1		
4 BR	22,417	13.1		
5+ BR	5,272	3.1		
Total	170,495	100		

 Table 2-18: Existing Housing Stock Number of Bedrooms

Source: 2010 Census, American Fact Finder

Table 2-19: Household Size by Ter	ure
-----------------------------------	-----

	1-4 Persons		5+ Persons		Total	
Tenure	Number	Percent	Number	Percent	Number	Percent
Owner	63,516	50%	14,241	45%	77,757	49%
Renter	63,343	50%	17,249	55%	80,592	51%
Total	126,859	100%	31,490	100%	158,349	100%

Source: 2010 Census, American Fact Finder

Farmworkers

There is a serious deficiency of reliable data about the farmworker population. The lifestyle of a migrant or seasonal farmworker makes tracking and data analysis difficult; due to their frequent mobility, they are generally undercounted by the U.S. Census. Often farmworkers do not have a fixed physical address and work intermittently in various agricultural and non-agricultural occupations during a single year, with minimal employer-employee communication. Many live in rural, often remote areas of the county and in smaller cities within the county. A May 8, 2013 study entitled *Farmworker and Rural Housing Conditions in California's San Joaquin Valley* showed that the largest farmworker populations were located in the cities of Firebaugh, Mendota, Parlier, and San Joaquin.

Also, many farmworkers have limited English-speaking ability and are not thought to be acquainted with governmental agencies and agents, including those who work for the Census Bureau. Inaccurate data makes it difficult to determine the degree of the lack of

housing, and other needs and services required by this population. According to 2010 Census Bureau, the number of civilian employed population 16 years and older, employed in agriculture, forestry, fishing, hunting, and mining, totaled approximately 4.5 percent of the workforce. As a large number of farmworkers live in unofficial dwellings there is the potential to be missed or not counted by the Census Bureau.

Farmworkers have the lowest family income and highest poverty rate of any occupation surveyed by the Census Bureau. Farmworkers have the lowest educational attainment and are second from the lowest (after the private housekeeper occupation) in home ownership. The average annual farmworker wage is thought to be around \$10,000 to \$11,000 (less than minimum wage) a year. In 2012, the average 2-bedroom unit was listed at \$829 per month, which equates to a minimum living wage of \$15.94 per hour or \$33,155.20 per year.

Farmworkers also have one of the lowest rates of health insurance coverage and are overwhelmingly non-citizens (including legal residents, workers with a permit, or undocumented residents). According to the National Center for Farmworker Health, Inc., there is a national Migrant Health Center that lists health center throughout the United States. The Center periodically seeks to obtain updated information about migrant and seasonal farmworkers, including where they are working and living and what crops are being harvested, in order to more appropriately target limited resources to areas of the greatest migrant and seasonal farmworker need.

The primary factor behind the farmworker housing shortage is that, unlike the earlier years of farming, many farmer owners have ceased to provide housing for their workers. A shrinking supply of housing increases the demand which has led to higher prices in rural areas, resulting in housing costs that are extremely high relative to the farmworker income. This results in significant overpayment, extreme overcrowding and deplorable living conditions. The farmworker workforce has changed over the years to include more solo males and undocumented migrants. Most aim to maximize their savings and are unable or unwilling to pay market rents for temporary housing. Since many publicly-owned or managed housing facilities are restricted to families, the newest and neediest workers must seek housing in market rate units, where several workers share a housing unit or motel room. Some may even sleep in cars or other unconventional sleeping quarters.

The amount of farmworker housing registered with the State has declined dramatically in the last few decades. In 1955, growers registered more than 9,000 facilities to house migrant and seasonal workers. By 1982, only 1,414 employer-owned camps were registered. In 1994, only 900 camps were registered, with a capacity of 21,310 workers. In 1998, according to the Department of Housing and Community Development, there were only 500 farm labor camps registered. Not surprisingly, a 1995 study by the University of California at Davis estimated that 250,000 farm workers and their family members had inadequate housing, including 90,000 migrant workers and over 160,000 non-migrant seasonal farmworkers. The housing shortage was so severe that many workers were found living in trailers with 10 to 12 other individuals, and sleeping in garages, tool sheds, caves, fields and parking lots. Consequently, the major farmworker housing policy issue has shifted from regulating employer-provided housing to direct provision and/or management of farmworker housing. A 2010 report entitled Identifying High Concentration of Migrant and Seasonal Farmworkers, estimates that approximately 12 percent of the Stateq farmworker population resides in Fresno County. The 12 percent equates to approximately 56,500 farmworkers in the County of Fresno.

Migrant farmworkers face a number of challenges related to housing:

- A majority of migrant farmworkers who do not live in government-sponsored labor camps live in seriously substandard conditions.
- Substandard housing conditions exist in areas with significant seasonal agricultural production.
- Housing conditions are a major problem for both single migrant workers and migrant families.
- Poor housing hurts migrant children's health, education, and general welfare.

Employment on California farms has decreased, as noted above, and there are many speculations about the cause. Some speculate that farmworkers who arrived in the U.S. decades ago are aging and their children are reluctant to do farm labor. Tighter border enforcement or the rebounding Mexico economy could also impact agricultural employment in California. In addition, cartel violence along the Mexico/California border may impact migration, or farmworkers may simply find other work in their homeland.

Small farmworker (migrant and non-migrant) housing can be met in any residential zone within the city of Fresno. Special housing for farmworkers/farm labor camps is most appropriate in areas near agricultural employment. The City also supports applications for new farmworker housing within the city. The City Zoning Ordinance does not prohibit farmworker housing in Fresno, nor the types of units that serve the farmworker population, including units for single males, or typical multi-family units.

In addition, the City continues to work with the Fresno Housing Authority to provide farmworker housing in the community. The Housing Authority of the City and County of Fresno manages 130 housing units for migrant farmworkers in Parlier. The complex is owned by the State of California, Office of Migrant Services. In addition, the Housing Authority owns and manages a 64-unit migrant housing complex in Firebaugh. Both complexes are occupied six months out of the year, from April through October. Migrant farmworker families who want to rent a unit in Firebaugh or Parlier must demonstrate that at least half of their earned income is farm related, they must show evidence of a permanent residence at least 50 miles from the work site, and they must be legal residents of the United States. The cost of managing and maintaining both complexes is subsidized by the State of California, Office of Migrant Services.

The State Housing and Community Development administers more than 20 programs that award loans and grants to local public agencies, private non-profit and for-profit housing developers, and service providers every year. This money supports the

construction, acquisition, rehabilitation and preservation of affordable rental and ownership housing, childcare facilities, homeless shelters and transitional housing, public facilities and infrastructure, and the development of jobs for low-income workers. Many of these programs and funding sources can be utilized to provide housing for farmworkers.

Households with Emergency Housing Needs

Emergency housing is that housing or shelter which exists for the use of individuals and households in the community who, in addition to lacking adequate financial resources, are without shelter due to a crisis from a legal, personal or natural disaster. This type of housing is intended as temporary refuge until a permanent solution can be developed. Therefore, emergency housing does not include seasonal employees such as migrant farm workers who traditionally follow their jobs to various locations.

Emergency shelter is also necessary for families suffering from domestic abuse and homeless youth. In 2013, the Fresno-Madera Continuum of Care estimated that 16,478 persons within Fresno County are homeless. Within the city of Fresno, 8,824 persons are homeless.

Persons threatened with homelessness are those with current shelter, but who are at risk of losing their residence. Among the persons at-risk are those leaving institutions (mental hospitals, jail, etc.), victims of domestic violence, people doubled-up in unstable conditions, households with incomes of less than 30 percent of area median income and high housing expenses, farm workers and low-income single-person households. The greatest needs for assistance include short-term financial aid programs to assist persons at-risk with finding shelter, maintaining a home, and educating tenants on their rights and responsibilities so that they are not legally or illegally evicted or discriminated against. The City currently provides Emergency Solutions Grant funds to organizations which seek to find shelter for homeless individuals and help those threatened with becoming homeless.

In Fresno, emergency shelters are allowed without discretionary review in the RMX, CG, IL, and PI zoning districts. Combined, these zone districts make up 14,674 acres of the city. In addition to the same land use regulations and development standards that apply to all development within the identified districts (e.g., lot size, setbacks, building height, etc.), an emergency shelter proposed in this district must also comply with specific operational standards found in Section 15-2729 of the Development Code, which are consistent with the limits established by State law.

In 2013, the Fresno Unified School District reported that 2,400 schoolchildren are homeless. In 2014, Californiacs new Local Control Funding Formula distributed \$58 million to Fresno Unified. The amount was based on the School Districtos number of low-income students, English language learners, and the number of foster and homeless youths.

The facility and service needs of the homeless population are many and varied. Most persons and families are homeless because of poverty, poor credit, expected or unexpected decreases in income or earning power, mental disabilities, alcohol and drug abuse, criminal records, and/or domestic violence. There is a need for emergency shelter, accessible shelters, transitional housing, life skills' mentors, child-care during rehabilitation programs, insurance coverage, places to use as addresses or receive mail, and programs to stimulate and foster family and other support networks.

There is a need to address shelter restrictions that separate families, pets, and caregivers thus undermining support networks, family structures, and removing emotional support and comfort. There is a need for credit counseling and a network to assist homeless persons and families with obtaining personal paperwork, such as birth certificates, military information, and social security information, and a need for education and counseling. Transitional housing and persons transitioning from homelessness need to be integrated into residential neighborhoods where job and affordable housing opportunities exist.

To address the vast needs of homeless individuals and those at risk of becoming homeless, the City of Fresno, County of Fresno, and other civic leaders, service providers, business leaders, and advocates for homeless issues partnered to craft the *10-year Plan to End Chronic Homelessness Throughout Fresno County*. The 10-year plan consists of goal-oriented, systematic, collaborative, and accountable approaches to providing services and housing to homeless individuals in Fresno County.

Also as the founder of *First Fresno Steps Home*, the City works cooperatively with a City-sponsored non-profit, in administrating and implementing the Homelessness Plan. The City of Fresno founded *Fresno First Steps Home* with the goal of raising money and giving it to entities that provide housing and other supportive services to chronically homeless individuals. In 2013, *Fresno First Steps Home* raised nearly \$1 million in private donations from individuals, foundations, corporations, and private entities.

A significant program established in 2007 to connect homeless individuals with resources is the 211 call center. The call center, which is operated by the United Way, puts individuals in touch with applicable agencies and resources that are available countywide. This call center addresses a broad variety of issues, from domestic violence to childcare.

In February, 2015 the Multi-agency Access Program (MAP) Point at the Poverello House was opened and continues to operate as an integrated intake process connecting individuals facing housing, substance abuse, and/or medical illness challenges to supportive services. During the 2015 Point-In-Time Count, service agencies documented an overall 40 percent decrease in the homeless population. Results from the 2016 Point-In-Time Count are expected in June, 2016.

Each year, the Fresno-Madera Continuum of Care takes a *Point-In-Time Survey* of the homeless population. The results direct collaborative efforts toward the ever changing services needs of the homeless population. This year**q** Point-In Time count, which

covered the period from January 2014 to January 2015, showed the total number of individuals experiencing homelessness in Fresno fell from 2,114 to 1,270, with a 21% drop in sheltered individuals and a 47% decrease in unsheltered individuals.

Housing Characteristics

In Fresno, single-family housing units make up most of the citys housing stock. Past housing crises created a huge inventory of single-family houses, most of which have been purchased by investors to rent out. Since 2000, the largest increase in units has been associated with construction of new multi-family housing units. Housing in complexes with 3 to 9 units have increased since 2000 from 16 percent of the housing stock to 20 percent in 2010. Housing in the 10 to 19 unit range remained the same from 2000 to 2010, and is expected to remain the same through 2020. Housing provided in facilities with 20 or more units declined 9.5 percent between 2000 (14 percent) and 2010 (7.5 percent). Single-family attached units have also declined from 2000 to 2010, from a reported 4.3 percent to 3 percent, and is expected to remain the same through 2020. These increases and decreases in housing types suggests that, at the time, the greatest need for housing was in the single-family, large multi-family, and 3 to 9 unit complexes. In 2010 there were 34 mobile home parks in the city with 3,744 mobile homes.

Table 2-20 identifies the total housing units for the city of Fresno and the county of Fresno in 2000, 2006, and 2010. Although the number of housing units in the city of Fresno is increasing considerably over time, the rate increase is lower than that of the county. In 2006, the number of housing units in Fresno had risen to 163,704, an increase of 14,679. In 2010, the number of housing units in the city and the county increased about the same and only slightly.

	2000		200)6	2010		
Jurisdiction	Housing Units	Percent Change From 1990	Housing Units	Percent Change From 2000	Housing Units	Percent Change From 2006	
city of Fresno	149,025	15.2%	163,704	9.9%	170,495	4.1%	
county of Fresno	270,767	14.9%	299,578	10.6%	313,355	4.6%	

Table 2-20: Total Housing Units 2000, 2006, 2010	
--	--

Sources: 2000 Census, 2006 American Fact Finder Estimates, and 2010 American Fact Finder

Tenure

Table 2-21 shows the breakdown of owner-occupied versus rental units from the 2010 Census. In the city of Fresno, there are slightly more renter-occupied units as compared with owner-occupied units. At the county level, owner-occupied household represents a larger portion of occupied housing units.

Jurisdiction	Total Occupied Housing Units	Owner Occupied Housing Units	Renter Occupied Housing Units	
city of Fresno	156,724	77,235 (49.3%)	79,489 (50.7%)	
county of Fresno	285,338	156,979 (55.0%)	128,359 (45.0%)	

Table 2-21: Occupied Housing Units, 2010

Source: 2010 U.S. Census

Vacancy

A certain number of vacant units are needed to moderate the cost of housing, allow sufficient choice for residents and provide an incentive for unit upkeep and repair. Vacancy rates are generally higher among rental properties, as rental units have greater attrition than owner-occupied units. A healthy vacancy rate is considered to be two to three percent for ownership units and five to six percent for rental units. When the overall vacancy rate decreases, population mobility within an area becomes limited. Table 2-22 shows that the total vacancy rate in 2010 was 7.6 percent for the city of Fresno, and 8.3 percent for Fresno County.

Table 2-22: Vacancy, 2010

Jurisdiction	Total Housing Units	Occupied Housing Units	Total Vacant
city of Fresno	171,288	158,349	12,939 (7.6%)
county of Fresno	315,531	289,391	26,140 (8.3%)

Source: 2010 U.S. Census

Age of Housing

Housing ages and deteriorates over time. If not regularly maintained, structures can deteriorate and discourage reinvestment, depress neighborhood property values, and even become health hazards. Maintaining and improving housing quality is an important goal for communities.

Housing age can be an indicator of the need for housing rehabilitation. Generally, housing older than 30 years (i.e., built before 1980), while still needing rehabilitation, will not require rehabilitation as substantial as what would be required for housing units older than 50 years old (i.e., built before 1960). Housing units older than 50 years are more likely to require complete rehabilitation of housing systems such as roofing, plumbing, and electrical.

According to the 2008-2012 American Community Survey, 56 percent of housing in Fresno was built before 1980 (35 years old or more) and 25 percent was built before 1960 (55 years old or more).

Periodically, the City of Fresnoc Housing and Community Development Division administers a housing rehabilitation program for low-income households living in owneroccupied single-family homes. The Targeted Area Rehabilitation Program, also operated periodically, provides a zero-percent interest deferred payment loan to lowincome, owner-occupied households for needed repairs and improvements.

Overpayment and Overcrowding

Overpayment, or housing cost burden, is generally defined as households paying more than 30 percent of their gross income on housing related expenses, including rent or mortgage payments and utilities. High housing costs can cause households to spend a disproportionate percentage of their income on housing. This may result in payment problems, deferred maintenance or overcrowding. Table 2-23 shows the number and percent of overpaying owner households and renter households.

In 2011, over 40 percent of the owner population and 65 percent of renter population were overpaying, representing an increase from 2006 at 39 and 54 percent, respectively. Housing affordability has declined for both owners and renters as the percent of households overpaying has increased.

Household (HH)	Extremely Low	Very Low	Low	Moderate	Above Moderate	Total	Lower Income
Ownership	6,675	7,196	11,831	11,921	32,158	69,781	25,702
Overpaying HH	4,781	4,598	6,651	7,960	4,475	28,464	16,029
% of overpaying owners	71.6%	63.9%	56.2%	66.8%	13.9%	40.8%	62.4%
Renter HH	23,563	14,504	16,653	8,367	9,092	72,180	54,720
Overpaying renter HH	21,896	11,989	9,913	3,050	255	47,103	43,798
%of overpaying renters	92.9%	82.7%	59.5%	36.5%	2.8%	65.3%	80.0%
Total HH	30,239	21,700	28,484	20,288	41,250	141,961	80,422
Overpaying HH	26,677	16,587	16,563	11,010	4,730	75,567	59,827
% of overpaying HH	88.2%	76.4%	58.1%	54.3%	11.5%	53.2%	74.4%

 Table 2-23: Households Paying in Excess of 30% for Housing

Source: 2007-2011 American Community Survey

Some households may not be able to accommodate high cost burdens for housing, but may instead accept smaller housing or reside with other individuals or families in the same home. Although there is more than one way of defining overcrowded housing units, the definition used in the Housing Element is 1.01 or more persons per room, the same definition used in the U.S. Census. It should be noted that kitchenettes, strip or Pullman kitchens, bathrooms, porches, balconies, foyers, halls, half rooms, utility rooms, unfinished attics, basements, or other space for storage are not defined as rooms for Census purposes.

Table 2-24 indicates the extent of overcrowding within the city and county, for Census years 2000 and 2010. Between 2000 and 2010, the number of overcrowded housing units in the city of Fresno decreased 6.7 percent, from 23,662 to 16,051. In the county of Fresno, overcrowded housing units decreased 7.2 percent, from 43,309 to 28,439.

	20	00	2010			
Jurisdiction	Number of Overcrowded Units	Percent of Overcrowded Units	Number of Overcrowded Units	Percent of Overcrowded Units		
city of Fresno	23,662	16.9%	16,051	10.2%		
county of Fresno	43,309	17.1%	28,439	9.9%		

Table 2-24: Overcrowded Housing Units 2000 and 2010

Source: 2010 Census and American Fact Finder.

Overcrowding is typically defined as more than one occupant per room. According to the 2007-2011 American Community Survey, 5.4 percent of owner-occupied homes were considered to be overcrowded and close to 15 percent of renter households were overcrowded. One and half percent of owner occupied units experienced severe overcrowding (Table 2-25) and 6.2 percent of the renter occupied units experienced severe overcrowding. Severe overcrowding is defined as 1.5 persons or more per room. Owner-occupied housing units have historically had a lower incidence of overcrowding than that of rental housing, and this trend continues. Overall, 10.2 percent of households in Fresno were overcrowded and 3.8 percent of households were severely overcrowded.

Tenure Overcrowded/Severely		Units	Percent
Owner Occupied	Overcrowded	4,182	5.4% of Owner Occupied HHs
Renter Occupied Overcrowded		11,869	14.9% of Renter HHs
Total Overcrowded		16,051	10.2% of All HHs
Owner Occupied	Severely Overcrowded	1,131	1.5% of Owner Occupied HHs
Renter Occupied Severely Overcrowded		4,894	6.2% of Renter HHs
Total Severely Overcrowded		6,025	3.8% of All HHs

 Table 2-25: Overcrowded/Severely Overcrowded Households

Source: American Community Survey 2007-2011

Large overcrowded households tend to fall disproportionately in low-income groups. The housing needs of these households are one of the most difficult ones to alleviate. Rent subsidies are available but usually oversubscribed and the typical Fresno apartment is not nearly large enough to accommodate these larger households and it may be several years before most of them will have sufficient incomes to purchase a larger single-family house through the private market.

Housing Quality

In 2007, the City completed a citywide housing quality survey. The housing quality survey point system places structural issues that affect health and safety into one of five categories:

- Sound: Appears new or well maintained and structurally intact.
- Minor: Shows signs of deferred maintenance, or areas that need only one major component such as a roof.
- Moderate: In need of replacement of one or more major components and other repairs, such as roof replacement, painting, and window repairs.

- Substantial: Requires replacement of several major systems and possible other repairs (e.g. complete foundation work, roof replacement/re-roofing, as well as painting and window replacement.)
- Dilapidated: Suffers from excessive neglect and building appears structurally unsound and maintenance is non-existent, is not fit for human habitation in its current condition, may be considered for demolition or at minimum, major rehabilitation will be required.

As shown on Table 2-26 and 2-27, based on the survey, it was estimated that 6.4 percent of housing units were in need of rehabilitation.

Housing Quality	Units	Percentage		
Sound	152,784	93.56		
Minor Rehabilitation Needed	8,221	5.03		
Moderate Rehabilitation Needed	2,030	1.24		
Substantial Rehabilitation Needed	191	0.12		
Dilapidated - Demolition Needed	72	0.04		
Total Units	163,298	100.0		

 Table 2-26: Housing Quality Estimates Based on Actual Total Units

							%	%
Planning	Total	Total Units	%		%	%	Dilapidate	Needing
Area	Units	Surveyed	Sound	% Minor	Moderate	Substantial	d	Work
Bullard	29,541	3,089	92.85	5.47	1.39	0.16	0.13	7.15
Central	4,675	2,224	82.15	15.78	1.48	0.45	0.13	17.85
Edison	7,693	2,786	89.95	9.48	0.18	0.29	0.11	10.05
Fresno	19,702	3,778	93.99	5.45	0.50	0.00	0.05	6.01
Hoover	19,274	3,537	96.13	3.68	0.20	0.00	0.00	3.67
McLane	19,701	3,043	97.08	2.86	0.03	0.03	0.00	2.92
Roosevelt	33,204	3,249	91.47	4.37	3.91	0.25	0.00	8.53
West	12,132	2,871	95.44	0.98	3.59	0.00	0.00	4.56
Woodward	17,376	2,776	99.93	0.00%	0.07	0.00	0.00	0.07
Totals	163,298	27,353	93.56		1.24	0.12		6.44

Table 2-27: Field Survey Tabulation by Planning Area

Note: Field survey tabulations were conducted by Community Planning Area in 2007. At that time, Community Planning Area geographic divisions were used for analysis purposes in the Citys 2025 General Plan and Housing Element. With the comprehensive update to the General Plan, Development Areas replaced Community Planning Areas and are currently (2015) in use in the Fresno General Plan. As these areas differ geographically, no conversion or comparison is available.

The greatest need for rehabilitation remains in the southwest, southeast, and south central areas, all of which are located within designated Community Development Block Grant areas. A majority of the housing stock in these areas are targeted for some form or rehabilitation. Most of the units in these areas were constructed during the 1970s and require lead abatement as well as minor to major rehabilitation. Types of rehabilitation noted for these targeted areas include roof and porch replacement, plumbing upgrades, electrical upgrades, garage restructure, and deferred maintenance items.

It is important to note that this rating is based on a sampling of exterior conditions only. The highest concentration of moderate, substantial and dilapidated housing units is located within the Central Planning Area with nearly 18 percent needing some repair. It should also be noted that the figures represent a significant improvement over the last survey, in 2001. Within the Central Community Area, the portion of units needing work dropped from 60 percent to fewer than 20 percent.

Recognizing the need for housing rehabilitation, the City began operating a Rehabilitation Program to assist owner-occupants with their housing rehabilitation needs. Funding for the program is provided by the HOME Investment Partnerships (HOME) Program and Community Development Block Grant (CDBG) Program and varies annually.

In addition, the City sets aside a small portion of CDBG funds to address properties that have an imminent health and safety issue that must be immediately addressed. These rehabilitation funds pay for eligible items such as roofs, plumbing and electrical problems, water heater replacement, and other structural deficiencies.

According to the 2008-2012 American Community Survey, of the cityos 157,649 total occupied housing units, 2.2 percent represent housing structures that lack complete plumbing and kitchen facilities. These units are clearly uninhabitable for any duration of time and may be of demolition quality. The Census may be undercounting, as it does not necessarily reflect the additional rehabilitation needs for units in foreclosure. To help combat this issue, the City has proposed a program by which it forgoes citation fees (between \$15,000 to \$100,000) for certain structures if a property owner agrees to spend the citation amount on a rehabilitation budget that brings their property back to a habitable or resale condition.

The City has two foreclosure ordinances that address the maintenance of foreclosures in Fresno. Ordinance 10-620 requires owners of property in foreclosure to register their property with the City Code Division and provides for the owners to maintain their properties and not allow the properties to fall into a dilapidated state. Under Ordinance 10-617, property owners are required to actively maintain, monitor, and keep their vacant structures secured. This includes residential, multi-residential, accessory, commercial, or industrial structures.

The City continues its proactive approach to assist low-income households with their rehabilitation needs through rehabilitation programs. The rehabilitation goals for the Housing Element plan period are outlined in Chapter 6. Housing Plan. During the previous planning period (2008 to 2013), the City completed 288 rehabilitation projects, most of which were within the greatest need areas.

Housing Costs

Housing values in Fresno County were hard hit by the 2008 housing market crash. The average single-family home value peaked in 2006 at about \$325,000 and was at its

lowest in 2011 at less than \$150,000. Similarly, the average condominium/townhome value (a small part of the market) peaked at about \$230,000 in 2006 and then sank to \$90,000 in 2011. However, the market began to rebound in 2012 and more recent data suggests that this trend will continue.

Table 2-28 indicates that between 2013 and 2014, home sale prices increased at both the city and county level. In 2014, the median sale price for a home in the City of Fresno was \$190,000. The data indicates that in Fresno housing is still moderately priced, and therefore more affordable in comparison to county and statewide housing.

Year	county of Fresno	city of Fresno
Sale Count	10,411	6,431
2013	\$185,000	\$173,000
2014	\$209,000	\$190,000
% Change	13.0%	9.8%

Table 2-28: 2014 Home Sales

Note: Data not available for unincorporated county. Source: DQ NEWS, http://www.dqnews.com/Charts/Annual-Charts/CA-City-Charts/ZIPCAR14.aspx, 2015

From 2000 to 2006, gross rent in the city rose 39 percent, from \$538 to \$748 (Table 2-29). By 2011, the gain was an additional 22 percent, to \$866. It was estimated that from the 2010 HUD Comprehensive Housing Affordability Strategy (CHAS) dataset, approximately 35,197 of the 78,910 renting households are paying more than 30 percent of their household income and 42,320 are paying between 31 to 50 percent. In 2013, the median rent decreased slightly from that in 2011.

Year	city of Fresno		
2000	\$538		
2006	\$748		
2011	\$866		
2013	\$859		

Table 2-29: Median Gross Rent 2000 - 2011

Source: City-data.com Fresno Residential Rent and Rental Statistics

In absolute terms, gross rents tend to be lower in local jurisdictions than in the State as a whole. For instance, the Fresno city median rent was \$334 lower than the statewide median in 2011. It is assumed that those differences can be attributed to lower land costs in the Central Valley than in larger urban areas of California. Fresno and the surrounding cities have some of the most affordable rents in the State.

HUD¢ Fiscal Year 2014 Fair Market Rent figures for Fresno are outlined in Table 2-30.

Table 2-30: Fiscal Year 2014 Fair Market Rents by Unit Size

		One-	Two-	Three-	Four-	
	Efficiency	Bedroom	Bedroom	Bedroom	Bedroom	

Fair Market Rent	\$630	\$655	\$827	\$1,162	\$1,356	
Source: http://www.huduser.org/portal/datasets/fmr/fmrs/EV2014_code/2014.cummany.odp						

Source: http://www.huduser.org/portal/datasets/fmr/fmrs/FY2014_code/2014summary.odn

Housing Affordability

Housing experts typically recommend that a household spend less than 30 percent of monthly earnings on housing costs. The 2010 HUD CHAS data indicated that 23 percent of the renter household population spent between 30 and 50 percent of their income on gross rent. Income data from HUD CHAS also showed that 37 percent of owners spent between 30 and 50 percent of their income for their mortgage. The 2010 Census data reported the cost of living in Fresno is 21.5 percent less than the California average and 2.9 percent greater than the national average.

Table 2-31 summarizes 2015 HCD-defined household income limits for very low-, low-, and moderate-income households in Fresno County by the number of persons in the household. The table also includes the maximum affordable monthly rents and maximum affordable purchase prices for homes. Households earning the 2014 area median income for a family of four in Fresno County (\$57,900) could afford to spend up to \$1,448 per month on rent without overpaying. A three-person household would be classified as low-income if its annual income was less than \$31,250. This household could afford a \$695 maximum monthly rent.

For renters this is a straightforward calculation, but home ownership costs are less transparent. An affordable price depends on several factors, including the down payment, the level of other long-term obligations (such as a car loan), and interest rates. In practice the interaction of these factors as well as insurance, and taxes allows some households to qualify for homes priced at more than three times their annual income, while other households may be limited to purchasing homes no more than two times their annual incomes. Interest rates, insurance, and taxes are held constant in Table 2-31 in order to determine maximum affordable rent and purchase price for households in each income category. It is important to note that this table is used for illustrative purposes only.

Housing is generally very affordable in Fresno County, relative to the rest of the State. The median home sale price in the city would be affordable to a four-person household earning the median income of \$57,900, as shown in Table 2-31. Even low- and very-low-income households may be able to afford a condominium or small housing unit. Rents are also affordable and as such based on the affordability levels even a low-income family of four can afford the city median gross rent.

Extremely Low-Income	e Household	<u>s at 30% of 2</u>	<u>014 Area Mec</u>	dian Income ((AMI)	
Number of Persons	1	2	3	4	5	6
Income Level	\$12,150	\$13,900	\$15,650	\$17,350	\$18,750	\$20,150
Max. Monthly Gross Rent	\$304	\$348	\$391	\$434	\$469	\$504
Max. Purchase Price	\$49,077	\$56,146	\$63,214	\$70,081	\$75,736	\$81,391
Very Low-Income House	seholds at 5	0% of 2014 A	MI			
Number of Persons	1	2	3	4	5	6
Income Level	\$20,250	\$23,150	\$26,050	\$28,950	\$31,250	\$33,600
Max. Monthly Gross Rent	\$506	\$579	\$651	\$724	\$781	\$840
Max. Purchase Price	\$81,795	\$93,509	\$105,223	\$116,936	\$126,227	\$135,719
Low-Income Househol	ds at 70% of					•
Number of Persons	1	2	3	4	5	6
Income Level for Sale (70% AMI)	\$28,350	\$32,400	\$36,500	\$40,550	\$43,750	\$47,000
Income Level for Rental (60% AMI)	\$24,300	\$27,800	\$31,250	\$34,750	\$37,500	\$40,300
Max. Monthly Gross Rent	\$608	\$695	\$781	\$869	\$938	\$1,008
Max. Purchase Price	\$114,513	\$130,872	\$147,433	\$163,792	\$176,717	\$189,845
Median-Income House	holds at 100	% of 2014 AN	/i	•	•	•
Number of Persons	1	2	3	4	5	6
Income Level	\$40,550	\$46,300	\$52,100	\$57,900	\$62,550	\$67,150
Max. Monthly Gross Rent	\$1,014	\$1,158	\$1,303	\$1,448	\$1,564	\$1,679
Max. Purchase Price	\$163,792	\$187,018	\$210,445	\$233,873	\$252,656	\$271,236
Moderate-Income House	seholds at 1		AMI			
Number of Persons	1	2	3	4	5	6
Income Level	\$44,600	\$50,950	\$57,300	\$63,700	\$68,800	\$73,900
Max. Monthly Gross Rent	\$1,301	\$1,486	\$1,671	\$1,858	\$2,007	\$2,155
Max. Purchase Price	\$210,176	\$240,100	\$270,024	\$324,218	\$324,218	\$348,25
Max. Purchase Price Notes:	\$210,176	\$240,100	\$270,024	\$324,218	\$324,218	\$348

Table 2-31: Fresno County Housing Affordability, 2014

Notes:

Maximum Gross Rent assumes that 30 percent (35 percent for moderate) of income is available for either: monthly rent, including utilities; or mortgage payment, taxes, mortgage insurance, and homeowners insurance.

Maximum Purchase Price assumes 96.5 percent loan at 4.5 percent annual interest rate and 30-year term; assumes taxes, mortgage insurance, and homeownersqinsurance account for 21 percent of total monthly payments.

2014 State Area Median Income for Fresno County is \$57,900.

Source: California Department of Housing and Community Development, 2014; Fresno Multi-Jurisdictional 2015-2023 Housing Element

CHAPTER THREE – LAND FOR HOUSING

Housing SitesIntroduction

The Housing Element focuses on the social and economic concerns of residential development. Provision of housing sites and delivery of urban services are important facets of assessing the overall ability of a jurisdiction to meet housing needs... The goal of. This Chapter is to specifically identifyidentifies the land available to meet the Cityop housing need through 2023. More general population and policy information is available in the Fresno General Plan.

Government Code Section 65583(a) requires local governments to prepare an inventory of land suitable for residential development, including vacant sites and sites having the potential for redevelopment. The inventory of land suitable for residential development shall be used to identify sites that can be developed for housing within the planning period. Government Code Section 65583(a) also requires an analysis of the relationship between zoning and public facilities and services to those sites.



CityView at Van Ness, completed in 2015

Regional Housing Needs Allocation

California General Plan law requires each city and county to have land zoned to accommodate its fair share of the regional housing need. The State Department of Housing and Community Development (HCD)HCD allocates a numeric regional housing goal to the Fresno Council of Governments (FCOG). FCOG is then mandated to distribute the numerical goal among the 15 cities in the region and the County. This share for the FCOG region is known as the Regional Housing Needs Allocation (RHNA). The major goal of the RHNA process is to ensure a fair distribution of new housing construction among cities in the region and the County so that every community may plan for a mix of housing types for all economic segments.

This Housing Element addresses the RHNA for two planning periods:

- The current RHNA planning period which spans 2013-2023
- The lower-income RHNA (referred to as the unaccommodated RHNA or rollover RHNA) from the previous planning period (2008-2013)

The unaccommodated RHNA from 2008-2013 rolled over to the current planning period because HCD found that the City did not make adequate sites available to accommodate the RHNA in the previous planning period.

The housing allocation targets are not building requirements; rather, they are planning goals for each community to accommodate through appropriate planning policies and land use regulations. Allocation targets are intended to ensure that adequate sites and zoning are made available to address anticipated housing demand during the Housing Element planning period.

The sites inventory included in this chapter is also divided into two parts. The first part presents sites to address the Cityos current (2013-2023) RHNA. The second part of the inventory presents sites to address the Cityos unaccommodated RHNA from the previous planning period (2008-2013) consistent with State law (Government Code Section 65584.09). The inventories are presented separately to facilitate tracking of sites throughout the planning period and due to the different criteria each inventory must address under housing element law. Together, the inventories show sufficient capacity to address the Cityos current (2013-2023) and previous (2008-2013) RHNA. No land use or zoning changes are proposed as part of this Housing Element update. The RHNA for each of the planning periods is discussed below.

2013-2023 RHNA (Current Planning Period)

The current RHNA for the FCOG region covers an 11-year planning period (January 1, 2013 to December 31, 2023)¹ and is divided into four income categories: very -low, low,

¹ The Housing Element planning period differs from the RHNA planning period. The Housing Element covers the planning period of December 31, 2015 through December 31, 2023.

moderate, and above moderate. As determined by FCOG, the City of Fresnog allocation is 23,565 new housing units during this planning cycle, with the units divided among the four income categories as shown in Table 3-1.

0		
Income Category	No. Units Required	% Total
Extremely Low (0-30 percent AMI)*	2,833	12%
Very Low (31-50 percent AMI)	2,833	12%
Low (51-80 percent AMI)	3,289	14%
Moderate (81-120 percent AMI)	3,571	15%
Above Moderate (>120 percent AMI)	11,039	47%
Total Units Needed	23,565	100%
Courses Freeze Coursell of Courses and and a		

Table 3-1: Regional Housing Needs Allocation

Source: Fresno Council of Governments, 2014

AMI = Area Median Income

* Note: Pursuant to AB 2634, local jurisdictions are also required to project the housing needs of extremely low-income households (0-30% AMI). In estimating the number of extremely low-income households, a jurisdiction can use 50% of the very low-income allocation. Therefore, the City very low-income RHNA of 5,666 units is split into 2,833 extremely low-income and 2,833 very low-income units.

Progress Towardstoward the 2013-2023 RHNA

Since the RHNA uses January 1, 2013 as the baseline for growth projections for the 2013-2023 RHNA planning period, jurisdictions may count toward the RHNA housing units developed, under construction, or approved since January 1, 2013. current From January 1, 2013 to October 31, 2015, 4,268Consistent with Housing Element Iaw (specifically HCD guidance on AB1233 which allows the City to subtract the number of units approved or constructed since the beginning of the previous planning periodqs baseline date), credits for housing units permitted from 2013 to 2015 are applied to the 2008-2013 unaccommodated RHNA, which is addressed Chapter 4 in the next section. (There is an overlap of two years- 2013 to 2015- for the RHNA cycles.) To avoid double counting credits, only credits from 2016 are applied to the current 2013-2023 RHNA.

From January 1, 2016 to October 31, 2016, 318 December 31, 2016, 1,387 units were approved or permitted (Table 3-2). After counting as credit the units with approved or issued permits, the remaining RHNA need for the 2013-2023 Planning Period is 19,297 23,24722,178 units. Allocation of the remaining need by income category is shown in Table 3-2.

Development Approved/Permits Issued in 2016	Extremely and Very Low- Income (0-50% AMI)	Low-Income (51-80% AMI)	Moderate- Income (81- 120% AMI)	Above Moderate- Income (121%+ AMI)	Total
2016 Various Single					
Family				<mark>923</mark>	923
Lowell Neighborhood	<mark>23</mark>	<mark>6</mark>	<mark>1</mark>	<mark></mark>	30
Lotus/Effie		<mark>2</mark>		<mark></mark>	2
Various Single Family Blackstone/McKinley*	<mark>68</mark>	<mark>22</mark>	1	<mark></mark>	91
VariousOther Multi Family**			341	<mark></mark>	<mark>34</mark> 1
Total Credits	<mark>91</mark>	<mark>30</mark>	<mark>343</mark>	<mark>923</mark>	1,387
2013-2023 RHNA	5,666	3,289	3,571	11,039	23,565
Remaining <mark>2013-2023</mark> RHNA	<mark>5,575</mark>	<mark>3,259</mark>	<mark>3,228</mark>	<mark>10,116</mark>	22,178

Notes:

*Affordability-for foderally-funded projects is based on a declaration of restrictions recorded on the property.

**Affordability for multi-family development that do not have affordability restrictions in place is based on market rents and home sales prices in Fresno that are within the affordability range of both low- and moderate income households.

Source: City of Fresno, 20152016

Included in the 2016 credits is the Blackstone/McKinley project that consists of 8291 affordable multi-family units. Of the 8291 units, 968 will be affordable to extremely low-/very-low income households, 52 will be affordable to very low-income households, 2422 will be affordable to low-income households, and one manager unit will have moderate-income level affordability based on market rate rents in the City. The development project is on a three-acre underutilized site that is currently used for auto repair and sales and used tire sales.

Previous (2008-2013) RHNA Obligations

The Cityos previous Housing Element (2008-2013) committed to rezoning 500 acres of land to permit by-right residential development at a density of up to 20 units/acre and 200 acres to permit by-right residential development at a density of up to 38 units/acre. The expected capacity of the sites to be rezoned far exceeded the capacity needed to meet the 2008 RHNA and was a gross estimate based on anticipated potential associated with a future update to the General Plan. After a comprehensive update to the General Plan (Fresno General Plan, adopted in 2014), the City drafted a new Development Code and, Zoning Map, and Downtown Development Code to establish residential densities of up to 45 units/acre in three Downtown districts, the Multi-Family High Density district, and the Regional Mixed-Use district districts, consistent with the Fresno General Plan. Densities in the Multi-Family Urban Neighborhood district and in the Corridor/Center Mixed-Use district were increased created to allow up to 30 units/acre. In the Downtown Development Code adopted in 2016, unlimited density standards were established in the three downtown designations. The Development Code update resulted in significantly increased potential development capacity. Although the City vacant residential land inventory under the newly adopted

Development Code has a capacity in excess of the Cityos 2008 RHNA commitment, the rezoning was completed at the end of previous planning period, providing limited opportunities for development during the planning period, as required by Housing Element law.

If a jurisdiction failed to make adequate sites available to accommodate the RHNA in the previous planning period, AB 1233 (Government Code Section 65584.09) requires the jurisdiction to identify and *if necessary* rezone sites in the first year of the current planning period to address the unaccommodated lower-income RHNA from the previous planning period. This requirement is in addition to the requirement to identify other specific sites to accommodate the RHNA for the current planning period. The City may not count capacity on the same sites for both planning periods. The City of Fresno must carry over 3,172 extremely- and very low-income units and 3,304 low-income units, for a total of 6,476 lower-income units from the 2008-2014 RHNA, as indicated by HCD in a letter to the City dated August 11, 2016 (corrected November 1, 2016).

	Extremely and Very Low Income (0-50% AMI)	Low Income (51-80% AMI)	Moderate Income (81- 120% AMI)	Above Moderate Income (121%+ AMI)	Total
2008 RHNA	4,912	3,304	3,651	9,100	20,967
Credits from the 2008 Housing Element and 2009 Housing Element Amendment (as approved by HCD)	1,740*			548*	2,288
Remaining 2008 RHNA	3,172	3,304	3,651	8,552	
Unaccommodated 2008 Lower-Income RHNA**	6,476			N/A	

Table 3-3: Unaccommodated 2008 RHNA Obligation

Notes:

*Includes only credits approved by HCD.

**If a jurisdiction failed to make adequate sites available to accommodate the RHNA in the previous planning period, AB 1233 (Government Code Section 65584.09) requires the jurisdiction to identify and *if necessary* rezone sites in the first year of the current planning period to address the unaccommodated lower-income RHNA from the previous planning period. This requirement is in addition to the requirement to identify other specific sites to accommodate the RHNA for the current planning period. The City may not count capacity on the same sites for both planning periods. Table 3-3: Unaccommodated 2008 RHNA Obligation only the lower income RHNA to be rolled over to the subsequent planning period.

Progress Towards the 2008-2013 RHNA

Because the 2008 RHNA used January 1, 2006 as the baseline for growth projections for the planning period, the City may count toward the 2008 RHNA housing units developed, under construction, or approved since January 1, 2006. Consistent with Housing Element law and guidance from HCD, credits for housing units built, approved, or permitted up until December 31, 2015 are applied to the 2008 unaccommodated RHNA. To avoid double counting credits, credits for housing units developed, under

construction, or approved in 2016 only are applied to the 2015 RHNA (see previous section).

From January 1, 2006 to December 31, 2015, 1,8171,603 lower-income units were approved or permitted (Table 3-4). After counting as credit the units with approved/entitled or issued permits, the remaining unaccommodated lower-income RHNA for the 2008-2013 planning period is <u>4,6594,873</u> units. Allocation of the remaining unaccommodated need by income category is shown in Table 3-4.

Development	Extremely and	Low-Income	Moderate-	Above Moderate-	
Approved/Permits Issued by Year	Very Low-Income (0-50% AMI)	(51-80% AMI)	Income (81- 120% AMI)	Income (121%+ AMI)	Total
2006	(*********	,	, ,	, ,	
Various Single Family					
(Affordable)		21			21
Sierra Gateway I					
Senior Residence	79			1	80
Brierwood Court	22	51		2	75
Various Single					
Family/Multi Family					
(Market Rate)				1,982	1,982
2006 Subtotal	101	72		1,985	2,158
2007					
Various Single Family					
(Affordable)	1	19			20
Village at Kings					
Canyon	11	37			48
Geneva Village	28	111		3	142
H Street Lofts			6	20	26
Various Single					
Family/Multi Family					
(Market Rate)				2,164	2,164
2007 Subtotal	40	167	6	2,187	2,400
2008					<u>,</u>
Various Single Family					
(Affordable)	1	13			14
Oak Park Senior					
Villas	32	32		1	65
Vagabond Lofts			9	29	38
Various Single					
Family/Multi Family					
(Market Rate)				1,563	1,563
2008 Subtotal	33	45	9	1,593	1,680
2009		10	-		
Various Single Family	8	13	2		23

Table 3-4: Credit Towards the Unaccommodated 2008-2013 RHNA

Development Approved/Permits Issued by Year	Extremely and Very Low-Income (0-50% AMI)	Low-Income (51-80% AMI)	Moderate- Income (81- 120% AMI)	Above Moderate- Income (121%+ AMI)	Total
(Affordable)					
Tanager Springs I	37	37			74
Tanager Springs II	39	39		2	8
Fultonia		8		31	3
Fulton Village			13	48	6
Broadway Lofts			5	17	2
Summer Hill Place	35	14		1	5
Mayflower Lofts			-	18	1
Various Single Family/Multi Family (Market Rate)				1,257	1,25
2009 Subtotal	119	111	20	1,374	1,62
2010					
Van Ness		3	2	15	2
Trinity	20			1	2
Parc Grove					
Commons	67	146		2	21
Iron Bird Lofts			16	48	6
Various Single Family/Multi Family (Market Rate)				997	99
2010 Subtotal	87	149	18	1,063	1,31
2011					
Various Single Family (Affordable)	4				
Renaissance at Santa					-
Clara	69 67	 		1	7
Sierra Gateway II Parc Grove	<mark>67</mark>	── ┼			<mark>6</mark>
Commons NW	<mark>75</mark>	<mark>72</mark>			<mark>14</mark>
Bridges at Florence	18	15		1	3
Various Single Family/Multi Family					
(Market Rate)				1,095	1,09
2011 Subtotal	<mark>91</mark>	<mark>15</mark>		<mark>1,097</mark>	<mark>1,20</mark>
2012		г			
Various Single Family (Affordable) Various Single	5				
Family/Multi Family (Market Rate)				3,248	3,24
2012 Subtotal	5			3,248	3,25

. 41

Development Approved/Permits Issued	Extremely and Very Low-Income	Low-Income (51-80%	Moderate- Income (81-	Above Moderate- Income	T . (.)
by Year 2013	(0-50% AMI)	AMI)	120% AMI)	(121%+ AMI)	Total
Fultonia West/Cedar					
Heights*	34	10	1		45
Sierra Gateway II*	33	34	I	1	<mark>67</mark> 68
Parc Grove NW*	121	26			147
CityView*	3	41			44
Laval/Belgravia					
Street*		9			9
415 Calaveras*		1			1
Various Single Family				<mark>1.159</mark> 924	<mark>1,159</mark> 924
Various Multi Family**			<mark>111</mark> 50		11150
2013 Subtotal	191	121	51	<mark>925</mark>	1.288
2014			<u> </u>	<u></u>	.,200
Plaza Mendoza*	13	<mark>117</mark>	2		<mark>132</mark>
Pacifica SW Lofts				4	4
Various Single Family				566	566
			200005		200205
Various Multi Family**			390 285		390285
2014 Subtotal	<mark>13</mark>	<mark>117</mark>	<mark>287</mark>	<mark>570</mark>	<mark>987</mark>
2015	40	10	2		55
Fresno Edison Apts.*	43	10	2		55
Fresno Edison Apts.	43	20			63
Plaza Mendoza*	43	20 117			
South Fulton****	10		40	1	51
Various Single Family				833	833
Various Multi Family**					3444
Various Projects			TTTU		0.1.1
(Approved)**			<mark>280</mark>	30 4	58 4
2015 Subtotal	<mark>96</mark>	<mark>30</mark>	86	834	1,046
Total Credits Unaccommodated Lower Income 2008	<mark>776</mark>	<mark>827</mark>	<mark>477</mark>	<mark>14,876</mark>	<mark>16,956</mark>
RHNA***	3,172	3,304	NA	NA	6,476
Remaining Unaccommodated Lower Income 2008					
RHNA	<mark>2,396</mark>	<mark>2,477</mark>	<mark>NA</mark>	<mark>NA</mark>	<mark>4,87</mark> 3

Table 3-4: Credit Towards the Unaccommodated 2008-2013 RHNA

				Above	
Development	Extremely and	Low-Income	Moderate-	Moderate-	
Approved/Permits Issued	Very Low-Income	(51-80%	Income (81-	Income	
by Year	(0-50% AMI)	AMI)	120% AMI)	(121%+ AMI)	Total

Notes:

Credits from 2006 to 2012 are based on building/permitting activity report from Annual Housing Element Progress Reports with edits made in 2017 to ensure accuracy (e.g. correcting discrepancies and identifying units that were credited in subsequent years). ded projects is based on a declaration of restrictions recorded on the *Affordability for units in these developments for a property.

**Affordability for multi-family development that do not have affordability restrictions in place is based on market rents and home sales prices in Fresno that are within the affordability range of both low- and moderate income households.

**If a jurisdiction failed to make adequate sites available to accommodate the RHNA in the previous planning period, AB 1233 (Government Code Section 65584.09) requires only the lower income RHNA to be rolled over to the subsequent planning period. ** This is the only project in the list that has an approved entitlement permit, but does not yet have a building permit. Source: City of Fresno, 20152017

Residential Land Inventory

State law requires that jurisdictions demonstrate in the Housing Element that the land inventory is adequate to accommodate that jurisdictions share of the regions projected growth (RHNA). HCD found that the City did not make adequate sites available to accommodate the RHNA in the previous planning period (2008-2013) and as such, that unaccommodated RHNA must be addressed in this Housing Element. The remainder of this Chapter will describe two residential land inventories:

- 2013-2023 (current Housing Element cycle) •
- 2008-2013 (previous Housing Element cycle %ollover+) •

As stated earlier, the inventories are presented separately to facilitate tracking of sites throughout the planning period and due to the different criteria each inventory must address under housing element law.

Section I: Residential Land Inventory (2013-2023 RHNA)

The cityFresno has many mostly vacant residential development opportunities with sufficient capacity to meet and exceed the identified housing need for 2013-2023 (Figure 3-12). The opportunities shown in this inventory consist of vacant land in residential, mixed-use sites, and commercial districts that allow residential development. Cap-and-Trade sites, pending project sites, and underutilized sites also provide opportunities for residential development. Altogether, these sites ensure that adequate sites beyond the remaining RHNA are provided for in the planning period. There are No identified constraints on these sites that would prevent development or reuse during the Housing Element period. Sites to meet the 2008-2013 RHNA are presented separately in the next section.

Land Inventory Considerations

Realistic Capacity

Consistent with State HCD Guidelines, the methodology for determining realistic capacity on each identified site must account for land use controls and site improvements. Minimum allowed densities are used to calculate realistic capacity for most of the sites included in the land inventory (consistent with California Government Code 65583.2[c][1]). The Fresno General Plan and Development Code establish minimum densities in most residential and mixed-use designations and districts. The Citys land use regulations provide a range of densities for single-family (up to 12) units/acre, without density bonus), multi-family (up to 45 units/acre, without density bonus), and mixed-use (up to 45 units/acre, without density bonus) to accommodate a range of housing options. Two commercial districts (CMS-Commercial Main Street and CR-Commercial Regional) allow for stand-alone residential development at densities of up to 16 units/acre. The commercial districts do not have a minimum density; as suchthus, realistic minimum densities are calculated at 75 percent of the maximum allowed density to calculate a realistic capacity for those sites. Sites for the two commercial districts make up only a very small portion (two percent) of the entire sites inventory to meet the 2013-2023 RHNA.

Due to the very-low-density nature of the RS-1 and RS-2 residential single-family districts (allowing up to 1.2 and 2.2 units/acre, respectively), maximum densities have been used to calculate capacity for those districts.

Overall, the general use of minimum densities provides a very realistic, and perhaps somewhat conservative, approach, as many developments in the cityFresno can achieve much higher densities by developing through development at the maximum density range, and even more density through itsthe Citycs affordable housing and Transit Oriented Development (TOD) density bonus programs.

To calculate realistic capacity on mixed-use sites, the City again took a conservative approach based on minimum densities allowed in the newly adopted Development

Code. Minimum densities for land zoned for mixed-use are 12 units/acre for Neighborhood Mixed-Use (NMX), 16 units/acre for Corridor/Center Mixed-Use (CMX), and 30 units/acre for Regional Mixed-Use (RMX). Minimum densities do not apply on sites smaller than 20,000 square feet in size, located furtherfarther than 1,000 feet from a planned or existing Bus Rapid Transit (BRT) route, or thosefor which submit a Development Permit application was submitted prior to January 1, 2019. Nevertheless, Table 3-5 indicates that in the past three years, mixed-use densities on approved projects have averaged about 45 units/acre, including two projects achieving over 60 units/acre on sites less than one acre in size. Specifically, one development on a lot smaller than 20,000 square feet was able to achieve 118 units per acre. The CityView development at Van Ness Avenue and Inyo Avenue is owned and managed by the Fresno Housing Authority and consists of 45 affordable workforce housing units in a mixed-use setting.

Address	Description	Acres	# of Units	Density	Year Approved
Van Ness and Inyo					
Avenues (CityView)	Mixed-Use Residential	0.38	45	118	2012
541/545 North Fulton					
Street	Mixed-Use Residential	0.81	30	37	2013
1502/1560 Fulton St./1505	Condominium Mixed-				
Van Ness Ave.	Use	2.3	80	35	2013
120 North Fulton Street	Mixed-Use Residential	0.73	23	32	2015
1001-1011 North					
Blackstone Ave.	Mixed-Use Residential	0.24	2	8	2015
-829/835 Fulton and Inyo					
Street	Mixed-Use Residential	0.79	50	63	2015
Developer, Upside	Commercial/Residential				Proposed
Enterprises, LLC	Mixed-Use	1.46	70	48	in 2015
· · · · · · · · · · · · · · · · · · ·	Total	6.71	300	45	

Source: City of Fresno, 2015

Mixed-use sites in the 2013-2023 Sites Inventory account for only 3229 percent of all residential capacity identified. For the mixed-use designations, residential stand-alone uses are allowed by -right, and minimum densities are established to ensure that development is consistent with the character and density established in the Fresno Development Code. The City mixed-use designations have a minimum density and call for mandatory residential uses in addition to commercial development, however there is. However, a five-year grace period applies, allowing standalonestand-alone commercial in these zones on lots less than 20,000 SF in area, projects furtherfarther than 1,000 feet from a planned or existing BRT route, and projects for which submit a Development Permit application is submitted prior to January 2019. The Commercial Main Street (CMS) and Commercial Regional (CR) zone districts de-allow stand-alone commercial development.

City of Fresno Housing Element

Recent development trends in Fresno reflect a high demand for residential development, which has resulted in developments that emphasize residential development over exclusively non-residential developments. Most mixed-use projects that have been approved or are in the development process are primarily residential, with just enough ground-floor retail to occupy the ground floor. All of the developments listed in Table 3-5 follow this development pattern (primarily residential). For example, the CityView project included a gym/health club on the ground floor, and the 541/545 North Fulton Street and 120 North Fulton Street projects included live/work units as the non-residential component. The 829/835 Fulton Street project proposes several small commercial tenants such as a café and restaurant. Even with the provision of groundfloor commercial space, most of these developments have been able to achieve or exceed the maximum allowable residential densities, further demonstrating the strength of residential development over commercial development in Fresno. Staff anticipates that this trend will continue, and land zoned for mixed-use will achieve residential densities at or above the maximum allowed (as shown on Table 3-5). Several identified sites are located in the Downtown Planning Area and the Inner City Development Policy Area (Figure 3-1). In an effort to promote infill development at the cityos core, priority processing is available for the construction of new housing in the Downtown Planning Area. This includes the processing of completed plans, consistent rezoning, and Development and Conditional Use Permit applications for permitting within an average of 75 working days. In the Inner City Area, the City provides reduced application fees and priority processing for single- and multi-family projects. use will achieve residential densities at or above the maximum allowed (as shown on Table 3-5).

To further incentivize mixed-use development, the City has, in addition to new mixeduse zones, Downtown Development Code, and its Density Bonus program, established a Transit-Oriented Development (TOD) Height and Density Bonus which can double the allowed maximum density for a site. The purpose of the TOD Height and Density Bonus is to provide flexibility for projects that promote walkability, livability, and transit ridership near stations for Bus Rapid TransitBRT and other enhanced transit service. The TOD height and Density Bonus may be used in combination with an Affordable Housing Density Bonus. For qualifying project sites, the bonus height may exceed the Base District height by 25 percent. The bonus density may exceed that of the Base District by 100 percent. The City allows a project to exceed the maximum height and/or the maximum residential density of the Base District if all three of the following criteria are met:

- The project site is located entirely within an MX District.
- The project site is located within 500 feet of an existing or planned Bus Rapid Transit station or a station for a similar enhanced transit service as determined by the Review Authority.
- The project will provide one of the following public benefits:
 - o A Public Plaza; or
 - Qualifying public art; or
 - 90 percent or greater frontage coverage along the street which features the Bus Rapid TransitBRT route or other enhanced transit route.

Downtown Sites

Zoning standards for the Downtown districts are in the process of being established and are projected to be in place by mid-2016. In the interim, the City has adopted a Zoning Designation Translation Table that identifies the applicable standards in the newly adopted Development Code which correspond to the parcel's existing zoning designation. The use of the Zoning Designation Translation Table allows for continued development activity prior to incorporating the new Downtown zoning districts. Included in the inventory are only Downtown sites that have RMX. Regional Mixed-Use standards in place during the interim period and will have similar standards once the Downtown development standards are adopted.

Downtown sites with interim RMX zoning allow residential development by right and have a base zoning density of 30 to 45 units per acre. The Downtown zoning standards will contain a residential capacity limit for the area of 9,000 units with unlimited density on Downtown properties. After new Downtown zoning is in place, additional capacity will be available on other vacant sites not identified in this sites inventory, allowing residential development where it was not previously permitted. The sites inventory includes a capacity of just 1,458 units in Downtown, which represents just four percent of the total sites in the inventory. Due to the small number of Downtown sites included in the inventory, the expected residential capacity limit in the Downtown will not limit residential development potential during the planning period. In fact, because there will be no density limits for Downtown properties once the new standards are in place, the Downtown sites included in this inventory will have a much higher capacity potential than indicated in the inventory. To facilitate higher density mixed use development in the downtown, an environmental impact report is being prepared to environmentally assess the pending downtown plans and code so that new development would not require further environmental analysis, further streamlining and facilitating new development in Downtown.

In 2016, the City adopted the Downtown Development Code (DDC), an amendment to the Citywide Development Code, which put into place criteria to encourage the development of Fresnot downtown. The DDC presents a new set of development standards that allow a range of development types and offer very clear and detailed parameters that establish a high degree of predictability in the project review process. Three new zoning districts have been created for the urban core of Downtown: DTC-Downtown Core, DTG- Downtown General, and DTN- Downtown Neighborhood. Most sites in the Downtown area are included in the 2008-2013 Residential Land Inventory presented in the next section, along with more detailed information about the DDC and the expected densities in Downtown. Only a few sites are included in this 2013-2023 inventory; capacity from these sites represents less than two percent of the total land inventory to meet the 2013-2023 RHNA. To promote infill development within the core, priority processing is available for the construction of new housing in the Downtown Planning Area. This includes the processing of completed plans, consistent rezoning, and Development and Conditional Use Permit applications for permitting within an

average of 75 working days. In the Inner City Area, the City provides reduced application fees and priority processing for single- and multi-family projects. Some Downtown sites in focused areas require a small retail component on the ground floor to enhance the walkability of Downtown and provide amenities for residents. The DDC standards have established an exciting opportunity for redevelopment and intensification with the removal of density limits and allowing building heights up to 15 stories.

Densities Appropriate for Accommodating Lower Income Housing

The capacity of sites that allow development densities of at least 30 units/acre are credited toward the lower-income RHNA-based on, pursuant to State law. The California Government Code states that if a local government has adopted density standards consistent with the population based criteria set by State law (at least 30 units/acre for the City of Fresno), State HCD is obligated to accept sites with those density standards (30 units/acre or higher) as appropriate for accommodating the jurisdiction¢ share of regional housing need for lower-income households. Per Government Code Section 65583.2(c)(3)(B), the-Cityœ RM-2 Multi-Family Urban Neighborhood, RM-3 Multi-Family High Density, three downtown districts (DTC Downtown Core, DTG Downtown General, and DTN Downtown Neighborhood)), and two mixed-use designations (CMX Corridor/Center Mixed-Use and RMX Regional Mixed-Use) are consistent with the default density standard (30 units/acre) for metropolitan jurisdictions such as Fresno and. Therefore, these parcels are considered appropriate to accommodate housing for lower-income households consistent with Government Code Section 65583.2(c)(3)(B).

Sites zoned at 12 to 16 units/acre are credited towards the moderate-income RHNA as the market rents in Fresno are within the affordability range of low- and moderate-income households. A sampling of rents for multi-family developments that were developed at the 12 to 16 units/acre range show that one-bedroom unit monthly rents are in the high \$600s and two-bedroom unit rents range from \$815 to \$1,297.² The weighted average for rents in the developments sampled was \$1,022. Comparing these rents to the housing affordability levels presented in Table 2-33 of this Housing Element confirms that the rents are affordable to low- and moderate-income households. Specifically, one-bedroom units are affordable to smaller, low-income families (up to 70 percent of the Area Median Income)), and two-bedroom units are affordable to some lower-income households-and. All moderate-income households (up to 100 percent of the Area Median Income).) can afford the rents.

Suitability of Small and Large Sites

Development of parcels of at least one acre in size is desirable in terms of construction economies and effective use of State or federal grants. However, in older parts of the city, the subdivision pattern has resulted in many lots under one acre in size. The Sites Inventory includes 431.7 acres of vacant and underutilized sites that are less than one acre in size (representing just 9.9 percent of all residential capacity on vacant and underutilized sites). Small sites present the opportunity for development on the existing

² City of Fresno, November 2015.

sites or lot consolidation into larger projects. There are Many opportunities for lot consolidation exist on surrounding identified sites, but because this sites inventory focuses primarily on vacant land, underutilized or underdeveloped properties adjacent to the sites are not often identified. In Fresno, residential developments on sites of less than acre in size are common. Table 3-5 lists recent mixed-use developments, five of which were developed on lots less than one acre in size. The CityView development was developed on a lot just over a-one-third of an acre in size and was able to achieve 45 units at densities a density of 118 units per acre. Of the 21 multi-family developments approved since 2012, more than one-half (12 developments) had lot sizes of less than one acre in size. Residential development on sites of one acre or less have been, and continue to be, a key component of the Cityos housing production. To help improve residential development efficiency and increase housing production in central areas of Fresno, the City offers priority processing for new housing in the Downtown Planning Area and a TOD Height and Density Bonus for projects that promote walkability, livability, and transit ridership near stations for **Bus Rapid TransitBRT** and other enhanced transit service. To facilitate lot consolidation throughout the city, Fresno allows voluntary parcel mergers, which permit the combining of parcels without going through the parcel map or lot line adjustment process. In addition, in order to facilitate lot consolidation, the City has reduced the application fee from \$5,360 to \$627, which will gowent into effect July 1, 2016.

The Sites Inventory includes 2,644 acres of vacant and underutilized sites that are over 10 acres in size (53.8 percent of all residential capacity on vacant and underutilized sites). To encourage a strategic approach to the development of large sites and to facilitate the development of housing, a new program in the Housing Plan encourages the development of large sites through the phasing of development and related public improvements, and where applicable, through the Specific Plan process.

Unit Capacity	Extremely/ Very Low	Low	Moderate	Above Moderate	Total
Vacant Residential Sites	5,569		3,979	13,457	23,005
Vacant Non-Residential Sites					
(Mixed Use or Commercial)	8,433		1,229		9,662
Underutilized Residential Sites	143			162	305
Underutilized Non-Residential					
Sites (Mixed Use or					
Commercial)	1,063		25		1,088
Cap and Trade Fund Sites	440				440
Potential Infill Project Sites			483		483
Total	15,648		5,716	13,619	34,983

Table 36: Summary of Residential Sites Inventory (2013-2023 I

Residential Land Inventory (2013-2023) Summary

Vacant Land Inventory

Identification of vacant residential and mixed-use land was based on the 2008 Housing Element sites inventory, with developed and non-viable sites removed and additional sites identified. The sites inventory is limited to sites that are at least one-eighth of an acre in size. The inventory of vacant residential and mixed-use land (including sites in the BRT corridors) totals 4,,318.5 acres. These vacant properties, summarized in the first two rows of Table 3-6, have the potential to yield 32,667 units. (See Appendix B for detailed sites table, including parcel-specific information.) Vacant land in the higherdensity multifamily residential districts, Downtown districts, and the Citys mixed-use districts have capacity for over 14,002 units at densities appropriate for accommodating lower-income housing (at least 30 units/acre). The <u>Cityes</u> commercial and mixed-use districts that are represented in the vacant sites inventory allow single-family and multiunit residential development by right, either alone or in combination with other permitted uses. The capacity for close to 5,208 units on vacant land is provided in several designations that allow 12 to 16 units/acre and are credited towards the moderateincome RHNA. There is capacity for 13,457 above moderate-income units in the Cityes single-family residential districts, primarily on vacant land in the RS-4 and RS-5 districts. While several vacant sites are designated for Residential Estate, no capacity is identified on those sites due to the very low density nature of the district, combined with the size of the sites. Those sites are included in the sites inventory and on the sites inventory map, as they present opportunities for consolidation into larger developments in the future.

The City of Fresnot newly adopted Development Code includes three mixed-use districts. One of the key goals in the mixed-use districts is to facilitate mixed-use residential development at increased densities and intensities in key locations such as along Bus Rapid Transit (BRT) corridors. The City incentivizes development along BRT corridors through the Transit-Oriented Development (TOD) Height and Density Bonus. This density bonus provides flexibility for projects that promote walkability, livability, and transit ridership near stations for Bus Rapid TransitBRT and other enhanced transit service. The sites inventory identifies vacant sites with a minimum capacity for 1,745 units located within a BRT corridor.

Underutilized Sites

In addition to vacant sites, future housing units can be accommodated on underutilized lots currently developed at less than the maximum permitted density. Many of the identified sites are located in areas intended for high-density development, yet the sites are developed with single-family homes or older and vacant commercial or industrial buildings. While many more underutilized land opportunities exist in Fresno, the sites included in the inventory have been specifically selected due to their high potential for redevelopment based on current uses, allowed densities, and local development trends. The sites inventory includes 51 acres of underutilized residential properties with the potential for development of at least 1,393 dwelling units (1,368 units on properties with

appropriate densities to facilitate lower-income housing). Appendix B identifies the underutilized sites and provides a detailed description of current uses.

Cap and Trade Funds Sites

The Budget Act of 2014 appropriated \$130 million from the Greenhouse Gas Reduction Fund (GGRF) to develop and implement the Affordable Housing and Sustainable Communities (AHSC) Program. Accompanying legislation (SB 862) apportions 20 percent of GGRF annual proceeds to the AHSC beginning that began in FY 2015-16. The GGRF is sometimes referred to as the % ap and Trade Fund.+The AHSC funds land -use, housing, transportation, and land preservation projects to support infill and compact development that reduces greenhouse gas (--(GHG-)) emissions. These projects facilitate the reduction of the emissions of GHGs by improving mobility options and increasing infill development, which decrease vehicle miles traveled and associated areenhouse gas and other emissions, and by reducing land conversion, which would result in emissions of greenhouse gases. The programs awards are determined with a points formula-and; 0.25 points are awarded to projects that directly implement a policy in a long-range planning document (General Plan/Specific Plan, etc), including new development on sites contained withinin the housing elementors sites inventory. In Fresno, two projects on underutilized and vacant sites, and still in the development process, may consider seeking Cap and Trade Funds:

 Fancher Multifamily and Fancher Senior Housing developments include 240 affordable multi-family and 200 affordable senior housing units. The 440 affordable units are approved and projected for development on a 91-acre vacant site.

South Fulton Project is a mixed use project on a 0.77-acre underutilized site. The first phase of the project anticipates development of 50 units, 10 of which will be affordable to very low-income households. The site is currently in use as a parking lot and vacant building both of which are proposed to be removed. Subsequent phases of the project will include 144 additional residential units.

- One project, Hotel Fresno, has already been approved for Cap and Trade Funds. The Hotel Fresno is a vacant historic hotel on a 0.89-acre site. The rehabilitation project currently under development includes 79 multifamily units to be located on floors 2 through 7 of the vacant hotel. Of those units, 29 will be affordable to very low income households and 11 will be affordable to low income households
- The Hotel Fresno Cap and Trade Fund site is presented in the next section under the 2008-2013 Residential Land Inventory.

Sites with Potential Infill Projects

TwelveSix sites with potential development projects are included in the sites inventory. The sites are currently vacant or underutilized. The potential infill project sites are included although there is no certainty those units will be developed, as the proposals have not been approved. In place of usingFor sites where the total developer has estimated the number of units that could be included in the potential, those estimates

are used for realistic capacity. For projects with no development proposals, or estimates, realistic capacity for the sites based on minimum allowed density is used to calculate realistic capacity. In most cases the estimated capacity and density of the proposed projects exceed the minimum allowed by the sites allowed. Since there is no guarantee that the projects will be approved or developed, using a realistic capacity ensures that in the case a proposed development falls through, the sites are still available to accommodate those identified units.

While the projects are proposed at densities that are appropriate to accommodate housing affordable to moderate- and lower-income households, the developers have not yet indicated if the projects will include affordable units and rent/mortgage costs are not yet known. As such, the units are allocated as affordable to moderate-income households, as are other multi-family units in this sites inventory that allow between 12 and 16 units per acre. These sites are often located in areas where the Cityos TOD height and density bonus would apply (effectively doubling the allowable density of a site), plus have the ability to access an affordable housing bonus. To provide a conservative inventory, the minimum densities are utilized to calculate capacity here. At a minimum, the twelvesix sites with potential infill projects can yield 1,081483 units, mostly on sites with higher-density mixed-use zoning.

- The Blackstone/Olive potential infill project is estimated to provide 91 multifamily units on 1.89 acres at a density of 48 units per acre. The site allows densities of 12 to 16 units per acre by right, plus additional capacity through the provision of density bonuses. The site is partially vacant, with an empty commercial building and parking lot. The capacity for the site identified in this Housing Element is based on minimum allowed density—: 23 units.
- The Blackstone/Clinton potential infill project is estimated to provide 122 multifamily units on 4.03 acres at a density of 30 units per acre- (based on a preliminary developer proposal). The site is partially vacant with a few empty commercial and residential structures.
- The Van Ness/Stanislaus potential infill project is estimated to provide 70 multifamily units at a density of 42 units per acre. The site allows densities of 30 to 45 units per acre and is vacant.
- The South Stadium Phase 3 potential infill project is estimated to provide 141 multifamily units on a 2.69-acre site at a density of 52 units per acre- (based on a preliminary developer proposal). The site is part of a multi-phase major residential and commercial mixed use around Chukchansi Park.
- The JCPenneyJ.C. Penney potential infill project is estimated to provide 40 multifamily units on 0.55 acres at a density of 73 units per acre. The site allows densities of 30 to 45 units per acre (plus density bonuses). The housing units are expected to be developed within a vacant building. The minimum capacity for the

site based on minimum allowed density (and the capacity identified in this Housing Element) is 17 units.

- The 1743 and 1752 L Street potential infill project is estimated to provide 20 multifamily units on 0.34 acres at a density of 58 units per acre. The site allows densities of 30 to 45 units per acre and is vacant. The minimum capacity for the site based on minimum allowed density is 10 units.
- The 3143 E. Matoian Way potential infill project is a senior housing development at California State University, Fresno. While located adjacent to the collegeuniversity campus, the units will be designed as senior housing available to the public. The potential project is on 3.65 acres and has a density of 36 units per acre. Since the site is on land owned by Fresno-Statethe university, the development is not subject to the Cityos zoning regulations and therefore has no density requirements or restrictions. The minimum realistic capacity identified in this Housing Element (110 units) is based on 30 units per acre or 67 percent of maximum to reflect the typical minimum density for higher-density and mixed-use sites. The project is proposed by the university to include 130 units. The site is vacant.

The site below does not have a current mixed use proposal, but was included because it is located on a designated transit corridor (Shaw Avenue) and has a large vacant building:

The 4063 W San Jose potential infill project could provide 527 multifamily units on 17.58 acres at a density of 30 units per acre. The site allows densities of 30 to 45 units per acre and includes a large vacant building and a parking lot. The minimum capacity for the site based on minimum allowed density is 528 units.

Table 3-7 Sites Inventory Summary Table (2013-2023 RHNA) Residential Density BRT Est. Est. (du/ac) -Corridors Nbrhds-Nbrhds South DA-1 Down--South of Industrial DA-1 DA-2 DA-2 DA-4 Affordability (Outside North of Total Zoning **General Plan** Acres Level town Downtown) Shaw Shaw Area North South North South West Capacity 0-0.2 Residential Residential Low Above Estate Density 3.57 Moderate --------------------------Residential Single Family, 0-1.2 Extremely Low Residential Low Above 7 Density Density 11.85 Moderate 4 2 13 ---------Residential Single Family, 0-2.2 Very Low Residential Low Above 13.23 19 8 Density Density Moderate -----27 ------------Residential 0.2-3.5-Single Family, Residential Low Above Low Density Density 106.<mark>85</mark> Moderate 6 6 12 ---------------------Residential Single Family, Residential 3.5-6 Medium Low Medium Low Above 1229.48 709707 276 1.654 271 260 4 339 337 Density Density Moderate 1.168 1 ------Residential Residential Medium Single Family, Density/Downto 5-12 Medium Above wn Density Neighborhoods 1,.,798.58 Moderate 675671 1,097 2,796 5 2,810 1,422 --267 9072068 ------Residential Multi-Family, Residential Medium High Medium High 12-16 3928871 Density Densitv 32322.67 Moderate ------1,743 1.330273 ---697 158 ---------Residential Multi-Family. Residential 16-30 4,9745,19 Urban Urban Verv Neighborhood Neighborhood 3323.19 Low/Low 1,521683 9461,003 1,676 718 113 ---------------3 Residential 30-45 Multi-Family, Residential Very 22-469 1172681 High Density High Density 22.70 Low/Low 158 523 -----------------

City of Fresno Housing Element

Zoning	General Plan	Acres	Residential Density (du/ac) – Affordability Level	Down- town	BRT Corridors (Outside Downtown)	Est. Nbrhds . North of Shaw	Est. Nbrhds South of Shaw	South Industrial Area	DA-1 North	DA-1 South	DA-2 North	DA-2 South	DA-4 West	Total Capacity
Mobile Home Park	Residential Medium High Density	9.03	12-16 Moderate										108	108
Downtown Core≛	Downtown Contral Business District Core	3.26	30-45 No Density Limit Very Low/Low	477 158										477 158
Downtown General*	Downtown Central Business District	10.14	30-45 Very Low/Low	30 4	_	_	-	_	-	_	_	_	_	304
Downtown Neighborhood≛	Various Downtown DesignationsNe ighborhood	4.38	30-45 No Density Limit Very Low/Low	677 409										677 409
Neighborhood Mixed Use	Various Downtown/ Mixed Use Designations	78.16	12-16 Moderate	673 747	97 7		257							1¦ 027 011
Corridor/ Center Mixed Use	Mixed Use Corridor/ Center	246.88	16-30 Very Low/Low		78	425	1,311		1,649	487				3,950
Regional Mixed Use	Mixed Use Regional	173.60	30-45 Very Low/Low	10	1,287 759	391	116 56		3,532 4, 001					5 <mark>336</mark> 207
Commercial - Main Street	Commercial Main Street	7.10	12-16 Moderate				68 85							68 85
Commercial - Regional	Commercial Regional	116.30	12-16 Moderate		440	303								743
Public Institutional	Public Facility College	3.65	30-45 Project Based Affordability			110								110
	Total	4,474.50		2,816 1, 985	1, 902 284	6, 486 646	8,029 7,96 4	5	11,109	4,962	277	373	378	36,337 34, 983

*Notes:

1. The capacity of sites that allow development densities of at least 30 units per acre are credited toward the lower income RHNA based on State law, which obligates HCD to accept sites with that this density standardsstandard (30 units/acre or higher) as appropriate for accommodating the jurisdictions share of regional housing need for lower income households.

Table 3-7 Sites Inventory Summary Table (2013-2023 RHNA)

			Residential Density (du/ac) – Affordability	Down-	BRT Corridors (Outside	Est. Nbrhds . North of	Est. Nbrhds –South of	South Industrial	DA-1	DA-1	DA-2	DA-2	DA-4	Total
Zoning	General Plan	Acres	Level	town	Downtown)	Shaw	Shaw	Area	North	South	North	South	West	Capacity

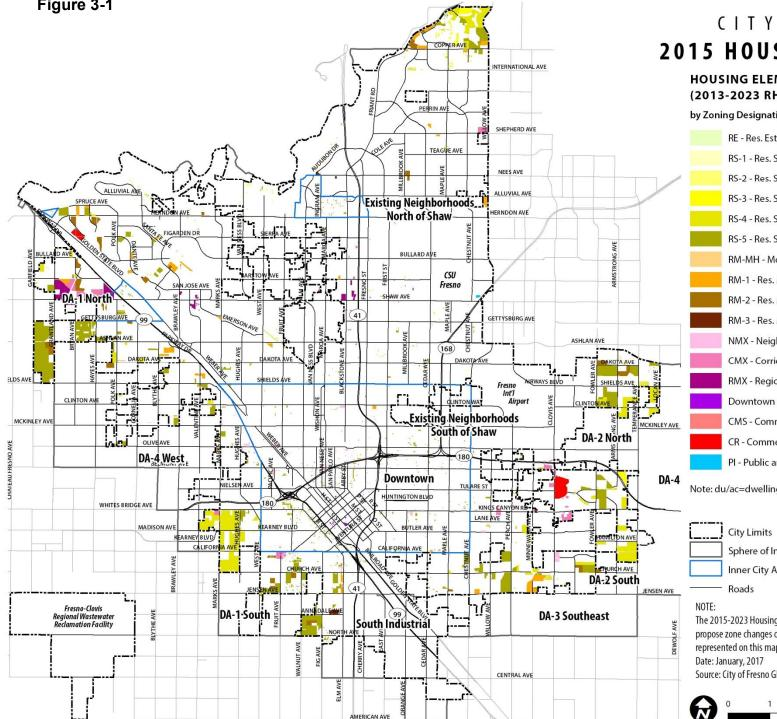
2. Sites zoned at 12 to 16 units/acre are credited towardstoward the moderate income RHNA, as the market rents and home sales prices in Fresno are within the affordability range of moderate income families.

3. Affordability for Cap and Trade sites is based on affordability restrictions included in the submitted or approved development proposals.

4. Potential Infill Project units are allocated as affordable to moderate -income households, as are other multi-family units in this sites inventory that allow between 12 and 16 units per acre.

5. *Zoning standards for the Downtown districts are in the process of being established. In the interim, development standards for these districts are based on a City Council resolution allowing translation of their previous zoning designations to new designations in the Development Code. Included in the inventory are only Downtown sites that have RMX. Regional Mixed-Use standards in place during the interim period. Development standards for Downtown districts will stress flexibility and are expected to include a residential unit cap as opposed to a density limit.

6.5. No sites are identified in the DA-3 Southeast and DA-4 East Development Areas.



CITY OF FRESNO **2015 HOUSING ELEMENT**

HOUSING ELEMENT SITES (2013-2023 RHNA)

by Zoning Designation (Max. Density)



Miles

Adequacy of Sites to Meet the 2013-2023 RHNA

The City sitesites inventory has identified indicates a capacity for 34,983 units, 15,648 of which areoccur on sites suitable for development of lower-income housing. Overall, the City Fresno has the ability to adequately accommodate, and significantly exceed, the City current 2013-2023 RHNA (unaccommodated 2008 RHNA plus remaining 2014 RHNA). Table 3-8 summarizes the RHNA status.

	Income Category							
Unit Capacity	Extremely/ Very Low	Low	Moderate	Above Moderate	Total			
Vacant Residential Sites	5,569		3,979	13,457	23,005			
Vacant Non-Residential Sites								
(Mixed Use or Commercial)	8,433		1,229		9,662			
Underutilized Residential Sites	143			162	305			
Underutilized Non-Residential								
Sites (Mixed Use or								
Commercial)	1,063		25		1,088			
Cap and Trade Fund Sites	440				440			
Potential Infill Project Sites			483		483			
Total Site Inventory Capacity	15,648		5,716	13,619	34,983			
Remaining 2013-2023 RHNA	<mark>5,575</mark>	<mark>3,259</mark>	<mark>3,228</mark>	<mark>10,116</mark>	<mark>22,178</mark>			
Redistributed								
Surplus/Shortfall (+/-)		<mark>+6,814</mark>	<mark>+2,488</mark>	<mark>+3,503</mark>	<mark>+12,805</mark>			

Table 3-8: Comparison of Sites Inventory and 2013-2023 RHNA

Section II: Residential Land Inventory 2008-2013

Because adequate sites were not available to accommodate the RHNA until the end of the previous planning period, AB 1233 (Government Code Section 65584.09) requires the identification or, if necessary, rezoning of sites, to address the unaccommodated lower-income RHNA from the previous planning period. The City of Fresno must carry over 6,476 lower-income units from the 2008-2014 RHNA, as indicated by HCD in a letter to the City dated August 11, 2016 (corrected November 1, 2016). Consistent with Housing Element law and guidance from HCD, credits for housing units built, approved, or permitted up until December 31, 2015 are applied to the 2008 unaccommodated RHNA. This leaves a rollover 2008-2013 RHNA of 4,6594,873 lower-income units. The 2008-2013 rollover RHNA sites inventory included in this Housing Element has identified capacity for 36,8435,541 units (exceeding the required rollover), 16,9465,491 of which are on sites suitable for development of lower-income housing. There are no identified constraints on these sites that would prevent development or reuse during the this Housing Element period.

Land Inventory Considerations

Rollover Requirements

Housing element law (Government Code 65583.2[h]) requires that the City of Fresno accommodate all of the lower-income, unaccommodated RHNA on sites that are zoned to permit owner-occupied and rental multifamily residential use by right (as defined in Government Code 65583.2[i]) during the planning period. These sites must permit at least 16 units per site at a density of at least 20 units per acre. At least half of the very low- and low-income housing need must be accommodated on sites designated for residential use and for which nonresidential uses or mixed-uses are not permitted, except that a city or county may accommodate all of the very low- and low-income housing need for mixed uses if those sites allow 100 percent residential use and require that residential use occupy 50 percent of the total floor area of a mixed-use project. The sites included in the 2008-2013 sites inventory meet these criteria.

Downtown Development Code (DDC)

In 2016, the City adopted the Downtown Development Code (DDC) that put in place criteria to encourage development in Fresnog downtown. The intent of the DDC is to encourage infill development projects within the core that are compact and walkable, offer a mix of uses, and create a sense of place. Refocusing development within the core will draw people and business back into the heart of the community. Downtown infill development can also increase access to services and daily needs. Increasing the mix and density of uses within walking distance of homes and workplaces are both important strategies for creating complete neighborhoods.+ Dense, mixed-use neighborhoods should include development that allows people to meet their everyday needs; buy healthy food; be physically active; and access jobs, education, and health care. Projects on infill sites have community-wide, environmental benefits because they can reduce development pressure on outlying areas, thereby helping to safeguard lands that serve important ecological functions. This development strategy also reduces travel miles, thereby improving air quality and reducing greenhouse gas emissions. Another benefit is the cleanup and reuse of formerly economically viable but now underutilized sites. This infill development approach is consistent with, and essential to implementing, the goals and objectives of the Fresno General Plan.

The DDC presents a new set of development standards that allow a range of development types. The DCC is based on best practices in downtown revitalization across the nation, but are tailored to Fresnog unique conditions. By offering very clear and detailed parameters, a high degree of predictability is introduced into the project review process. Standards that conventionally have been obstacles to urban infill- such as height limits, parking requirements, density limitations, and lot coverage restrictions- have been addressed in a way that makes projects which fit the community vision very easy to obtain entitlements. Through this combination of factors, the DDC will attract investment that enhances Downtown and its neighborhoods.

Three new zoning districts have been created for the urban core of Downtown: DTC-Downtown Core, DTG- Downtown General, and DTN- Downtown Neighborhood. These new zoning districts are designed to create a vibrant, walkable, mixed-use metropolitan center. All other areas within the DDC are governed by zoning districts that already exist in the citywide Development Code. For example, sites along most major streets are zoned NMX- Neighborhood Mixed Use. Specific development standards are included in the DDC that allow several specific sites to be used to address the unaccommodated RHNA from 2008 and comply with State law. The DDC establishes procedures for conducting a streamlined, ministerial process known as a Zone Clearance (rather than a Development Permit) for projects meeting specific criteria. A Zone Clearance is used to verify that each new or expanded use or structure is consistent with the base zoning for DTC, DTG, and DTN, complies with all applicable requirements in the DDC and complies with complies with all of the applicable requirements of the DDC and with any applicable policies or standards of the General Plan and any operative plans. Specifically, Downtown projects that meet all of the following criteria are considered consistent with the base zoning and can use the Zone Clearance process to confirm that construction is permitted as a matter of right and that such a project is being proposed in a manner compliant with, and without any deviations from, all applicable development standards prior to securing a Building Permit:

- Located within a Downtown District;
- Has a minimum of 16 total dwelling units in the project;
- Has a residential density of no less than 20 du/ac;
- Residential uses occupy 50 percent or more of the total floor area; and
- Has no historic resources or potential historic resources located on the site.

The new DDC standards allow for the development of fully residential projects and establish unlimited residential densities and intensity (floor-to-area ratio) in the three Downtown districts. Building heights up to 15 floors are allowed. Based on these new criteria, the 37.6 acres of land included in the 2008-2013 unaccommodated RHNA sites inventory meet the requirements of Housing Element law outlined in Government Code 65583.2(h). Projects that do not meet the criteria set forth above are considered exceptions to the base zoning and cannot be processed with a ministerial Zone Clearance. Instead, they will require a Development Permit, which is discretionary.

Realistic Capacity

Consistent with State HCD Guidelines, the methodology for determining realistic capacity on each identified site must account for land use controls and site improvements. The Downtown Development Code establishes unlimited densities for the three Downtown Districts. To establish a realistic capacity for the Downtown sites, the City analyzed development trends within Downtown Fresno for residential projects over the past eight years, as well as currently proposed projects. Table 3-9 shows development activity in Downtown Fresno since 2008.

Table 3-9: Downtown Fresno Development Trends

Project Name	Year	# of Units	Site Size (Acres)	Density (du/ac)	Floors with Units	Current Zoning	Affordable Component?
Completed Projects			. ,	. ,		Ŭ	
Iron Bird Lofts	2008	80	2.22	36.0	3	DTN	Yes
H Street Artist Lofts	2009	26	0.69	37.8	2	DTN	Yes
Fulton Village	2010	46	1.12	41.1	3	DTN	Yes
Vagabond Lofts	2010	38	0.86	44.1	2	DTN	Yes
Van Ness Cottages	2011	20	1.00	20.1	2	NMX-AH	Yes
Bungalow Court	2012	8	0.30	27.0	2	DTN	Yes
Mayflower Lofts	2012	18	0.21	87.1	4	DTC	Yes
1612 Fulton	2013	30	0.97	30.9	2	DTN	Yes
Pearl Building	2013	8	0.17	46.5	2	DTN	No
Crichton Place	2014	28	1.66	16.9	2	DTN-AH	Yes
City Studios	2015	10	0.26	38.7	2	DTC	No
Brio on Broadway	2015	52	1.21	43.1	3	DTN	Yes
Courtyard Studios	2015	16	0.23	68.5	2	DTN	No
City View	2015	45	0.34	130.7	3	DTC	Yes
Lede	2016	85	2.32	36.6	3	DTN	Yes
Under Construction							
1752 L Street	TBD	4	0.12	33.3	2	DTN-AH	Yes
1743 L Street	TBD	16	0.34	47.1	2	DTN-AH	Yes
Pacific Southwest Building	TBD	44	0.40	109.5	11	DTC	No
Proposed Projects							
Hotel Fresno	TBD	79	0.55	143.6	4	DTC	Yes
South Stadium RFP	TBD	50	0.79	63.3	5	DTC	Yes

Note: DTC: Downtown Core; DTG: Downtown General; DTN: Downtown Neighborhood; AH: Apartment House Overlay Source: City of Fresno, 2016

Using the development project densities and number of residential floors presented in Table 3-9, the City conducted a housing capacity analysis to calculate the average units per acre per floor; the resultant figure is 18.9. Using this figure and the number of residential floors allowed in the Downtown districts, Table 3-10 shows the potential density for each district and the realistic density used to calculate the capacity for the Downtown sites. Based on the notable development history in Downtown Fresno and given the significant increase in building height and the unlimited densities established allowed by the newly adopted DDC, the assumption that new development may occur at densities listed in Table 3-9 represents a realistic and reasonable assumption. Consistent with State law, the capacity of the Downtown sites allows development

densities of at least 30 units/acre and are thus credited toward the lower income RHNA based on State law.

Zone District	Permitted Building Height (Floors)	Average Units per Acre per Floor	Potential Density Based on Average Units per Acre per Floor
DTCDowntown Core	15	18.9	283
DTGDowntown General	10	18.9	189
DTNDowntown Neighborhood	6	18.9	113
DTN-AH Apartment House			
Overlay	3	18.9	57

Table 3-10: Potential Density Based on Average Units per Acre per Floor

The General Plan policies for Downtown emphasize infill development and a revitalized central core area as the primary activity center for Fresno and the region by locating substantial growth in the Downtown and along the corridors leading to the Downtown. In an effort to promote infill development, priority processing is available for the construction of new housing in the Downtown Planning Area. This includes the processing of completed plans, consistent rezoning, and Development and Conditional Use Permit applications for permitting within an average of 75 working days. In the Inner City Area, the City provides reduced application fees and priority processing for singleand multi-family projects. The North Mall potential infill project is estimated to provide 600 multifamily units on 5.3 acres at a density of 123 units per acre. The capacity estimate is based on a 2016 feasibility report completed for the project. The site allows densities of 30 to 45 units per acre and includes commercial and office structures and associated parking lots. The minimum capacity for the site based on minimum allowed density (and the capacity identified in this Housing Element) is 160 units.currentlyThe H & Invo potential infill project is estimated to provide 50 multifamily units on 1.33 acres at a density of 38 units per acre. The site allows densities of 30 to 45 units per acre and includes warehouse structures. The minimum capacity for the site based on minimum allowed density (and the capacity identified in this Housing Element) is 41 units.multifamily projects. Revitalization projects in the Downtown include the \$20 million Fulton Street Reconstruction Project that will reintroduce vehicular traffic to a sixblock section of Downtown and create a complete street, including a pedestrian-friendly corridor. In addition, planning is nearly complete for the area of Downtown within onequarter mile of the planned High Speed Rail Station, located at Mariposa and H Streets. Together, the Fulton Street and High Speed Rail Station area projects are expected to serve as catalysts for Downtown development.

Residential Land Inventory (2008-2013) Summary

The 2008-2013 sites inventory is made up of specifically chosen sites in Downtown Fresno that meet the rollover site criteria established by State law (Government Code

65583.2[h]), allow 100 percent residential development, and have a high potential for redevelopment. Except for three parcels in the Hotel Fresno site, none of the sites require non-residential uses. Downtown sites were targeted to leverage the policies that emphasize infill development and a revitalized central core. Under the newly adopted DDC, the sites included have no density limits and allow building heights up to 15 floors.

Three sites with potential development projects and one site that qualifies for Cap and Trade Funds (discussed previously in this chapter) are included in the sites inventory to meet the 2008-2013 RHNA. These sites are currently vacant or underutilized and have a high potential for redevelopment given the newly adopted DDC standards.

- The North Mall site occupies 5.3 acres in the Downtown Core (DTC) district. The site has no density limit, and the DDC allows building height up to 15 floors. As enof 2016, the site was mostly used for parking, with two low-scale (one-floor) commercial buildings and a three-story office building. The site is significantly underdeveloped given the potential densities and heights that can be achieved under the newly adopted DDC. The site is made up of seven parcels, and only three of those parcels require ground-floor commercial use (and only about 20 percent of ground floor). For those parcels, capacity is not included in the 2008-2013 sites inventory. The minimum capacity for the site based on expected densities in Downtown Fresno is 773 units. There are currently no development plans for this site.
- The H & Inyo potential infill project is estimated to provide approximately 70 multifamily units on 1.33 acres at a density of 52.6 units per acre. The site is currently occupied by warehouse structures. The capacity for the site is based on preliminary discussions with a developer, although much higher capacity can be accommodated under the DDC.
- The M & Inyo potential infill project is estimated to provide 139 multifamily units on 0.74 acres at a density of 183 units per acre. The City-owned site is vacant and allows unlimited densities and up to 10 stories. There are currently no development plans for the site.
- The Hotel Fresno site has already been approved for Cap and Trade Funds. The Hotel Fresno is a vacant historic hotel on a 0.89-acre site. The rehabilitation project currently under development includes 79 multifamily units to be located on floors 2 through 7 of the vacant hotel. Of those units, 29 will be affordable to very low-income households, and 11 will be affordable to low-income households.

The 2008-2013 sites inventory identified capacity for 5,541 units, 5,491 of which are on sites suitable for development of lower-income housing. Less than Ten parcels in the inventory have a stand-alone capacity of fewer than 16 units. The parcels were included because they are adjacent to other parcels in the sites inventory and together comprise one site. No stand-alone sites with a capacity under 16 units were included in the

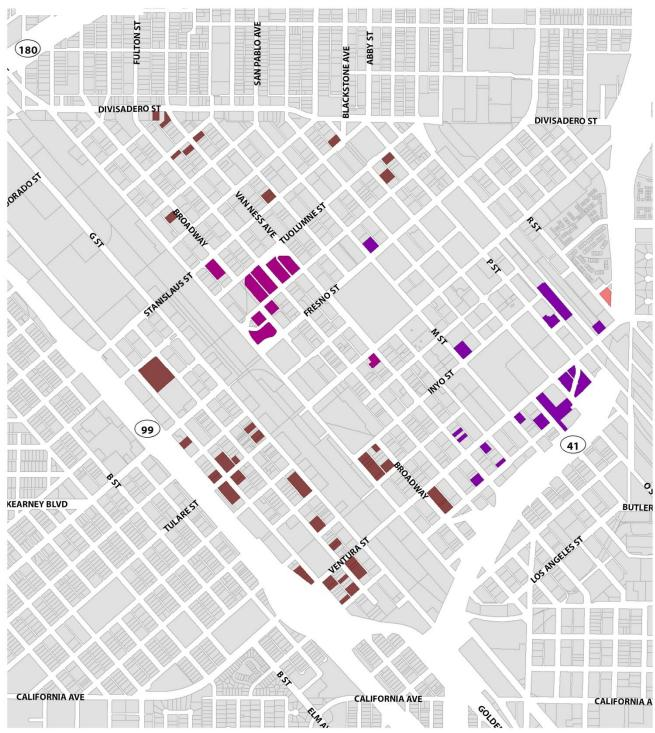
City of Fresno Housing Element

inventory. Overall, parcels in Fresno have the ability to adequately accommodate, and exceed, the remaining unaccommodated 2008-2013 RHNA. Table 3-11 summarizes the RHNA status, Figure 3-2 shows the location of the sites, and Appendix B has a detailed listing of the sites to meet the unaccommodated need from the 2008-2013 RHNA.

		Income Category					
Unit Capacity	Acres	Extremely/ Very Low	Low	Moderate	Above Moderate	Total	
Downtown Sites							
DTCDowntown Core	2.6	734				734	
DTGDowntown							
General	9.4	1,779				1,779	
DTNDowntown							
Neighborhood	17.2	1,938				1,938	
DTN-AH Apartment							
House Overlay	0.5	29				29	
Potential Infill Project/Cap an	d Trade Sites						
North Mall (DTC)	5.3	773				773	
H & Inyo (DTN)	1.4	70				70	
M & Inyo (DTG)	0.7	139				139	
Hotel Fresno (DTC) (Cap							
and Trade Fund Site)	0.5	29		11	39	79	
Total Site Inventory							
Capacity	37.6	5,491		11	39	5,541	
Remaining							
Unaccommodated 2008							
RHNA plus Remaining							
2014 RHNA (after credits)		<mark>2,396</mark>	<mark>2,477</mark>	N//	4	<mark>4,8</mark> 73	
Redistributed							
Surplus/Shortfall (+/-)			<mark>+618</mark>	N//	4	<mark>+6</mark> 18	

Table 3-11: Comparison of Sites Inventory and Remaining 2008-2013 RHNA





CITY OF FRESNO 2015 HOUSING ELEMENT

HOUSING ELEMENT SITES (2008-2013 RHNA)

by Zoning Designation



NOTE:

The 2015-2023 Housing Element update sites inventory does not propose zone changes or land use changes as part of the inventory represented on this map (i.e. existing zoning is reflected). Date: January, 2017 Source: City of Fresno GIS, 2015



Residential Sites by Development Areas

Figure 3-1show3 shows the distribution of the sites by development area- (for both the 2008-2013 and the 2013-2023 RHNA). Approximately 7163 percent of the residential unit capacity is located in the three largest development areas (Established Neighborhoods North and South of Shaw and DA-1 North). FigureSites Inventory Capacity by Development Area Approximately 19 percent of sites are located in Downtown Fresno, and most of those sites are used to address the Cityos unaccommodated 2008-2013 RHNA.

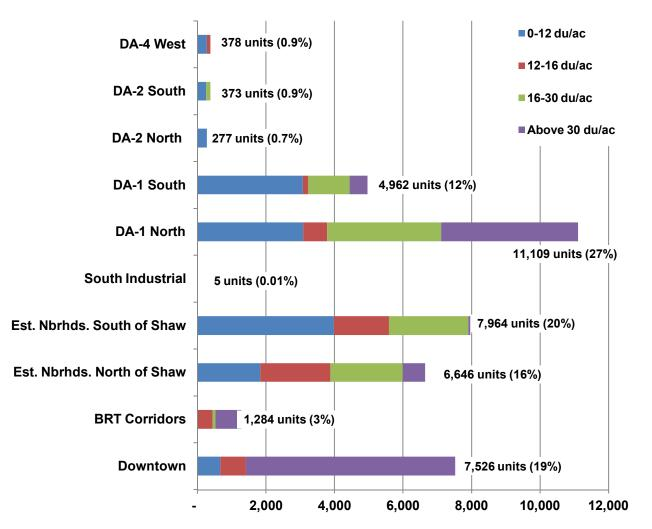


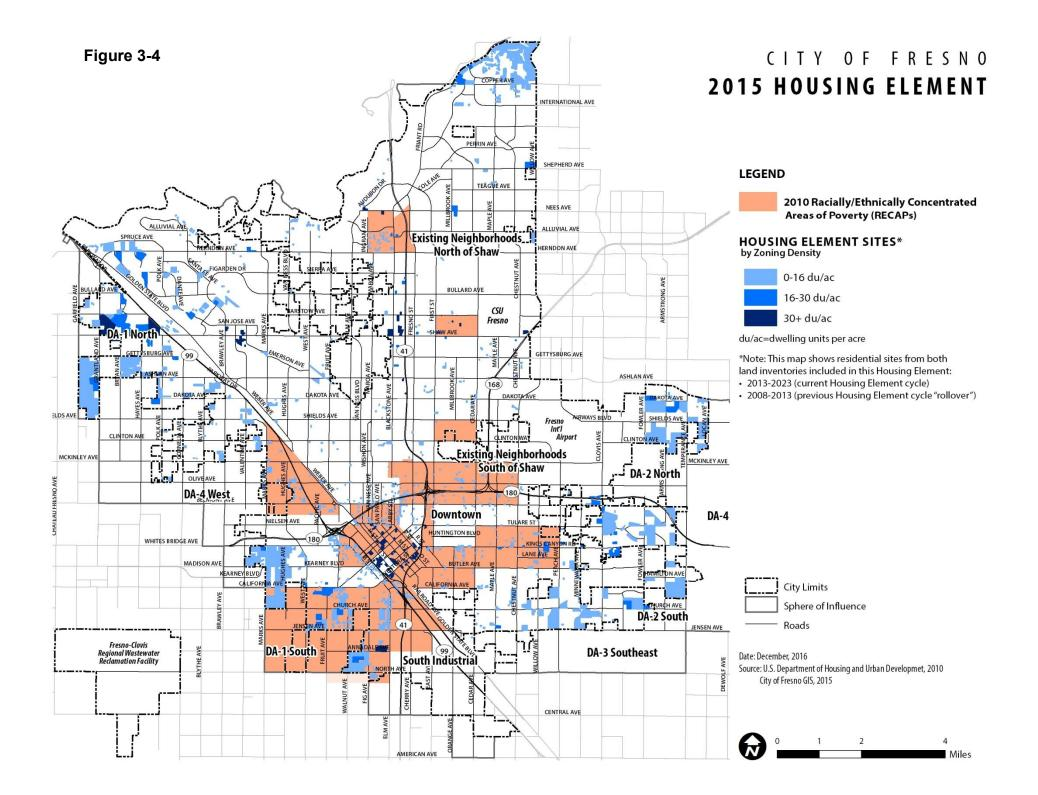
Figure 3-3: Sites Inventory Capacity by Development Area

Housing Site Distribution

The 2014 San Joaquin Valley Fair Housing and Equity Assessment encourages local and regional jurisdictions to discuss how patterns of racial and ethnic distribution may contribute to disparities in access to housing, transit, education, healthcare, and economic prosperity. The report states that % achieving the stability of middle class depends on the ability to take small steps towards economic security, with each step supported and reinforced by quality education, accessible transportation, affordable housing, stable employment, and comprehensive healthcare. If any of these foundational components are missing or incomplete, the ladder of opportunity becomes less stable and secure.+

In an effort to identify racially/ethnically concentrated areas of poverty (R/ECAPs), the U.S. Department of Housing and Urban Development (HUD) has identified Census tracts with a majority non-White population (greater than 50 percent) and has a poverty rate that exceeds 40 percent or is three times the average tract poverty rate for the metro/micro area (in 2010), whichever threshold is lower. According to a recent report by the Brookings Institute, concentrated poverty has, for the most part, declined in the San Joaquin Valley. The report concluded that from 2000 to 2009, concentrated poverty in Stockton declined by five percent and in Fresno by nearly seven percent (San Joaquin Valley Fair Housing and Equity Assessment, 2014).

For the most part, the R/ECAPs are in more centralized parts of the City, where more public transportation options exist. The concentration of higher-density sites in the core areas corresponds with General Plan policy to encourage transit-oriented, compact development and revitalization efforts in older parts of the City. The General Plan (2014) has established land use policies and programs to create a balanced city with an appropriate proportion of its growth and reinvestment focused in the central core, Downtown, established neighborhoods, and along Bus Rapid Transit (BRT) corridors. A successful and vibrant Downtown is necessary to attract investment needed for infill development and rehabilitation of established neighborhoods, which are priorities for the City. Incentivizing new residential development, expanding transit options, stimulating economic development, and business and job creation will contribute to a higher-quality of life for existing and future residents of the City**g** core areas.



No Net Loss Provision

Government Code Section 6558365863 stipulates that the Citya jurisdiction must ensure that its housing element inventory can accommodate its share of the RHNA throughout the planning period. If a reduction in residential density for any parcel would result in the remaining sites in the housing element not being adequate to accommodate the jurisdiction's share of the RHNA, the jurisdiction may reduce the density on that parcel if it identifies sufficient additional, adequate, and available sites with an equal or greater residential density in the jurisdiction so that there is no net loss of residential unit capacity. This provision applies both to a reduction of total density on an identified site through down-zoning, and the approval of a project that includes fewer units than were projected for that site in the Housing Element sites inventory.

The General Plan EIR concluded that there was a substantial increase in residential development capacity associated with the General Plan update. When comparing the 2025 General Plan to the recently adopted Fresno General Plan, an additional 4,355 acres would permit residential development, and the anticipated population build-out increased from 790,000 to 970,000 persons³ (a nearly 23 percent increase). Much of this population is anticipated to be located in infill/high density areas, including Bus Rapid Transitalong BRT corridors and in Downtown.

The City is committed to implementing the new General Plan policy, as evidenced through recent adoption of the Citywide Development Code and the upcoming proposed zoning regulations for the Downtown Districts.Development Code. In addition to General Plan implementation, the new Development Code providescodes provide ease in use (removing constraints and barriers to development) and also addresses address new State law as it pertains to emergency, supportive, and transitional housing, density bonuses, and farmworker housing.

Environmental Constraints

The sites inventory analysis reflects responds to land use designations and densities established in the Fresno General Plan Urban Form, Land Use, and Design Element. Thus, any large-scale environmental constraints that would lower the potential yield (e.g., steep slopes) have already been accounted for in the General Plan Land Use Map and policies and the Master Environmental Impact Report. Any additional constraints that would occur on a more detailed site review basis would be addressed as part of the individual project review process. The City capacity to meet its regional share and individual income categories are not constrained by any environmental conditions.

³ The population identified for the City of Fresno General Plan Update represents full buildout of the Planning Area. Full buildout is projected to occur in approximately year 2056.

Infrastructure Constraints

Realistic site development potential indicated in the sites inventory is consistent with the development capacity reported in the Fresno General Plan Urban Form, Land Use, and Design Element. Full urban-level services are available throughout the City and specifically to each site in the inventory. Such services are more than adequate for the potential unit yield on each site. Specifically, water and sewer service are available or are programmed to be made available for all the sites included in the inventory, indicating the capacity to accommodate the City total share of the RHNA.

Infrastructure Current Availability

The City of Fresno Department of Public Utilities (DPU) provides potable water to the majority of the City. The Cityos 2010 Urban Water Management Plan indicates that under Single Dry Year conditions, the Cityos Single Dry Year supplies are adequate to meet projected Single Dry Year demands; under the first two years of a Multiple Dry Year conditions, the Cityos Multiple Dry Year supplies are adequate to meet projected Multiple Dry Year demands.

The City has adopted long-range capital and strategic programs through the City of Fresno Metro Plan, City of Fresno Recycled Water Master Plan, and City of Fresno Wastewater Master Plan. The City has also adopted the Statec 2013 CalGreen Building Code, Model Water Efficient Landscape Ordinance, and Graywater Standards, which combine for a 10- to 20-percent reduction in water use in most new construction. General Plan Policy RC-6-b directs the City to adopt and implement ordinances, standards, and policies to achieve the intent of the City of Fresno Urban Water Management Plan, Fresno-Area Regional Groundwater Management Plan, and City of Fresno Metropolitan Water Resources Management Plan to ensure a dependable supply of water. General Plan Policy RC-6-c directs land use and development projects to adhere to the objective of the Fresno Metropolitan Water Resources Management Plan to provide sustainable and reliable water supplies to meet the demand of existing and future customers through 2025.

On March 2, 2016, the City of Fresno began construction of a new \$159-million water treatment plant with the promise of relieving the Cityos reliance on groundwater pumping. The new plant is a critical part of Recharge Fresno, a \$430-million program to make the most of Fresnoos allocations of surface water from the San Joaquin and Kings rivers. In addition to the plant, it includes pipelines to bring water from the Friant-Kern Canal and the Kings River into the plant, as well as pipelines to carry the treated water to customers across the City. It also calls for using excess surface water to help recharge the water table.

The City is the regional sewer agency for the Fresno-Clovis Metropolitan Area. The City owns and maintains the wastewater collection system that serves the City and the other participating agencies. The City also owns and operates the Fresno-Clovis Regional Wastewater Reclamation Facility (RWRF), located southwest of the City, and the North Fresno Water Reclamation Facility. Aging infrastructure (collection and treatment),

together with the need to pursue more advanced levels of reclamation and reuse, must be addressed over the long term, not only in the new growth areas but also in established neighborhoods. The City of Fresno Department of Public Utilities (DPU) manages a comprehensive sewer maintenance program in accordance with its Sewer System Management Plan. The 2006 Master Plan anticipated that the RWRF would be operating at its full capacity, treating 80 million gallons of wastewater per day by 2010; however, the volume of wastewater has declined in recent years. Consequently, it is possible that the plant has sufficient capacity to accommodate growth for several years beyond what was previously anticipated. Nonetheless, the City is required by State statutes to begin planning for increased capacity when flows reach 75 percent of the current design capacity. General Plan Objective PU-4 directs the City to ensure provision of adequate trunk sewer and collector main capacities to serve existing and planned urban development, consistent with the Wastewater Master Plan. Supporting polices include continued coordination and consultation the City of Clovis, to plan and construct sewer collection facilities, pursuing construction of new or replacement sewer trunk facilities or other alternatives consistent with the Wastewater Master Plan, and pursuing enlargement or extension of the sewage collection system to serve planned urban development.

Infrastructure Future Availability

As part of the General Plan update (adopted December, 2014), the General Plan Master EIR identified the need for the expansion and new wastewater treatment facilities and improvements and expansion of water supply infrastructure. These improvements are based on build out of the General Plan. While the sites inventory represents a fraction of General Plan build out, infrastructure improvements will ensure adequate level of water and wastewater services to future development on identified sites.

The City of Fresno owns and maintains the majority of the wastewater collection systems and owns and operates two wastewater treatment facilities that serve the Fresno metropolitan area. As part of the General Plan EIR impact mitigation, by approximately the year 2025, the City will construct an approximately 70 million gallons per day (mgd) expansion of the Regional Wastewater Treatment Facility and an approximately 0.49-mgd expansion of the North Facility. The City will also construct capacity improvements along sewer trunk lines.

To address water supply capacity for the General Plan 2035 horizon, the City, by approximately 2025, will construct an approximate 80-mgd surface water treatment facility near the intersection of Armstrong and Olive Avenues, an approximately 30-mgd expansion of the existing northeast surface water treatment facility, and an approximately 20-mgd surface water treatment facility in the southwest portion of the City. The City will also construct an approximately 25,000 acre-feet/year tertiary recycled water expansion to the Fresno-Clovis Regional Wastewater Reclamation Facility in accordance with the January 2012 City of Fresno Metropolitan Water Resources Management Plan.

The Housing Element is consistent with adopted General Plan land use policy. As determined in the Master EIR for the General Plan, planned infrastructure improvements will ensure sufficient future water and sewer capacity to accommodate the planned development, including the identified housing need (RHNA).

Financial Resources

The City utilizes several sources of funding to assist in the provision of quality housing to lower-income residents. Several funding programs from HUD allow the City to fund community development and housing activities. The City of Fresno receives federal funding as an entitlement jurisdiction for the Community Development Block Grant (CDBG) and HOME Investment Partnerships (HOME) program. In 2015, the City received \$6.28 million in CDBG funding and \$1.66 million in HOME funding. In addition to CDBG and HOME funds, Fresno is also entitled to receive Emergency Solutions Grant (ESG) and Housing for Persons with HIV/AIDS (HOPWA) funds from HUD. ESG funds are used to provide homeless prevention services and to support the operation of emergency shelters for the homeless individuals and families. Annually, the City receives approximately \$389,000 in ESG and HOPWA funds.

Created by the 1986 Tax Reform Act, the Low-Income Housing Tax Credit (LIHTC) program has been used in combination with City and other resources to encourage new construction and rehabilitation of rental housing for lower-income households. The program provides investors an annual tax credit over a 10-year period, provided that the housing meets the following minimum low-income occupancy requirements: 20 percent of the units must be affordable to households at 50 percent of Area Median Income (AMI) or 40 percent of the units must be affordable to those at 60 percent of AMI. The total credit over the 10-year period has a present value equal to 70 percent of the qualified construction and rehabilitation expenditure. The tax credit is typically sold to large investors at a syndication value.

The Affordable Housing and Sustainable Communities (AHSC) program, funded through the State Cap and Trade program, provides an additional source of funding for affordable housing. This program awards funding to both public and private entities to build transit-oriented affordable housing and supporting transportation infrastructure such as pedestrian improvements and bike lanes. The program awards are determined with a points formula; 0.25 points are awarded to projects which directly implement a policy in a long-range planning document (General Plan/Specific Plan, etc.), including new development on sites contained within the housing element sites inventory.

Administrative Resources

Agencies with administrative capacity to implement programs contained in the Housing Element include the City of Fresno and local and regional nonprofits, private developers, and service providers. The City of Fresno Development and Resources Management Department (formerly the Planning and Development Department) focuses on both public and private property development throughout the City, and the sustainable management of its land and water resources and public infrastructure, including downtown and neighborhood revitalization, long-range land use planning, new development entitlements, building permits, building plan check, inspection services, and code enforcement.

The City of Fresno Housing Authority (Housing Authority) is the largest affordable housing provider within the City. The Housing Authority works with non-profit and for-profit developers to expand the supply of affordable housing, and also purchases and manages numerous affordable multi-family housing developments throughout the City and County of Fresno. Through the Housing Choice Voucher and Public Housing programs, the Housing Authority provides rental housing to residents throughout the County of Fresno, enabling qualified individuals and families to identify and reside in an array of housing options. Within the City, the Housing Authority owns and manages 601 public housing units in 16 complexes, 340 mixed-finance units in four complexes, and 773 tax credit units in 10 complexes managed by a third-party property management company retained by the Housing Authority. The Housing Authority also administers approximately 6,378 Housing Choice Vouchers. Due to limited funding, the citywide waitlist for Section 8 recipients contains 36,000 households as of 2015. Applicants are chosen via lottery and generally can expect to be on the waitlist for at least two years. The waitlist for public housing contains 24,233 households as of 2015.

The City also works closely with other private and non-profit developers to expand affordable housing opportunities in Fresno.

Energy Conservation Opportunities

The City has been active since the mid-1990s in taking steps to invest and deploy renewable energy technology and improve the energy efficiency of City-owned facilities and the community at large. Notable actions include:

- Adopting the 2013 California Energy Code;
- Developing a comprehensive free residential energy efficiency survey program (by April 2014, the City had conducted over 2,500 residential energy efficiency surveys to Fresno homes);
- Implementing the Fresno Energy Watch Program as part of the Fresno Small Business Energy Makeover;
- Using renewable biogas to produce electric power at the Fresno-Clovis Regional Wastewater Reclamation Facility;
- Installing solar panels at City-owned facilities (as of April 2014, the City had deployed over 4.85 megawatts of solar power on City-owned facilities, including the largest single solar farm at any airport in the nation while a two-megawatt solar array is planned for the Fresno-Clovis Regional Wastewater Reclamation Facility); and
- Requiring installation of solar energy systems in construction of any new Cityowned buildings containing at least 7,500 square feet, and a mandate to use a

green building rating system standard for all new municipal buildings over 10,000 square feet.

The City promotes household conservation of electricity and strives to change current trends of higher energy use in newer development to conserve resources for future growth. The Cityos Fresno Green program is committed to the construction of buildings and communities that are sustainable and environmentally responsible. Incentives for certified Fresno Green development projects include:

- 25 percent fee reductions of many planning application fees
- 20 percent minor deviation from development standards, if needed (25 percent if public art is incorporated into the project)
- Eligibility for a Fresno Green award and use of the Fresno Green brand for the project.

Pacific Gas & Electric (PG&E) also has energy efficiency programs operating in the Fresno area. Many of these programs are available to low-income households and families, such as the Energy Partners program and Middle Income Direct Install (MIDI) program. Other programs are focused on local businesses, such as the Direct Install program of the Fresno Energy Watch, the Air-Care Plus program, and numerous others.

The Fresno County Equal Opportunities Commission administers the federally-funded weatherization programs available to low-income homeowners in Fresno. This program is designed to work in collaboration with utility funded programs operated by PG&E. There are several areas of layering associated with these programs.

Private organizations, businesses, and individuals are also taking important steps locally. Fresno has the third highest deployment level for solar power among cities in California, with 1,056 sites that total 12 megawatts of power generation capacity. The level of investment in solar power in Fresno has seen a rapid increase since 2006, with over 532 systems installed in 2010 compared with only two systems installed in 2006. In July 2009, *Environment California* ranked Fresno third in the State for number of kilowatts its solar projects produce and fifth for projects on roofs, with Clovis close behind at seventh.

Residents also have access to the Home Energy Tune-Up Program which leverages funds from the California Energy Commission, the U.S. Department of Energy, and PG&E. The California Energy Commission provided initial funding of \$2.9 million for the Program, which provides free home energy assessments. The Home Energy Tune-Up Program has been a great collaboration of local, State, and federal governments working with the private sector to provide needed assistance to homeowners. The program is provided at no cost to the homeowner and is helping families save from \$300 to \$2,400 per year on their utility bills. The Home Energy Tune-Up program, managed by the City of Fresno, is designed to assist homeowners in determining where their house wastes energy. The program provides a detailed report recommending

energy efficiency improvements, and helps homeowners access available rebates, incentives and financing options to make their house energy efficient.

Chapter Four – Constraints to Housing Production

This chapter addresses governmental and non-governmental constraints as they relate to housing. Constraints to the provision of housing for all income levels must be addressed within each jurisdiction's Housing Element. Only with the identification and acknowledgement of such constraints is a community able to systematically undertake whatever reasonable steps are available and feasible to correct such impediments. Not every constraint to housing production is governmental. Others constraints include the housing market, social awareness and other non-governmental limitations. All constraints tend to limit the number, and increase the cost, of housing units.



Park Grove Commons, completed in two phases (2011 and 2014)

Market Constraints

Land Cost and Availability

Land costs have a demonstrable influence on the cost and availability of affordable housing. Land costs are influenced by many variables, including scarcity and developable density, location, site constraints, and the availability of public utilities. As land becomes less available, the price of land increases. Due to location and sufficient supply of vacant land, housing costs in Fresno have generally remained lower than in other areas of the State. The preferred housing type for a majority of Fresno area residents is the owner-occupied, single-family, detached house. Of the 171,841 housing units in Fresno as of the 2010 Census, 104,762 were single-family detached structures. This represents 61 percent of all housing units in the city of Fresno. This strong demand for single-family housing has tended to keep housing costs somewhat higher than they would be if alternative housing types such as condominium units or planned unit developments were in greater demand.

Raw land costs of residential lots in Fresno depend on the size and location of the parcel and the extent of improvements contained on the lot. In March 2016, there were 12 lots listed publicly for sale on loopnet.com ranging from \$140,000 for a 3.7-acre lot to \$10.4 million for an 81-acre lot. On average, the cost of land among the listed properties was \$118,000 acre.

Materials and Labor Costs

Construction costs for housing can vary significantly, depending on the type of housing, such as single family, townhomes, and apartments. However, even within a particular building type, construction costs vary by unit size and amenities. The difficulty of developing awkward infill sites can also add to costs. Another factor related to construction costs is the number of units built at one time. As the number increase, overall costs generally decrease as builders can benefit from the economies of scale. For standard housing construction, costs may average \$112 to \$144 per square foot for single-family residences depending on the level of amenities provided, and \$103 to \$154 per square foot for multifamily residential structure, depending on construction type and excluding parking (international Code Council Building Valuation Data, August 2015).

Another major cost component of new housing is labor. The cost of labor in Fresno County is comparatively low because the areacs cost of living is relatively low compared to other areas in California. However, labor for government subsidized housing work is additionally costly for the Central Valley, as wages are rooted in the required State Labor Standards based on higher northern and southern California prevailing wages.

Financing Costs

Financing costs are subject to fluctuations in national economic policies and conditions. The cost for site preparation and construction is a very important determinant of the initial cost to the purchaser. Mortgage rates have an even more dramatic effect on the cost of housing and on the cost of rental unit construction. Apartment owners typically pass on interest rate costs to a tenant by way of increased rent. There is always a concern that interest rates will increase again during future years; any such increases may result in a slowing of construction activity.

It was previously and generally accepted that a 14 percent interest rate was the level at which most buyers were expected to drop out of the market. However, with the increase

in all other housing costs in the current market, even minimal rises in interest rates could have a particularly dramatic effect on the building industry and potential buyers.

Under the Home Mortgage Disclosure Act (HMDA), lending institutions are required to disclose information on the disposition of loan applications and the income, gender, and race of loan applicants. The primary concern in a review of lending activity is to determine whether home financing is available to a county¢ residents. 2014 HMDA data indicates that the loan denial rate in Fresno is close to 13 percent, down from a high of 32.3 percent in 2007. During the 2004 to 2014 period, HMDA data also reveals that denial rates for ethnic residents was higher than for white residents. There was a positive relationship between income and denial rates. For all groups, denial rates decreased as income increased (City of Fresno 2016 Analysis of Impediments to Fair Housing Choice Fair Housing Forum presentation). The City is in the processing of updating the Analysis of Impediments to Fair Housing Choice which will take a more indepth look at access to financing by race/ethnic and income groups.

Access to Mobility Options

As buildable infill properties become scarce, new developments are allocated to urban fringes, creating an environment that inhibits access to mobility options to reach goods and services, particularly for seniors, low-, very low- and extremely low-income households, and persons with disabilities. Accessible transportation to goods and services, or accessible neighborhood commercial businesses should be included in city fringe area planning and in the development of affordable housing.

Senate Bill 375 requires local jurisdictions to include sustainable communities strategies as outlined in their regional transportation plans. These requirements help to reduce greenhouse gas emissions, align transportation and housing, and create incentives for implementing these strategies.

Governmental Constraints

Governmental Layers for Entitlements

In addition to local planning departments, developers must also work through the Air District, Water Districts, School District and sometimes Local Agency Formation Commissions (LAFCO) to obtain entitlements for construction of housing. Each additional Agency requirement adds cost to the project and ultimately the housing unit. The time necessary for processing these requirements also raises housing cost. Coordination and simultaneous processing among agencies should assist in reducing processing time and cost.

Annexation

The City and County of Fresno continue to process annexations, in conjunction with a joint policy that all urban-intense development within the City's Sphere of Influence is referred to the City for annexation and the processing of entitlements. The time necessary to process annexations on the urban fringe averages about one year, even

with the City's concurrent processing of entitlements policies. There is sufficient annexed and zoned land within the city to accommodate immediate housing needs and the housing needs for this Housing Element planning period. The City monitors land supply, underutilized parcels, areas planned for redevelopment, and resulting development to ensure a balance.

Development Review Process – Components

The City's development review process and Development Code are established to review and enforce: heights, size of buildings and other structures designed, erected or altered. Through this process, which includes requirements for residential yard size and other open space provisions, population density standards are implemented in conformance with the General Plan. These practices are essential to advance the most appropriate land use, conserve and stabilize the value of property, provide adequate open space and avert undue concentration of population. Regulation is also necessary to mitigate street congestion, facilitate provision of adequate community utilities such as transportation, water, sewage, schools, parks and other public facility requirements, and to safeguard the health, safety and general welfare of the public.

Permitted Uses

The Development Code classifies residential development projects based on type, use, size and location in order to determine whether the project is Permitted, Conditionally Permitted (through conditional use permit) or Not Permitted. The Development Code provides for a range of housing types, including single-family, multi-family, second dwelling units, mobile homes, residential care facilities, emergency shelters, supportive housing, transitional housing, and single room occupancy (SRO) units. Table 4-1 provides a summary of Fresnoc Development Code as it relates to ensuring a variety of housing opportunities.

					0										
		RS-	RS-	RS-	RS-	RS-	RM-	RM-	RM-	RM-					
Uses	RE	1	2	3	4	5	1	2	3	MH	NMX	CMX	RMX	CMS	CR
Single Unit Dwelling -	Р	Р	Р	P	Р	Р	Р								
Detached															
Single Unit Dwelling -					С	Р	Р	Р			P(1)	P(1)	P(1)	P(2,16)	P(2,16)
Attached															
Second Dwelling Unit	Р	Р	Р	Р	Р	Р	Р	Р							
Duplex						С	Р	Р	Р						
Multi-Unit Res.						С	Р	Р	Р		P(1)	P(1)	P(1)	P(2,16)	P(2,16)
Resid. Care Facility		С	С	С	С	С	С	Р	Р					C(1)	
General (>6 persons)															
Resid. Care Facility	Р	Р	Р	Р	Р	Р	Р	Р	Р		P(1)	P(1)	P(1)	P(1)	P(2)
Limited (6 or less															
_persons)															
Resid. Care Facility							С	Р	Р					C(1)	
Senior															
Emergency Shelter													Р		
SRO								С	С						
Mobile Home Parks										Р					

Table 4-1: Housing Types Permitted by Zoning District

%R+designates permitted uses.

Sc+designates uses that are permitted after review and approval of a Conditional Use Permit.

%-designates uses that are not permitted.

Mixed Use Districts Limitations

1: Not allowed on the ground floor along major streets.

Commercial Districts Limitations

1: Not allowed on the ground floor.

2: Not allowed on the ground floor along arterials or collectors.16: Residential uses shall not exceed 16 du/ac.

Source: City of Fresno Development Code, 2016.

Permit Processing

Development review is conducted by the City of Fresno Development and Resource Management Department with responsibilities including current and advanced planning functions. Current planning includes staffing the public counter to receive applications and answer questions, processing and analysis of various entitlements, permit issuance and corrected exhibit processing for public and private projects. It also involves providing engineering and technical staff support to commercial and residential projects.

Advanced planning includes updates to the General Plan, preparation of various community and specific plans, and special environmental, transportation, housing and demographic studies. This division also promotes regional planning coordination with various agencies.

Considerable holding costs are associated with delays in processing development applications and plans. The City of Fresnoc development review process is designed to accommodate housing development applications of various levels of complexity and requiring different entitlements. Processing times vary with the complexity of the project. Single-family dwelling unit applications typically take 14 to 21 days if a single unit on one lot; 6 to 8 months if part of a subdivision to obtain a tentative map and building permits. Multi-family development applications take 2 to 3 months through the Development Permit (previously Site Plan Review) process and an additional 14 to 21 days for building permits.

The City's permit procedures do not unduly constrain housing development. If the Director determines that the proposed use or building is allowed as a matter of right by the Development Code, and conforms to all the applicable development and use standards, the Director can issue a Zone Clearance. A Development Permit (DP formerly a Site Plan) can be approved by the Director and is required to ensure that new development is carried out in accordance with the Development Code and the goals and objectives of the General Plan and any other adopted plans and guidelines. Conditional Use Permits are granted by the Director for uses that are generally consistent with the purposes of the district where they are proposed but require special consideration to ensure that they can be designed, located, and operated in a manner that will not interfere with the use and enjoyment of surrounding properties or adversely affect the city infrastructure, the built or natural environment, city resources, or the City of Fresnots ability to provide public services. Where more than one procedure is required, typically with a rezone application, every effort is made by the City to process them concurrently, thereby reducing delay. Uses and their requisite procedures applicable to the residential development are detailed in the tables below.

The tables below outline the typical timelines for various residential projects in the city of Fresno. Table 4-2 generally identifies the typical approvals required for single-family and multi-family projects along with the estimated processing times of the planning and building departments. Table 4-3 focuses more specifically on the individual entitlement approvals that may be required, providing estimated processing timelines for each as well as identifying the approving body.

		-	Multi-family	Multi-family
	Single Family Unit	Subdivision	< 20 units	> 20 units
	Resid. Plan Check	Tent. Map	DP/CUP ¹	DP/CUP ¹
Typical Approval	Bldg. Plan Review	Subd. Review Committee	Plan Check	Plan Check
Requirements	Permitting	Planning Commission	Permitting	Permitting
	Inspection	Final Map	Inspection	Inspection
		Plan Check		
		Permitting		
		Inspection		
Est. Total Processing Time	Planning = 2 days Plan Check = 14-21 days ²	Planning = 50 days if no accompanying rezone or plan amendment application. Plan Check = 14-21 days ²	Planning = 2-3 mo. Plan Check = 21 days ²	Planning = 2-3 mo. Plan Check = 28 days ²

Table 4-2: Typical Processing Procedures by Project Type

¹ Subject to appeal ² Varies by sq. ft., building type, design, complexity and volume of workload; inspection times not included DP = Development Permit

Type of Approval or Permit	Typical Processing Time	Approval Body
Ministerial Review	1-14 days	City Staff
Architectural/Design Review	Infill 7-10 days	City Staff/Design Review Board
Conditional Use Permit	45-90 days, depending on Level	Planning Director ¹
Variance	45 days	Planning Director ¹
Minor Deviation Assessment	15-20 days	Planning Director ¹
Zone Change	75-90 days	City Council
General Plan Amendment	90-120 days	City Council
Development Permit	30-60 days, depending on Level	Planning Director ¹
Tract Maps	60-90 days	Planning Commission
Parcel Maps	45-60 days	Planning Director ¹
Environmental Assessment	•Cat. Exempt = 1-2 days	Same approval body as Type of
	Neg. Decl. & MND = 45-90	Approval or Permit
	days•EIR = 9-12 months	

Table 4-3: Timelines for Permit Procedures

Subject to appeal

Procedures applicable to the residential development review process are as follows:

- Environmental Assessment
- Urban Growth Management Evaluation
- Subdivision, Parcel Map Review
- Conditional Use Permit Process *
- **Development Permit (formerly Site Plan Review)**

¹ Subject to appeal

- Variance and Minor Deviation Assessment *
- Structural Plan Check
- Construction Permit Issuance
- Inspection
 - * (as applicable)

Residential development projects, based on type and size, are subject to one or more of the procedures listed above. The Development and Resource Management Department is responsible for application intake, permit issuance, plan checking, and inspection services for public and private projects. This Department provides public counter services, subdivision processing, urban growth management, various entitlements associated with development, and engineering and technical staff support to commercial and residential projects. The Planning Division within the Department has as a primary objective the expeditious review and approval of all development projects.

To encourage development in the central, more urbanized parts of Fresno, the City provides priority processing to all projects within the boundaries of the Downtown Planning Area and in Inner City Residential areas.

Environmental Assessment

An environmental assessment of a residential development is usually conducted simultaneously with the subdivision/parcel map review process or as special permits are processed. The assessment does not substantially add to overall processing time unless significant adverse environmental effects are determined, and evidence indicates that an Environmental Impact Report (EIR) is required which can take eight to twelve months. Since the City of Fresno has certified a Master EIR (MEIR SCH No. 2012111015) for its General Plan and Development Code, a requirement for a new EIR would be extremely rare.

Urban Growth Management

Urban Growth Management (UGM) fees apply to residential projects located on the geographic fringe of the city. The process is not intended to prevent development, but it does preclude inordinate costs to the City and limits disorganized growth. The process is specifically intended to ensure adequate municipal facilities, improvements, and services are available when needed, and to protect the city and its residents by minimizing costs.

Subdivision, Parcel Map Review

Subdivision of real property is initiated via the tentative tract or tentative parcel map process. Tentative maps are processed and approved in fewer than 50 days when not being processed along with other entitlements such as Rezones or Plan Amendment applications. The final map process is essentially ministerial with major responsibility for prolonged processing resting with the developer and the developer **\$** engineer.

Conditional Use Permit Process, Variance, and Minor Deviation Assessment

The Conditional Use Permit (CUP) review process is intended to apply to uses that are generally consistent with the purposes of the district where they are proposed but require special consideration to ensure that they can be designed, located, and operated in a manner that will not interfere with the use and enjoyment of surrounding properties or adversely affect the city infrastructure, the built or natural environment, city resources, or the City ability to provide public services. Processing normally does not exceed 60 days. However, CUPs may be appealed to the Planning Commission, and in such instances, the processing time can be extended by as many as thirty to forty-five days. Development permit review, variances and minor deviations are all variations of the CUP and processing timelines are generally the same.

Development Fees

Housing construction imposes certain short- and long-term costs upon local government, such as the cost of providing planning services and inspections. As a result, the City relies upon various planning and development fees to recoup costs and ensure that essential services and infrastructure are available when needed.

Typical development fees may include, but are not limited to the following:

Parks and Recreation	Law Enforcement Facilities
Schools	Fire Facilities
Traffic Fees	Library Facilities
Streets and Signals	Water Facilities
Waste Water Treatment	Waste Water Collection
Drainage Facilities	Community Development Fees
General Facilities	Public Facilities
Environmental	Facilities Assessment

Most, if not all, developers consider any fee a significant constraint to the development of affordable housing. For affordable housing projects, financing generally includes some form of state or federal assistance, with rents set through the funding program. As such, fees cannot and do not increase the rents. Although the various fees account for a significant portion of the development cost, the fees collected are necessary to pay for much needed infrastructure and to help mitigate new growth throughout the city.

A list of all special permit and related application fees are provided in this Chapter. All other application fees are listed in the Cityos Master fee schedule. Table 4-4 and 4-5 provide estimated planning and development cost for typical multi-family and single-family developments, respectively. Individual costs are outlined in the Cityos Special Permit & Related Application Fees.

Table 4-4: Proportion of Fee in Overall Development Cost for Multi-family Residential Developments

Development Cost for a typical unit	Park Grove NW Cityview		Bridges @ Florence	Edison Plaza
Total Number of Units	148	45	34	128
Total est. fees per project:				
Entitlement Fees	\$12,549	\$5,561	\$7,345	\$13,786
Fresno Metro Flood Control Fees	\$57,135	\$4,263	\$12,651	\$54,277
Air District 9510 Fees	\$34,441	\$734	\$490	\$490
TOTAL Fees Per Project	\$104,125	\$10,558	\$20,486	\$68,553
Total Estimated Fees Per Unit	\$703.55	\$234.62	\$602.52	535.50
Typical estimated cost of	\$228,140	\$240,469	\$203,132	\$130,934
development per unit				
Est. proportion of fee cost to overall	0.3%	0.1%	0.3%	0.4%
development cost per unit				

October 2015

Table 4-5: Proportion of Fee in Overall DevelopmentCostforRecentSingle-familyResidentialDevelopment

Development Cost for a typical unit	T-5626
Total est. fees per unit	\$15,544
Typical estimated cost of development per unit	\$186,047
Est. proportion of fee cost to overall	
development cost per unit	8.35%

October 2015

Development of a one-unit single-family home would not require any of the mentioned application fees if no variance or other development standard modifications were necessary. The only fees associated with this type of project are building permit and related impact fees. Building permit fees vary and are based on square footage of the unit.

Table 4-6 shows average fees for special permits and planning applications for both single- and multi-family units. For the City, entitlement fees now cover the full cost of processing by City staff. Although the fees themselves have increased, the percentage of fee cost as a part of total production cost has remained stable. While not a major constraint factor, increased fees have played a measurable role in increasing housing costs.

The City of Fresno has a long-standing adopted Inner City Development Policy that reduces fees for new development in certain areas. Under this program, Fees shown in Table 4-6 with two asterisks (**) are reduced by 50 percent for Inner-City areas with the exception of alcohol CUP applications. In Herndon Townsite, Highway City, and Pinedale areas, these reduced fees are limited to residential projects. More detail on the Inner City fee reductions are noted below in Table 4-7.

Permit	Fee	Permit	Fee
Conditional Use Permit *1		Site Plan Review *1	
New Applications	\$8,177**	New Application	\$6,905**
Mid-rise/High-rise bldg.		Amended SPR	. ,
5 5		Amendment to approved SPR	\$2,726**
Amended Permit		Revised Exhibit (major)	\$1,590**
Minor Amendment	\$3,271**	Revised Exhibit (minor)	\$727**
Revised Exhibit (major)	\$2,135**	Hourly consulting fee	
Revised Exhibit (minor)	\$909**		
		Rear Yard Encroachment	\$591
Corrected Exhibit (all CUP)	\$545**		
after 2+hr. consultant fee as req. (1hr.	Min.)		
Special Use CUP (Asterisked Use)	\$6,342**		
Secondhand Store, C-5	\$0,0 IL	2nd Unit	
Adult day-care/residence support fam	ilv	Site Plan	\$2,630
Thrift Shop		Parks, Fire, Traffic, & Police	\$604
Billboard/Offsite Subdivision Sign		No EA fee	\$001
Miscellaneous Fees			
ISO Containers	\$727**	Variance	
Base Refund Fee	\$144	Security Related	\$6,160**
Zoning Inquiry (1 hour deposit)	\$182	Single-family on 1 net ac or less	\$6,160**
	ψ10 <u>2</u>	Inner City	\$3,080
Traffic Study (100 peak trips)	\$288	All other applications	\$8,020**
*1 PLUS:	ψ200	MINOR DEVIATIONS	\$808
Street Tree LS Plan Check	\$56		ψουο
Fire Prevention Review	\$247	ENVIRONMENTAL ASSESSMENT	Г С * 2
Traffic Engineering Review	\$91	Categorical Exemption	\$1,181**
Police Review	\$210	Finding of Conformity	\$3,634**
Folice Review	φ210	Mitigated Negative Declaration	\$8,722**
GOVERNMENT EA's		Related Special Studies for	ψ0,722
Exemption	\$1,181**	all EAs	hourly rate
Finding of Conformity	\$3,634**	Planning review of othersq Special	nouny rate
Mitigated Negative Declaration	\$8,722**	Studies	\$328
Miligated Negative Declaration	\$0,12Z		\$492
		Planning review of Traffic Studies	
		EIR focus . minimum deposit	\$59,147
Tentative Tract Map		EIR Program . minimum deposit FISH & GAME ASSESSMENT	\$86,948
	¢2.022		
Pre-application and verification	\$3,033	(for applicable projects)	¢0.404.50
Per Map Per each 50 Lots	\$16,700	Negative Declaration Mitigated Negative Declaration	\$2,101.50
	\$8,815		\$2,101.50
Traffic	\$470	Environmental Impact Report	\$2,919
Fire	\$134	Environ. Document/Certified	\$992.50
Parks	\$124	Regulatory Program	
Police	\$210	*2 DL LIC:	
Map Extension	\$210	*2 PLUS:	
	#5 000	City filing fee	\$55
LOT LINE ADJUSTMENT	\$5,360	County filing fee	\$50
VOLUNTARY PARCEL MERGER	\$5,360	GENERAL PLAN AMENDMENT	\$10,539**
	<u> </u>	Plan Modification	\$4,597
		Inner City	\$5269.50
		Traffic Review	\$163

Table 4-6: Special Permit and Related Planning Application Fees (Updated 11/14/14)

Table 4-6: Special Permit and Related Planning Application Fees (Updated 11/14/14)

Permit	Fee	Permit	Fee
SUBDIVISION SALES TRAILER			
Minor Amendment (trailer & on-site	e parking)	REZONE	\$10,325**
, ,	\$2,726	Modification to zoning conditions	\$9,147**
Traffic	\$91	Traffic Review	\$110
Fire	\$247	Fire Department	\$134
Trailer only	\$640		
•		SECURITY WIRE PERMIT	\$454
ADMINISTRATIVE TIME EXTENTION			
Special Permit	\$210	HOUSE MOVING/STREET USE	\$54
COVENANTS		EASEMENT ENCROACHMENT	\$420
Preparation and recording	\$1,094		
Revision of Covenants	\$721	DIRECTOR'S CLASSIFICATION	\$3,933
Release of Covenants	\$721	ANNEXATION (LAFCO fees	
		must be paid by the applicant)	
ADDRESS		Inhabited	\$11,463
Assignment . Parcel Map	\$256	Un-inhabited	\$8,193
Assignment . Tract Map	\$364		
Change (per address)	\$250	ZONING ORD. TEXT AMENDMENT	\$12,381
		SIGNS	
		Master sign program	\$999
		Sign (Master)	\$182
		Sign Review	\$318
		Banner Review	\$182

Source: City of Fresno, November 2014 Fee Schedule

Table 4-7: Inner City Fee Reductions for New Development

Permit	Fee	Notes
Voluntary Pre-application Review	\$105	
Plan Amendments	\$1,060	
Rezonings	\$520	
Parcel Maps		50% of normal fee
Conditional Use Permits		50% of normal fee
Site Plan Review Applications		50% of normal fee
Grading Permits		50% of normal fee
Voluntary Change of Occupancy		50% of normal fee
(when not a result of code enforcement)		
Variance to Review Development Standards	\$110	
Environmental Assessments (*included in above flat fees)	*	
Director-Initiated Rezonings in Case of Injustice of Hardship	\$0	
Minor Deviation	\$320	
Relocation Inspection Within Inner City Area		50% of normal fee

Source: City of Fresno, Inner City Development Policy, 2015

Standards, Dedications, and Improvements

Site improvements and property dedications are important components of new development and contribute to the creation of decent housing. Housing construction in Fresno is subject to a variety of site improvement and building code requirements that add to the cost of development. Developers are generally responsible for covering the full cost of water, sewer, road, and drainage improvements within their projects. Typically, site improvements are requested during the planning review process.

Improvement requirements are the same throughout the city of Fresno, however some sites require fewer improvements if the infrastructure already exists and is in good condition. Typical off-site infrastructure improvements for new projects include constructing new streets, which include undergrounding of utilities, parkway landscaping, curbs, gutters, sidewalks, and street lighting that are in compliance with standards as defined in the General Plan and the Municipal Code. Local residential streets require a dedication of 56 feet with a curb-to-curb width of 36 feet for a design with parking on both sides of the street (Public Works Standard P-56).

In areas already served by infrastructure, site improvement requirements vary depending on the existing condition of each project site. Usually, only standard connection laterals are required for most project utilities. The undergrounding of utilities from the nearest pole to the project is required of all projects (although there is a process for the granting of waivers in hardship cases), and street tree planting may also be required. New subdivisions typically require public and circulation improvements for the orderly and efficient development of the community.

As stated in the Municipal Code (Section 15-3804), site improvements for residential subdivisions include:

- •
- Grading of streets and alleys, installation of street lighting, drainage pipes or lines, and drainage structures.
- Installation of sidewalks, curbs, gutters, and driveway approaches, unless the Standard Specifications for the Street Section do not require the improvements.
- Surfacing of a width and quality suitable for the particular type of street or alley as established in specifications adopted therefore.
- Pedestrian ways, including paving, landscaping, and fences and walls as may be required.
- Bikeways as may be required.
- Trails, Greenways, or Parks. As may be required.
- A water system of sufficient design and capacity to furnish an adequate water supply for each lot in the subdivision and for adequate fire protection to the area, as determined by the City Engineer.
- Sanitary sewer facilities and connections for each lot.
- Services from all utilities for each lot, made in such manner that will avoid or minimize disturbance of completed street improvements.
- The installation and planting of median islands, as may be required.
- Street Trees

- Street Signs
- The installation of an underground street lighting system approved by the City Engineer, as required.

Overall, the purpose of on- and off-site requirements is to ensure the health and safety of residents. These improvements are not seen as constraints to development as efficient site planning should balance necessary on-site improvement costs to make affordable housing feasible. While required on- and off-site improvements may add to the cost of housing on affected properties, it is not evidenced that these requirements and associated costs represent a higher standard than other jurisdictions in the County and beyond. On- and off-site improvement requirements do not constitute extraneous requirements, and the additional cost associated with these requirements may enhance property value. In addition to its Inner City Planning Application Fee Incentive Program (see Chapter 6) the City of Fresno has recently adopted a fee waiver program that applies to mixed use projects in economically disadvantaged areas. The program waives development impact fees for police and fire facilities, regional streets, new growth streets and traffic signals for qualifying projects.

In addition, the City incentivizes infill development of all types by adoption of a tiered system of traffic Level of Services (LOS) standards and requirements for Traffic Impact Studies. General plan policy MT-2-i addresses LOS standards that would require a Traffic Impact Study. This system provides a ranking of the efficiency of a street segment or intersection with six categories ranging from A (free traffic flow with individual vehicles virtually unaffected by the presence of other vehicles) to F (forced, stop-and-go travel with the volume of vehicles substantially exceeding the capacity of the street). The LOS standards are more relaxed for existing, developed areas of the city where higher density and affordable housing would most likely be located. For example, the Downtown area has a level of service standard of F and built out areas of the city where infill development is encouraged must maintain a peak hour LOS standard of E. The Cityos previous General Plan policies called for an LOS D throughout the city, which was a standards that required more traffic improvement and was sometimes a barrier to new infill development in the center of the city.

The following criteria apply:

- Traffic Impact Zone I (TIZ-I):TIZ-I represents the Downtown Planning Area. Maintain a peak hour LOS standard of F or better for all intersections and roadway segments.
- Traffic Impact Zone II (TIZ-II): TIZ-II generally represents areas of the city currently built up and wanting to encourage infill development. Maintain a peak hour LOS standard of E or better for all intersections and roadway segments.
- Traffic Impact Zone III (TIZ-III):TIZ-III generally represents areas near or outside the city limits but within the sphere of influence as of December 31, 2012. Maintain a peak hour LOS standard of D or better for all intersections and roadway segments.

 Traffic Impact Zone IV (TIZ-IV): TIZ-IV represents the southern employment areas within and planned by the City. Maintain a peak hour LOS standard of E or better for all intersections and roadway segments.

Building Codes

Building and safety codes are adopted to ensure the construction of safe and decent housing. These codes and standards also have the potential to increase the cost of housing construction or maintenance.

The Cities of Fresno and Clovis, the County of Fresno, along with the Fresno City and County Chambers of Commerce, and the Building Industry Association have an effective review committee that meets yearly. That committee reviews electrical, plumbing and mechanical codes of the three jurisdictions. The goal is to develop uniform codes and other processes as the need arises.

Community Revitalization (Code Enforcement)

The Code Enforcement staff of the City responds to all complaint calls within three days. As stated in Chapter 5 (Accomplishments), the City Development and Resource Management Department, Community Revitalization Division set a goal of assertively conducting targeted neighborhood inspections of 35,000 housing units for potential health and safety issues. The majority of housing cases (estimated at 80 percent) received by the Community Revitalization Division are nuisance cases - open vacant properties, blighted (rubbish, junk and debris), fire hazards (dry weeds and grass). The remaining 20 percent of the housing cases addressed by the Division include structural deficiencies.

Business-Friendly Fresno

The City of Fresno has replaced former planning and development "red tape" with an easy to follow, customer-focused approval process, known as Business-Friendly Fresno. The new straightforward approach identifies projects based on their complexity. The City of Fresno has developed Business Friendly Fresno to establish accountability and clear protocols and authority for decision-making that align with the General Plan and the Development Code. The program establishes an optimized process based on the complexity of a project. The simpler a project, the quicker the review with some projects being approved over the counter. For more complex projects, the developer can meet with the Development Review Committee (DRC) comprised of a staff person from all of the reviewing departments, to collaboratively discuss the application and receive concise and thorough feedback. Business-Friendly Fresno streamlines the development process, eliminating roadblocks for projects that meet the defined process criteria.

Planning and Policy Constraints

Policies related to the location of areas designated for housing development and the density of that development are set through the City's overarching planning policies.

The quantity of land designated for residential uses is adequate to accommodate the city's anticipated growth through 2035 and beyond.

Land Use Controls

The Fresno General Plan sets forth policies that guide new development, including new residential development. Table 4-8 summarizes the land use designations within the city that allow residential uses, as well as their permitted net densities (without density bonus).

	Minimum Density	Maximum Density (DU per				
General Plan Designation	(DU per acre)	acre)	Notes			
Buffer		0.05 (1 unit per 20				
		net acres)				
Low Density Residential	1 unit per 5 acres	3.5				
Medium Low Density Residential	3.5	6				
Medium Density Residential	5	12				
Medium High Density Residential	12	16				
Urban Neighborhood Density	16	30				
High Density Residential	30	45				
Neighborhood Mixed Use	12	16	Min. 50%			
			Residential			
Corridor/Center Mixed Use	16	30	Min. 40%			
			Residential			
Regional Mixed Use	30	45	Min. 30%			
			Residential			
Downtown Planning Area Land Uses Allowing Residential Uses*:						
Downtown- Central Business		60				
District (CBD)						
Downtown- Town Center		45				
Downtown- Neighborhood Center		30				
Downtown- Chinatown District		45				
Downtown- Corridor General		30				
Downtown- Neighborhoods		16				
Downtown- South Stadium District		60				

Table 4-8: Fresno General Plan Land Use Designations

*Note: The density standards in Downtown are included in the General Plan for capacity analysis purposes. No site specific density maximums are established for the Downtown Planning Area. Source: Fresno General Plan, Urban Form, Land Use, and Design Element

Residential Development Standards

Existing land use districts within the Fresno Development Code provide for a range of residential uses within the Buffer² designation, six single-family districts, four multi-family districts, three mixed-use districts and two commercial districts. Table 4-9 shows Development Standards by zoning district.

² The Buffer land use designation in the City of Fresno General Plan, Urban Form, Land Use, and Design Element is intended to separate urban uses from long-term agricultural uses in order to preserve long-term viable agricultural areas and intensive farming operations adjoining but outside the Planning Area.

Zoning	Max.	Min. Lot	Minimum Yard Setback		Minimum	Density (DU	Max. Lot	Permitted	
District	Height	Width	Front	Side	Rear	Lot Area	per Acre)	Coverage	Uses
Residential Single Family (RS) Districts									
RE	35	80-160	35	10-35	20	5 acres	0.2	30%	SF*
RS-1	35	80-160	35	10-25	20	36,000	1.2	30%	SF*
RS-2	35	80-130	30	10-25	20	20,000	2.2	30%	SF*
RS-3	35	60-90	25	5-20	20	9,000	0.2-3.5	35%	SF*
RS-4	35	40-70	13	4-10	10	5,000	3.5-6	50%	SF*
RS-5	35	30-60	13	3-10	10	4,000	5-12	60%	SF/MF*
Residential Multi-Family (RM) Districts									
RM-1	40		10-20	10-15	20		12-16	50%	SF/MF*
RM-2	50		10-20	10-15	15		16-30	50%	MF*
RM-3	60		10-20	10-15	15		30-45	60%	MF*
RM-MH	35		10-20	10-15	10		12-16	50%	MF*
Mixed-Use Districts (MX)									
NMX	40		0	0	0		12-16		SF/MF*
	40		0	0	0		(1.5 FAR)		
CMX	60		0	0	0		16-30		SF/MF*
			0	0	0		(1.5 FAR)		
RMX	75		0	0	0		30-45		SF/MF*
				, in the second se			(2.0 FAR)		
Commercial (C) Districts Allowing Residential Development									
CMS	35		0	0	0		Max 16 DU/ac		SF/MF*
							and 1.0 FAR		
CR	75	100	15	0	0	10,000	Max 16 DU/ac		SF/MF*
				_			and 1.0 FAR		

Notes: Densities in the Residential Single Family Districts are based on corresponding land use designation in the Fresno General Plan. For Mixed Use zones, minimum residential density is not required for projects on lots less than 20,000 sq. ft. in area, projects further than 1,000 feet from a planned or existing BRT route and projects which submit a Development Permit application prior to January 1, 2019. For mixed-use and commercial districts, all permitted uses are allowed either alone or in combination with other permitted uses unless otherwise stated.

*See Development Code for additional uses.

Source: City of Fresno Development Code, 2016

Note that all new development has an obligation to provide open space. Fresno City Code requires that a minimum of 3 acres per 1,000 population be set aside for parks. Pursuant to State law, in-lieu fees may be paid instead of land dedication. The parkland requirement amounts to .00933 acres per single-family residence, and .00759 acres per multi-family unit.

The type, location and density of residential development are primarily regulated through the Development Code. The Code serves to protect and promote the health, safety, and general welfare of the residents of the community while also serving to implement the goals and policies of the General Plan. Reflective of the diversity of the residential offerings in Fresno, the standard minimum lot size for single-family residential zoning districts ranges from 4,000 square feet (RS-5) to 5 acres (RE). This translates to densities ranging from one unit per 5 acres to ten-plus residential units per

net acre. The allowable density in multi-family residential zoning districts ranges from 12 residential units per acre up to 45 units per acre.

All single-family residential districts have established development standards for minimum lot area, building setbacks, lot width and depth, and building height. The multi-family residential districts have additional standards for building coverage and open space areas. Residential development is also permitted in three mixed-use districts and two commercial districts. In addition, zoning standards for three Downtown districts are in the process of being established and will be in place by mid-2016.

Zoning standards for the Downtown districts are in the process of being established and are projected to be in place by mid-2016. In the interim, the City has adopted a Zoning Designation Translation Table that identifies the applicable standards in the newly adopted Development Code that correspond to that parcel's existing zoning designation. The use of the Zoning Designation Translation Table allows for continued development activity prior to incorporating the new Downtown zoning districts. The Downtown zoning standards will contain a residential capacity limit for the area of 9,000 units with unlimited density on Downtown properties. After new Downtown zoning is in place, additional capacity will be available on other vacant sites not identified in this sites inventory, allowing residential development where it was not previously permitted. There will be no density limits for Downtown properties once the new standards are in place. The Cityos development policies in Downtown emphasize infill development and a revitalized central core area as the primary activity center for Fresno and the region by locating substantial growth in the Downtown, and along the corridors leading to the Downtown. Revitalization projects in the city Downtown include the \$20 million Fulton Mall project that will reintroduce car traffic to a 6-block section of Downtown and create a complete street, including a pedestrian-friendly corridor. In addition, planning is nearly complete for the area of Downtown within 1/4 mile of the High Speed Rail Station, located at Mariposa and H Streets. Together the Fulton Street and High Speed Rail Station area projects are expected to serve as catalysts to revitalize Downtown. To facilitate higher density mixed use development in the downtown, an environmental impact report is being prepared to environmentally assess the pending downtown plans and code so that new development would not require further environmental analysis.

Flexibility with regard to development standards is available through use of the Planned Development (PD) Overlay District which allows for an alternate process to accommodate major and unique developments for residential, commercial, professional, or other similar activities. The PD overlay district is intended to provide assurances to a land developer to reduce the economic risks of a project while providing a flexible means of promoting comprehensive planning and orderly development.

The Fresno Urban Growth Management Process, adopted in 1976, is intended to identify the demands on municipal facilities, improvements, or services created by any proposed residential, commercial, industrial, or other type of development and to provide the means for satisfying such demands; to identify any deleterious effects of any such development and protect the city and its residents against such effects by minimizing the costs of municipal facilities, improvements, and services; and to maintain a high quality of such facilities, improvements, and services. The City does not have adopted growth control measures besides the Urban Growth Management process, nor has the City ever adopted any moratoria and prohibitions against multi-family family housing or mixed-use projects. Rather, the City encourages the development of mixeduse projects. In 2008, the City amended the Zoning Ordinance to allow mixed-use projects in commercially zoned properties with flexible development standards. The City has taken further steps to encourage mixed-use development by creating new mixed-use designations in the General Plan and Development Code are strategically located on transit corridors and in higher density areas like Downtown. Density bonuses are provided for Transit Oriented Development near transit stations and any project proposed in a mixed-use district receives priority processing and streamlined review.

Density Bonus

The City of Fresno adopted a Density Bonus Ordinance (Article 22 of the Development Code) that is in accordance with the California Government Code. California Government Code Section 65915 provides that a local government shall grant a density bonus of at least 20 percent (five percent for condominiums) to a developer of a housing development agreeing to provide at least:

- Ten percent of the units for lower-income households;
- Five percent of the units for very low-income households;
- Ten percent of the condominium units for moderate-income households; or
- A senior citizen housing development;

Additional incentives, or financially equivalent incentive(s), are provided to developers that provide qualified donations of land, condominium conversions, and/or child care facilities.

The density bonus law also applies to senior housing projects and projects which include a child care facility. In addition to the density bonus stated above, the statute includes a sliding scale that requires:

- An additional 2.5 percent density bonus for each additional increase of one percent in very low-income units above the initial five percent threshold;
- A density increase of 1.5 percent for each additional one percent increase in lowincome units above the initial 10 percent threshold; and
- A one percent density increase for each one percent increase in moderateincome units (in condominiums and Planned Developments) above the initial 10 percent threshold.

These bonuses reach a maximum density bonus of 35 percent when a project provides either 11 percent very low-income units, 20 percent low-income units, or 40 percent moderate-income units. In addition to a density bonus, developers may also be eligible for one or more development concessions or incentives. There is no density bonus maximum in Mixed-Use Districts. In addition to the State Density Bonus program, Fresno offers a Transit-Oriented Development (TOD) Height and Density Bonus. The purpose of the TOD Height and Density Bonus is to provide flexibility for projects that promote walkability, livability, and transit ridership near stations for Bus Rapid Transit and other enhanced transit service. The TOD Height and Density Bonus may be used in combination with an Affordable Housing Density Bonus. The City also allows a project to exceed the maximum height and/or the maximum residential density of the Base District if all three of the following criteria are met:

- The project site is located entirely within an MX District.
- The project site is located within 500 feet of an existing or planned Bus Rapid Transit station or a station for a similar enhanced transit service as determined by the Review Authority.
- The project will provide one of the following public benefits:
 - a) A Public Plaza per Section 15-1104-E.1.c; or
 - b) Qualifying public art at the discretion of the Review Authority; or
 - c) 90 percent or greater frontage coverage along the street which features the Bus Rapid Transit route or other enhanced transit route.

For qualifying project sites, the bonus height may exceed the Base District height by 25 percent. The bonus density may exceed that of the Base District by 100 percent.

In general terms, the City's residential development standards do not act as a constraint to the development of new housing and affordable housing. The overriding constraint to the provision of affordable housing is the scarcity of available local, State and federal funding to help subsidize affordable housing projects

Parking

Parking is an important development regulation in communities. Adequate parking for residential projects contributes to the marketability of a development project, the safety of residents, and its appearance. Parking requirements for residential uses in Fresno are summarized in Table 4-11.

Use	Required Spaces	Notes
Single-unit residential up to 2 bedrooms	1 space per dwelling unit	Must be within a garage
Single-unit residential 3 or more bedrooms	1 space per dwelling unit	Must be within a garage
Second Dwelling Unit	1 covered space per 1-bedroom unit; 1 additional, covered or uncovered, parking space for 2 or more bedrooms in the second dwelling unit.	 A tandem parking space may also be used to meet the parking requirement for the Second Dwelling Unit, providing such space will not encumber access to a required parking space for the primary single-unit dwelling. An existing 2 vehicle garage and/or carport may not be provided in-lieu of these parking requirements unless the parking spaces are accessed from

Table 4-11: Parking Standards for Residential Use

Use	Required Spaces	Notes		
		different garage doors.		
Multi-Unit Residential (Studio)	1 space per unit; 0.75 spaces per unit in MX and CMS Districts.	One covered space shall be designated for each unit. One additional uncovered guest parking space shall be provided for every 4 units. In MX and CMS Districts, required parking shall be covered. One additional guest parking space must be provided for every 4 units for projects greater than 4 units.		
Multi-Unit Residential (1- or 2- bedroom)	1 space per unit	One covered space shall be designated for each unit. One additional uncovered guest		
Multi-Unit Residential (3+ bedrooms)	1.5 spaces per unit	parking space must be provided for every 2 units. In MX and CMS Districts, required parking shall be covered. One additional guest parking space must be provided for every 4 units for projects greater than 4 units.		
Affordable Housing (studio, 1-, and 2- bedroom)	0.75 spaces per unit	1 covered space per unit plus 1 additional uncovered guest parking space for every 4		
Affordable Housing (3+ bedrooms)	1.5 spaces per unit	units.		
Residential Care, Limited	None in addition to parking required for residential use.			
Residential Care, General	2 spaces for the owner-manager plus 1 for every 5 beds and 1 for each non-resident employee.			
Residential Care, Senior	1 space for every 7 residents plus 1 for each live-in caregiver. Facilities serving more than 15 residents shall also provide 1 space for each caregiver, employee, and doctor on-site at any one time.			
SRO	0.5 spaces per unit			

Source: City of Fresno Development Code 2016

Parking requirements do not constrain the development of housing directly. However, parking requirements may reduce the amount of available lot areas for residential development. The City determines the required number of parking spaces based on the type and size of the residential unit and has found the required parking spaces to be necessary to accommodate the number of vehicles typically associated with each residence. The City also provides a reduced parking requirement for affordable housing developments (up to 2-bedroom units), mixed-use residential uses (up to 1-bedroom units), specific multi-family developments with transit accessibility, and developments that have shared parking to encourage the development of such uses.

Zoning for a Variety of Housing Types

Second Dwelling Units

In Fresno, second dwelling units are permitted as an accessory use to single-unit dwellings, consistent with the Government Code Section 65852.2. Second dwelling units, backyard cottages, tiny houses and accessory living quarters may be established on any lot in any residential district where single-unit dwellings are existing or permitted. Only one second unit, backyard cottage, tiny house or accessory living quarters may be

permitted on any one lot. Minor deviations and/or variances to meet the minimum lot sizes are not permitted.

Manufactured Housing

State law requires local governments to permit manufactured or mobile homes meeting federal safety and construction standards on a permanent foundation in all single-family residential zoning districts (Section 65852.3 of the California Government Code). In Fresno, a manufactured/factory built house is considered to be a single-family detached dwelling unit and is treated as such.

Residential Care Facilities

Residential Care Facilities Limited (those serving 6 or fewer clients) are allowed by right in all zones that allow residential uses subject to the same development standards and permit processing standards as other residential uses in those zones, pursuant to the California Lanterman Developmental Disabilities Services Act. Residential Care Facilities General (providing care for more than 6 persons) are permitted by right in the RM-2 and RM-3 districts and conditionally permitted in the residential single-family districts (RS-1 to RS-5), the RM-1 district, and in the CMS district.

Emergency Shelters

Emergency shelters are allowed without discretionary review in the RMX, CG, RBP, IL, and PI zoning districts. Combined, these zone districts make up 16,236 acres of the city. In addition to the same land use regulations and development standards that apply to all development within the identified districts (e.g., lot size, setbacks, building height, etc.), an emergency shelter proposed in these district must comply with the following operational standards found in Section 15-2729 of the Development Code:

- Number of Residents. The number of adult residents, not including staff, who
 may be housed on a lot that is smaller than one acre shall not exceed the
 number of persons that may be accommodated in any hospital, elderly and long
 term care facility, residential, transient occupancy, or similar facility allowed in the
 same district.
- Length of Occupancy. Occupancy by an individual or family may not exceed 180 consecutive days unless the management plan provides for longer residency by those enrolled and regularly participating in a training or rehabilitation program.
- Outdoor Activities. All functions associated with the shelter must take place within the building proposed to house the shelter, except for children's play areas, outdoor recreation areas, parking, and outdoor waiting. Outdoor waiting for clients, if any, may not be in the public right-of-way, must be physically separated from the public right-of-way, and must be large enough to accommodate the expected number of clients.
- Minimum Hours of Operation. At least eight hours every day between 7 a.m. and 7 p.m.
- Employee Presence. On-site employee presence must be provided at all times.
- Toilets. At least one toilet must be provided for every 15 shelter beds, unless a greater number is required by State law.

 Management Plan. The operator of the shelter must submit a management plan for approval by the Director. The Plan must address issues identified by the Director, including transportation, client supervision, security, client services, staffing, and good neighbor issues.

Supportive and Transitional Housing

State law (AB 2634 and SB 2) requires local jurisdictions to address the provisions for transitional and supportive housing. Under Housing Element law, transitional housing means buildings configured as rental housing developments, but operated under program requirements that require the termination of assistance and recirculating of the assisted unit to another eligible program recipient at a predetermined future point in time that shall be no less than six months from the beginning of the assistance (California Government Code Section 65582(h)). Supportive housing means housing with no limit on length of stay, that is occupied by the target population, and that is linked to an onsite or offsite service that assists the supportive housing resident in retaining the housing, improving his or her health status, and maximizing his or her ability to live and, when possible, work in the community. Target population means persons with low incomes who have one or more disabilities, including mental illness, HIV or AIDS, substance abuse, or other chronic health condition, or individuals eligible for services provided pursuant to the Lanterman Developmental Disabilities Services Act of the Welfare and Institutions Code and may include, among other populations, adults, emancipated minors, families with children, elderly persons, young adults aging out of the foster care system, individuals exiting from institutional settings, veterans, and people experiencing homelessness (California Government Code Sections 65582(f) and (g)).

Accordingly, State law establishes transitional and supportive housing as a residential use and therefore local governments cannot treat it differently from other similar types of residential uses (e.g., requiring a use permit when other residential uses of similar function do not require a use permit). The City of Fresno Development Code specifies that transitional and supportive housing constitutes a residential use and are subject only to those restrictions that apply to other residential uses of the same type in the same district.

Single Room Occupancy (SRO)

Single room occupancy (SRO) hotels and/or boarding homes, which house between five and 15 guests, are collectively referred to as SROs. SRO units are one room units intended for occupancy by a single individual. It is distinct from a studio or efficiency unit, in that a studio is a one-room unit that must contain a kitchen and bathroom. Although SRO units are not required to have a kitchen or bathroom, many SROs have one or the other. Buildings that provide SRO dwellings are permitted by right in the CG zone and conditionally permitted in the RM-2 and RM-3 districts.

Farmworker Housing

The California Employee Housing Act requires that housing for six or fewer employees be treated as a regular residential use. The Employee Housing Act further defines housing for agricultural workers consisting of 36 beds or 12 units be treated as an agricultural use and permitted where agricultural uses are permitted. The Fresno Development Code defines Agricultural Labor Housing as living accommodations for employees and their immediate families employed for the exclusive purpose of agricultural pursuits either on the premises or off site. It includes single- or multi-unit dwellings, including mobile homes and dormitories. Agricultural labor housing is permitted by right in the Buffer (B) district. The Buffer District is intended to separate urban uses from commercial agricultural uses to preserve long-term viable agricultural areas and intensive farming operations in adjacent areas. The Buffer District serves to prevent urban residential and related uses from developing near agricultural operations, and thereby infringing on full operation of farmland of importance. A program is included in the Housing Plan that directs the City to review the Development Code to ensure continued compliance with the Employee Housing Act.

Housing Accessibility for Persons with Disabilities

Land Use Controls

Residential Care Facilities Limited (those serving 6 or fewer clients) are allowed by right in all zones that allow residential uses subject to the same development standards and permit processing standards as other residential uses in those zones, pursuant to the California Lanterman Developmental Disabilities Services Act. Residential Care Facilities General (those serving more than clients) are permitted by right in the RM-2 and RM-3 districts and conditionally permitted in the residential single-family districts (RS-1 to RS-5), the RM-1 district, and in the CMS district.

Definition of Family

The Development code does not define %amily.+

Reasonable Accommodation

Building and development standards may constrain the ability of persons with disabilities to live in housing units that are suited to their needs. Reasonable accommodation refers to flexibility in standards and policies to accommodate the needs of persons with disabilities. The Cityos Development Code allows for special provisions that meet the needs of persons with disabilities without the need for variances. The Cityos Reasonable Accommodation Ordinance is codified in Article 57 of the Development Code. A request for reasonable accommodation may be submitted on an application form provided by the City or be made orally to the Director. Additionally, the City is required to help assist the applicant in preparing the application if needed. Generally, an application for a reasonable accommodation shall be granted in thirty days and must be granted if the following findings are made:

- The housing, which is the subject of the request for reasonable accommodation, is to be used by an individual protected under fair housing laws;
- The requested accommodation is necessary to make specific housing available to an individual protected under fair housing laws;

- The requested accommodation does not impose an undue financial or administrative burden on the City; and
- The requested accommodation does not require a fundamental alteration in the nature of a City plan, policy, rule, regulation, or code.

Permits and Processing

The City does not impose special permit procedures or requirements that could impede the retrofitting of homes for accessibility. The Cityc requirements for building permits and inspections are the same as for other residential projects and are straightforward and not burdensome. City officials are not aware of any instance in which an applicant experienced delays or rejection of a retrofitting proposal for accessibility to persons with disabilities.

As discussed above, group homes of six or fewer persons are allowed by right, as required by State law, in all districts that allow residential uses. No CUP or other special permitting requirements apply to such homes. There is no CUP requirement for group residential and residential care facilities of more than six persons in most residential districts with the exception of the RM-2 and RM-3 districts where they are permitted by right.

Universal Design Element and Retrofit Assistance

In 2008, the Fresno City Council adopted a Universal Design Ordinance governing new construction or modification of City-subsidized housing using visitability and aging in place as guiding principles. The program includes the following four items: 1) one ‰ step+entry, 2) accessible interior routes, 3) accessible kitchen counter space, and 4) ground floor facilities for units over 750 square feet in size. The City requires the incorporation of Universal Design features in affordable housing developments through a development agreement.

Conservation of At-Risk Housing

Section 65583(a) of the Housing Element Law requires that there be an analysis of existing or potential % t-risk+ assisted housing developments, which are eligible to convert to market-rate housing over the next ten (10) years. The conversion may be due to termination of subsidy contracts, mortgage prepayment, or expiration of use restrictions. Assisted housing developments are multi-family rental housing projects that receive or have received government assistance under federal programs (i.e., State and local multi-family revenue bond programs, local redevelopment programs, the federal Community Development Block Grant Program, and HOME Investment Partnerships Program).

"At-Risk" Housing Units

HUD Federally Assisted Projects

Table 4-12 lists HUD-assisted, at-risk housing development projects within the Fresno city limits. The developments were originally built or renovated with commitments of various HUD Programs. Under the Project-Based Section 8, the federal government

provides the project owner with the difference between a tenant¢ rent contribution (which is limited to 30 percent of income) and a higher rent set by HUD. Unlike the Housing Choice Voucher (formerly Section 8), the subsidy is tied to the project and cannot be used by the tenant if they move elsewhere. These Project-based Section 8 contracts were set for a number of years, ranging from five to 40; however, most of the contracts allow owners to opt out after every five years. If the owner decides not to renew for the subsequent five-year term, the tenants would lose their rent assistance. Within the next ten years (2015-2025), 1,449 federally assisted housing units in the city of Fresno will be %at-risk+of converting to market rate housing, based on opt-out dates. However, it should be noted that other affordability covenants may be in place on individual projects that would preclude conversion. Many affordable housing developments are owned by nonprofit companies with missions to provide affordable housing in perpetuity, thus lessening the likelihood for conversion.

Name	Address	Program	Assisted	Market	Total	Opt-Out Date	Owner
	1329 E. Rev. Chester Riggins Ave.,						
Bigby Villa	93706	HUD/LIHTC/LMSA	177	3	180	12/31/17	For Profit
El Cazador Apartments	4851 Cedar Ave., 93726	Preservation	64	36	100	12/31/15	For Profit
Garland Gardens	3726 N. Pleasant Ave., 93705	HFDA/8	51	0	51	7/23/20	For Profit
Glen Agnes . Seniors	530 W. Floradora Ave., 93728	HFDA/8	149	0	149	4/02/19	Non Profit
Kearney-Cooley Plaza	720 W. Hawes Ave., 93706	LMSA	139	11	150	6/30/25	Non Profit
Kings Canyon							
Apartments	5271 E. Kings Canyon, 93727	LMSA	65	9	74	10/31/15	For Profit
Masten Towers	1240 Broadway Plaza, 93721	LMSA	204	0	206	7/31/22	Non Profit
Millbrook Park							
Apartments	7077 N. Millbrook Ave., 93720	8	75	0	75	5/1/20	For Profit
Pleasant Village							
Apartments	3665 N. Pleasant Ave., 93705	HUD/LIHTC/LMSA	98	1	99	9/30/18	For Profit
Silvercrest Fresno	1824 Fulton St., 93721	202/8	158	0	158	12/1/19	Non Profit
Sunnyside Glen							
Apartments	5700 E. Balch Ave., 93727	8	74	0	74	6/30/21	For Profit
Arbor Court - Disabled	4830 E. Laurel Ave., 93727	811	16	0	19	12/31/15	Non Profit
Sierra Gateway I.							
Seniors	5125 N. Marty Ave., 93727	202	79	0	80	4/30/15	Non Profit
Sierra Gateway II.							
Seniors	5125 N. Marty Ave., 93727	202	68	0	68	N/A	Non Profit
Twilight Haven II	1717 S. Winery Ave., 93727	202	32	0	32	6/1/20	For Profit

Source: City of Fresno 2015-2019 Draft Consolidated Plan; National Low Income Housing Coalition Preservation database, 2015.

State Assisted Projects

The Low Income Housing Tax Credit (LIHTC) Program was created by the Tax Reform Act of 1986 to help as an alternate method of funding housing development or rehabilitation of existing housing for low- and moderate-income households, and has been in operation since 1987. In 2014, the sale of tax credits were generating between .94 to \$1.02 on the dollar, depending on the project. The proceeds generated by the sale of tax credits are used to leverage private capital for development of new construction or acquisition and rehabilitation of affordable housing.

The total amount of tax credits is determined by the development costs, and is used by the owner of a project. However, often, because of Internal Revenue Service (IRS) regulations and program restrictions, the owner of the property will not be able to use all of the tax credits, and therefore, many LIHTC properties are owned by limited partnership groups consisting of syndications. Often times, the owner becomes a general administrative partner responsible for management of the property operations. In this manner, a variety of companies and private investors participate, investing in housing development and in return receive credit toward their federal tax liability in return.

New tax credits must be used for new construction, rehabilitation, or acquisition and rehabilitation, and projects must also meet the following requirements:

- Twenty percent or more of the residential units in the project are both rent restricted and occupied by individuals whose income is 50 percent or less of area median gross income or 40 percent or more of the residential units in the project are both rent restricted and occupied by individuals whose income is 60 percent or less of area median gross income.
- Properties receiving tax credits must remain affordable for up to 55 years.

Table 4-13 lists active Housing Tax Credit Program projects within the city of Fresno. When the LIHTC program was initially created, it only required a 15-year compliance period. Therefore, properties developed between 1986 and 1989 only have 15-year compliance periods. Post-1989 developments have at least 30-year restrictions as required by the Revenue Reconciliation Act, and more recent tax credit properties must remain affordable for up to 55 years. However, the statute allows for owners to opt out by requesting that the state find a *multiplied* contract+purchaser to buy the property during the fourteenth year of the initial 15-year compliance period. If no purchaser is found, the owner may exit the LIHTC program. If a purchaser is found, or if the owner will not sell the property, the use restrictions extend to the full 30 years. HUD statistics indicate that most LIHTC properties (95 percent) remain affordable despite having passed the 15-year period of compliance with Internal Revenue Service (IRS) use restrictions. Generally, because tax credits are competitively allocated, states may impose more restrictive requirements than the Code minimum, e.g., greater percentages of restricted units, deeper income targeting and rent levels, or longer use restrictions.

Due to the complex nature of affordability expirations for LIHTC projects, all projects (with a total of 3,890 assisted units) placed into service between and up until 2010 are included in the at-risk analysis.

Table 4-13: Low Income Housing Tax Cr	edit Proiects
---------------------------------------	---------------

	_	-			Low-	
			Zip	Total	Income	Placed-In
ID Number:	Project Name	Project Address	Code	Units	Units	Service Year
CA-1987-060	Fresno Four-Plex	4833 E. Lane	93727	4	4	1987
CA-1991-187		3207 West Shields				
	Sequoia Knolls	Ave.	93722	52	20	1991
CA-1992-040	Ross Gardens Apartments	2533 N. Marks Ave.	93722	140	139	1992
CA-1993-150	Sunshine Financial Group					
	11	3460 N. Brawley	93722	14	14	1993
	, ,	949 E Annadale Ave.	93706	222	222	1993
CA-1994-058		2060 E. Spruce Ave.	93720	100	99	1994
	Sunshine Financial Group					
	II - Dakota	3780 W. Dakota	93722	4	4	1996
	Plaza Mendoza					
	Apartments		93722	132	131	1997
	The Winery Apartments	1275 S. Winery Ave.	93727	248	248	1998
	The Village at 9th					
	Apartments	5158 N. Ninth St.	93710	240	239	1998
	The Village at Shaw					
	Apartments		93726	204	203	1998
	Cedar Tree Apartments	1755 E. Roberts	93710	143	143	1998
	Whispering Woods	5241 N. Fresno St.	93710	406	402	1998
	The Parks at Fig Garden		93705	356	356	2000
CA-2001-390		2825 W. Alamos Ave.		256	180	2001
	The Californian	851 Van Ness Ave.	93721	217	216	2001
CA-2002-455		3950 N. Del Mar Ave.		48	37	2002
	Village at Kings Canyon		93721	48	47	2003
CA-2003-162	Summercrest		93706	72	70	2003
	Westgate Gardens	846 E. Belgravia Ave.		100	99	2003
	Canyon Springs	6185 N. Figarden Dr.	93722	138	29	2004
	Brierwood Court (Fresno					
	Emerald Palms)	4402 W. Avalon Ave.		73	72	2004
	Geneva Village		93706	142	139	2004
CA-2006-120	Sandstone	1515 E. Jensen Ave.	93706	69	68	2006
	Martin Luther King Sq.	911 E. Belgravia	93706	91	90	2007
	Tanager Springs II	2147 S. Maple Ave.	93725	80		2007
	Tanager Springs I	2187 S. Maple Ave.	93725	74	72	2007
CA-2007-834	Oak Park Senior Villas	2597 S. Richelle Ave.	93725	65	64	2007
		811 W. California				
CA-2008-830	Yosemite Village		93706	69	68	2008
CA-2009-053	Parc Grove Commons II	2674 E. Clinton Ave.	93703	215	213	2009
CA-2009-096	Summer Hill Place	430 B. St. (Site A)	93706	25	24	2009
		2150 S. Elm Ave.				
	Summer Hill Place		93706	25	25	2009
CA-2010-092	Renaissance at Trinity	520 S. Trinity St.	93706	21	20	2010
		5161 E. Kings				
	Pacific Gardens	Canyon Rd. ittee (TCAC) Database. <u>w</u>				2010

Source: California Tax Credit Allocation Committee (TCAC) Database. <u>www.treasurer.ca.gov/ctcac/projects.asp</u>. Accessed November 19, 2015.

Entities Interested in Participating in California's First Right of Refusal Program An owner of a multi-family rental housing development with rental restrictions (e.g., is under agreement with federal, State, and local entities to receive subsidies for lowincome tenants), may plan to sell their st risk+property. The California First Right of Refusal Program allows these owners to accept a bona fide offer to purchase the property from one who does not intend to maintain required affordability and use restrictions (nonqualified entity), subject to the % irst Right of Refusal+ process. This process requires the owner to: a) notify each qualified entity (bidder who intends to maintain affordability and use restrictions) of the terms and conditions on the pending offer, b) provide each qualified bidder 30 days to respond to the owners notice (e.g., counteroffer), and c) accept a bid from the qualified entity (that is the same as that offered by the nonqualified bidder), unless the nonqualified entity agrees to maintain affordability and use restrictions. In addition, the owner (if now getting out-of-State affordability restricted agreements) must notify the State one year in advance of the intention to convert to market rate units or otherwise remove the affordability of the units. The State then notifies the jurisdiction of the subject location which in turn notifies and works with interested housing agencies to save the % at-risk+units.

The California Department of Housing and Community Development have listed eleven entities that may be interested in participating in California's First Right of Refusal Program.

ACLC, Inc. 42 N. Sutter Street, Suite 206 Stockton, CA 95202	Foundation for Affordable Housing, Inc. 2847 Story Road San Jose, CA 95127	Long Beach Affordable Housing Coalition, Inc. 110 W. Ocean Boulevard, #350 Long Beach, CA 90802
Affordable Homes P.O. Box 900 Avila Beach, CA 93424	Fresno Co. Economic Opportunities Commission 3120 W. Nielsen Avenue, Suite 102 Fresno, CA 93706	Self-Help Enterprises P.O. Box 351 Visalia, CA 93279
Christian Church Homes of Northern California, Inc. 303 Hegenberger Road, Suite 201 Oakland, CA 94621	Fresno Housing Authority P.O. Box 11985 Fresno, CA 93776	The East Los Angeles Community Union (TELACU) 5400 E. Olympic Boulevard, Suite 300 Los Angeles, CA 90022
Community Housing Developers, Inc. 255 N. Market Street, Suite 290 San Jose, CA 95110	Housing Assistance Corporation P.O. Box 11863 Fresno, CA 93775	

There are over 168 additional organizations, the majority of which are based in California that are interested and eligible to participate in the California First Right of Refusal Program.

Production of New Replacement Rental Housing

Housing Element Law requires an analysis of % t-risk+ units (those that could convert from affordable low-income to market-rate housing) and an estimate of the total cost to produce new rental housing comparable in size and rent levels to replace lost units. In Fresno, the estimated market value for the 5,339 units (federal and LIHTC) at-risk is roughly \$338 million³ based on expected unit distribution and rents for the area. The cost of developing new housing depends on a variety of factors, including density, size of units, construction quality and type, location, and land cost. The total cost for replacement of an % trisk+housing unit is estimated to average about \$200,000⁴. Based on this figure, the total replacement cost for all 5,339 units is estimated at just over \$1 billion.

Housing Element Law also requires an estimated cost of preserving the units verses the construction of new units for replacement of assisted housing developments. Transferring ownership of the affordable units to a nonprofit housing organization is a viable way to preserve affordable housing for the long term and increase the number of government resources available to the project. State, local, or other funding sources also can be used to provide rental subsidies to maintain the affordability of at-risk projects. These subsidies can be structured to mirror the Housing Choice Voucher program, whereby the subsidy covers the cost of the unit beyond what is determined to be affordable for the tenant household income (including a utility allowance) up to the fair market value of the apartment. Based on fair market rents for the area and affordability limits established by the State and federal government, the annual cost to provide rental subsidies to these 5,339 units could reach over \$24 million. Subsidies, to be used by low-income and very low-income households, could be at least partially met by a combination of tax credits, low cost financing, land write down, or other combinations of available resources. The precise financing plan would have to be determined at the time such units become %at-risk+ since State, federal and local authorization for such assistance changes from year to year. Another option to preserve the affordability of at-risk projects is to restructure the financing of the projects by paying off the remaining permanent loan balance or writing down the interest rate on the remaining loan balance. The feasibility of this option depends on whether the complexes are too highly leveraged.

In recent years, the City has funded re-syndication projects that have expiring affordable covenants. A 2013 funded project was the Plaza Mendoza Apartments, a 132 multi-family housing project at McKinley Avenue and Marks Avenue in west central Fresno. The cost of purchase, rehabilitation, and re-syndication was estimated at \$108,717 per unit, considerably lower than new construction.

³ Source: MIG, Inc. 2015

⁴ Source: MIG, Inc. 2015

The City's plan for preserving at-risk units is as follows:

- Under the Low Income Housing Preservation and Residential Homeownership Act (LIHPRHA), owners are required to provide a notice to the City of the intent to pre-pay at least one year in advance of the proposed conversion. The City Development and Resource Management Department, Housing and Community Development Division, is responsible for monitoring such notices. The City has monitored these projects since September of 1995, and will continue to monitor notices to determine if the owner desires to pre-pay the mortgages and/or convert the units to market-rate.
- In the event such notice is given, the City will assist with an application for possible funding from housing programs to preserve the units. The City of Fresno continues to support tax credit applications and uses its HOME Program funds to assist with gap financing. The City has also been proactive in creating community revitalization areas to make tax credit applications more competitive.
- The Housing and Community Development Division works with owners and interested community agencies to maintain the cityqs affordable housing stock. This could be in the form of subsidies, assignment and assumption, direct purchase and resale to an interested non-profit housing organization, the provision of technical assistance, or a combination of methods aimed at preserving affordable housing.

Acquisition and Management

Housing Element Law states that the analysis of at-risk units shall also identify public and private non-profit corporations known to the local government to have legal and managerial capacity, and interest in acquiring and managing assisted housing developments. Following is a representative list of such agencies. Other agencies may also be interested in participation and this list may expand over time.

<u>Fresno Housing Authority</u>. The Housing Authority owns hundreds of housing units and manages thousands more within the city. In Fresno County, the Housing Authority owns, manages, or provides assistance to persons living in their managed housing units. The Housing Authority also has two non-profit housing production and management organizations known as Silvercrest, Inc. and Better Opportunity Builders, Inc.

<u>City of Fresno Housing and Community Development Division (HCD)</u>. The City of Fresno HCD administers the HOME Program and a portion of the CDBG Program funds to provide a multitude of housing programs including a new development/major rehabilitation of multi-family housing program, an owner-occupied housing rehabilitation program and a targeted area rehabilitation program. A down payment assistance program is offered utilizing the Stateqs CalHome Program.

<u>Coalition for Urban Renewal Excellence (CURE).</u> Blighted homes in troubled neighborhoods are purchased, and in some cases donated, then rehabilitated with the help of the developer and building tradecs partners in the coalition. Once rehabilitated, the homes are sold to low and moderate-income families. CURE is positioned to rehabilitate six to ten houses per year.

<u>Self Help Enterprises (SHE)</u>. This nonprofit provides a variety of housing assistance programs to lower income households, including a weatherization program, extensive rehabilitation program, a new housing construction program utilizing sweat-equity down payment assistance, and helps in seeking funding for water and wastewater systems. SHE also develops and owns multi-family projects.

<u>Better Opportunity Builders (BOB)</u>. BOB is a non-profit arm of the Housing Authority and is an affordable housing production and management organization.

<u>National Farmworker Service Center</u>. This non-profit housing corporation provides housing and ancillary services for farmworkers and other related persons.

Of these agencies, the Housing Authority, CURE, SHE and BOB are regularly involved in the construction, management and oversight of multi- and single-family housing developments and could manage % at-risk+units in order to preserve the units if the need existed. Other agencies that are involved in acquisition and management include the Fresno County Economic Opportunities Commission, One by One Leadership, EAH, Inc., and the Be Group.

Potential Funding

Finally, Housing Element Law requires jurisdictions to identify and consider the use of all federal, State, and local financing and subsidy programs that can be used to preserve assisted housing developments for lower-income households. The following funding sources are available to the City for this purpose as replacement and new housing becomes necessary.

Community Development Block Grant (CDBG) Program - HUD provides an annual allocation to the City of Fresno of approximately \$7.7 million. A portion of these funds can be utilized for the replacement of substandard housing, rehabilitation of lower income owner-occupied and rental-occupied housing units, and other programs that assist households with incomes at or below 80 percent of median income.

Home Investment Partnerships (HOME) Program - The City received a HOME allocation of approximately \$1.66 million in fiscal year 2015 from HUD. These funds are used for rehabilitation, acquisition and/or new construction of affordable housing. The City must use 100 percent of its HOME funds to assist families with incomes at, or below, 80 percent of area median income.

Low Income Housing Preservation and Residential Homeownership Act (LIHPRHA). LIHPRHA requires that all eligible HUD Section 236 and Section 221(d) projects % at-

risk+ of conversion to market-rate rental housing through the mortgage prepayment option be subject to LIHPRHA Incentives. The incentives to owners include HUD subsidies that guarantee owners an eight percent annual return on equity. Owners must file a Plan of Action to obtain incentives or offer the project for sale to a) non-profit organizations, b) tenants, or c) public bodies for a 12-month period followed by an additional three-month sale to other purchasers. Only then are owners eligible to prepay the subsidized mortgages.

California Housing Finance Agency (CalHFA) - The mission of the various CalHFA homeownership programs is to provide affordable housing opportunities by offering below market interest rate mortgage programs to very low- to moderate-income first-time homebuyers. There are several programs offered to the prospective buyer: 1) Conventional Loans . offer interest only PLUS, 30- and 40-year fixed mortgages, and 30-year fixed government insured mortgages. 2) Down payment assistance . offers a number of programs designed to assist with down payments for homebuyers, such as the Affordable Housing Partnership program, the CalHFA Housing Assistance program, the California Homebuyers Down payment Assistance Program, the Extra Credit Teachers Home Purchase Program, the High Cost Area Home Purchase Assistance program, and the School Facility Fee Down payment Assistance program, and 3) Other programs to help builders, borrowers who are disabled, home-buying assistance to Section 8 voucher recipients and the Self-Help Builder Assistance program.

California Tax Credit Allocation Committee - The California Tax Credit Allocation Committee administers a federal 9 percent Low Income Housing Tax Credit program and a State 4 percent Low Income Housing Tax Credit program. Both programs were created to encourage private investment in affordable rental housing for households meeting certain income requirements. The Committee also administers a Farmworker Housing Assistance Program and a Commercial Revitalization Deduction Program.

California Debt Limit Allocation Committee (CDLAC) - Federal law limits how much taxexempt debt a State can issue in a calendar year, with the cap determined by a population-based formula. CDLAC was created to set and allocate California¢ annual debt ceiling, and administers the tax-exempt bond program to issue the debt. Allocation is distributed among six program areas. The Qualified Residential Rental Project Program assists developers of multi-family rental housing units, the Single-Family Housing Program assists first-time homebuyers with their home purchase, the Exempt Facility Program helps finance solid waste disposal and waste recycling facilities and an Industrial Development Bond Project Program helps construct or expand existing manufacturing facilities.

Additionally, CDLAC allocates to the Extra Credit Home Purchase Program, which helps teachers and school staff purchase a home and the Student Loan Program to help students and families pay for their higher education.

California Community Reinvestment Corporation (CCRC) - CCRC provides long-term and bond financing for new construction, acquisition and rehabilitation and investment funds to acquire at-risk housing. Programs are available for family, senior, mixed-use and special needs housing.

Affordable Housing Program (AHP) - Member banks of the Federal Home Loan system of San Francisco offers the AHP, which subsidizes the cost of owner-occupied housing for individuals and families with incomes at or below 80 percent of the area median income (AMI), and rental housing in which at least 20 percent of the units are reserved for households with incomes at or below 50 percent of area median income. The subsidy may be in the form of a grant or a below-cost or subsidized interest rate on an advance. AHP funds are primarily available through a competitive application program at each of the FHL Banks.

Multi-family Housing Program (MHP) - The State Department of Housing and Community Development provides deferred payment loans through the MHP program. The cost is based on 3 percent simple interest on the unpaid principal over a 55-year term. Local public entities, for-profit and non-profit corporations, and others are eligible applicants through the Program's Notice of Funding Availability process. Under this program, funds awarded may be utilized for new construction, rehabilitation, or acquisition and rehabilitation of permanent or transitional rental housing, and the conversion of nonresidential structures to rental housing. Projects are not eligible if construction has commenced as of the application date, or if they are receiving 9 percent federal Low Income Housing Tax Credits.

Affordable Housing and Sustainable Communities (AHSC) Program . The Budget Act of 2014 appropriated \$130 million from the Greenhouse Gas Reduction Fund (GGRF) to develop and implement the Affordable Housing and Sustainable Communities (AHSC) Program. Accompanying legislation (SB 862) apportions 20 percent of GGRF annual proceeds to the AHSC beginning in FY 2015-16. The GGRF is sometimes referred to as the % ap and Trade Fund+: The AHSC funds land use, housing, transportation, and land preservation projects to support infill and compact development that reduces greenhouse has (% HG+) emissions. These projects facilitate the reduction of the emissions of GHGs by improving mobility options and increasing infill development, which decreases vehicle miles traveled and associated greenhouse gas and other emissions, and by reducing land conversion, which would result in emissions of greenhouse gases. The program awards are determined with a points formula and 0.25 points are awarded to projects that directly implement a policy in a long range planning document (General Plan/Specific Plan, etc.), including new development on sites contained within the Housing Elements site inventory.

Chapter Five – 2008-2013 Program Accomplishments

This chapter includes an analysis of program performance from the 2008-2013 Housing Element programs that worked toward the preservation and affordability of housing in Fresno.

State law (California Government Code Section 65588[a]) requires each jurisdiction to review its housing element as frequently as appropriate and evaluate:

- The appropriateness of the housing goals, objectives, and policies in contributing to the attainment of the state housing goal;
- The effectiveness of the Housing Element in attainment of the community housing goals and objectives; and
- The progress in implementation of the Housing Element

This evaluation provides valuable information on the extent to which programs have achieved stated objectives and whether these programs continue to be relevant to addressing current and future housing needs in Fresno. The evaluation provides the basis for recommended modifications to policies and programs and the establishment of new housing objectives.



San Ramon Apartments, completed in 2014

Listed below in Table 5-1 is each 2008-2013 Housing Element Program, corresponding accomplishment, and its measurable success.

Table 5-1: Program Performance (2008-20	
2000 Housing Flowent Dream	Program Performance and Continued
2008 Housing Element Program	Appropriateness
Program 1.1.1a – Complete the Activity Center Study by January 1, 2010. Complete the Activity Center Study (by January 1, 2010) to evaluate land use and transportation alternatives of the designated activities centers, intensity corridors and mid-rise high-rise corridor.	In 2007/2008 the City, in its effort to implement the General Plan, commissioned technical studies to determine the specific types of land uses and transportation systems that should be accommodated within the Activity Centers and along the Intensity Corridors. This information was incorporated into the updated General Plan, adopted in 2014 and the Citys newly adopted (2015) Development Code, which includes development standards for three mixed-use districts.
	This program is implemented and is removed from the 2015 Housing Element.
Program 1.1.1.b – Complete a comprehensive update of the zoning ordinance Complete a comprehensive update of the zoning	The City adopted a comprehensive update of the Development Code in 2015.
ordinance, including adoption of the Form Based Codes where appropriate, by July 1, 2012.	This program is implemented and is removed from the 2015 Housing Element.
Program 1.1.1.c – Adopt the land use plan for the Southeast Growth Area (SEGA) Adopt the land use plan for the Southeast Growth Area prior to 2013.	The SEGA administrative draft plan was completed and aspects of this plan were incorporated into the updated General Plan adopted in 2014. This program is implemented and is removed from the 2015 Housing Element.
Program 1.1.2 – One Stop Processing The City will improve the one stop process through the Development Partnership Center (DPC) to expedite processing of affordable housing projects.	The City of Fresno has established an easy to follow, customer-focused approval process, known as Business-Friendly Fresno. Business-Friendly Fresno establishes accountability and clear protocols and authority for decision-making that align with the General Plan, Development Code, and pre-zoning. The program establishes an optimized process based on the complexity of a project. Part of the Business-Friendly Fresno program includes the Development Review Committee established for the purpose of one stop processing and project streamlining. The City endeavors to meet and exceed the Business- Friendly Fresno processing deadlines for affordable housing projects.
	This program is implemented but will remain in the 2015 Housing Element to focus on continued streamlining of the development process and will be retitled Business-Friendly Fresno.

Table 5-1: Program Performance (2008-2013 Housing Element)				
	Program Performance and Continued			
2008 Housing Element Program	Appropriateness			
Program 1.1.3 – Reduced Housing Costs The City will continue assisting Low Income Housing Tax Credit (LIHTC) applicants and reduce inner city housing project application fees.	Between 2008 and 2014, the City evaluated 25 LIHTC applications and local developers were awarded over \$41 million in LIHTC. The City continues to provide reduced development fees as an incentive to promote development in the urban core. This program is an important component of the City affordable housing strategy and will remain in			
Program 1.1.4 – Institutional Barriers The City will identify land use policies, ordinances and procedures, and other potential local state and federal regulations that may act as institutional barriers to the development and/or rehabilitation of affordable housing and develop maximum densities for single- and multi-family housing developments.	the 2015 Housing Element. The City adopted a comprehensive update of the Development Code in 2015 which included a comprehensive review of the Cityc development standards and procedures. The updated Development Code establishes maximum densities within each district that allows residential single- and multi-family housing developments. Setback regulations and other requirements were tailored to facilitate the achievability of maximum densities in the updated Development Code. This program is removed from the 2015 Housing Element and replaced with a policy directing the City to periodically review its development policies and processes to identify institutional barriers to the development and/or rehabilitation of affordable			
Program 1.1.5 – Complaint Referral The City Housing and Community Development Division, through the Fair Housing Council of Central California (FHCCC), will refer inquiries and landlord/tenant complaints concerning housing discrimination to the applicable regulatory body (State Department of Fair Employment and Housing, HUD, or private council) for processing during the plan period. The FHCCC and the City will disseminate fair housing information citywide by sponsoring workshops, housing information fairs, and monitoring of affirmative marketing. The FHCCC will advertise fair housing laws and complaint procedures through literature displays at City and County offices, non-profit organizations such as Central California Legal Services, Lao Family Organizations, Fresno Interdenominational Refugee Ministries, Central Valley Regional Center, property management organizations, lenders, and other such organizations. Literature will be provided in English, Spanish, Hmong, Cambodian, Vietnamese and Loa. Additional information will be made available through radio, television and other media.	housing. Between 2008 and 2014, the FHCCC received 3,959 complaints, 1,226 of which were escalated. The FHCCC also distributed thousands of pieces of information at over 50 agencies and schools and broadcast several radio programs. This program will remain in the 2015 Housing Element as furthering fair housing choice is an important City goal.			

Table 5-1: Program Performance (2008-2013 Housing Element)				
	Program Performance and Continued			
2008 Housing Element Program	Appropriateness			
Program 1.1.6 – Support of Current Law The FHCCC shall sponsor workshops, housing information fairs, monitor affirmative marketing, and work closely with the State Department of Fair Employment and Housing. The City will use the FHCCC to support enforcement of Fair Housing Laws as expressed in Title 8 of the Civil Rights Act of 1968, as amended. The City will continue to allocate Community Development Block Grant (CDBG) Program funds in the amount of \$50,000 annually, as funding permitted.	Between 2008 and 2014 the City provided \$275,000 in funds to the FHCCC (an average of close to \$40,000 annually). The FHCCC uses the funds to support enforcement of Fair Housing Laws and also distributes fair housing literature to various agencies and schools and broadcasts fair housing related radio programs. This program will remain in the 2015 Housing Element but will be folded into a general fair housing program.			
Program 1.1.7 – Fresno Green Implement the Fresno Green Strategy, created in April, 2007 as the City action plan for achieving sustainability.	A key implementation element of the Fresno Green Strategy was to finalize the incentive-based Green Building Program. This was codified under the City¢ previous zoning code and was carried forward in the recent (2015) comprehensive update to the Development Code. Fresno Green also called for the City to update the General Plan and zoning code to promote increased densities in activity centers. Under the City¢ General Plan, the City creates a comprehensive plan for increased densities downtown and along major transit corridors and promotes household conservation of electricity, and strives to change current trends of higher energy use in newer development in order to conserve resources for future growth. The City¢ Fresno Green Strategy promotes the construction of buildings and communities that are sustainable and environmentally responsible. Incentives for certified Fresno Green development projects include fee reductions and flexibility in developments standards. The Fresno Green Strategy also set a goal to build at least 20% of all future City-sponsored affordable housing units to meet an adopted Green building standard. The City encourages all projects to consider energy and water conservation measures. Parc Grove Commons, a City and Housing Authority partnership project that included 215 apartments in Phase 1 (2011) and 148 apartments in Phase 2 (2014) met green building standards. The program is still relevant to the City¢ sustainability goals and is included in the 2015 Housing Element.			
Drogrom 4.4.9 Eunding Freezew Coving				
Program 1.1.8 – Funding Energy Saving Improvements The City will monitor H.R. 6. Energy Independence	Between 2008 and 2014 no applicable HR 6899 NOFAs were identified.			
and Security Act legislation to determine if the City can use a portion of the \$10 billion dollar grant fund	While the program is still relevant to the Cityos sustainability goals, it will be folded into a general			

Table 5-1: Program Performance (2008-20	
2008 Housing Element Program	Program Performance and Continued Appropriateness
for applicable housing related energy-efficient items.	energy conservation program in the 2015 Housing Element.
Program 2.1.1 – Land Demand The City will annually monitor the supply of vacant zoned and residential planned land to ensure that there is at least a continual 10-year supply of planned residential land and at least a 5-year supply of zoned land to meet the needs of all economic sectors of the community.	The 2008 Housing Element identified a variety of sites to meet the RHNA, and promised to rezone additional sites to increase capacity for affordable housing to meet the remaining unaccommodated need. In 2015, the City Council adopted a new Development Code (consistent with the General Plan adopted in 2014 the culmination of a four year comprehensive planning process) which established residential densities of up to 45 units per acre. The Development Code update resulted in an increased potential development capacity. The Zoning Map (adopted in 2016) implements the Development Code. In the interim, a translation table was adopted so that new zoning standards would apply throughout the city until the new Zoning Map was adopted. Although the City vacant residential land inventory under the newly adopted Development Code has a capacity in excess of the City 2008 RHNA commitment, the rezoning was completed at the end of previous planning period, providing limited opportunities for development during the planning period, as required by Housing Element law. As a result, the City of Fresno is addressing a carryover of 3,515 lower-income units from the 2008-2014 RHNA in addition to the new 2013 RHNA.
	The City reviewed all zone changes on sites identified in the 2008 Housing Element (zone changes 2008-2015) and confirmed that cumulatively on those sites, an increase in capacity occurred.
	To ensure adequate sites during the planning period, this program will remain in the 2015 Housing Element, to maintain an inventory of available housing sites.
Program 2.1.2 – Reduction in Density The City shall comply with the density reductions of State Law.	The City of Fresno adopted a Density Bonus Ordinance in 2007 that was carried forward into Article 22 of the Development Code that is in accordance with California Government Code Section 65915.
	Granting density bonuses are allowed by State Law and represent a routine function of the City¢ planning and building departments. The Density Bonus provisions available to developers will be folded into a general affordable housing program that will also include the City¢ TOD Height and

Table 5-1:	Program Performance	(2008-2013 Housing	g Element)
------------	---------------------	--------------------	------------

Table 5-1: Program Performance (2008-20)	
2008 Housing Element Program	Program Performance and Continued Appropriateness
	Density Bonus program.
Program 2.1.3 – Central Community Plan Area Housing The City shall ensure that priority and expedient processing is extended to construction of new housing in the Central Community Plan Area (generally bound by State Routes 41, 99, and 180) by processing completed (after Development Partnership acceptance) plans consistent with rezoning, and Site Plan Review and Conditional Use Permit applications for permitting within an average of 75 working days.	The City provides priority processing to all projects within the boundaries of the Downtown/Central Community Plan Area. Between 2008 and 2014, 9 projects were processed and several more have been discussed. The program is still relevant to the Citys infill development goals and is included in the 2015 Housing Element.
Program 2.1.4 – Inner City Residential	The City continues to offer significantly reduced
Development The City shall continue to provide reduced application fees and priority processing for single- and multi-family projects within the Inner City Fee Program area, as referenced in the Municipal Code, to create approximately 700 housing units. The Inner City Development Policy permits residential projects in the eligible areas to be given processing priority and reduced processing fees from 10 to 50 percent.	application processing fees to encourage residential development in designated Inner City Areas. Between 2008 and 2014, developments with a total of 240 units were approved. The target goal was not achieved; however, the Cityos recent comprehensive planning efforts to update the General Plan, Development Code, and provide new Downtown zoning standards are anticipated to further stimulate development interest in the Inner City area.
Program 2.1.5 – Other Infill Housing The City and RDA shall acquire sites to	The program is still relevant to the Cityos development goals within the Inner City Area and is included in the 2015 Housing Element. The RDA, through the Community Housing Partnership program with the Housing Authority
accommodate up to 300 units to be constructed as low-income affordable housing, utilizing non and for- profit builders, and housing agencies. The City was to review each State-issued NOFA for applicability to infill housing goals.	Partnership program with the Housing Authority, completed major rehabilitation and sale of 13 affordable units between 2008 and 2011. Effective February 1, 2012, all redevelopment agencies in the State of California were dissolved pursuant to AB 1X 26. In addition, as reported in the 2014-2015 CAPER, the City has leveraged HOME funds to assist with the construction/rehabilitate an additional 288 affordable housing units (386 N. Park, Viking Village, Cedar Court, Fultonia West, and Laval). In prior years, additional funding supported Bridges at Florence, Sierra Gateway II, CityView, and Parc Grove Commons (resulting in an additional 427 affordable units).
	Due to loss of Redevelopment funding (and the lack of an alternative funding source), this program is removed from the 2015 Housing Element, and new programs pertaining to the identification of additional funding sources and local partnerships are included.
Program 2.1.6 – Multi-family Land Supply The City will amend the Zoning Ordinance to establish a site plan review procedure for multi-family uses in multi-family zones on lots greater than 2 acres, by June 30, 2010.	The Citys previous Development code required a CUP for multi-family developments on lots greater than two acres. The City adopted a comprehensive update of the Development Code in 2015. The new Development code does not require a CUP for

Table 5-1: Program Performance (2008-2013 Housing Element)			
2008 Housing Element Program	Program Performance and Continued Appropriateness		
	these developments in the cityon Residential Multi- Family Districts.		
	This program is implemented and is removed from the 2015 Housing Element.		
Program 2.1.6a – Facilitate the Development of Multi-family Housing Affordable to Lower Income Households The City will identify and rezone approximately 500 acres of vacant land to the R-2 or R-3 zoning district, allowing exclusively residential uses by right without a Conditional Use Permit or other discretionary action and a minimum of 20 units per acre. Additionally, the City will identify and rezone approximately 200 acres of vacant land to the R-3 or R-4 zoning district, allowing exclusively residential uses by right without a Conditional Use Permit or other discretionary action and a minimum of 38 units per acre.	This program is no longer needed and is removed from the 2015 Housing Element. The Density Bonus provisions available to developers will be folded into a general affordable housing program. The Fresno City Council adopted a new Development Code which established residential densities of up to 45 units per acre in both the Multi Family High Density and the Regional Mixed Use districts. Densities in the Multi Family Urban Neighborhood district and in the Corridor/Center Mixed Use district were established to allow up to 30 units per acre. The Development Code update resulted in an increased potential development capacity. As a result, the Cityœ vacant land inventory has a capacity of over 33,000 units in the appropriate income categories, and additional capacity (over 3,000 units) on underutilized sites. These figures meet both the Cityœ 2008 unaccommodated need and the current RHNA planning numbers. Using the maximum densities allowed plus the potential increase from the City (Transit-Oriented Development (TOD) Height and Density Bonus) and State Density Bonus programs provide the opportunity for significantly higher capacity on these sites than was assumed in this conservative analysis.		
Program 2.1.7 – Multi-family Land Supply The City will review applicable State legislation to ensure that its plans and Zoning Ordinance are consistent with State law. Whenever possible, the City¢ housing yield per acre shall be increased; conserving land, services, and costs. The City shall also review the potential higher yield through flexibility in or removal of governmental constraints such as street width, setback, coverage, and lot size requirement as set forth in the new policies and code changes.	The City conducted a comprehensive 4-year process to update the General Plan (adopted in 2014). Through that process, consistency with new State laws was achieved, and the City q total anticipated residential development potential was increased. Through the General Plan update, an additional 4,355 acres now permit residential development, and the anticipated population build- out increased by nearly 23 percent. Much of this population is anticipated to be located in infill/high density areas, including Bus Rapid Transit corridors and Downtown. To implement the General Plan, the City adopted a comprehensive update of the Development Code in		

Table 5-1: Program Performance (2008-20)				
2008 Housing Element Program	Program Performance and Continued			
2008 Housing Element Program	AppropriatenessCitys development standards. The updatedDevelopment Code establishes residential densitiesof up to 45 units per acre in three Downtowndistricts, the Multi Family High Density district, andthe Regional Mixed Use district. Densities in theMulti Family Urban Neighborhood district and in theCorridor/Center Mixed Use district were establishedto allow up to 30 units per acre. The DevelopmentCode was crafted to ensure that developmentstandards allowed maximum densities to beachieved.The City has reviewed all zone changes on sitesidentified in the 2008 Housing Element (zonechanges 2008-2015) and confirmed thatcumulatively on those sites, an increase in capacityoccurred.This program is removed from the 2015 HousingElement and replaced with a policy directing the Cityto review applicable State legislation to ensure thatits plans and Zoning Ordinance are consistent withState law.This program is no longer needed and is removedfrom the 2015 Housing Element.The City adopted a comprehensive update of theDevelopment Code in 2015 which included acomprehensive review of the Citys developmentsstandards. The updated Development Codeestablishes residential densities of up to 45 units peracre in the Multi Family High Density and theRegional Mixed Use districts. Densities in the Multi			
Program 2.1.8 – Mixed-Use Zoning The City shall continue to encourage mixed-use developments through its Activity Center Study, which is analyzing the activity centers proposed in Exhibit 6 of the 2025 General Plan and developing	Corridor/Center Mixed Use district were established to allow up to 30 units per acre. Prior to the comprehensive update of the Development Code, the West Community Plan Area was amended to allow more development at R-3 densities. This program is no longer needed and is removed from the 2015 Housing Element. In 2007/2008 the City, in its effort to implement the General Plan, commissioned technical studies to			
density and design recommendations for these mixed-use nodes. In addition, the City was to prepare a Formed Based Zoning Code, which will provide design standards for the City activity centers and transit corridors.	determine the specific types of land uses and transportation systems that should be accommodated within the Activity Centers and along the Intensity Corridors. This information was incorporated into the updated General Plan, adopted in 2014. In 2008, the City also adopted a			

Table 5-1: Program Performance (2008-20)			
2008 Housing Element Program	Program Performance and Continued Appropriateness		
	Mixed Use ordinance that permitted mixed use development with a conditional use permit on commercially zoned sites with no density limit.		
	The City adopted a comprehensive update of the Development Code in 2015 which includes development standards for three mixed-use districts. In mixed use districts, residential stand- alone uses are now allowed by right and minimum densities are established to ensure that development is consistent with the character and density established in the Fresno Development Code. The new Development Code reclassified 800 acres of land to Regional Mixed Use with a density of 30-45 units per acre. This mixed use zone district did not exist prior to the adoption of the Code.		
Program 2.1.9 – Farmworker Housing Funding and Development The City Housing and Community Development	Between 2008 and 2014 no funding sources for this program were identified.		
Division shall partner with and encourage local and State non-profits to seek funding for development of new farmworker housing projects.	Seeking funding for development of affordable or special needs housing projects is still relevant to the Citys affordable housing goals. In the 2015 Housing Element this program is folded into a general affordable housing program.		
Program 2.1.10 – Emergency Shelter Grant Allocations The City Housing and Community Development Division shall use Emergency Shelter Grant (ESG) Program funds to support needed social services and review applications annually. Additionally, staff will work with the 10 x 10 Affordable Housing subcommittee for Urban Reinvestment, In-Fill, and	The Emergency Solutions Grant (ESG) has replaced the former Emergency Shelter Grant from HUD. ESG funds are used to provide homeless prevention services and to support the operation of emergency shelters for homeless individuals. Historically, the City receives approximately \$389,000 in ESG funds.		
Transitional Housing Developments to proactively address the housing issues of our urban core.	The ESG program is still relevant to the Cityos affordable housing goals and is included in the 2015 Housing Element. The 10 x 10 Affordable Housing Committee was eliminated in 2009 and therefore that portion of the program will be removed.		
Program 2.1.11 – Zoning for Emergency and Homeless Shelters The City Development and Resource Management	This program is no longer needed and is removed from the 2015 Housing Element.		
Department shall, within one year of submission of the Housing Element, identify a zoning district or districts where emergency and homeless shelters were allowed as a permitted use, in compliance with State Government Code Section 65583(a)(4), and revise its Zoning Ordinance accordingly. Furthermore, the City will adopt the State definition which states that emergency and homeless shelters were to be defined as housing with minimal supportive services for homeless persons that has	The City adopted a comprehensive update of the Development Code in 2015. Consistent with State law, emergency shelters are allowed without discretionary review in the RMX, CG, RBP, IL, and PI zoning districts. In addition to the same land use regulations and development standards that apply to all development within the identified districts (e.g., lot size, setbacks, building height, etc.), an emergency shelter proposed in these district must comply with operational standards found in Section		

Table 5-1: Program Performance (2008-2013 Housing Element)			
2008 Housing Element Program	Program Performance and Continued Appropriateness		
occupancy requirements of six months or less by a homeless person and that is not withheld due to a clients inability to pay.	15-2729 of the Development Code and allowed under State law.		
Program 2.1.12 – Zoning for Special Needs Housing The City shall, within one year of submission of the Housing Element, review the Zoning Ordinance for consistency with State Government Code 65583(a)(7) regarding appropriate levels of permit review for special needs housing development applications. Special needs housing+means housing for disabled persons with special or supportive services that allow them to live independently.	This program is implemented and is removed from the 2015 Housing Element and replaced with a policy addressing special needs housing. The City adopted a comprehensive update of the Development Code in 2015 and addressed State laws related to residential care facilities and supportive and transitional housing. Residential Care Facilities Limited (those serving 6 or fewer clients) are allowed by right in all zones that allow residential uses subject to the same development standards and permit processing standards as other residential uses in those zones, pursuant to the California Lanterman Developmental Disabilities Services Act. Residential Care Facilities General (those serving more than 6 clients) are permitted by right in the RM-2 and RM-3 districts and conditionally permitted in the residential single- family districts (RS-1 to RS-5), the RM-1 district, and in the CMS district. Also, the City of Fresno Development code specifies that transitional and supportive housing constitutes a residential use and are subject only to those restrictions that apply to other residential uses of the same type in the same district. Reasonable accommodation procedures are also included in the updated Development Code.		
Program 2.1.13 – Transitional and Supportive Housing The City shall continue to utilize available funds and/or seek funding to support the Fresno-Madera Continuum of Care, a local collaborative of homeless services providers, and construct a minimum of 100 transitional housing units. Additionally, the City shall, within one year of submission of the Housing Element, amend its zoning ordinance to identify the development of transitional and/or supportive housing as a residential use, and only subject to those restrictions that apply to other residential uses of the same type in the same zone, in compliance with State law.	This program is no longer needed and is removed from the 2015 Housing Element. A policy will remain that directs the City to support the Fresno-Madera Continuum of Care. The City adopted a comprehensive update of the Development Code in 2015 and addressed State laws related to the siting of supportive and transitional housing. The City of Fresno Development Code specifies that transitional and supportive housing constitute a residential use and are subject only to those restrictions that apply to other residential uses of the same type in the same district.		
	Each year, the City allocates ESG funds to assist with shelter and outreach, homelessness prevention, and rapid rehousing, helping homeless persons make the transition to permanent housing		

	Program Performance and Continued			
2008 Housing Element Program	Appropriateness			
	and independent living.			
Program 2.1.14 – Single Room Occupancy Housing The City will amend the Zoning Ordinance, within one year of submission of the Housing Element, to	This program is no longer needed and is removed from the 2015 Housing Element. The City adopted a comprehensive update of the			
comply with the State law on single room occupancy to permit development, by right, in appropriate zone districts.	Development Code in 2015 and addressed the siting of on single room occupancy (SRO) units. The City of Fresno Development code specifies that buildings that provide SRO dwellings are allowed by right in the CG district.			
Program 2.1.15 – Very-Low Income Large Family Single- and Multi-Family Housing The City, RDA and Housing Authority, shall investigate funding sources, develop partnerships and apply for available local, State, and federal funds to assist in the production of 400 large family units.	Effective February 1, 2012, all redevelopment agencies in the State of California were dissolved pursuant to AB 1X 26. As reported in the 2014-2015 CAPER, the City has leveraged HOME funds to assist with the construction of an additional 288 units of affordable housing (386 N. Park, Viking Village, Cedar Court, Fultonia West, and Laval). In prior years, additional funding supported Bridges at Florence, Sierra Gateway II, CityView, Parc Grove Commons and Plaza Mendoza (resulting in an additional 427 affordable units).			
	Due to loss of Redevelopment funding (and the lack of an alternative funding source), the RDA source is removed from the 2015 Housing Element but the general intent of this program will be folded into a general affordable housing program.			
Program 2.1.16 – Extremely Low-, Very Low- and Low-Income Senior Housing The City, RDA, and Housing Authority, shall seek and apply to funding sources and partner with local and	Between 2008 and 2014, the City provided \$4.4 million in funding to help in the development of six senior housing developments.			
statewide non-profits and for-profits in applying for funds and encouraging the construction of at least 400 units for extremely low-, very low-, and low- income seniors (typically age 65 years and over; may vary by funding source and program).	Effective February 1, 2012, all redevelopment agencies in the State of California were dissolved pursuant to AB 1X 26. As reported in the 2014-2015 CAPER, the City has leveraged HOME funds to assist with the construction of an additional 288 units of affordable housing (386 N. Park, Viking Village, Cedar Court, Fultonia West, and Laval).In prior years, additional funding supported Bridges at Florence, Sierra Gateway II, CityView, Parc Grove Commons and Plaza Mendoza (resulting in an additional 427 affordable units).			
	Due to loss of Redevelopment funding (and the lack of an alternative funding source), the RDA source is removed from the 2015 Housing Element but the general intent of this program will be folded into a general affordable housing program.			

Table 5-1. Program Performance (2006-20			
2008 Housing Element Program	Program Performance and Continued Appropriateness		
Program 2.1.17 – Other Extremely Low- and Very Low-Income Housing The City, RDA, Housing Authority in conjunction with non- and for-profit developers, shall provide financial assistance to develop, at least 1,000 units for other extremely low- and very low-income households. Additionally, staff will partner with the 10 x 10 Affordable Housing subcommittee for Expanding Affordable Housing Resources and New Financing by continuing to seek and support additional housing resources, develop guidelines for the implementation of a local and regional housing trust fund, and identify funding priorities for the Citys set aside housing trust fund.	Between 2008 and 2014, the City provided \$7.4 million in funding to help in the development of 5 housing developments. Effective February 1, 2012, all redevelopment agencies in the State of California were dissolved pursuant to AB 1X 26. Due to loss of Redevelopment funding (and the lack of an alternative funding source), the RDA source is removed from the 2015 Housing Element but the general intent of this program will be folded into a general affordable housing program. The 10 x 10 Affordable Housing Committee was eliminated in 2009.		
 Program 2.1.18 – Inclusionary and Alternative Housing Policy Programs The Citys 10 x 10 Affordable Housing Strategy shall investigate alternative housing policies and comparable programs to help increase the supply of affordable housing. Also, the RDA, as required by the California Redevelopment Law, shall utilize mandated inclusionary housing policies to assist in the production of low- to moderate-income housing units. Program 2.1.19 – Proposition 1C Program The City shall review published Proposition 1C notices for funding availability and cause applications to be prepared for various City housing programs, projects, and activities. 	Effective February 1, 2012, all redevelopment agencies in the State of California were dissolved pursuant to AB 1X 26. The 10 x 10 Affordable Housing Committee was eliminated in 2009. Due to loss of Redevelopment (and the lack of an alternative funding source), the RDA source is removed from the 2015 Housing Element. The intent of the program will be folded into a general affordable housing program. In 2008, 2010, and 2011, the City applied for and received \$1.5 million (total \$4.5 million) in CalHome Program funds to augment its First-Time Homebuyer Program and Home Improvement Program.		
	In 2009, two projects were awarded a total of \$7 million in Prop 1C Program funds. In 2010, the City applied for and received \$856,525 in Housing Related Parks Program funds to make improvements to the Ted C. Wills Community Center and Dickey Park. In 2013, the City applied for and received \$1.5 million in Housing Related Parks Program funds to make improvement to Pilibos Park, Radio Park, and Holmes Park. In the 2015 Housing Element this program is folded into a new program calling for partnerships with affordable housing developers and pursuing funding sources for housing programs, projects, and activities.		
Program 2.1.20 – Strengthening Partnerships with Affordable Housing Developers The City and RDA shall continue the on-going efforts to strengthen partnerships and relationships with affordable housing developers by encouraging funding applications to applicable funding sources,	The City continues to partner with local developers in an effort to leverage available public and private funding. Effective February 1, 2012, all redevelopment agencies in the State of California were dissolved		

Table 5-1: Program Performance (2008-20)	
	Program Performance and Continued
2008 Housing Element Program	Appropriateness
providing staff expertise, encouraging local capacity building and attracting large investors to facilitate the construction of new affordable housing units and incentivize self-help type single-family housing construction for extremely low-income households. Program 2.1.21 – Zoning for Agricultural Employees (Farmworker) Housing The City Development and Resource Management Department shall, within one year of submission of the Housing Element, adopt a program to amend the Zoning Ordinance to bring into compliance with Health and Safety Code Sections 170021.5, 17021.6 and Government Code Sections 51238 and 51238.5 to encourage and facilitate a variety of housing types of agricultural employees.	pursuant to AB 1X 26. Due to loss of Redevelopment (and the lack of an alternative funding source), the RDA source is eliminated and the program modified in the 2015 Housing Element to focus on continued coordination with the development community to facilitate the development of affordable housing. The Fresno Development Code defines Agricultural Labor Housing as living accommodations for employees and their immediate families employed for the exclusive purpose of agricultural pursuits either on the premises or off site. It includes single- or multi-unit dwellings, including mobile homes and dormitories. Agricultural labor housing is permitted by right in the Buffer (B) district. This program will be replaced by a program directing the City to review the Development Code to ensure continued compliance with the Employee
Program 2.1.22 – Single Room Occupancy Housing The City shall, within one year of submission of the Housing Element, amend the Zoning Ordinance to comply with State law on single room occupancy housing, to permit them, by right, in the appropriate zone district.	Housing Act. This program is implemented and is removed from the 2015 Housing Element. The City adopted a comprehensive update of the Development Code in 2015 and addressed the siting of single room occupancy (SRO) units. The City of Fresno Development code specifies that buildings that provide SRO dwellings are permitted by right in the CG zone and conditionally permitted in the RM-2 and RM-3 districts.
Program 3.1.1 – Comprehensive Code Enforcement The City Community Revitalization Division (formerly Code Enforcement) shall set a goal of assertively conducting targeted neighborhood inspections of 35,000 housing units for potential health and safety issues and advise on available financial assistance (7,000 units annually in targeted neighborhoods. Additionally, the Community Revitalization Division Safe Housing and Vacant Structure Team, and all Area Teams as needed, will continue to improve neighborhoods throughout Fresno and increase livability by creating safe and healthy conditions, removing blight, educating citizens, promoting pride of ownership and building collaborative relationships with the community.	Between 2008 and 2014, the Cityos Code Enforcement Division completed over 120,000 inspections. This program will remain in the 2015 Housing Element with modified quantifiable objectives consistent with available funding.
Program 3.1.2 – Neighborhood Infrastructure The City Public Works Department shall commit its best efforts to provide services, within budgetary allocations, for neighborhood infrastructure such as	Between 2008 and 2014, the City completed over 200 neighborhood infrastructure projects costing over \$146 million. Projects included road, traffic signal, water, and sewer infrastructure related

Table 5-1: Program Performance (2008-207	
2008 Housing Element Program	Program Performance and Continued Appropriateness
curbs, gutters, sidewalks, streets, ramps, driveway approaches, curb cuts, wheelchair ramps, and street lights necessary to accommodate existing units and facilitate development of undeveloped or underdeveloped properties, to assist at least 2,500 households. Program 3.1.3 – Public Utilities Sewer and Water Deficiencies The City Department of Public Utilities will develop written policies and procedures that ensure water and sewer services are to be provided as a priority for development that included units affordable to lower income households, contingent on the development application¢ compliance with all entitlement requirements. Additionally, as is current practice, the	projects. Ensuring neighborhood infrastructure maintenance is an important City goal. This program will remain in the 2015 Housing Element. The City of Fresno Department of Public Utilities has executed a priority wastewater collection and water services policy for affordable housing development. This program will be modified in the 2015 Housing Element to remove the program components that have already been implemented.
City will ensure that all development applications are considered, reviewed, and approved without prejudice to the proposed residents, contingent on the development application compliance with all entitlement requirements.	
Program 3.1.4 – Enhance Police Service to High Crime Neighborhoods The City Police Department shall continue to focus on strategies to reduce Part I crimes. In addition, the Department will continue its prevention and intervention programs such as the Police Activities League, Mayor¢ Gang Prevention Initiative and the Lifeskills Program in an effort to reduce crime in high- crime neighborhoods.	The Police Department addressed crimes through their use of proactive programs. Most years between 2008 and 2014, the City saw a reduction in crimes reported. Reducing crime and ensuring safety is an important City goal. This program is included in the 2015 Housing Element.
Program 3.2.1 – Housing Rehabilitation The City, RDA, and Housing Authority shall utilize information from the Housing Quality Survey to rehabilitate 2,000 single- and multi-family dwelling units (1,500 minor, 300 moderate, 120 substantial, and 80 emergency repairs).	Between 2008 and 2014, 258 weatherization, senior paint, emergency grant, and home rehabilitation projects were completed. These projects have been funded primarily with CalHome and CDBG funds. Effective February 1, 2012, all redevelopment agencies in the State of California were dissolved pursuant to AB 1X 26.
	Due to loss of Redevelopment (and the lack of an alternative funding source), the RDA source is eliminated and the program modified in the 2015 Housing Element to focus on non-RDA funding and objectives that reflect current and anticipated funding levels.
Program 3.2.2 – Housing Replacement The City in partnership with the RDA and the Housing Authority shall replace or reconstruct at least 60 dilapidated units that suffer from excessive neglect and were not fit for human habitation.	Between 2008 and 2014, no dilapidated units were replaced. Effective February 1, 2012, all redevelopment agencies in the State of California were dissolved pursuant to AB 1X 26. Due to loss of Redevelopment (and the lack of an
	alternative funding source), the RDA source is eliminated and the program is removed from the

Table 5-1: Program Performance (2008-20)			
	Program Performance and Continued		
2008 Housing Element Program	Appropriateness		
Des man 0.0.0. Hans Descent Assistance	2015 Housing Element.		
Program 3.2.3 – Home Buyer Assistance	Between 2008 and 2014, 111 first time homebuyers		
The City shall set aside funds for the first-time home	were assisted with funding from CalHome and the		
buyer program to assist 500 households during the	Neighborhood Stabilization Program.		
planning period.	This program will remain in the 2015 Housing		
	This program will remain in the 2015 Housing Element with modified objectives that reflect current		
	and anticipated funding levels.		
Program 3.2.4 – Redevelopment Housing Sites	Between 2008 and 2011, the RDA acquired 20		
The City and the RDA shall acquire 30 blighted	blighted properties. Effective February 1, 2012, all		
properties to develop as new residential housing.	redevelopment agencies in the State of California		
	were dissolved pursuant to AB 1X 26.		
	Due to loss of Redevelopment (and the lack of an		
	alternative funding source), the RDA source is		
	eliminated and the program removed from the 2015		
	Housing Element.		
Program 3.2.5 – Comprehensive Housing Quality	This program was canceled due to a lack of funding.		
Survey			
The City Development and Resource Management	This program is removed from the 2015 Housing		
Department will conduct a comprehensive housing	Element.		
quality survey during the planning period. The			
findings shall be incorporated into the upgraded			
Geographic Information System (GIS) to track			
housing conditions and permits issued for repair. Program 4.1.1 – At-Risk Housing	Between 2008 and 2014, no opt-out notices were		
The City and RDA shall participate in securing the	received from the City.		
continued affordability of at-risk housing units through			
preservation and replacement. The City will continue	The newly adopted Development Code (2015)		
to partner with the Fresno area office of the U.S.	includes standards for new condominiums and		
Department of Housing and Urban Development,	condominium conversions and as such this		
local housing developers and the California Housing	objective is removed from the program.		
Partnership Corporation to pro-actively identify at-risk			
housing units, and engage owners in developing	A program addressing affordable housing at risk of		
viable plans to conserve unit affordability. The at-risk	conversion to market rate will remain in the 2015		
housing committee will meet monthly, or more	Housing Element.		
frequently as needed, to prepare strategies for			
conserving at-risk units. Additionally, the City will			
update its condominium conversion ordinance in			
2008. As the City identifies at-risk units that are			
considering converting to market rate, the owner or proposed future owner will be encouraged and			
assisted in applying for local, State or federal housing			
funds for housing acquisition and/or rehabilitation to			
assist in the preservation of the at-risk housing.			
Program 4.1.2 – Preventing and Alleviating	The City continues to partner with the local		
Foreclosure	Community Housing Council which provides		
The City Development and Resource Management	counseling services to homeowners facing		
Department will address the foreclosure crisis by	foreclosures. The City also adopted two ordinances		
applying for funding programs to alleviate	related to foreclosed properties. Between 2008 and		
foreclosure, partnering with local foreclosure	2011 the City received \$14.1 million in		
counseling service providers to assist families from	Neighborhood Stabilization funds to provide		

Table 5-1. Program Performance (2006-2015 Housing Element)				
2009 Housing Element Dreason	Program Performance and Continued			
2008 Housing Element Program	Appropriateness			
entering foreclosure procedures and enacting local	foreclosure assistance.			
ordinance to incentivize quick alleviation of already	In 2015, the City Council are and add the Manager			
foreclosed homes. The City Housing and Community	In 2015, the City Council amended the Vacant			
Development Division will monitor implementation of	Blighted Building Ordinance, including an			
the Neighborhood Stabilization Act (H.R. 5818). The	amendment to require all buildings that have been			
City will actively partner with the Community Housing	or expected to be vacant for longer than 30 days to			
Councilon Housing Resource Center. In addition, within one year of the adoption of the Housing	be registered with the City. The amendment also			
Element, the City will update its Vacant Building	established a daily fine (rather than a fixed fee fine) to encourage abatement.			
Ordinance. In addition, within one year of the	to encourage abatement.			
adoption of the Housing Element, the City will update	As the foreclosure crisis has eased relative to the			
its Vacant Building Ordinance to better address the	previous planning period, and funding for			
problems associated with buildings that have been	foreclosure assistance is not as readily available,			
vacated due to foreclosure. The changes include, but	this program will be replaced in the 2015 Housing			
are not limited to, shortening the time allowed	Element with a policy encouraging support and			
between citation issuance and an increasing fee	coordination of agencies providing foreclosure			
scale per citation. These changes are meant to	services.			
motivate the owners of the vacant buildings to				
address the issues associated with abandonment in a				
more timely and efficient manner. Thereafter the City				
will work with local community groups to prepare a				
public education and outreach campaign addressing				
the resources available to avoid and/or alleviate				
foreclosures.				
Program 4.2.1 – Providing Relocation Services as	Effective February 1, 2012, all redevelopment			
Needed	agencies in the State of California were dissolved			
The City Housing and Community Development	pursuant to AB 1X 26.			
Division and the RDA shall be legally responsible for	Due to lease of Dedevicionment (and the least of an			
the relocation of individuals and families displaced	Due to loss of Redevelopment (and the lack of an			
due to redevelopment activities. The City was to	alternative funding source), the RDA source is			
provide relocation assistance as prescribed by law.	eliminated and a revised program will be reflected in the 2015 Housing Element.			
Program 4.3.1 – Required Reporting by Regional	Annual Reports submitted to the State throughout			
Housing Need Allocation Income Category	the planning period reflected tracked			
To ensure standardized and categorized reporting in	accomplishments by the appropriate income			
the Housing Element annual update to the California	categories.			
Department of Housing and Community Development				
on the targeted income and special groups, all parties	Tracking accomplishment data is a routine function			
reporting accomplishment data to the City shall track	of City staff therefore this program is no longer			
housing program accomplishments by income levels.	needed and is removed from the 2015 Housing			
	Element as the program objective was met.			
Program 4.3.2 – Citywide Public Services				
Processing for Affordable Housing				
The City shall provide a copy of the Housing Element	This program accomplishment was met and will			
to City Departments and responsible agencies to	remain in the 2015 Housing Element.			
ensure processing for proposed developments that				
include affordable housing units to lower-income				
households.				

Table 5-2 summarizes the quantified objectives contained in the Cityos 2008-2013 Housing Element, and compares the Cityos progress in fulfilling these objectives. The City recognizes that it had limited resources to address the varied affordable housing needs in the community. As part of the 2008-2013 Housing Element, the City established a set of quantified objectives for housing construction, rehabilitation, and preservation. The City met a significant portion of construction objectives; however, the 2008 rehabilitation goals fell short. The City met its conservation goals, as no affordable units were converted during the planning period.

	Income Levels					
Objectives	Very Low Low		Moderate	Above Moderate	Total	
RHNA Objectives						
Goal(a)	5,197	3,355	3,312	9,121	20,967	
Progress	738 (14%)	835 (25%)	77 (2%)	12,665 (139%)	14,315 (94%)	
Rehabilitation Objectives						
Goal(b)		2,000			2,000	
Progress	324 (16.2%)				324 (16.2%)	
Conservation/Preservation Objectives						
Goal(c)						
Progress	804(100%)				804(100%)	

 Table 5-2: Summary of 2008-2013 Quantified Objectives and Progress

Notes:

a. Represents the City RHNA for the 2006-2014 planning period.

b. Represents objectives for Housing Rehabilitation Program

c. Refers to maintenance of the existing affordable housing stock at risk of conversion to market rate housing (804 units as indicated in the 2008 Housing Element).

CHAPTER SIX – HOUSING PLAN

Housing Plan

The intent of the Housing Element is to ensure that the City makes a good effort and commits available resources to meeting the housing needs of all economic segments of the community. The Housing Element sets forth long-term goals and policies, as do other General Plan Elements, but also provides specific programs to meet those needs, as specified in State law. The housing objectives and policies included in the Fresno Housing Element, as well as the actions (programs) that the City will undertake to meet its housing needs, are discussed in this Chapter. An identification of funding sources, responsible entities, and time frames for implementation are also presented.



Renaissance at Santa Clara, Single Room Occupancy Housing, completed in 2012

The Housing Element objectives, policies, and programs aim to:

- Provide adequate sites to meet the 2013-2023 RHNA;
- Assist in the development of housing to meet the needs of lower-income households
- Address and where appropriate, and legally possible, remove governmental constraints to housing development;
- Conserve, preserve, and improve the condition of the existing affordable housing stock; and
- Promote equal housing opportunity.

These objectives are required by and delineated in state law (California Code Section 65583 [b][1]).

Fresno General Plan Consistency

California Government Code Section 65300 requires that General Plans be internally consistent. The Housing Element, as an element of the Fresno General Plan, is consistent with the goals, objectives and policies of the other elements of the general plan. Key goals, objectives, and policies from the Fresno General Plan Urban Form, Land Use, and Design Element are noted below to illustrate the Housing Elements consistency with the General Plan.

Objective UF-1: Emphasize the opportunity for a diversity of districts, neighborhoods and housing types.

Policy UF-1-d: Range of Housing Types: Provide for diversity and variation of building types, densities, and scales of development in order to reinforce the identity of individual neighborhoods, foster a variety of market-based options for living and working to suit a large range of income levels, and further affordable housing opportunities throughout the city.

Policy UF-1-e: Unique Neighborhoods: Promote and protect unique neighborhoods and mixed use areas throughout Fresno that respect and support various ethnic, cultural and historic enclaves; provide a range of housing options, including furthering affordable housing opportunities; and convey a unique character and lifestyle attractive to Fresnans. Support unique areas through more specific planning processes that directly engage community members in creative and innovative design efforts.

Objective LU-2: Plan for infill development that includes a range of housing types, building forms, and land uses to meet the needs of both current and future residents.

Policy LU-2-b: Infill Development for Affordable Housing: Establish a priority infill incentive program for residential infill development of existing vacant lots and underutilized sites within the City as a strategy to help to meet the affordable housing needs of the community.

Policy LU-4-c: Housing Task Force. Establish an interagency housing task force to coordinate the housing programs of the City with similar programs of other local jurisdictions and the Fresno Housing Authority to develop a coordinated affordable housing implementation plan.

Objectives, Polices, and Programs

Objective H-1: Provide adequate sites for housing development to accommodate a range of housing by type, size, location, price, and tenure.

- Policy H-1-a: Implement land use policies and standards that allow for a range of residential densities and products that will enable households of all types and income levels the opportunity to find suitable ownership or rental housing.
- Policy H-1-b: Encourage development of residential uses in strategic proximity to employment, recreational facilities, schools, neighborhood commercial areas, and transportation routes.
- **Policy H-1-c:** Promote the development of affordable and special needs housing near transit and/or smart growth areas.

Program 1 – Adequate Sites

Adequate Sites to Meet 2013-2023 RHNA: The City of Fresno has a remaining RHNA of 19,29723,24721,178 units for the 20152013-2023 RHNA period, after credits for permitted or approved units are taken into consideration. The Citycresidential sites inventory to address the current 2013-2023 RHNA consists of over 4,475 acres of mostly vacant land with capacity to yield at least 34,983 new units.

Adequate Sites to Meet 2008-2013 RHNA: The previous Housing Element (2008-2013) committed to an adequate sites rezoning program. The expected capacity of the sites to be rezoned far exceeded the capacity needed to meet the 2008 RHNA. After a comprehensive update to the General Plan (Fresno General Plan, adopted in 2014), the City drafted a new Development Code, Downtown Development Code, and Zoning Map which resulted in significantly increased potential development capacity. Although the Cityos vacant residential land inventory under the newly adopted Development CodeCodes has a capacity in excess of the Citys 2008 RHNA commitment, the rezoning was completed at the end of previous planning period, providing and thus provided only limited opportunities for development during the planning period, as required by Housing Element law. AB 1233 (Government Code Section 65584.09) requires the City to identify and if necessary rezone sites in the first year of the current planning period to address the unaccommodated lower-income RHNA from the previous planning period. This requirement is in addition to the requirement to identify other specific sites to accommodate the RHNA for the current planning period. The City of Fresno must carry over 3,5166,476 lower-income units from the 2008-2013 RHNA. Combined After credits for permitted or approved units are taken into consideration, the City has a remaining unaccommodated portion of the 2008 lower-income RHNA and the remaining of 4,6594,873 units. The residential sites inventory to address the unaccommodated 2008-2013 RHNA for the 2013-2023 Planning Period is 22,813 units.consists of over 38 acres of vacant and underutilized land with capacity to yield 5.541 new units.

The residential sites inventory consists of over 4,526 acres of vacant land with capacity to yield at least 36,337 new units. Overall, the City has the ability to adequately accommodate, and significantly exceed, the City current 2013-2023 RHNA (and

unaccommodated 2008-2013 RHNA plus remaining 2014 RHNA) under existing General Plan and Development Code standards. The City will maintain an inventory of available sites for residential development and provide it to prospective residential developers upon request.

The City of Fresno is not responsible for the actual construction of these units. The City is, however, responsible for creating a regulatory environment in which the private market could build these units. This includes the creation, adoption, and implementation of General Plan policies, zoning and development standards, and/or incentives to encourage the construction of various types of units.

Responsibility:	Development	and	Resources	Management	Department
	Planning Divisi	on			
Funding Source:	General Fund				
<i>Timeframe/Objective:</i>	Ongoing implementation and annual assessment of status of				
-	housing sites inventory as part of the annual reporting process .				

Program 2: Residential Densities on Identified Sites

Government Code §65863 states that no jurisdiction shall %educe, or require, or permit the reduction of, the residential density for any parcel to, or allow development of any parcel at, a lower residential density, or allow development at a lower residential density+than projected+for sites identified in the Housing Element sites inventory unless the jurisdiction makes written findings that the reduction is consistent with the General Plan, and that the remaining sites identified in the Housing Element are adequate to accommodate the jurisdiction¢ need.

The Housing Element includes two distinct residential land inventories:

- ["] 2013-2023 (current Housing Element cycle)
- 2008-2013 (previous Housing Element cycle ‰llover+)

The inventories are presented in this Element separately to facilitate tracking of sites throughout the planning period and due to the different criteria each inventory must address under housing element law.

The City of Fresno will evaluate residential development proposals for consistency with goals and policies of the General Plan and the both (2008-2013 and 2013-2023) Housing Element Sites InventoryInventories, and make written findings that the density reduction is consistent with the General Plan and that the remaining site sidentifiedsites identified in the Housing Element are adequate to accommodate the RHNA. So long as the residential sites inventory continues to exceed the City RHNA as set forth in Program 1, the City shall make the necessary written findings regarding the reduction consistency with the General Plan. If a proposed reduction of residential density will result in the residential sites inventory failing to accommodate the RHNA, the City shall consider an amendment to the Housing Element in order to restore capacity to the sites inventory, before acting on a density reduction. Sites selected to restore capacity to the

inventory shall provide equivalent capacity, be of an equivalent size, and provide appropriate density relative to the site subject to the density reduction in order to qualify as a sufficient replacement site. If a site requires a rezone in order to be counted as a replacement site in the sites inventory, the rezone application shall be processed concurrently with the Housing Element amendment. As part of this process, the City will encourage and support the expansion of affordable housing opportunities that prevent the concentration of single-family and multifamily dwelling units affordable to low- and moderate-income households and will consider concentration of affordable housing when selecting replacement sites for the inventory.

A Housing Element amendment would only be required in the case that the <u>City</u> housing sites <u>inventory</u> inventories drops were at risk of dropping below the RHNA, and is not required for individual projects that do not match the sites inventory assumptions exactly, as long as the findings indicated in §65863 can be made.

The City will monitor both sites inventories to ensure maintenance of adequate sites and specifically to evaluate whether development on identified sites is occurring as expected related to development types, densities, and quantities. Monitoring of the percentage of affordable units on large sites will be processed pursuant to Program 16.

Development and Resources Management Department -Responsibility: Planning Division General Fund Funding Source: *Timeframe/Objective:* Ongoing implementation: as part of the entitlement review process, evaluate new projects for consistency with General Plan objectives as they relate to housing and the RHNA obligations. Establish procedure for the review process by December 2016 April 2017. If, at any time within the Housing Element planning period, the findings indicated in §65863 cannot be made, the City shall approve a Housing Element amendment to identify adequate sites to meet the RHNA prior to approval of any density reduction. If a rezone is required to restore sites to the inventory, it shall be processed concurrently with a Housing Element amendment. As part of the Annual Review process, monitor and evaluate development on identified sites in both inventories (2008-2013 and 2013-2023). If Development Permit approvals reduce the 2008-2013 sites inventory such that it no longer meets the 2008-2013 RHNA, the Citv shall approve an amendment to the Housing Element to identify adequate sites to meet the 2008-2013 RHNA prior to approving additional Development Permits.

Program 3: Annual Reporting Program

Achieving consensus on housing policy and proposed housing developments can be a difficult process. Through active and continued dialogue with stakeholders and neighborhood groups, the likelihood of achieving neighborhood consensus for new housing policy and developments is increased significantly. Fresno supports efforts to help residents be more informed about housing facts, which will help them provide sound direction on housing solutions. Fresno has a Housing and Community Development Commission that can help facilitate this annual evaluation. Information provided would include exploring avenues to help residents understand development tradeoffs, the benefits of affordable housing, and implementation of measures necessary to implement the Cityos vision for a vibrant and lively community.

Objectives: Partner with housing advocates, organizations, and developers to provide annual information to the community on housing density and affordable housing. Actively work toward Housing Element implementation, and reach out to the community regarding these topics annually as part of a Housing Element Annual Report on annual progress. Notify and invite interested community members to attend and discuss housing production progress at a public hearing, and continue to provide avenues for community input on the implementation of the Housing Element. Utilize multiple methods of outreach to engage all members of the Fresno community, including multilingual notices and media outlets. Encourage input on other housing and fair housing-related programs and policies maintained by the City, including but not limited to those contained in the Analysis of Impediments to Fair Housing Choice (or Assessment of Fair Housing) and relevant General Plan policies and Development Code provisions. Allow residents and stakeholders the opportunity to discuss and provide information and feedback to City staff and policy-makers.

Responsibility: Resources Development and Management Department, Planning, Housing, and Community Revitalization Divisions Funding Source: General Fund *Timeframe/Objective:* Partner with housing advocates and organizations to provide information to the community on housing density and affordable housing. Reach out to the community regarding these topics annually as part of a Housing Element Annual Report. Notify and invite interested community members to attend and discuss housing production progress at a public hearing. Facilitate community input on other housing and fair housing-related programs and policies as those opportunities arise.

Objective H-2: Assist in the development of adequate housing to meet the needs of extremely low-, very low-, low-, and moderate-income households.

 Policy H-2-a: Facilitate housing development that is affordable to extremely low-, very low-, low-, and moderate-income households by providing technical assistance, regulatory incentives and concessions, and financial resources as funding permits.

- Policy H-2-b: Encourage both the private and public sectors to produce or assist in the production of housing, with particular emphasis on housing affordable to persons with disabilities, elderly, large families, female-headed households with children, and people experiencing homelessness.
- Policy H-2-c: Continue to utilize federal and State subsidies to the fullest extent to meet the needs of lower-income residents, including extremely low-income residents.
- Policy H-2-d: Support regional efforts to address homelessness, including the Fresno-Madera Continuum of Care.
- **Policy H-2-e:** Support and coordinate with agencies and service providers offering foreclosure services.
- Policy H-2-f: Promote and encourage sustainable development and green building practices for all new residential development and for the retrofitting of existing housing.

Program 4 – Density Bonus Programs

The TOD Height and Density Bonus program provides flexibility for projects that promote walkability, livability, and transit ridership near stations for Bus Rapid Transit and other enhanced transit service. For qualifying project sites, the bonus height may exceed the base district height by 25 percent and the bonus density may exceed that of the base district by 100 percent.

The City will encourage use of the State Affordable Housing Density Bonus and City of Fresno TOD Height and Density Bonus provisions through technical assistance and information dissemination.

Responsibility:	Development	and	Resources	Management	Department
	Planning Divisi	on			
Funding Source:	General Fund				
Timeframe/Objective:	Ongoing imple planning period		tion and anr	nual reporting th	roughout the

Program 5 – Housing Funding Sources

The City will actively pursue funding to assist in the development, preservation, and rehabilitation of any housing type with a particular emphasis on the development of mixed-income neighborhoods. The City will identify these funding opportunities to both for-profit and non-profit developers as part of the residential and mixed-use development processes, especially those projects that have the potential for affordable housing. The City will also continue to assist Low Income Housing Tax Credit (LIHTC) applications and Affordable Housing and Sustainable Communities (AHSC)/Cap and Trade applications. The actions that the City will take specifically include, but are not necessarily limited to:

- Identification of potential funding assistance and support applications for current state and federal assistance;
- Identification of sites available for development and infill opportunities;
- Pursue funding to assist in the development, preservation, and rehabilitation of housing, with a particular emphasis on the development of mixed-income residential neighborhoods and the expansion of affordable housing opportunities outside of the Cityos low- and moderate-income areas
- Continued exploration of the development of a Transit Oriented Affordable Housing Loan Fund, which could pool local, state, federal, and private Community Reinvestment Act (CRA) sources to support mixed-income housing;
- Continued exploration and potential partnerships with non-profit entities to support the development of a land bank or community land trust to acquire properties for rehabilitation and/or development of affordable and mixed-income housing;
- Continued support of State and federal legislation that increases financial support and reduces regulatory barriers for affordable housing;

- Assessment and exploration of the potential for new funding programs, such as AB 2 (Alejo, 2015) to create additional local sources of funding for affordable housing; and,
- Consideration of entitlement process(es) incentives as may be necessary and appropriate; and others as may be added by the City.

Responsibility:	Development and Resources Management Department Housing					
	and Community Development Division					
Funding Source:	HOME Program, LIHTC, AHSC					
Timeframe/Objective:	Annual assessment of funding opportunities and status of housing sites inventory as part of the annual reporting process; Ongoing implementation and annual reporting throughout the					
	planning period.					

Program 6 – Strengthening Partnerships with Affordable Housing Developers

The City will continue to strengthen partnerships and relationships with affordable housing developers, including but not limited to the Fresno Housing Authority, by doing the following:

- Encouraging and assisting in funding applications to applicable federal, State, and local funding sources
- Supporting local capacity building efforts around affordable housing finance, including convening affordable housing developers, community development leaders, lenders, and advocates to identify ongoing regulatory and funding barriers to affordable and mixed-income development
- Attracting large investors to facilitate the construction of new affordable housing units and incentivize self-help type single-family housing construction for extremely low-income households
- Reviewing published notices for funding availability and causing applications to be prepared for various City housing programs, projects, and activities
- Administering Community Housing Development Organization (CHDO) funds for affordable housing projects with service providers including Habitat for Humanity
- Encouraging non-profit organizations to seek funding for development of new farmworker housing projects, as well as local affordable housing and mixedincome projects in transit-oriented developments along transit corridors throughout the City

Responsibility:	Development	and	Resources	Management	Department
	Planning, Hous	sing, ar	nd Community	Revitalization D	ivisions
Funding Source:	HOME & CDBC	G Prog	rams		

Timeframe/Objective: Ongoing implementation and annual reporting throughout the planning period; annual review and assessment of potential funding opportunities; convene annual meeting, starting in the Fall of 2016, with housing stakeholders to identify development barriers, funding opportunities, and opportunities for development of affordable and special needs housing; and administer Community Housing Development Organization (CHDO) funds as part of the Consolidated Plan process and annual Action Plan update.

Program 7 – Special Needs Housing

The City will continue to encourage the development of adequate housing to meet the needs of persons with special needs (such as seniors, survivors of domestic violence, and people with disabilities, including persons with developmental disabilities), including the following efforts:

- The City will continue implementation of its Universal Design Ordinance for new construction or modification of City-subsidized housing using visitability and aging in place as guiding principles. The program includes:
 - One ‰o step+entry
 - Accessible interior routes
 - Accessible kitchen counter space
 - Ground-floor facilities for units over 750 square feet in size
- The City will partner with and encourage local and State non-profits to seek funding for development of new farmworker housing projects.
- The City will use funding programs such as the Emergency Shelter Grant (ESG) and Housing Opportunities for Persons with HIV/AIDS (HOPWA) to support needed social services and review applications annually.
- The City will continue to utilize available funds and/or seek funding to support the Fresno-Madera Continuum of Care, a local collaborative of homeless service providers, to construct transitional and supportive housing units.
- The City will provide technical assistance to developers with proposed Single Room Occupancy (SRO) projects to create units during the plan period.
- The City and Housing Authority of the City of Fresno will investigate funding sources, develop partnerships, and apply for available local, State, and federal funds to assist in the production of large family units.
- The City and Housing Authority of the City of Fresno will seek and apply to funding sources and partner with local and statewide non-profits and for-profits in applying for funds and encouraging the construction of units for extremely low-,

very low-, and low-income income seniors (typically age 65 years and over; may vary by funding source or program).

Responsibility:	Development and Resources Management Department Housing					
	and Community Development Division					
Funding Source:	HUD Funds (ESG), Other Grants					
Timeframe/Objective:	Annual implementation as part of the HUD Entitlement Grant					
	and Continuum of Care funding process; 500 households					
	assisted with temporary shelter during the planning period (62.5					
	households per year).					

Program 8 – Home Buyer Assistance

The City of Fresno administers a first-time homebuyer program that provides up to \$50,000 as a silent second loan to an eligible homebuyer. The program helps lowincome households purchase their first home in qualified census tracts within the City ofin Fresno (excluding County islands) and is funded by the California Department of Housing and Community Development^s CalHome program sufficient CalHome Program funds and/or HOME Program funds. Currently, program regulations limit homebuyers to qualified Census tracts (low- and moderate-income census tracts) in Fresno. To help expand affordable housing opportunities that prevent the concentration of single-family and multifamily dwelling units affordable to low- and moderate-income households, the City will work with HCD, which administers the CalHome funds, to explore the potential for homebuyers to purchase homes outside the qualified census tracts (low- and moderate-income areas) in Fresno.

The City also converts new single-family housing development loans to first-time homebuyer assistance loans upon transfer of the property to the homebuyer. The City will continue to pursue funds for the first-time homebuyer program to assist City households during the planning period. The City will also conduct targeted marketing to real estate professionals, lenders and eligible homebuyers as part of the program and will include high opportunity areas in the marketing plan.

Responsibility:	Development and Resources Management Department Housing Division					
Funding Source:	CalHome					
Timeframe/Objective:	Contingent on state funding availability, aAssist 10 households					
	annually and complete annual reporting throughout the planning					
	period Develop and implement a marketing program to target					
	the resources to eligible homebuyers within 4 months of receipt					
	of Calhome Program funds from HCD. Marketing shall occur on					
	an ongoing basis, and at least annually from receipt of funds.					

Program 9 – Homeless Assistance

The City of Fresno works in collaboration with service agencies dedicated to providing shelter, housing, and case management services to those in need. While the City does

not provide direct services, street outreach, or case management services, it has established a strong partnership with local, State, and federal agencies that continue to grow. Through this collaboration, service agencies have embraced the national best practice model of ‰ousing first,+ and have prioritized ending veteran and chronic homelessness.

In February, 2015 the Multi-agency Access Program (MAP) Point at the Poverello House was opened and continues to operate as an integrated intake process connecting individuals facing housing, substance abuse, and/or medical illness challenges to supportive services. During the 2015 Point-In-Time Count, service agencies documented an overall 40 percent decrease in the homeless population. Results from the 2016 Point-In-Time Count are expected in June, 2016.

The City utilizes entitlement funding from the U.S. Department of Housing and Urban Development (HUD) to implement programs related to homelessness. The City will apply for, or support applications for funding for emergency shelters, transitional or supportive housing. The City will continue to use Emergency Solutions Grant (ESG) Program funds to support needed social services and review applications annually. The City is also utilizing the HOME Investment Partnerships (HOME) Program and is contracted with the Fresno Housing Authority to implement a \$1 million tenant-based rental assistance program for persons that are homeless, threatened with homelessness, or in need of housing assistance after completing a transitional living program. In addition to ESG and HOME funds, during fiscal year 2016, the City allocated approximately \$520,000 in general funds for the MAP Point at the Poverello House, outreach, and assessment of homeless individuals.

The City will continue to participate in and support the Fresno Madera Continuum of Care and the MAP Point at the Poverello House.

Responsibility:Development and Resources Management Department Housing
and Community Development DivisionFunding Source:HUD Funds (ESG)Timeframe/Objective:Annual implementation as part of the Emergency Shelter Grant
and Continuum of Care funding process and complete annual
reporting for HUD entitlement funds throughout the planning
period; assist 100 households-

Program 10A – Mobile Home Parks

Almost 4,000 mobile home units exist in Fresno. Mobile home parks represent one of the few remaining sources of unsubsidized affordable housing in the city, and they also provide opportunities for homeownership to individuals and households who might not be able to afford other housing purchase options. As real estate prices rise, mobile home park owners may seek to close parks so that the land can be sold and converted to other uses. Deferred maintenance of a mobile home park can lead to substandard conditions that can also eventually lead to park closures. In an effort to preserve the city**q** mobile home parks, the City will:

- Compile a list of resources and provide technical assistance to facilitate the maintenance and preservation of mobile home parks.
- Conduct yearly outreach to mobile home residents and park owners regarding potential funding sources, including the Statec Mobilehome Park Rehabilitation and Ownership Program (MPRROP). Outreach may be facilitated by going to mobile home clubhouses and posting information in readily visible locations. Conduct and publish an assessment of housing-related needs in mobile home parks through communications with residents and owners, identifying city, state, federal, and private resources available to address those needs.
- Provide assistance with funding applications to mobile home park owners, residents, and non-profit organizations to assist in mobile home park preservation.
- Compile a list and map of mobile home parks in Fresno. Develop a list of mobilehome preservation experts and nonprofit organizations that can assist in the preservation of mobile home units. Provide this information to interested mobile home park residents, owners, and non-profit organizations.

Responsibility: Development and Resources Management Department -Planning, Housing, and Community Revitalization Divisions General Fund Timeframe/Objective: Compile a list of financial resources for residents and park owners for maintenance and preservation, and outreach to stakeholders by January 2017. Compile a list of mobile home parks (not individual units), mobile home preservation experts, and non-profits by the end of 2017. Conduct annual outreach to park owners and non-profit organizations interested in preservation of mobile home units, starting in January, 2018.

Program 10B – Housing Choice Vouchers

The Housing Choice Voucher (HCV) program, formerly the Section 8 program, provides rent subsidies to very low-income households which overpay for housing. Prospective renters secure housing from HUD-registered apartments that accept the certificates. HUD then pays the landlords the difference between what the tenant can afford (30 percent of their income) and the payment standard negotiated for the community. In Fresno, the Fresno Housing Authority administers the HCV program. To facilitate access to the Housing Authority program, the City will collaborate with and support the Housing Authority program on an annual and ongoing basis by:

- Provide Providing information about Housing Choice Vouchers at the planning counter, on the City/ website and in other public places to increase awareness.
- •

- Assisting the Housing Authority in Obtain or maintaining a list of multifamily rental developments that accept vouchers and hold regular discussions with potential new landlords to expand the number of developments that accept HCV tenants.
- .

Collaborating with the Housing Authority to conduct ooutreach to developments in high opportunity areas about participation in the Housing Choice Voucher program by-exploring best practices to target areas for voucher education, such as areas with high-performing schools or areas with high area median income, as well as areas near jobs and transit. The Cityos role will be to assist in the geographic analysis necessary to target the outreach. The outreach will be performed on an annual and ongoing basis.

.

Responsibility:	Development and Resources Management Department . Planning, Housing, and Community Revitalization Divisions; Fresno Housing Authority
Funding Source:	HUD funding
Timeframe/Objective:	Ongoing implementation and annual reporting throughout the planning period; Provide information on the Housing Choice Voucher program and list of developments that accept vouchers at City counters and website by November 20162017; Identify properties in high opportunity areas for outreach efforts by JanuaryJune, 2017 and support the Housing Authority opoutreach to those areas on an annual and ongoing basis.

Program 11 – Fresno Green

The City has been active in taking steps to invest and deploy renewable energy technology and improve the energy efficiency of City-owned facilities and the community at large. The Fresno Green strategy was created in April 2007 as the City action plan for achieving sustainability by 2025. The Fresno Green program is committed to the construction of buildings and communities that are sustainable and environmentally responsible. Incentives for certified Fresno Green development projects include:

- 25 percent fee reductions of many planning fees (Site Plans, CUPs, EAs etc.)
- 20 percent minor deviation from development standards, if needed (25 percent if public art is incorporated into the project)
- Eligibility for a Fresno Green award and use of the Fresno Green brand for the project

The City will continue implementation of the Fresno Green program and work with developers to lower long-term housing costs through energy-efficient housing developments. The City will also monitor grant funds for applicable housing related energy-efficient items and pursue funding on an ongoing basis.

Responsibility:	Development	and	Resourc	ces Ma	nagement	Departr	ment
	Planning Divisi	on					
Funding Source:	General Fund						
Timeframe/Objective:	Ongoing imple	ementat	tion of t	the Fresi	no Green	program	and
	annual reportin	g throu	ighout the	e plannin	g period		

Objective H-3 Address, and where possible, remove any potential governmental constraints to housing production and affordability.

- Policy H-3-a: Review and adjust as appropriate residential development standards, regulations, ordinances, departmental processing procedures, and residential fees related to rehabilitation and construction that are determined to be a constraint on the development of housing.
- Policy H-3-b: Educate applicants on how to navigate the development approval process and otherwise facilitate building permit and development plan processing for residential construction.
- **Policy H-3-c:** Facilitate timely development plan and building permit processing for residential construction.
- Policy H-3-d: Provide incentives and regulatory concessions for residential projects constructed specifically for lower- and moderate-income households.
- **Policy H-3-e:** Encourage the new construction of housing in the Central City, Inner City, and other targeted areas.
- **Policy H-2-f:** Prioritize infrastructure improvements, code enforcement, and public services provision in high-need areas.

Program 12 – Downtown Development Standards

Zoning standards for the Downtown districts are in the process of being established and are projected to be in place by mid-In 2016. In the interim, the City has adopted a Zoning Designation Translation Table that identifies the applicable standards in the newly adopted the Downtown Development Code that correspond to that parcel's existing zoning designation.

The proposed (DDC) to encourage infill development at the Citycs core that is compact and walkable, offers a mix of uses, and creates a sense of place. The Downtown zoning standards will-contain a residential capacity limit for the Downtown Planning Aarea (9,990 dwelling units), with unlimited density on individual Downtown properties and are expected to increase. Residential capacity in the area is significantly increased with the DDC and allowallows residential development where it was not previously permitted. The purpose of establishing Downtown standards is to provide a streamlined and clear set of zoning regulations to make, making good projects easier to build in Downtown and the surrounding neighborhoods. One of the proposed actions for the Downtown area is to remove density limits for Downtown properties which would increase capacity on identified Downtown sites. To facilitate higher-density mixed-use development in the Downtown, an environmental impact report is also proposed to environmentally assessassessed the proposed Downtown plans and code so that new development would that complies with Code will not require be subject to further environmental analysis. The City will ensure that the proposed Downtown Development Code standards will not constrain the potential for developing of housing and that interim zoning standards for the sites ensure continued adequate capacity to meet the City RHNA obligation.

Responsibility:	Development and Resources Management Department Planning Division
Funding Source:	General Fund
Timeframe/Objective:	Hold adoption hearings for proposed Downtown Development
	Standards by mid-2016.
<i>Timeframe/Objective:</i>	Annually assess residential development activity in Downtown
·	Fresno as part of the annual reporting process, starting in 2017. Initiate adjustments to the DDC if constraints to the production of housing are identified.

Program 12-A – Downtown Displacement Prevention

The City will implement Policy 7.12.1 of the Downtown Neighborhoods Community Plan which calls for the convening of a displacement task force to explore ways to provide opportunities for low income residents and merchants to remain in their neighborhoods if displacement is observed due to substantial and sustained increases in rent. The task force should work in conjunction with low income residents, community organizations serving low income residents, experts on displacement, low income business owners, and property owners in the plan area.

The intent of the displacement task force is to establish measurements and collect data on those measurements that can identify gentrification and/or displacement of residents or businesses in Downtown. The data gathering measures are intended to establish baseline conditions which will be used to compare to future conditions as the Downtown area redevelops. The following action items are included in the Plan:

- Convening a displacement task force to explore ways to provide opportunities for low-income residents and merchants to remain in their neighborhoods if displacement is observed. The Task Force shall be convened in 2018, within 3 months of the release of the first annual report on displacement.
- Annually gathering data on lease rates, vacancy rates, rent burden, rental rates, restricted affordable housing covenant expirations, and, if applicable, direct displacement for use by the task force. An annual report on data gathered shall be released for public review and input.
- Identifying a set of actions that give displaced persons or businesses the
 opportunity to remain in the area if they wish to do so within 6 months of the Task
 Force finding that direct displacement is occurring, which will be carried out
 within one year of identifying the actions.
- Seeking funding for mixed income and affordable housing within the plan area, including potential set-asides for affordable housing for tax increment generated

within any future Enhanced Infrastructure Financing Districts formed or a future citywide affordable housing trust fund.

- Working with the owners of affordable housing properties to ensure that affordability is maintained over the long term.
- Creating and maintaining a webpage to post information provided by staff to the task force, task force minutes, reports issued by the task force, and other relevant materials.

Responsibility:	Development	and	Resources	Management	Department
	Planning Divisi	on			
Funding Source:	General Fund				

Timeframe/Objective: Annually gather data on lease rates, vacancy rates, rent burden, rental rates, restricted affordable housing covenant expirations, and if applicable, displacement as part of the annual reporting process, starting in 2018. Convene Task Force within 3 months of release of first annual report on displacement in 2018. If direct displacement is observed, within 6 months identify a set of actions that give displaced persons or businesses the opportunity to remain in the area if desired.

Program 13 – City of Fresno's Home Energy Tune-Up (HETU) Program

The City of Fresno provides the Home Energy Tune-Up (HETU) Program to residents of Fresno and seven other counties from Bakersfield to Stockton California in the PG&E electric service territory. This program is funded by California utility customers and administered by PG&E under the auspices of the California Public Utilities Commission. For most people, especially lower-income residents, the energy bill is the second largest housing expense, second only to rent or the mortgage payment. By leveraging the no-cost HETU program, Fresno¢ residents are provided with the knowledge and resources to lower their energy costs and create better homes in the process. The HETU program provides a range of services that includes:

- Simple online Home Energy Profile (HEP) smart-meter analytics tool that uses advanced analytics to monitor a residence home's energy use and offers specific tips to help clients save money on their energy bill and make their homes more comfortable
- In-Home energy efficiency auditing service that provides Fresno residents with:
 - Straight forward understanding of their homeqs current energy use
 - Energy conservation measure recommendations and their associated energy and utility savings
 - Online resources to research and locate qualified subcontractors
 - Information on current utility rebate and incentives to assist with buying down energy retrofit projects
 - Summary of available financing programs
- Follow-up support services to assist homeowners with understanding and leveraging all aspects of the HETU program

The City managed the HETU program since 2011 and is committed to continuing to provide local residents with this vital service to help drive down energy costs, improve indoor air quality, and make homes more comfortable for Fresno residents.

Responsibility:	Development	and	Resources	Management	Department
	Sustainable Fre	esno D	ivision		
Funding Source:	PG&E				
Timeframe/Objective:	Ongoing imple	menta	tion and ann	ual reporting th	roughout the
	planning period	d. Estir	mated 1,100 h	ouseholds serve	ed per year.

Program 14 – Expedited Processing/Business Friendly Fresno

The Cityc Business Friendly Fresno program presents prospective developers with an easy-to-follow and customer-focused approval process. The program has established accountability and clear protocols and authority for decision-making that align with the General Plan and the Development Code. The City will continue to implement the Business Friendly Fresno program as it applies to residential development projects and also continue to provide fast track or one-stop permit processing for housing developments affordable to lower-income households or other priority housing needs (i.e., extremely low-income, large families, persons with disabilities, farmworkers). As needed, the City will assess the incentives needed to facilitate the development of affordable housing.

Responsibility:	Development and	Resources	Management	Department
	Planning Division		-	-
Funding Source:	General Fund			
Timeframe/Objective:	Ongoing implement planning period;			0
	years and modify facilitate the develo	or add devel	opment incentiv	

Program 15 – Development Incentives

The City will continue to provide priority processing for the construction of new housing in the Downtown Planning Area by processing completed plans, consistent rezoning, and Development Permit review and Conditional Use Permit applications for permitting within an average of 75 working days. The City will continue to provide reduced application fees and priority processing for single-family and multi-family projects within the Inner City Fee Program area, as referenced in the Municipal Code, to create housing units. In addition, impact fee waivers are available for qualifying infill projects in priority areas of the City pursuant to Ordinances 2013-21 (The Build Act), and Fresno Municipal Code Article 4.14 (Fee Waivers for Certain Projects in Economically Disadvantaged Areas). As funding is available, the City will reduce₇ or subsidize development and impact fees for affordable housing.

Responsibility: Development and Resources Management Department Planning Division

Funding Source: General Fund *Timeframe/Objective:* Assist 2 housing developments annually and complete annual reporting throughout the planning period.

Program 16 – Large and Small Lot Development

The Housing Element sites inventory includes 449 acres of vacant and underutilized is divided into two components: sites to meet the 2013-2023 RHNA and sites to meet the 2008-2013 RHNA. In the sites inventory to meet the unaccommodated 2008 RHNA, only seven out of 87 parcels (not including Cap and Trade sites and potential infill projects) have a residential capacity under 16 units. Those seven parcels were included in the inventory because they were located adjacent to other parcels and make up larger consolidated sites. Stand-alone parcels that are lesshad a capacity lower than one acre in size (making up just 1016 units were not included in the 2008 land inventory. In the sites inventory to meet the 2013-2023 RHNA, only four percent of all residentiallower-income/higher-density capacity is located on vacant and underutilized sites). sites with capacity for fewer than 16 units.

Small sites present the opportunity for development on the existing sites or lot consolidation into larger projects. There are many opportunities for lot consolidation surrounding identified sites, given the underutilized nature of surrounding properties. The Cityon Voluntary Parcel Merger program permits the combining of parcels without going through the Parcel Map or Lot Line Adjustment process. In addition, in order to facilitate lot consolidation, the City has reduced the application fee from \$5,360 to \$627. The program will gowent into effect July 1, 2016.

The Sites Inventory includes 2,557644 acres of vacant and underutilized sites that are over 10 acres in size (53.8 percent of all residential capacity on vacant and underutilized sites). To encourage a strategic approach to the development of large sites and to facilitate the development of housing, the City will encourage the development of large sites through an allowance of phasing of development and offsiteoff-site improvements, and, where applicable, through the Specific Plan process.

The City will assist interested developers/property owners in identifying opportunities for lot consolidation or lot splitting. The City will continue to streamline the processing of requests for lot consolidation and lot splitting concurrent with other development reviews. The City will also facilitate splitting of large lots to promote the efficient use of land for residential development in compliance with the Subdivision Map Act, when an applicant submits an application. Currently, the City utilizes tools such as ministerial processing and other streamlining tools, as appropriate, to facilitate lot merging and parcelization.

The City will also establish a program to monitor development trends on small and large lots, identify regulatory barriers, and adjust incentives and/or development standards accordingly. The monitoring program will include a threshold defining small and large lots and may vary by neighborhood, community plan area, or zoning districts district. The monitoring program will include a biennial review of development on large and small

lots, and will seek input from developers and property owners on regulatory barriers to development of these lots. The monitoring program will further track the percentage of affordable units developed on large lots on an annual basis and after the first year of monitoring, will identify a minimum threshold of affordable units for the total number of large lots. Monitoring will begin upon receipt of the first application for development on a large lot included within the sites inventory. If the total number of affordable units being developed on large lots does not reach the identified minimum threshold beginning in the second year of monitoring, then the City may develop and apply incentives in order to encourage development of affordable units. If development on large lots will lead to the need for an amendment to the sites inventory, such analysis will consider any necessary rezoning consistent with Program 2.

Responsibility: Development and Resources Management Department Planning Division General Fund Funding Source: *Timeframe/Objective:* Implement the Voluntary Parcel Merger Program and fee reduction program by mid-2016. Establish a policy and guidelines for the requirements of a Specific Plan or phasing process for large site development by December 2017. Establish a monitoring program by JanuaryJune, 2017 and include a biennial review process for development on large and small lots, include an annual review process for monitoring the percentage of affordable units developed on large lots, and create an incentive program for affordable units on those sites after the first year of monitoring.

Program 16A: State Laws Related to Housing Development

As part of an ongoing effort to ensure compliance with emerging state laws, the City will identify appropriate revisions to the City Development Code and present them for consideration consistent with FMC procedures. As part of this effort, the City will work to increase awareness of standards that allow second dwelling units, backyard cottages, tiny houses and accessory living quarters by providing written information at the City planning counter and on the City website.

Responsibility:	Development Planning Division		Resources	Management	Department
Funding Source: Timeframe/Objective:	General Fund	nent C eded, any a 7. Prov indard and La	present findi mendments o vide written in ls related to s and Use Divis	ngs to the City C or revisions requ formation on the econd dwelling	council for ired by Cityos units at the

Program 17 – Agricultural Employees (Farmworker) Housing

The California Employee Housing Act requires that housing for six or fewer employees be treated as a regular residential use. The Employee Housing Act further defines housing for agricultural workers consisting of 36 beds or 12 units as an agricultural use and permitted where agricultural uses are permitted.

The City of Fresno Development Code allows agricultural labor housing by right in the Buffer (B) district and specifically indicates that in the case of any conflict the California Health and Safety Code relating to agricultural employee housing, State law supersedes the Development Code. The City will review the Fresno Development Code to ensure continued compliance with the California Employee Housing Act. Based on the review of the Development Code, the City will amend or revise the Fresno Development Code, if needed, to comply with the Employee Housing Act.

Responsibility:	Development and	Resources	Management	Department
	Planning Division		-	
Funding Source:	General Fund			
Timeframe/Objective:	Review Developme	nt Code for co	mpliance with t	he Employee
	Housing Act by Jar	nuary, 2017. If	needed, preser	nt to the City
	Council for consid	eration of any	/ amendments	or revisions
	required by July, 20	17.		

Program 18 – Infrastructure Priority Program

The Department of Public Utilities has established written policies and procedures that ensure water and sewer services are to be provided as a priority for developments that include units affordable to lower-income households, contingent on the development applications compliance with all entitlement requirements. The City will ensure that all development applications are considered, reviewed, and approved without prejudice to the proposed residents, contingent on the development applications compliance with all entitlement requirements.

Responsibility:	Department of Public Utilities, Development and Resources
	Management Department Planning Division
Funding Source:	General Fund
Timeframe/Objective:	Ongoing implementation and annual reporting throughout the
	planning period

Program 19 – Water and Sewer Service Providers

The City of Fresno Department of Public Utilities (DPU) provides potable water to the majority of the City, and the City is the Regional Sewer Agency for the Fresno-Clovis Metropolitan Area. In accordance with Government Code Section 65589.7, immediately following City Council adoption, the City must deliver to all public agencies or private entities that provide water or sewer services to properties within the City of Fresno a copy of the 2015-2023 Housing Element.

Responsibility:	Development and Resources Management Department Housing
	and Community Development Division
Funding Source:	General Fund
Timeframe/Objective:	Provide Housing Element within 30 days of adoption.

Objective H-4: Conserve and improve the condition of Fresno's existing housing stock.

- **Policy H-4-a:** Enforce adopted code requirements that set forth acceptable health and safety standards for the occupancy of existing housing.
- **Policy H-4-b:** Advocate and facilitate the conservation and rehabilitation of substandard residential properties by homeowners and landlords.
- Policy H-4-c: Utilize Code Compliance resources to bring substandard units into compliance with City codes and to improve overall housing conditions in Fresno.
- Policy H-4-d: Educate the public regarding the need for property maintenance and rehabilitation, code enforcement, crime watch, neighborhood conservation and beautification, and other related issues.
- Policy H-4-e: Continue to facilitate access to rehabilitation programs that provide financial and technical assistance to low- and moderate-income households for the repair and rehabilitation of existing housing with substandard conditions.
- Policy H-4-f: Facilitate the removal of existing housing including illegal, nonconforming, and blighted properties that poses serious health and safety hazards to residents and adjacent structures.
- **Policy H-4-g:** Assist in the preservation of all units at risk of converting from affordable housing to market rate housing.

Program 20 – Comprehensive Code Enforcement

The City of Fresno, in conjunction with private businesses and developers and community-based non-profit organizations, will continue to collectively increase neighborhood revitalization activities. The Community Revitalization Division will continue to assertively conduct targeted neighborhood inspections of housing units for potential health and safety issues. The Community Revitalization Divisions Safe Housing and Vacant Structure Team, and all Area Teams as needed, will continue to improve neighborhoods throughout Fresno and increase livability by creating safe and healthy conditions, removing blight, educating citizens, promoting pride of ownership and building collaborative relationships with the community.

In 2016, the City established a Neighborhood Revitalization Team (NRT) that is assigned to targeted neighborhood revitalization activities. The City adopted and implemented a revised blighted vacant building ordinance and has established the Strike Team on Problem Properties. The Mayor-Council Code Enforcement Task Force is currently discussing options to improve property conditions and preserve the city existing rental housing stock. The City will pursue resolution of cases identified through the inspection process, including through enforcement actions against landlords if necessary.

City of Fresno Housing Element	
Responsibility:	Development and Resources Management Department Community Revitalization Division (Formerly Code Enforcement)
Funding Source: Timeframe/Objective:	General Fund Complete 8,000 inspections annually, pursue resolution of cases identified through the inspection process, and develop Task Force recommendations by the end of 2016 mid-2017. This includes consideration of a residential rental inspection program to proactively ensure rental housing units in the City of Fresno meet minimum health and safety standards and are safe to occupy.

Program 21 – Neighborhood Infrastructure

The Public Works Department will commit its best efforts to provide households, within budgetary allocations, with neighborhood infrastructure improvements such as curbs, gutters, sidewalks, streets, curb ramps, driveway approaches, curb cuts, and street lights. In addition, the City will provide services to facilitate development of undeveloped or underdeveloped properties. The City, through the Disability Advisory Commission and the ADA Transition Plan for the Public Right of Way, will continue to receive citizen suggestions on needed ADA improvements and implement the most needed projects on a priority basis.

Responsibility:	Public Works Department			
Funding Source:	Capital Improvement Funds, HUD Funds (CDBG)			
Timeframe/Objective:	Complete five infrastructure projects annually, ongoing implementation and annual reporting throughout the planning period.			

Program 22 – Housing Rehabilitation

The City offers programs that provide paint and minor repair to seniors, distressed property grant, and home rehabilitation funds for lower-income households. These activities have been funded primarily with HOME and CDBG program funds. The Homeowner Rehabilitation Program provides a grant to low-income, owner-occupied households to make needed repairs and improvements to their homes. The maximum allowable amount for a rehabilitation grant is \$65,000. The City also offers a Senior Paint Program in the form of a grant to low-income senior citizens (62 years of age or older) who own and occupy their home. Grant funds provide for a licensed lead-certified painting contractor to paint the exterior of the home. The Distressed Property Grant provides up to \$15,000 per property to assist low-income homeowners with correction of code violations.

Responsibility:	Development and Resources Management Department Housing and Community Development Division
Funding Source: Timeframe/Objective:	HUD Funds (HOME and CDBG program funds) Complete 10 rehabilitation grants, 10 senior paint/minor repair grants, and 3 distressed property grants annually.

Program 23 – Franchise Tax Board Building Code Program

The Franchise Tax Board (FTB) operates the Substandard Housing Program, which assists State and local agencies responsible for abating unsafe living conditions that violate health and safety codes. Property owners in violation of health and safety code standards are not allowed to make certain deductions on their personal tax returns pursuant to California Revenue & Taxation Code (CR&TC) Sections 17274 and 24436.5. The additional revenue collected by FTB is transferred to the Local Code Enforcement Rehabilitation fund. These funds are allocated and disbursed to the cities and counties which generated the notification of substandard housing to the FTB.

The City will investigate participation in this program as a tool to reduce the number of substandard units in Fresno.

Responsibility:	Development	and	Resources	Management	Department
	Community Re	vitaliza	ation Division	(Code Enforcem	ent)
Funding Source:	General Fund				
Timeframe/Objective:	Investigate par	ticipati	on by January	/ 2017.	

Program 24 – At-Risk Housing

The City will continue or undertake the following activities during the Housing Element planning period to guard against the loss of housing units available to lower-income households. The efforts listed below represent a varied strategy to mitigate potential loss of at-risk units due to conversion to market-rate units. These local efforts utilize existing City and local resources. They include efforts to secure additional resources from the public and private sector should they become available.

- Provide ongoing preservation technical assistance and education to affected tenants and the community at-large on the need to preserve the existing affordable housing stock.
- Monitor owners of at-risk projects on an ongoing basis, at least annually, in coordination with other public and private entities to determine their interest in selling, prepaying, terminating or continuing participation in a subsidy program.
- Monitor at-risk projects through the use of existing databases (e.g., HUD, State HCD and California Tax Credit Allocation Committee).
- The City will respond to any federal and/or State notices, including Notice of Intent to Pre-Pay, owner Plans of Action, or Opt-Out Notices filed on local projects, by contacting property owners upon receipt of notices.
- Work with the Fresno Housing Authority to determine the availability of tenantbased vouchers for tenants who choose to move from at-risk units or are displaced by conversion.

 Establish contact with public and non-profit agencies interested in purchasing and/or managing units at-risk to inform them of the status of such projects. Where feasible, provide technical assistance and support to these organizations with respect to financing. The City will actively pursue affordable housing opportunities and maintain a list of interested and qualified affordable housing developers.

Responsibility:Development and Resources Management Department Housing
and Community Development DivisionFunding Source:HOME Program funds, LIHTC, Cap & Trade, other available

Timeframe/Objective: The City will monitor, every six months, the status of any HUD receipt/approval of Notices of Intent and Plans of Action filed by property owners to convert to market-rate units. The City will annually explore funding sources available to purchase affordability covenants on at-risk projects, transfer ownership of at-risk projects to public or non-profit agencies, purchase existing buildings to replace at-risk units, or construct replacement units. Annually contact property owners to gauge interest in continuing project affordability and pursue funding and preservation strategy on a project basis. Upon receipt of opt-out notices, the City will work with tenants of at-risk units and provide them with education regarding tenant rights and conversion procedures.

Program 25 – Enhanced Police Service to High Crime Neighborhoods

The Police Department shall continue to focus on strategies to reduce Part I crimes, which are measured by the Federal Bureau of Investigation to assist cities in comparing themselves against other cities in the following categories: murder, rape, robbery, aggravated assault, arson, burglary, theft and auto theft. The Department shall also continue to utilize the Violent Crime Impact Team (VCIT), Multi-Agency Gang Enforcement Consortium (MAGEC), Street Violence Section (SVS), and Patrol Division in reaching this goal. In addition, the Department shall continue its prevention and intervention programs such as the Police Activities League, Citizens on Patrol (COP), and Mayor's Gang Prevention Initiative in an effort to reduce crime in high-crime neighborhoods.

In 2015, the City of Fresno was awarded \$1,875,000 in grant funding through the Department of Justice's Office of Community Oriented Policing Services (COPS Office) COPS Hiring Program (CHP). The money will be used to hire neighborhood police officers and school resource officers for the City of Fresno.

Responsibility:	City of Fresno Police Department
Funding Source:	Fresno Police Department
Timeframe/Objective:	Reduce crime in high-crime neighborhoods and explore funding
	for safety programs on an ongoing basis.

Objective H-5: Continue to promote equal housing opportunity in the City's housing market regardless of age, disability/medical condition, race, sex, marital status, ethnic background, source of income, and other factors.

- Policy H-5-a: Prohibit discrimination in the sale, rental, or financing of housing based on race, color, ancestry, religion, national origin, sex, sexual orientation, gender identity, age, disability/medical condition, familial status, marital status, source of income, or any other arbitrary factor.
- Policy H-5-b: Assist in the enforcement of fair housing laws by providing support to organizations that can receive and investigate fair housing allegations, monitor compliance with fair housing laws, and refer possible violations to enforcing agencies.
- Policy H-5-c: Provide equal access to housing for special needs residents such as people experiencing homelessness, elderly individuals, and persons with disabilities.
- **Policy H-5-d:** Promote the provisions of disabled-accessible units and housing for persons with mental and physical disabilities.
- Policy H-5-e: Ensure that all development applications are considered, reviewed, and approved without prejudice to the proposed residents, contingent on the development application compliance with all entitlement requirements.
- Policy H-5-f: Accommodate persons with disabilities who seek reasonable waiver or modification of land use controls and/or development standards pursuant to procedures and criteria set forth in the Development Code.
- Policy H-5-g: Create equitable and affordable housing options throughout the City that provide incentives to residents for finding housing in high opportunity areas and to developers for building affordable housing in high opportunity areas.
- Policy H-5-h: Consult with a wide range of groups throughout the community and consider environmental justice issues in the development and update of regulations, guidelines and other local programs.
- Policy H-5-i: Increase or maintain resources to establish and support outreach, public education and community development activities through communitybased and neighborhood organizations.

Program 26 – Fair Housing Services

The City will continue to contract with a fair housing service provider (Fair Housing Council of Central California [FHCCC]) to support enforcement of State and federal Fair Housing Laws and provide fair housing services that include, but are not limited to, the following fair housing service:

 Referring inquiries and landlord/tenant complaints concerning housing discrimination to the applicable regulatory body (State Department of Fair Employment and Housing, HUD, or private counsel) for processing

- Disseminating fair housing information citywide by sponsoring workshops, housing information fairs, monitoring of affirmative marketing and working closely with the State Department of Fair Employment and Housing
- Advertising fair housing laws and complaint procedures through literature displays at City and County offices, non-profit organizations such as Central California Legal Services, Lao Family Organization, Fresno Interdenominational Refugee Ministries, Central Valley Regional Center, property management organizations, lenders, and other such organizations. Literature will be provided in English, Spanish, Hmong, Cambodian, Vietnamese and Lao.
- Disseminating fair housing information through radio, television and other media

Responsibility: Funding Source: Timeframe/Objective:	City of Fresno and Fair Housing Council of Central California CDBG Provide funding, as available, of \$25,000 per year to the FHCCC and provide services to 2,500 persons annually consistent with the 2015-2019 Consolidated Plan and Action Plans. Update the City of Fresno Analysis of Impediments to Fair Housing Choice by 2017. Complete ongoing implementation and annual reporting throughout the planning
	implementation and annual reporting throughout the planning period.

Program 27 – Equitable Communities

The City has initiated efforts to improve property values, living conditions, public safety and the overall quality of life in the City older neighborhoods through the General Plan., and the overall quality of life in older neighborhoods through the Fresno General Plan. The General Plan identifies Priority Areas for Development Incentives in Chapter 12 (Implementation), Figure IM-1. This figure identifies areas that have been designated as a priority for investment through policies established within the Plan. It includes the Downtown Neighborhoods Community Plan Area, Phase 1 and Phase 2 Bus Rapid Transit (BRT) and High-Frequency Transit Corridors, Infill Opportunity Zones (IOZs)which have been defined as established neighborhoods generally south of Herndon Avenue- and the South Industrial Area. While specific investments were not identified in the General Plan, the City has focused internally on ensuring that future discretionary and formula dollars, especially related to housing, community development, streets, transit, and parks, align with these priority areas. To supplement this effort and focus on the equitable distribution of housing resource and public investment, the City will:

Continue implementation of the initiatives, which aim to improve property values, living conditions, public safety and the overall quality of life in Fresnoe older neighborhoods.

Identify areas of high need and target an integrated approach to service provision in those neighborhoods.

 Establish written policies and procedures that ensure that infrastructure and public services provisions and code enforcement activities are prioritized for high need areas. Prioritize basic infrastructure improvements like water, sewer, and street lights in high-need communities. Create a list of infrastructure and public service needs in high-need areas and potential strategies for addressing those needs.

- Actively seek funding sources for marginalized or distressed communities including but not limited to Transit Oriented Development Funds, Strategic Growth Council grants, HCD& Housing-Related Parks Program, Safe Routes to School, and Brownfield funding.
- Publish a General Plan Annual Report every December which will detail the location of public investments as they relate to Figure IM-1 and Figure IM-2 in the Plan, in addition to the location of building permit activity by sector as a metric of private investment. This report would be for use by the public and by the Implementation Committee described below as a basis for making recommendations on General Plan implementation.
- Establish a General Plan Implementation Committee with cross-sector involvement from the private sector, including developers and community organizations, as well as other relevant public institutions, to review progress on the priorities established in the General Plan to invest in older and disadvantaged neighborhoods and continue to refine and review City policy and practice to ensure investments and policies are furthering the goals of the Plan. This committee will convene in early 2017 and have opportunities to provide recommendations to the City on prioritization of future investments.
- Continue implementing the written policies and procedures that the City of Fresno Department of Public Utilities has established that ensure water and sewer services are to be provided as a priority for developments that include units affordable to lower-income households.
- Track infrastructure projects in the City to assess the distribution of projects in the different areas of the City. Seek out funding to address infrastructure and public service deficiencies in high-need areas. As funding sources allow, prioritize basic infrastructure improvements including water, sewer, and street lights in high-need communities.
- As recommended by the Mayor/City Council Task Force, consider a residential rental inspection program to proactively ensure rental housing units in the City of Fresno meet minimum health and safety standards and are safe to occupy.
- Assess the interaction between transportation network pathways and affordable housing sites to identify any barriers to affordable housing and employment access by July 2018. An action plan to address identified barriers will be developed within one year of completing the assessment.

City of Fresno Housing Element

- Continue to actively seek resources for disadvantaged communities throughout the City, including sources such as Affordable Housing and Sustainable Communities, Urban Greening, Housing Related Parks, Active Transportation Program, Transit and Intercity Rail Capital Program, Fresno COG Active Transportation and TOD Funds, EPA Brownfields Planning and Cleanup Programs, Highway Safety Improvement Program, and other funds. The City will actively seek resources annually and on an ongoing basis. Wherever possible, the City will partner with local community-based organizations and local affordable housing developers to build additional local capacity to seek funding and implement programs. As part of the partnership with community-based organizations, the City will explore zoning opportunities with respect to a variety of housing types, such as multi-family housing, in several areas within the City, including high opportunity areas. Beginning in 2019 and every two years thereafter, the City will present rezoning options for vacant land in high opportunity areas for Council consideration in order to provide opportunities for higher density development in all areas of the City. Rezoning option presentations should include at least five sites, between one and ten acres in size. These rezoning option presentations are not part of a program described by Government Code Section 65583(c)(1)(A). Finally, specific planning efforts should emphasize incentivizing multi-family housing in high opportunity areas.
- Expand affordable housing opportunities that prevent the concentration of singlefamily and multifamily dwelling units affordable to low- and moderate-income households. This includes, but is not limited to Development and Resource Management Department facilitation and streamlining of owner-initiated zoning and General Plan land use amendments that expand affordable housing opportunities outside of low- and moderate-income areas, for Council consideration, consistent with FMC procedures. It also includes the City monitoring program (Program 2) to ensure maintenance of adequate housing sites with capacity to accommodate lower income housing, and the inclusion of affordable housing options in the zoning code, such as tiny houses, which are currently allowed as accessory buildings.
- Work with the Fresno Housing Authority to assist households in using vouchers to rent in higher-opportunity areas and to identify landlords who are willing to accept vouchers in communities where vouchers are infrequently used. Develop a recommendation of best practices to target areas for voucher education, such as areas with high-performing schools or areas with high Area Median Income, as well as areas near jobs and transit.
- Responsibility:Development and Resources Management Department -
Planning, Housing, and Community Revitalization Divisions
Various City Funding Sources; State and federal funding as
available

Timeframe/Objective:	Compile list of funding sources with requirements and timelines for applications by November 2016. Annually report on efforts to identify housing opportunities outside of high-need areas through the Annual Reporting process. Identify high-need areas and create a list of infrastructure and public service needs in high-need areas and potential strategies by January 2017. Ongoing coordination with the Fresno Housing Authority.
<i>Timeframe/Objective:</i>	Publish General Plan Annual Report in December 2016, with reports being filed in December of each year. Convene General Plan Implementation Committee in the first quarter of 2017. Review location of infrastructure projects annually and identify high need, deficient areas for infrastructure prioritization by December 2017. Establish a residential rental inspection program by December 2017. Conduct an affordable housing/ transportation access study in 2018. Implement the actions described in bullet #7 above.

Program 28 – Relocation Services

In certain situations, tenants who have been served with a notice to vacate may be entitled to relocation assistance. Where individuals or families are displaced due to redevelopment or rehabilitation activities funded by the City, the City shall provide relocation assistance as prescribed by law.

Responsibility:	Development and Resources Management Department Housing
	and Community Development Division
Funding Source:	Various City funding sources
Timeframe/Objective:	Provide relocation assistance as prescribed by law as needed.

Quantified Objectives

Table 6-1 summarizes the City quantified objectives for the 2015-2023 planning period by income group.

- The RHNA Objective (a) represents the Cityos remaining 2015 (after counting as credit the units with approved or issued permits) 2013-2023 RHNA of 19,29723,24722,178, in addition to the remaining unaccommodated portion of the 2008-2014 lower-income RHNA (3,515 4,659 4,873 units).
- The Rehabilitation Objective (a) represents the City Housing Rehabilitation Program Objectives.
- The Conservation objective refers to the preservation all 5,339 units in the at-risk properties identified in the 2015-2023 Housing Element.

Table 6-1: 2015-2023 Quantified Objectives

		Income Levels			
Objectives	Extremely/ Very Low	Low	Moderate	Above Moderate	Total
RHNA Objectives (a)*	6,432<mark>7,859</mark>7,971	5,491<mark>5,673</mark>5,736	2,733<mark>3,487</mark>3,228	8,157 <mark>10,887</mark> 10,116	22,813<mark>27,906</mark> 27,051
Rehabilitation Objectives		·			
(b)		216			216
Conservation/Preservation					
Objectives (c)			5,339		5,339

*Note:

٠

RHNA Objective (a) represents the Cityos remaining 2013-2023 RHNA of 23,24722,178, in addition to the remaining unaccommodated portion of the 2008-2013 lower-income RHNA (4,3354,873 units).

The City of Fresno is not responsible for the actual construction of these units. The City is, however, responsible for creating a regulatory environment in which the private market could build these units. This includes the creation, adoption, and implementation of General Plan policies, zoning standards, and/or incentives to encourage the construction of various types of units.



FRESNO General Plan 2015-2023 Housing Element APPENDICES

Amendment Public Review Draft-REVISED March 2017

Development and Resource Management Department

City of

Appendices

This page intentionally left blank.

Appendix A: Outreach Materials



The City of Fresno wants your input on housing needs in your community for the update of its Housing Element. The Housing Element is the city's housing plan for the next 8 years and is part of the Fresno General Plan. It includes strategies for accommodating regional growth, including affordable housing. If you have ideas or just want to learn, here's how you can participate:

La Ciudad de Fresno solicita su opinión sobre las necesidades de las viviendas en su comunidad para actualizar el plan de vivienda llamado en inglés Housing Element. El Housing Element es el plan de la ciudad para los próximos 8 años y es parte del plan general de Fresno llamado en inglés Fresno General Plan . El cual incluye estrategias para hospedar el crecimiento regional y viviendas asequibles. Si usted tiene algunas ideas o solamente desea informarse, aquí esta como puede participar:

Lub nroog Fresno xav tau koj lub tswv yim rau cov vaj tsev xau tau nyob rau hauv koj lub zej zog rau cov hloov tshiab ntawm nws tsev caij. Lub tsev caij yog lub nroog (Fresno) tsev npaj 8 lub xyoo tom ntej no thiab koj yogi b feem ntawm lub hom phiaj (Fresno General Plan). Nws muaj tswv yim kom nruj lub regional, taab xws li vaj tse pheej yig. Yog hais tias koj muaj tswv yim los yog xav kawm, koj yuav tau mus koom:

Call/ LLame/ Hu rau	(559) 621-8062
Email/ Mande un Correo Electrónico	HousingElement@fresno.gov
Mail/Correo/ Xa ntawv	Fresno City Hall, Long Range Planning 2600 Fresno Street, Fresno, CA 93721
Visit Website/ Visite la Pagina Red	www.fresno.gov/housingelement

Come to a Workshop! (See schedule on reverse)

Venga a un Taller! (Mire el calendario al dorso)

Tuaj rau peb cov Workshop! (Saib raws sij hawm nyob tom qab daim ntawv no)

October/November 2015 All meetings will start at 6:30pm

MONDAY	TUESDAY	WEDNESDAY	THURSDAY	FRIDAY
19	20	21	22	23
Cooper Middle School, Cafeteria 2277 W. Belaire Way	Teague Elementary School, Cafeteria 725 N Polk Ave	Center for New Americans, Training Room 4879 E. Kings Canyon		
26 Duncan Polytechnic High School, Cafeteria 4330 E. Garland Avenue	27 Awahnee Middle School, Cafeteria 1127 E. Escalon Ave	28 Mayfair Elementary School, Cafeteria 3305 E. Home Avenue	29	30
2 Edison High School, Cafeteria 540 E. California Ave	3 Fancher Creek Elementary School, Cafeteria 5948 E. Tulare Avenue	4	5	6

The meeting room is accessible to the physically disabled, and the services of a translator can be made available. Requests for additional accommodations for the disabled, signers, assistive listening devices, or translators should be made one week prior to the meeting, however every effort will be made to accommodate later requests. Please call Development and Resource Management Department staff at 559-621-8277 or 621-8062.

El cuarto de la reunión es accesible a los físicamente incapacitados y los servicios de un traductor pueden ser hechos disponible. Peticiones para servicios adicionales para los incapacitado, los firmantes, aparatos de escuchar o los traductores deben ser hechos una semana antes de la reunión. Por favor llame a el Departamento de la Planificación y el Desarrollo en 559-621-8277 o 621-8062.

Chav sablaj muaj rau cov tibneeg xiam ooqhab, thiab muaj tibneeg txhaislus rau cov uas xav tau kev pabcuam. Yog thov kev pabcuam rau cov tibneeg xiam ooqhab, cov hlua ntsaws pobntseg mloog haislus, los yog tibneeg txhaislus, nej yuav tau hais tuaj ib asthiv los yog ib limpiam ua ntej lub rooj sablaj. Nej hu tau rau peb cov tubtxib ntawm tus xovtooj: 559-621-8277, 621-8062.

To obtain public input at the initial stages of the City of Fresno's housing element update, 9 community workshops were held in all of the seven city council districts. An additional meeting was held in Council District 1 to obtain better geographic coverage, and a 9th meeting was held at the Center for New Americans in order to reach out to the Hmong Community. With the exception of this meeting, which was held at a community center, all of the meetings were held at elementary and middle schools in low income census tract areas.

Table 1 below summarizes the outreach conducted for the workshops and Table 2 (next page) summarizes the workshops.

Outreach Summary					
ltem	Date sent or published	Details	Number of recipients		
Press Advisory					
Email	October 14, 2015	Email to housing advocates, General Plan Update mailchimp subscribers, and City of Fresno board and commission members announcing Housing Element Update process and Housing Element Update Workshops. Email included Housing Element Update Flyer for schools (see below) in English, Spanish and Hmong.	525 email addresses		
Webpage Established	October 15, 2015	Website established with Housing Element Update summary and process, with workshop agenda and schedule in English, Spanish and Hmong. Webpage: www.fresno.gov/housingelement			
Email	October 20, 26, and 30, 2015	Email reminder for Housing Element Update Workshops	525 email addresses		
Flyer	October 15 – 30	Housing Element Update Flyer with Workshop Schedule was sent to all students at schools where workshops were held. Flyer in English, Spanish and Hmong	8,675 flyers delivered to students		
Fresno Bee Display Ad	Monday, October 19 th , 2015	General Fresno Bee display ad announcing the Housing Element Update process, with a phone number to call, a website and email address to obtain more information. In English, Spanish and Hmong	Total Fresno Bee Circulation weekdays is 98,000		
Fresno Bee Display Ad	Sunday, October 25, 2015	Fresno Bee Display ad announcing the Housing Element Update process, with workshop schedule and the phone number, website and email contacts above. In English, Spanish and Hmong.	Total Fresno Bee circulation on Sundays is 133,000		

Table 1: Workshop Outreach

Table 2: Workshop Summary

Workshop Summary					
Date	Location	Workshop Description	Attendance		
October 19, 6:30 p.m.	Cooper Middle School	Held in school cafeteria. Signage posted. Spanish and Hmong translators present. Agenda in English, Spanish and Hmong. Handouts of powerpoints made available in English, Spanish and Hmong.	2		
October 20, 6:30 p.m.	Teague Elementary School	Same as above	6		
October 21, 6:30 p.m.	Center for New Americans	Held in meeting room. Signage posted. Spanish and Hmong translators present. Agenda in English, Spanish and Hmong. Handouts of powerpoints made available in English, Spanish and Hmong.	5		
October 26, 6:30 p.m.	Duncan Polytechnic High School	Held in school cafeteria. Signage posted. Spanish and Hmong translators present. Agenda in English, Spanish and Hmong. Handouts of powerpoints made available in English, Spanish and Hmong.	6		
October 27, 6:30 p.m.	Ahwahnee Middle School	Same as above	3		
October 28, 6:30 p.m.	Mayfair Elementary School	Same as above	4		
October 29, 6:30 p.m.	Figarden Elementary School	Same as above	5		
November 2, 6:30 p.m.	Edison High School	Same as above	16		
November 3, 6:30 p.m.	Fancher Creek Elementary School	Same as above	10		

Workshop Comment Summary:

Approximately 140 comments and questions were received at the workshops. The comments can be summarized into the following major concerns:

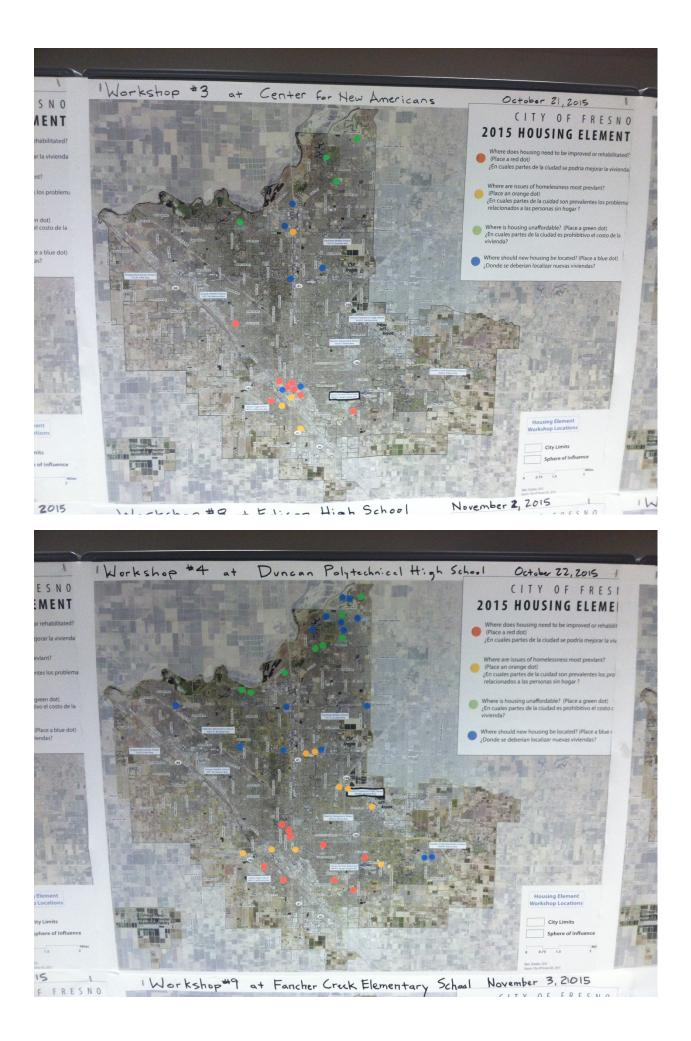
- 1. Need more diverse housing types in closer proximity to one another. Need more "high end" housing in some neighborhoods and need more modest/affordable housing in other neighborhoods. Need more choices in all neighborhoods.
- 2. Need more resources focused on older neighborhoods: abandoned homes and related crime, illegal dumping, poorly maintained rental properties were all mentioned as common issues.
- 3. Homelessness is perceived as a continuing problem that is geographically spreading to all areas of the city.

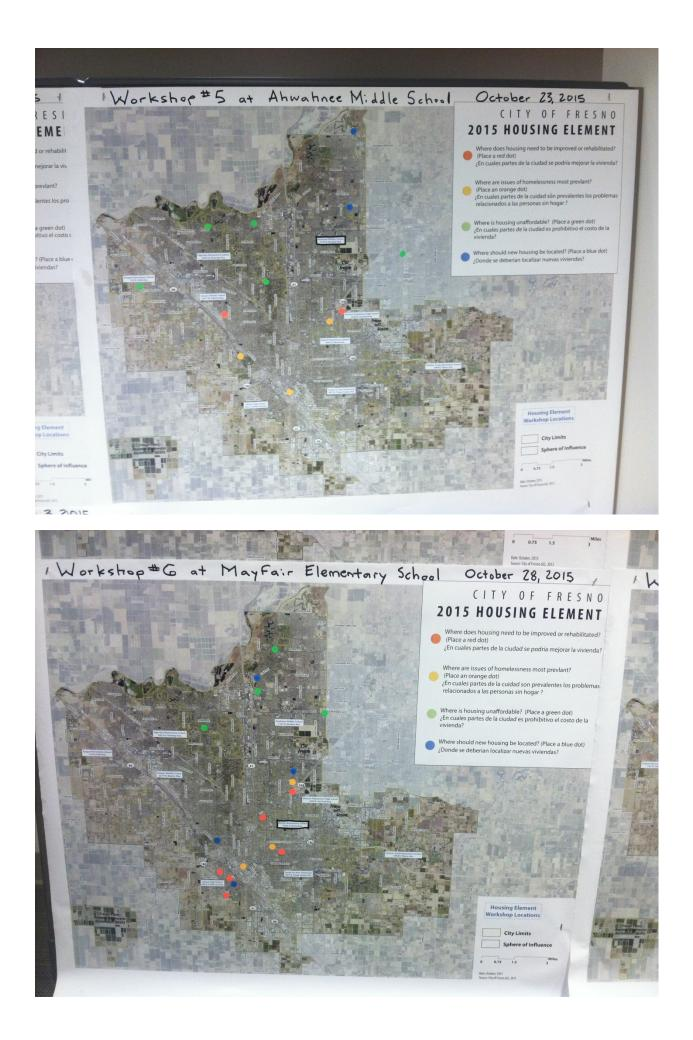
- 4. More affordable housing is needed.
- 5. Housing discrimination can occur when the only option to apply for housing or a related benefit is via computer, since not everyone has access to a computer or is computer literate.

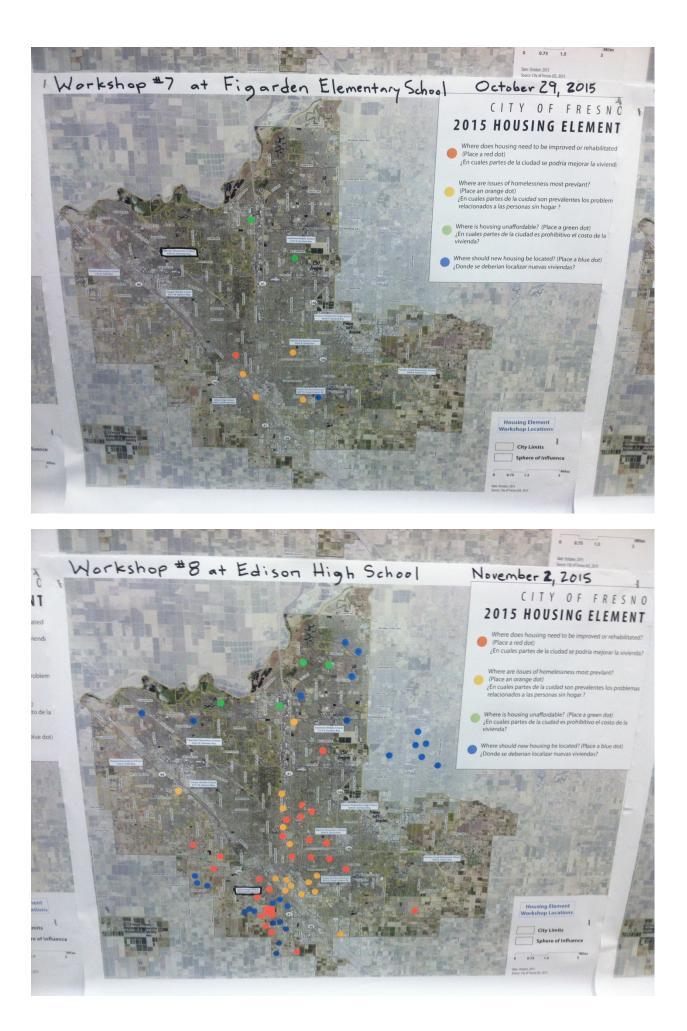
Potential Solutions offered by Workshop Participants

- 1. Adopt a program of inclusionary zoning.
- 2. Provide fee waivers for the development of affordable housing.
- 3. Establish a rental re-inspection program that requires periodic inspections of rental units to ensure compliance with health and safety rules.











Affordability is not the issue. Foreclosures are not an issue. The high end housing market is good. The issue is dilapidated housing. Focus on rehabilitation and fixing blighted housing in inner city neighborhoods.

Granville's Downtown units are slow to fill up. There are not enough amenities in Downtown. Granville has invested for the long term hoping the amenities will eventually come.

West of HWY 99 there has been lots of housing growth of typical starter homes, but then they leave the area.

West of HWY 99, we would like to see more diversity of housing, more affordable housing, and more high end housing. West of HWY 99, there are infrastructure issues.

West of HWY 99, need growth to justify better retail. Need services nearby to make the community walkable and safe.

West of HWY 99, there is a lack of affordable housing and home ownership

West of HWY 99, there is a loss of community pride among owners and renters, the housing is old and dilapidated.

West of HWY 99, liquor stores attract crime, graffiti and increases indigent population.

West of HWY 99, run down hotels being used as housing and apartments owned by slumlords are rundown.

West of HWY 99, foreclosures are not an issue.

West of HWY 99, entire built and partially built homes in subdivisions built 3 to 4 years ago are being left abandoned, occupied by homeless and vandalized.

I am a pastor and our church has extra land that we would like to see affordable housing built and thriving communities grow in this area. On this site we also plan to build a community center with a library and childcare center.

Landlord (JD Homes) hasn't repaired the rental house we live in in 15 years.

Tower needs rehabbing

Homelessness in Tower, along Weber Corridor and along major cross streets. There are more chronic than recent homeless. Agencies: "MAP" - Multi-agency.

People pay too much for housing and it needs repair.

Downtown has more chronic Homeless. HWY City has 400 homeless everyday. There is no agency that takes entire families. City requires 85 foot clearance on property which leaves little room to build anything.

Granville Homes is committed to rehab homes in Downtown, mostly rentals, but there are difficulties related to historic preservation and fire/homeless issues.

Housing Authority wants to build more houses in the north and close to jobs. We have traditionally built in the southern area.

Homelessness - Housing Authority. Do homeless survey. Would say most severe homelessness is Downtown where services are higher.

Housing Choice Voucher - 20,000 on wait list - based on need/lottery.

RDA Funds and Home Funds cut.

Looking at Cap and Trade for Clinton and Blackstone

Density - Development Code - how do things pencil?

Acquisition Rehabs - not happening due to lack of developer interest.

What is CEQA process for Housing Element?

How many acres are available for development in infill vs. growth areas?

Response to Question #3: The City needs to put a list of constraints together to make it easier for developers to build housing whether it be fees, land restrictions, zoning etc...

Response to Question #3: How about eliminating fees in parts of the city that need help the most.

You stated that the Housing Element must be done by the end of April to get done or the City may miss out on grant funding?

According to my calculations, the City would need 900 acres to meet the required affordable housing needs. How long do we have to show we can do this?

Responding to Question #1: Is the new housing affordable or any kind?

Responding to Question #1: Major housing issue in Fresno are the high number of unaffordable housing, blight and run down existing housing, and small amount of owners who own property that drive the value up.

Responding to Question #1: People complain to the City, but nothing gets done.

Responding to Question #3: When people in Fresno pay more than 30% for housing there is fewer affordable housing than the demand.

Responding to Question #3: Over production of Moderate to Above Moderate Housing in Fresno.

Responding to Question #3: Many cities are using inclusionary housing so that people with low-incomes can live in places like Copper River.

Responding to Question #3: Developers get substantial benefit when the City allows them to develop so the City needs to make demands of developers to get affordable housing.

Responding to Question #3: I'd support a fee waiver (as suggested by Jeff Roberts) for truly affordable housing with in the City Limits.

Responding to Question #3: I think a list of constraints is good (as suggested by Jeff Roberts). Keep them realistic. We want to make sure developers can contribute.

Responding to Question #1: No one enforcing blighted housing.

Responding to Question #2: Discrimination is on the technology side. Need to have applications for people to get that is not on-line, because many people in need of affordable housing do not have computers or internet access.

Responding to Question #2: The wait is too long to get into affordable housing...could be 10 years.

Responding to Question #4: Who can help with affordable housing programs?

How many years of housing does the City need to demonstrate? In the SOI or City Limits?

How many of the 20,000 homes from last time got built?

Will you amend policies in the General Plan? Would this happen as part of the CEQA process?

Hypothetically you may need to do a GP Amendment to make everything jive.

Responding to Question #3: Governmental constraints such as the Development Code can make doing business harder. We are working with the City to figure out how to streamline better, but the added requirements become expenses that get passed onto the homeowner. All the amenities and programs that the City likes are not affordable.

Who owns the houses the City is providing?

The State decides what type of housing?

The public adoption hearing is for what?

How long has the Housing Element adoption process been around?

Is the County mandated to do a Housing Element as well?

Is this workshop going to be held in the north part of town?

How can the purple be made available for housing?

Responding to Question #3: You can only be made aware if you are here.

Responding to Question #4: We need multi-generational homes. Different ethnic groups really want this.

Are there housing subsidies available from the State for the City other than Section 8?

Are you dialoguing with Fresno County to deal with housing projections in SOI? How is the City interacting in this role?

Joe Manicozzi spoke twice in Fresno about mixed-use as a very good thing that increases the value of the property per acre...the tax revenue generated. Changing the way we live then we can do more things. Wal-Mart's and sprawl are not good compared to higher density and mixed-use. There are cities that many people are not reliant on a car, but we need density to have that here.

Responding to Question #1: Purple areas are along corridors and adjacent to businesses and the lower rents are in the southwestern part of the city. It would make for more diversity if a mix of style and affordability was throughout the city. Responding to Question #2: Indirectly in size and style of housing for example in North vs. South. Related to income difference in city.

Responding to Question #3: Jobs...types of jobs (low salary base) make difficult for people to buy.

Responding to Question #4: City has built in particular direction and not thought about mixed-use or condos or tiny houses. Should allow and plan for making smaller homes.

What survey was used to determine that 6% of housing units are in need of rehabilitation?

Could you explain the Housing Element process slide regarding Revising Housing Policies and Programs and Prepare Draft Element by giving examples?

Responding to Question #1: Affordable housing needs to be spread throughout the city. Existing housing is unsafe and unhealthy and therefor inhumane. Abandoned homes are being addressed in the city, but not the inhabited existing housing that is unsafe and unhealthy to live in. Tenants feel neither safe nor empowered to seek support from the City. Other cities have put in place routine inspections and the City of Fresno should do the same.

Responding to Question #4: Improve Code Enforcement by creating an inspection program for existing housing. City should consider imposing fees and fines to protect our housing and renters.

Can you explain or show what 20 units to the acre and 30 units to the acre looks like.

State law provisions at Health & Safety Code Sections 17021.5 and 17021.6 respectively require jurisdictions to allow farmworker housing for 6 or fewer persons by right in residential districts and to allow farmworker housing of up to 36 beds or 12 dwelling units as an agricultural use where ag is allowed is this provision addressed in your Citywide Development Code?

Responding to Question #1: Lack of housing for large families. There is overcrowding. Consolidation Plan says 30% where the slide in your presentation says 10%...consider coordinating

Responding to Question #1: There is a need for affordable housing spread throughout the city. Invest in existing neighborhoods. Fix deficit of parks.

Responding to Question #1: There is a provision in the Housing Element that is supposed to address certain aspects for the homeless.

Responding to Question #4: There should be a program for the City to use grant funding to spread housing opportunities including mixed-use throughout the City.

In her neighborhood there is a need for parks. The streets are not safe for their kids to play in. It is because there are no parks that people are hoping school fences and vandalizing. When are the schools going to open for use as park space? In her rental agreement she cannot have pets, but her neighbors have pets and they let them wonder the streets. This isn't

safe for our kids. What can be done about this?

Responding to Question #1: I'd like to see better quality affordable housing where I live. It would be a disruption for me and my family to move (i.e. school and friends). A lot of my friends and neighbors feel the same way. They work in ag and don't feel they are entitled to give their opinion.

Responding to Question #1: There are vacant units in my apartment where homeless people break into and they use the water. I don't like the homeless issue in my apartment complex.

There needs to be an equal allocation of resources. There are problems with our neighborhoods. These problems communicate to residents that they have no value. For example, I picked up syringes within 20 feet of a tot lot at Radio Park (First and Clinton). Inside the public restroom (port a potty) there was graffiti, pornographic material and a shopping cart. A father playing with his kids in the park had to take his son in there to use the restroom. We need to hit these problems with clean-up crews. Moving forward we need to decide if we are going to maintain the existing parks.

What does rehabilitation mean?

Does the GP have enough density to accommodate RHNA?

How well has the City met it's former Housing Element? Number of affordable housing units?

Inclusionary Housing - can you explain this?

Are there City policies in the General Plan to meet these goals? In a housing element document, are there policies? i.e. -"inclusionary housing shall be required," etc.

At District 2 meeting, the Councilmember, Police Dept., DPU, and Bruce Rudd addressed the topic homelessness. It's not illegal. It's a law enforcement problem. City asks people to not give out money. Majority are not homeless. That's vagrancy. A lifestyle, but homelessness is a condition. They have services. They get everything free. Vagrants make money. Recycling center equals more burglaries and car thefts, but the State mandates recycling centers. Homeless are concentrated on major transportation corridors. Police creating new positions, checking recycling centers, people stealing from blue bins. Agree with same, but there are homeless living in river bottom who have no place. Restorative Justice in San Jose and Santa

Barbara with Housing Program. Look into where they got there funding. Coupled with criminal justice. Must attend programs and adhere to rules.

Salt Lake City almost completely solved their issue of homelessness. They targeted the right people. Inclusionary Housing allows some people in the neighborhoods, but also raises prices for everyone else. Be cautionary with it.

Too much density in apartments - Church and Jensen too many kids and not enough open space - well designed. Individual back yards better.

Need to plan for future generations

Decline in jobs so children leave

Problem with absentee landlords and overcrowded housing

Why is California BRT the last phase of the line to go in when SW Fresno needs it.

Does this apply to our area or citywide? In District 3 there is a lot of property that hasn't been occupied. Are there particular areas that you plan to do this housing?

Is this meeting a spinoff of the meetings that have been occurring at Gaston Middle School?

How was this meeting advertised?

Did your advertising follow the H.U.D. Guidelines? I have the H.U.D. Guidelines here and it tells you about the notice of the public hearings. Publishing small print notices a few days before the hearing does not constitute adequate notice. You didn't follow the guidelines.

In regards to the SWSP Steering Committee, why wasn't there any community meetings for this Committee? We didn't know about the Steering Committee until we went to the meeting. How did you come up with the Steering Committee and the community wasn't involved with that?

Does the Housing Element go into the General Plan with the SWSP? Why is it that you're trying to separate it? If you passed it already how is that you are having community meetings on something you've passed already?

Was the 57% of the households that need to be built in the City of Fresno is that based on the income of a particular area of the City or for the whole city.

How are the RHNA numbers determined?

Are all the cities represented on the RHNA chart in Fresno County?

How many people are assumed to live in a housing unit?

When you speak of 20 or 30 du/acre are you talking about apartments?

Revised housing policies will there be time to provide input because I know with the housing subcommittee for the SWSP we are saying no more shotgun houses. Is that something that can still be an input so we can make that a policy?

What is the last day for public comment?

In the email you sent out for this meeting their was a link for public comment. Would you say that this is the most effective way to make sure our comments are registered in writing?

I asked two weeks ago about the consultant that was hired. I know it is someone from out of town. Can I ask when they were hired? The reason I'm asking is because it looks like the City is in a bit of a pickle to get this thing done on time so as not to do this every 4 years rather than every 8 years. My concern is that no one in the room or anyone at the meetings has seen any type of draft and you said tonight that your not going to have meetings to look at the draft. The problem is that it's difficult for the public to comment when you're limited to 3 minutes at the podium on a 500 page document. Since I don't know what the Housing Element is going to look like it's really hard for me to give you input that means anything until we see what your ideas are. So I'll ask again, when did they get hired? Very recently?

So in terms of constraints for providing housing, you can't do anything about environmental or market, but you can do something about the governmental issues. The City Development Department is planning to rezone the entire city so during this process you should consider prezoning all the land that is in the SOI to make it easier, cheaper and faster to develop. Removing impediments is one of you're charges.

There are numerous code issues that the Code Update is going through right now that are going to make it tougher to develop. I think some of those things need to be eased to make it faster and easier to develop

Another obvious issue is fees. The City charges a lot of money for fees (i.e. entitlement, processing, and use fees) you should be looking hard at that and ask yourself whether it is an impediment or an improvement?

What is the purpose of the consultant?

Will the Housing Element include a plan for homelessness?

If the Housing Element was part of the General Plan that got passed last year why are you coming to the community like this is something new when it's not?

All of these bungalow houses, shotgun houses and everything that your talking about you started building the stuff Downtown already. That was passed way before last year. Why is it that you keep running to this neighborhood after you've done everything, you passed everything. You're tricking the community into thinking that we have an input when we don't.

We get 3 minutes at City Hall and you got a consultant that you took our money. This is our HUD money. We are interested in our community and you should know that. You guys come in here tearing up stuff, pulling up stuff and leaving it and then tell us this is what we are going to do. So we're tired of it. So when you come to our community you are suppose to ask just like someone coming to your house. There's no way we are going to come to your house and tell you what we are going to do in your house. You wouldn't stand for it, but you guys keep doing that to us year, after year, after year and then you wonder why there aren't many people here tonight. It's because they're tired of it. You take up hours of our time and then want to set us up with a devilish map, write something on it, and what do you do with it, nothing, because you guys already have your plan. You passed it already. So how is it that you already passed this stuff last year and now you want to bring it to our community and ask us for input on something you've already passed. Now you're talking about a draft. You already had a draft of your 2035 General Plan which includes what your talking about.

When talking about building more affordable housing the 30% will be achieved through higher density by private market. Is there any other methods or strategies that the City is thinking or encouraging for other players to do the affordable housing? On one side we have the Housing Authority for affordable housing and the private market for market rate housing are there any public/private partnership between any private developers and public entities like the Housing Authority to provide more housing?

Is the City coordinating their efforts with the County and other surrounding communities. You mentioned that the County is working on their Housing Element at this time. The City's General Plan is seeking higher densities in it's SOI and if the County isn't on board with that. Will their be a problem getting the higher density planned?

I live in an increasingly blighted area of Fresno

Does the Housing Element address environmental concerns such as air quality and scarcity of water. It seems that the farther out we grow the more these two issues are impacted.

Beyond the Elm Corridor has the City identified other Brownfield Areas that have poor zoning or environmental hazards that are not good for single family and multi-family housing?

If a Brownfield can't be used for housing what are some of the things it can be used for?

Do you have any housing programed in SEGA in the life of this Housing Element?

Will priority be given to infill verses new housing development or will it be based on the need or what the City decides is the need for housing? We have so many vacant lots in older neighborhoods that contribute to blight, because no one wants to live there or live next to a vacant lot. If the community decides that they want more infill housing to reflect existing housing so a new home doesn't look like a sore thumb and so a giant low income multi-family project isn't built next to a single family home. Should this be something we make as a policy?

Do you know why Jenson Avenue, a major transit route, was left out of the General Plan?

What is the purpose of identifying where housing is unaffordable? What will that accomplish for this particular group? Responding to Question #1: There are so many houses that are messed up

Responding to Question #1: There are houses with people in them that are blighted though they look abandoned. Renters don't take care of properties they rent

Responding to Question #1: Liquor stores attract these bad people.

Responding to Question #1: I'm tired of having to clean up my rentals that the homeless people brake into and damage Responding to Question #1: There are a lot of homeless people along Fancher Creek

Responding to Question #3: Market for low income housing that's all they can afford. Owners take advantage of that and don't take care of their rentals. They are unsafe and unhealthy. Renters don't speak up, because they are afraid to lose the housing. Solution could be Code Enforcement, neighborhood groups, renters and other land owners to come together and put pressure on the bad landowners.

Responding to Question #3: Code Enforcement is important to keep housing safe. They need to respond to calls. It helped a lot on his street when he called his councilmember. Community needs to organize. Important to equally spread out affordable housing throughout the City.

Responding to Question #3: I've worked hard in the last years to clean up neighborhoods. I have asked for years that the City clean up neighborhoods near recycling centers like at McKinley and Orange. Thanks to those carts my neighborhood looks like trash. I want Sal Quintero to visit. I have conducting community meeting at my house on this issue. We've cleaned up alleys behind out homes. Sad to see kids playing with trash and vagrancy in alleys and streets. Council member and assistant don't return my calls now. We have to work hard as representatives as well.

Responding to Question #3: Put program in Housing Element for educating public officials about why affordable housing is important.

Responding to Question #3: We have recycling facility by my house too. Loy of abandoned homes too. We need someone to be sent to build up those neighborhoods. We want environment for our kids void of drugs. We need community center like Mesqueda Center where parents can take classes to better their lives and for kids to play safely. We are people who deserve to live in dignity just as folks who live in the northern part of town. We don't want homeless in our part of town. We notice that there is no problem with homeless in the north.

Responding to Question #3: There is homelessness in the north, but it is worse in the south. I live in the Sunnyside area. Homeless going through garbage of businesses making it unsafe for business owners.

Responding to Question #3: As we plan new communities whether north, west, east or south it is important to plan with mixed-income in mind. Mix so we have healthier communities all around Fresno.

Must include inclusionary housing requirement in City development approval process. Housing Element policy.

Good job dealing with hostile people who do not understand the process. Unfortunately I am the almost 50% of the need but the "above moderates" which are left behind.

Sophia Pagoulatos

From:	Marilyn Borelli <fleaforjustice@gmail.com></fleaforjustice@gmail.com>
Sent:	Wednesday, January 13, 2016 11:28 AM
To:	HousingElement
Subject:	Re: Housing Element Public Review Draft Available - Comments
Follow Up Flag:	Follow up
Flag Status:	Flagged

Actually, had to use Google drive and save file to open....After reviewing, however, not any thing in Housing Element that speaks to Housing Discrimination as a barrier to housing choice of Fresno residents. There is mention of our organization--but the City is not using the data in terms of equitable neighborhood/housing planning. Please note that pretty much all low income/subsidized housing is developed in low-income, minority neighborhoods. Fresno needs to examine how such planning coincides with HUD's new AFFH rule. The Housing Element should not be about how hard it is for these developer's to develop with all these zoning and land-use rules! It should be about the ability of all Fresno residents--regardless of race, color, national origin, religion, gender, disability, family status, source-of-income et al--to live in decent housing in the neighborhood of their choice. Deep in the heart of northeast Fresno neighborhoods, you would be hard-pressed to find a Seven-11, but in 93705, 93701-02-03-25-27-22, not only can you find mini-marts and gas stations, but Payday lenders by the gross. What rarefied atmospheres must exist in these predominately white neighborhoods... Also, the Housing Element absolutely excludes design and construction provisions mandated under the Fair Housing Act for any multi-unit complexes with first occupancy after March 21 of 1991. These design accessibility requirements apply to such housing units (unless otherwise exempted--such as pretty much all "loft" townhouse multi-unit developments by Granville/Assemi downtown; Mr. Assemi should be obliged to develop ACCESSIBLE housing, for a change). ADA is about public access (outside the front door and off property), whereas FHA design and construction is applicable (and the law) to all multi-unit housing from 1991 on forward. One of the City's HOME fund recipients, Arbor Court Apartments--a HUD 811, no less, was sued by us on behalf of their disabled residents for violations of FHA (their first occupancy was in January of 2010!) and had to retrofit certain common areas on the property-just one of many examples that our office seeks to remedy. Once gain--review the new AFFH rule.

On Wed, Jan 13, 2016 at 10:23 AM, HousingElement <<u>HousingElement@fresno.gov</u>> wrote:

Hello Marilyn:

Did you try control/clicking on the link? That's usually the trick.

If not, try this: <u>http://www.fresno.gov/Government/DepartmentDirectory/DARM/AdvancedPlanning/HousingElement.htm</u>

If that doesn't work, I'll email you a pdf of the draft!

Sophia Pagoulatos

From:	John Cinatl <j.f.cinatl@sbcglobal.net></j.f.cinatl@sbcglobal.net>				
Sent:	Wednesday, January 13, 2016 2:26 PM				
To:	HousingElement				
Cc:	Nick Paladino; Ed Smith; Anthony Molina, MD; Pedro (D6 Bikes) Ramirez; Lori Cherry; Dennis Ball				
Subject:	Comments on Housing Element				
Follow Up Flag:	Follow up				
Flag Status:	Flagged				

Greeting Fellow Planners

I did a quick search via the "fine" command in Adobe Reader and did not find the word "bicycle", "bike" or "bike rack(s)" in the two downloadable housing element files.

At minimum I suggest you add a bicycle parking element to your multi-family discussion so that folks have a place to park their bicycles if they live in the units or visit someone living in one of the units.

Also a discussion in regard to bike "storage" in multi-family units would be appropriate.

Further, if you include such an element I suggest you make reference to the Association of Pedestrian and Bicycle Professionals (aka - APBP at <u>www.apbp.org</u>) an professional organization that has developed an extensive bicycle parking guide regarding. That guide details the appropriate place to place racks (not in the alley next to the dumpsters), the appropriate type of rack (never the useless "wave" racks), the proper spacing between racks, the proper type of lockers, proper types of shelters etc., etc.

Hope to see these elements added to your final version.

Gotta run. Keep up the good work

John Cinatl, MCRP Caltrans - District 6 Bicycle Coordinator - Retired Clovis, CA

Jeffrey Roberts

From: Sent: To: Cc: Subject: Jeffrey Roberts Tuesday, January 19, 2016 2:21 PM Sophia Pagoulatos Jeffrey Roberts; Jennifer Clark Re: 2015 Housing Element:

Thanks very much.

Sent from my iPhone

On Jan 19, 2016, at 2:02 PM, Sophia Pagoulatos <<u>Sophia.Pagoulatos@fresno.gov</u>> wrote:

Thanks Jeff. We will respond. Not sure what format yet.

From: Jeffrey Roberts [mailto:JRoberts@gvhomes.com] Sent: Tuesday, January 19, 2016 12:42 PM To: Sophia Pagoulatos Cc: Jennifer Clark Subject: 2015 Housing Element:

Sophia,

Thanks for your presentation today on the Draft Housing Element. As you are aware, I have attended multiple workshops and meetings on this topic. We are very interested in the wording of this document and will be following its progress to adoption by the City Council. I have been reading through the Draft Document text and have several questions that you may be able to answer:

1. On page 4.3, at the bottom of the page, there is a discussion on Annexation. The text states, "There is sufficient annexed and zoned land within the City to accommodate immediate housing needs and the housing needs for this Housing Element planning period."

Question: Does the City state anywhere in the document that there is no need to rezone or annex additional land or is the City proposing to restrict annexations?

2. Also on Page 4.3, in the middle of the page, there is a heading called "Excessive Land Value in Select Areas". The text states that this is an "unmanageable constraint" yet says that "The City is addressing excessive land value and its implications on affordability through the recent General Plan and development Code updates". From reading this text, it sounds as though the City IS trying to manage the value of land.

Question: Please tell me how and where (in the text of the General Plan and Development Code) the words exist that address excessive land value?

3. On page 5-10, there is a reference to the 2008 Housing Element entitled "Program 2.1.18 – Inclusionary and Alternative Housing Policy Programs". It states, "Also, the RDA, as required by California Redevelopment Law, shall utilize mandated inclusionary housing policies to assist in the production of low to moderate income housing units". The column next to this one explains what has happened since 2008 and what will occur during the life of the 2015 Housing Element. The text in this

1

column states, "the RDA source is removed from the 2015 Housing Element. The intent of the program will be folded into a general affordable housing program".

Question: Does the Housing Element contain a program, policy, or requirement for either "Inclusionary" housing or an affordable housing program that does the same thing as an Inclusionary housing policy?

Thanks for your time and help.

Jeffrey T. Roberts

Granville Homes

Passion, Commitment & Innovation Everlasting

1396 W. Herndon Suite 101, Fresno, CA 93711

559.436.0900 / fax 559.436.1659 / cell 559.288.0688

Visit us at www.gvhomes.com to follow us on facebook. and YouTube.!

January 29,2016

RE: LITY OF FRESNO DRAFT ZOIS-2023 HOUSING ELENENT runcelestings for eld / delegad card foundat DEAR MAYOR SWEARENGIN, COUNCILMEMBERS, and PLANNING STAFF INDER DUNISHINDOM CORDER STAFF (MDDM) by nosideats in their backy web Truge Unit WE ARE WRITING AS PARENTS AND RESIDENTS OF FRESHUS TANE ADDAMIS "INELGHBORHOOD TO SUBMIT COMMENTS REGARDING THE CITY OF FRESHOS DRAFT 2015-2023 HOBING ELEMENT. AS ACTIVE MEMBERS OF OK COMMUNITY aND VOLUNTEERS, WE ARE IMPACTED BY = HOTE THE CITY'S SHORTACE OF AFFORDABLE + DAF HOUSING + INTERESTED IN THE CATY' ADODION OF A STRONG HOUSING GLEMENT TO ADPRESS OT. THE AMAL HOUSING SHOUD INCLUDE THE FOLLOWING PROGRAMS 0 and chickenic (1) - THE CETY SHOULD ENHANCE ITS EFFORTS TO INFORM COMMUNITY ABOUT BY AFFORDABLE HOUSING. PLANNING PROCESSES, LIFE THE HOUSING ELEMENT, + RESOURCES AVAILABLE TO RESIDENTS BY (1) PASSING DUT. FLYERS AT RESIDENCES, C2) ATTENDING PARGINT SCHOOL COFFEE HOURS + Other community event 39 POST INFORMATION ABOUT ALL AVAILABLE RESORCES + REQUREMENTS WITH RESPECT TO AFFORDABLE HOUSINE ON A CITY WEB PAGE IN ENCLISH, SPANISH, & OTHER LANGUAGES SPOKEN BY RESIDEN 7.5 62 Expand financing available to halp first-time nome buge

expand financing available to appart home remodeling for old/delapdated themes - Create an inspection + active code enforcement. programs for the ses mountained + rented by residents in their backyards. These units are often inpermitted, in dangerous Conductions, + light on fires, creating a danger to neighbors. Tenants are also offen overcharged to rent mese unit the aty shald ensure t enforce affordable + four rental prices, - An expanded rental assistance program for two-income residents, especially in winter when agriculture, + construction jobs are fearer + chemplayment is higher - Frakedon for indocumented residents: Landlands often averchaigs and amented residents the at shald act to prevent this and also ensue all having programs + resarces are available to undocumented residents for not ast for legal status dur-program to assist residents with the payment assisting for houses that have decreased in value due to the haising market crash to prevent fare dosine as well to assist in paying of having debt to Enforce habitability laws against landlards to address insafe living condehons in 1310 Exect a law to prohibit smoking in rental apartments + other areas where children (ike + pay (including parts)

- Invest in our neighborhood and other low-income neighborhoods to ensure accept to pasic infrastructure, like sidewalks; streetils Nts, and stormwater drainage,

Please contact Ashley Werner at 559-309-2784 and Rosalena Carson at 559 473-5582 to set up a time to discuss these comments in person

Axaceli Bravo Guillermina Lech Maria Elena Suarez Graciela Cortes Josefina V. Maria del Carmen Padrón 612. Enriqueta García Aua Dia Inelda Berrellera Pene Ortigoza

Musich was and an basiled and discarded and	
reighterition is ensues and and the proof	
infainether, like side contents jot and sty	
and signification draining	
Prease conteast Ashies was not as 523. 309. 37 30	
and Resalence cousen of 539 917 - 5332	
to dut exp a trace to divicant made	
comments in persen	



February 5, 2016

Mayor Ashley Swearengin Fresno City Council Jennifer K. Clark, Director, DARM Sophia Pagoulatos, Planning Manager, DARM Fresno City Hall 2600 Fresno Street Fresno, CA 93721

Sent via Email

Re: City of Fresno Public Review Draft 2015-2023 Housing Element

Dear Mayor and City Council Members:

We are writing on behalf of our clients, Familias Addams por un Mejor Futuro, Rosalina Carson, and Rosalba Cardenás (collectively, "Familias Addams"), to provide comments on the City of Fresno's Public Review Draft 2015-2023 Housing Element ("Draft") submitted to the California Department of Housing and Community Development ("HCD") on January 7, 2016. As you know, Familias Addams is an unincorporated association of residents whose mission it is to struggle for improved quality of life and a better future for the residents of the neighborhood surrounding the Jane Addams Elementary School and for the Fresno community in general.

State law requires jurisdictions to adopt a valid housing element to ensure that every community plans for the housing needs of all community members in a timely and efficient manner. This letter addresses certain areas of major concern regarding the City's obligations to re-zone sites in its last planning period and the effect of that failure in the current Draft. We will provide further comprehensive comments regarding the Draft in the very near future.

I. <u>Required Carry-Over Analysis</u>

The Draft does not contain the required carry-over analysis required under Government Code Section 65584.09, which provides that jurisdictions must re-zone any remaining unmet need from the previous planning period within the first year of the new planning period. The City's 2008-2015, as extended, Housing Element ("Housing Element") had a severe shortfall of sites identified to meet the City's Regional Housing Need Allocation ("RHNA"). To remedy that deficiency, the Housing Element includes a program to re-zone 700 acres of vacant land to allow exclusively for multi-family development "by right", including 500 acres of land at a minimum of 20 dwelling units per acre (d/u/a) and 200 acres of land at a minimum of 38 d/u/a by June 30, 2010. The City never implemented Program 2.1.6A and never re-zoned the required 700 acres. Therefore the City did not have an adequate supply of land available and suitable for residential

Fresno City Council Page 2 February 5, 2016

development for all income groups during the 2008-2015 planning period and now is required under Section 65584.09 to re-zone that remaining need within the first year of this planning period.

The Draft asserts that the City adopted a new development code in the previous planning period and therefore is no longer required to implement Program 2.1.6A. The actions taken by the City in the last weeks of the period, however, did not result in the re-zoning of any of the required 700 acres within the last planning period (2008-2015). Draft p.5-6. First, under the best reading of the City's assertion, the sites were not rezoned for multi-family residential land use and made available for development during the last period. Second, the City's new Development Code did not in fact apply the newly identified zoning designations to any City parcels. That requires subsequent action by the City Council to adopt a zoning map that applies the zoning designation to parcels, and that did not occur during the applicable planning period.¹ See Report to City Council dated November 19, 2015, attached. Third, even assuming adopting a new Development Code did in fact re-zone any land, which it does not, the new Development Code did not take effect until January 2016, one month into the new planning period. Government Code Section 65588(f) unequivocally states that the new planning period begins when the new housing element is due - in this case the new planning period began December 31, 2015. Govt. Code Section 65588(f) (1). As such the City's Draft Housing Element does not comply with state law because it does not contain a program to evaluate the City's carry-over obligation despite failing to re-zone sites as required in its 2008-2015 Housing Element.

II. Adequacy of Sites

1. Applicable Zoning

The Draft includes an inventory of available sites that as of yet have not been zoned to permit the residential densities identified to meet the City's RHNA. Although the City may anticipate zoning these parcels, until the zoning is actually completed, many of the sites identified are not actually available at the densities stated in the Appendix B. It is therefore premature to assess whether or not the City actually has identified an adequate inventory of sites available for residential development.

2. Realistic Development Potential of Non-Vacant Sites

If the City does re-zone the identified parcels the City must still engage in several levels of analysis before it can be determined whether the sites fulfill the obligations under Government Code Section 65583.1. For instance, Government Code Section 65583.2(g) requires the City to

¹ "The staff recommendation is limited to the text of the Code, and does not include a new Zoning Map, which will be brought before the Council for consideration at a later date. This is due to Code text not taking effect until 30 days after adoption by the Council. The authority to adopt the new Zoning Map therefore will not be in place until 30 days after adoption. When the new Zoning Map is adopted, the Translation Table in Exhibit F will be used to apply the standards in the Code to properties based on their current zoning designation." Report to City Council dated November 19, 2015, p. 4.

Fresno City Council Page 3 February 5, 2016

analyze whether the non-vacant parcels included in its site inventory have a realistic development potential during this planning period. This required analysis is missing from the Draft.

Any sites re-zoned to meet the shortfall resulting from the City's failure to implement Program 2.1.6A must meet the requirements of Government Code section 65583.2(h) and allow by right development on the sites identified and have a minimum density that will permit at least 16 d/u/a.

3. Development Capacity

The Draft calculates the realistic development capacity on most sites in the land inventory based on the minimum density allowed by the applicable zoning designation, but the land inventory also includes commercial sites which have no minimum density for residential development. pp. 3-4. The Draft states that the realistic development capacity of these sites is 75% of the allowable maximum density but does not provide any analysis to support this calculation, such as recent development patterns on these types of sites.

III. Compliance with Fair Housing and Civil Rights Statutes

The Draft asserts that it will provide funding to assist in the enforcement of fair housing laws, but provides no analysis demonstrating its compliance with its obligation under state and federal civil rights laws to affirmatively further fair housing. Gov. Code §§ 12900, et seq. 65008, et seq.; In order to fulfill this obligation, the City must assess whether its planning and zoning decisions, including its selection of sites identified in its sites inventory, perpetuate racial segregation or creates housing choice for Fresno residents by zoning for multiple housing options in each area of the City.

This is especially critical in Fresno, which has among the highest rates of racially and ethnically concentrated poverty in the region. See San Joaquin Valley Fair Housing & Equity Assessment, p. 29 (Finding that approximately 20% of the City's Hispanic population, 16% of the City's Black population, and 15% of the Asian population live in neighborhoods characterized by racially and ethnically concentrated poverty, compared with 4.5% of the white population). The City's own 2035 General Plan acknowledges that growth patterns favoring higher end housing catering to upper income families in the northern part of the City has exacerbated Fresno's concentrated poverty. pp. 10:11.² The 2015-2023 Housing Element must include analysis, policies, and program actions demonstrating that the Housing for protected classes in Fresno.

IV. <u>Compliance with Public Participation Requirements</u>

State law requires that each jurisdiction must make a diligent effort to achieve public participation of all economic segments of the community in developing its housing element.

² "Growth patterns have...exacerbated the concentration of poverty [in South and West Fresno neighborhoods.] Housing in the northern part of the city caters to upper income families while affordable housing investment has occurred in more distressed neighborhoods."

Fresno City Council Page 4 February 5, 2016

Govt. Code section 65583(c)(8). Here, the City has submitted the Draft to HCD for review during the same time period the City is receiving public comment on the Draft, thereby rendering the public's comment without any impact on the development of the element in direct violation of what the law requires. In our supplemental letter we will further address deficiencies in the City's public participation process and provide recommendations to help the City make the public process meaningful as the law intends.

* * * * *

We hope that our input will assist the City's efforts to develop a 2015-2023 Housing Element that expands housing opportunity for all resident in compliance with applicable state and federal law. As indicated in this letter above, we will be submitting additional detailed comments, including input regarding the Draft Housing Element's programs and fair housing analysis in a subsequent letter.

Sincerely,

dwemer

Ashley Werner, Esq. Leadership Counsel for Justice and Accountability

cc: Doug Sloan, City Attorney Paul McDougall, California Department of Housing & Community Development

Sophia Pagoulatos

From:	Shannon Mulhall
Sent:	Tuesday, February 16, 2016 3:38 PM
То:	Sophia Pagoulatos
Subject:	Housing Element Comments

Sophia,

I'm following up with an informal list of some of the comments that were brought up during the DAC meeting, and integrating a few of my own comments. I'll send you the minutes once I complete them. I'm assuming that it will be useful if I add more detail discussion points in those minutes rather than just "presented."

Respectful language is one of the hardest bits to stay in front of – I find the same issues when I'm updating my own policy documents. Oh the joys of dynamic language!

- Person-First Language
 - "People/Individuals/Persons with disabilities" (People or individuals can be used interchangeably) rather than disabled people
 - "Households *that included* individuals with disabilities" rather than "households *supporting* disabled persons" (a subtle distinction, yet the former does not embed the assumption that a person with a disability is unable to support themselves)
 - "Older adults" or "seniors/senior citizens" rather than "elderly"
 - "Intellectual or Developmental Disability" or "persons with developmental disabilities" rather than "Mental Retardation" "developmentally disabled persons"
 - page 2-13 has an outdated citation of Section 4513 check for updated code that removes mental retardation
- Developmental Disabilities section connect with Central Valley Regional Center (CVRC) directly for additional comments
 - Developmental Centers. Currently there are only three and they are in the process of closing. This means no new CVRC going to the centers and more people coming from the centers to be housed in the community.
 - Numbers and stats for local and statewide number of individual with disabilities CVRC can provide current and direct data
 - CVRC is in the process of approving several new kinds of housing and supportive living licensing options for their vendors and clients, which may impact the Housing Element and/or have zoning implications
 - Residential care facilities (page 4-20) number of allowable beds/individuals served has reduced from 6 to 4. Check with CVRC on the specifics for Limited versus General care facilities.
- Resources on page 2-15
 - CIL Fresno changed its name to Resources for Independence, Central Valley (RICV)
 - Add Deaf and Hard of Hearing Service Center, Inc. (DHHSC) and Exceptional Parents Unlimited (EPU)
- Questions were posed as to the requirements for how to build (inclusionary zoning) and the annual reporting. There was not an overt suggestion that inclusionary zoning be considered by the city, however some might say that it was insinuated
- Program 1 How exactly does this program encourage development of housing for persons with disabilities? Suggested that local disability consultants be utilized more frequently on the developer teams to advise on needs for people with disabilities and older adults
- Program 5 covers Special Needs Housing and calls out that it includes people with disabilities in its intro, but there are no bullet points addressing how people with disabilities or universal design will be addressed or implemented
- Program 10 suggested development incentives for universal design and accessible housing

My own notes:

- Let's take a look at updating Program 15. On 2/25 our updated ADA Plan for the Right of Way will be going before council, which could be integrated in this section. The term "wheelchair ramp" should be replaced with "curb ramp." The ADA Advisory Council should be replaced with the Disability Advisory Commission (have the consultant double-check the whole doc for this – the ADAAC was dissolved in 2008 and replaced with DAC).
- Should Objective H-5 include "disability" in the heading?
- I applaud the inclusion of the section on "Access to Mobility Options." This is a frequent complaint I and FAX both receive in regards to the areas that have developed on the fringe of the city. I notice the use of "should" in this section... are the specific regulations or policies, or is this only a best practice suggestion?
- I'm noticing various programs for senior housing. I wonder if it might be effective for the long term to
 encourage more universal design in development so that people can age in place. This could, over the long term,
 reduce some of the need for specialized homes for when older adults can no longer use their home for
 accessibility reasons. I see a benefit to building low-income senior communities, yet at the same time I also
 frequently hear of seniors who have to leave their home because it is no longer accessible (whether this occurs
 gradually from a reduction in mobility or due to a sudden illness/injury).
- Along the same lines as above, I regularly get calls from individuals who experience a sudden disability and find that they need to make costly adaptations to their home or try to move (also a challenge on a fixed income). They frequently ask if the city has a program that provides individual grants that would support the adaptation of an existing home. Something like this might be a program worth exploring. (I know of one nonprofit that does renovations for low-income individuals who are suddenly disabled, but it greatly depends on donations)

I hope this isn't overwhelming! Let me know if you have any questions.

Shannon M. Mulhall, NIC, ACTCP Certified Americans with Disabilities Act Coordinator Council Liaison to Public Works Department City of Fresno 2600 Fresno Street, Rm 4011 Fresno, CA 93721 559-621-8716 All emails are saved on a public server and may be eligible for public disclosure, except for protected and privileged communication.

AZIPC	0-14	15-22	23-54	55-64	65+
93650	14	8	8	2	0
93701	42	12	38	2	0
93702	177	59	142	10	7
93703	120	58	80	9	4
93704	84	22	53	11	4
93705	144	59	109	11	1
93706	106	41	88	3	5
93710	84	55	104	20	11
93711	78	16	72	17	7
93721	12	1	20	2	6
93722	309	133	242	36	17
93724	1	0	0	0	0
93725	81	39	61	8	4
93726	132	43	162	13	7
93727	288	87	204	24	17
93728	51	. 15	30	4	5
93792	1	. 0	0	0	0
	1724	648	1413	172	95

93724 No clients 93729 No Clients

e.



February 26, 2016

Mayor Ashley Swearengin Fresno City Council Fresno City Hall 2600 Fresno Street, Rm 2097 Fresno, CA 93721

Sent via Email

Re: City of Fresno Public Review Draft 2015-2023 Housing Element Supplemental Comments Submitted on Behalf of *Familias Addams por un Mejor Futuro*

Dear Mayor and City Council Members:

We are writing on behalf of our clients, Familias Addams por un Mejor Futuro, Rosalina Carson, and Rosalba Cardenás (collectively, "Familias Addams"), to provide comments on the City of Fresno's ("City") Public Review Draft 2015-2023 Housing Element ("Draft") submitted to the California Department of Housing and Community Development ("HCD") on January 7, 2016. These comments supplement the comments we previously submitted on behalf of Familias Addams with respect to the Draft on February 4, 2016 and will assist the City in developing a Final Housing Element that expands housing opportunities for all Fresno residents in accordance with the aims and requirements of State Housing Element Law.

Familias Addams is comprised of residents of the Jane Addams neighborhood in the City and/or County of Fresno who are impacted by the lack of affordable housing in Fresno. Leadership Counsel for Justice and Accountability works collaboratively with Familias Addams as well as other residents from other low-income neighborhoods in Southeast and Southwest Fresno to identify and seek solutions to their housing and community development needs. We are thus uniquely positioned to provide comments to the City on its Draft Housing element.

1. <u>Adequacy of Sites Identified in the Sites Inventory</u>

The housing element shall contain an "inventory of land suitable for residential development, including vacant sites and sites having potential for redevelopment, and an analysis of the relationship of zoning and public facilities and services to these sites." Gov. Code § 65583(a)(3).

Mayor Ashley Swearengin, City Council, & DARM Page 2 February 26, 2016 In addition to the comments provided in our February 5th letter, we provide the comments below regarding the failure of the sites inventory and associated analysis included in the Draft to satisfy the standard set by Government Code Section 65583(a)(3).

a. Failure to Demonstrate Feasibility of Development of Sites

HCD's Building Blocks states that the identification of the size of parcels included in the inventory is "important as parcel size can be a key factor in determining development viability, capacity, and affordability." It further states that, "The element should include an analysis demonstrating that the estimate of the number of units projected on small sites, is realistic or feasible. The analysis should consider development." "To utilize small sites as well as policies or incentives to facilitate such development." "To utilize small sites to accommodate the jurisdiction's share of the regional housing need for lower-income households, the element must consider the impact of constraints associated with small lots development on the ability of a developer to produce housing affordable to lower-income households."

Here, the Draft's Sites Inventory contained in Table B-1 contains hundreds of small sites, many less than one acre in size, which it indicates are suitable for lower-income housing with no analysis or explanation demonstrating the feasibility of such development. The Final Housing Element must include an analysis demonstrating that lower-income housing development is in fact feasible on the small sites contained in the inventory, including if appropriate through the incorporation of a parcel assemblage program. If the City cannot so demonstrate, the City must remove those sites from the inventory.

The City must also assess the feasibility of housing development on large sites identified in the Draft. While the Draft identifies several parcels that are 20 acres or more, there are no corresponding programs to facilitate site development, including, but not limited to the programs to secure adequate infrastructure and services at the sites and ensuring access to amenities and transit consistent with affordable housing funding programs. Similarly, the City must analyze the availability of funding programs for all site development but in particular large developments for which 9% tax credits may not be available.

In summary, the City must assess the feasibility of developing sites identified in the Housing Element holistically, in the context of governmental, environmental, infrastructure related, and financial constraints. The Draft's analysis is incomplete.

Mayor Ashley Swearengin, City Council, & DARM Page 3 February 26, 2016

b. Failure to Account for Substantial Residential Downzoning in 2008 Housing Element Planning Period

The Draft includes no reference to or analysis of the substantial rezoning of residentialzoned properties to lower density residential and non-residential zone districts throughout the 2008 Housing Element Planning Period – including sites contained in the 2008 Housing Element Sites Inventory -- in order to facilitate approval of single-family residential subdivision and commercial development projects. The Final Housing Element must identify these down-zonings and their impact on the availability of the sites contained in the City's 2008 Housing Element Sites Inventory for development at the specified densities. The City must incorporate the reduced densities into a carry-over analysis in the Final Housing Element which calculates the acreage of sites the City must make available at appropriate densities following adoption of the 2015 Housing Element as a result of the City's failure to make those sites available during the 2008 Housing Element planning period. This increased carry-over – due to the downzoning of sites – must be added to the City's total mandated carry-over sites due to its failure to rezone 700 acres as discussed in our correspondence of February 4, 1016.

c. Failure to Demonstrate Compliance with Fair Housing and Civil Rights Laws With Respect to Site Location

Fair Housing and Civil Rights laws prohibit the City from taking actions that result in or contribute to the concentration of housing affordable to low-income populations in areas characterized by racially and/or ethnically concentrated poverty (RCAP/ECAP areas) or the imposition of a disproportionate adverse impact on protected classes. Gov. Code §§ 11135, 12900, et seq. 65008, et seq; 42 U.S.C. §§ 2000d, 3601, et seq. As discussed in our February 4th Letter, the Draft provides no analysis demonstrating distribution of sites by income category in a manner that complies with fair housing and civil rights laws or even any information that would allow the public to assess the City's compliance in this regard. The Draft's Sites Inventory Map does not identify the density or income category associated with the sites included therein. 3-11. The documented existence and persistence of RCAP/ECAP neighborhoods in Fresno, predominately located in Southeast, Southwest, and Central Fresno, reinforces the City's duty to provide information and analysis demonstrating the its compliance with fair housing and civil rights laws in the selection of sites for affordable housing.

In addition, as we have advised the City in previous written and oral comments, industrial zoned sites in Fresno are disproportionately concentrated in and around low-income neighborhoods of color in South Fresno, including but not limited to West Fresno, Calwa, the Jane Addams Elementary School neighborhood, and areas in Southeast Fresno. The

Mayor Ashley Swearengin, City Council, & DARM Page 4 February 26, 2016 siting of industrial sites in residential communities res

siting of industrial sites in residential communities results in negative impacts on neighborhood quality and resident health and, accordingly, results in disproportionate impacts on protected classes. Negative impacts include but are not limited to the release of toxic air contaminants, diesel emissions, pedestrian and cyclist safety hazards, and sound associated with truck traffic generated by industrial facilities and warehouses, noxious odors, aesthetic incongruities, and the reduction in available land for housing and needed amenities such as parks, open space, grocery stores, and retail outlets.

The City should include a program in the Final Housing Element to rezone industrial land located in proximity to and in conflict with residential neighborhoods to residential and mixed use zone districts at appropriate densities to meet the City's need for affordable housing for all economic segments of the population as well as other zone districts that create opportunity to allow development of needed services and amenities.

2. <u>The City Has Not Satisfied its Duty to Make a Diligent Effort to Achieve the</u> <u>Participation of All Economic Segments of the Community</u>

Government Code § 65583(c)(8) requires local governments to make a diligent efforts to achieve public participation of all economic segments of the community in the development of the housing element and to describe these efforts in the housing element. The California Department of Housing and Community Development (HCD)'s "Building Blocks for Effective Housing Elements"¹ ("Building Blocks") elaborates on this requirement. As explained below, the City has yet to satisfy the public participation requirement established by Government Code Section 65583.

a. The City Failed to Make a Diligent Effort to Achieve Participation of Low-Income Residents and Other Stakeholders

As demonstrated in "Table 2: Workshop Summary" of the Draft, few individuals participated in the housing element workshops conducted by the City for this housing element update. The minimal public participation in the City's 5th Cycle Housing Element Update to date is consistent with a pattern of limited civic engagement in significant land use and housing planning and decision-making processes in the City, including those associated with the Development Code Update (adopted in December 2015), 2015-2019 Consolidated Plan Update, and the pending update of the City's Analysis of Impediments to Fair Housing, and evidences a need for serious rethinking and change in approach by the City with respect to its public outreach strategy in order to effectively reach and engage all economic segments of the population.

¹ Available online at http://www.hcd.ca.gov/housing-policy-development/housing-element/ 764 P Street, Suite 012, Fresno, California 93721 Mayor Ashley Swearengin, City Council, & DARM Page 5 February 26, 2016

We applaud staff for ensuring translation of workshop flyers into Spanish, Hmong, and English and the presence of on-site translation at the workshops and for providing flyers to schools that served as workshop sites for distribution to students. These steps alone, however, do not satisfy the City's obligation to make a "diligent effort" to obtain public participation of all economic segments of the population as required by Government Code Section 65583(c)(8). Advertisements for the workshops placed by the City in the Fresno Bee, usually in small font in the middle or end of the newspaper, are unlikely to reach low-income residents, non-English speakers, and other populations most impacted by housing and quality of life problems in Fresno.

As advised in Building Blocks, the City should use culturally-sensitive and languageappropriate communication tools to reach its target audience. Such approaches may include visiting neighborhoods and participating in local events; use of direct mail, radio spots, and local print and electronic media such as neighborhood newsletters to advertise opportunities for participation. For example, the City could include information about the housing element update and how to participate in monthly utility bills mailed to customers. Free advertising for public workshops and community events is also often available through the Fresno Bee and local foreign language media outlets, including Radio Bilingue, Univision, Hmong TV, and others. In addition, the City can and should reach out directly to impacted and special needs populations to obtain input, including for example residents of Fresno Housing Authority developments, through in-person meetings and stakeholder interviews.

Most importantly, we believe that the lack of resident participation in this process highlights the need for City staff and elected officials to develop and sustain long-term relationships with community leaders throughout Fresno and from Fresno's low-income neighborhoods of color and immigrant population in particular who can convey information about City planning and decision-making processes and public participation opportunities to their networks. These community leaders are engaged in numerous volunteer efforts and community forums where residents share information about opportunities to address individual and community concerns such as those addressed by the housing element. Additionally, we recommend that the City of Fresno partner with local Community-Based Organizations (CBO's) which work directly with residents from disadvantaged communities to develop an inclusive and equitable outreaching strategy for community engagement to reach diverse income groups and residents with limited English language capacity.

We would be happy to meet with you in person to discuss these recommendations in greater detail in order to identify specific steps the City can take to satisfy its obligations under Code Section 65583(c)(8) for the 5th Cycle Housing Element Update and to lay the foundation for effective community engagement going forward.

Mayor Ashley Swearengin, City Council, & DARM Page 6 February 26, 2016 **b. The Draft Fails to Incorporate Public Comments**

Building Blocks states that, as part of the requisite analysis pursuant to Government Code Section 65583, the housing element must "[d]escribe who was invited to participate, which groups actually participated, general comments received and how comments were incorporated into the housing element."

The Draft states that approximately 140 comments and questions were received at the workshops, summarizes those comments into five major concerns, and identifies three solutions offered by workshop participants. The Draft does not indicate whether the five major concerns identified encapsulate the content of all 140 comments or whether the comments and concerns raised by workshop participants address additional topics. Significantly, the Draft does not indicate whether or how any of the comments, concerns, or solutions raised by participants were incorporated into the Draft.

The Final Housing Element must meaningfully incorporate public comments received as called for by the Building Blocks, including by adopting policies and programs as appropriate to address concerns and solutions identified by the public.

c. The Final Housing Element Must Commit to Actions that the City will Take to Expand Stakeholder Participation in Implementation

Building Blocks states that the Housing Element must "[d]escribe any ongoing efforts to engage the public and stakeholders in the implementation of the housing element." Building Blocks states that jurisdictions should invite a wide array of groups to participate in the housing element implementation process and recommends that jurisdictions establish an ongoing housing element update and implementation committee to oversee the update and implementation.

The Draft fails to describe any actions the City will take to engage residents and stakeholders in implementation of the Housing Element. In fact, the Draft mentions that the City eliminated its 10×10 Affordable Housing Committee in 2009 but does not explain why or describe any efforts the City has taken or will take to ensure public participation in housing element implementation in its absence.

As discussed in Section 2(a) above, the City must enhance its efforts going forward to obtain and incorporate public input in land use and housing planning and decision-making processes, including housing element implementation. To that end, we recommend that the City establish a committee charged with overseeing and providing recommendations to the City regarding the timely implementation of crucial housing element programs as well as implementation and development of other City policies and practices relating to affordable housing and quality of life in existing neighborhoods. The

Mayor Ashley Swearengin, City Council, & DARM Page 7 February 26, 2016 committee should include representation by low-incon

committee should include representation by low-income residents, non-English speakers, residents from block-grant eligible neighborhoods, special needs populations and other protected classes. The Committee should also include representation by local affordable housing and market-rate developers, affordable housing advocates, community development specialists, finance professionals and other stakeholders.

Leadership Counsel proposed a similar concept during the General Plan Update process (an "Infill Opportunity Working Group") which the Mayor indicated she intended to implement but which to our knowledge has not materialized. The City must not delay further its work to lay the foundation for inclusive and effective implementation and development of City housing and land use policy.

3. <u>Failure to Adequately Analyze and Respond to Effectiveness of Past</u> <u>Performance</u>

As explained in HCD's Building Blocks, Government Code Section 65588's requirement that jurisdictions review their progress in implementing their housing element is "an important feature of the housing element update" which, if completed thoroughly, "facilitates a comprehensive update and ensures the element can be effectively implemented in the next planning period." The Draft fails to adequately analyze the City's past performance in implementing the programs contained in its 2008 Housing Element and respond appropriately through the re-incorporation, modification or deletion of programs as mandated by the Government Code and reinforced in Building Blocks.

Specifically, Table 5-1: Previous Program Accomplishments (2008-2013 Housing Element), which constitutes the Draft's assessment of the City's past performance, omits reference to or analysis of the City's implementation of significant components of various programs contained in the 2008 Housing Element. For its assessment of several programs, some of which require action by the City on an annual basis, the Draft references its adoption of an updated Development Code in December 2015 but provides no information about any action by the City to implement the program during the plan period between 2008 and December 2015. The Draft's assessment also indicates that the City failed entirely to implement aspects of various programs and/or fell dramatically short of established targets yet provides no meaningful analysis of the reasons for the City's failure. The Draft repeatedly references the dissolution of RDA without further analysis for its assessment of its implementation of programs which the City failed to implement in full or in part, despite the fact that dissolution occurred only in 2012, four years into the planning period, and thus cannot explain the City's failure to implement its programs. The Final Housing Element must include a revised assessment of past performance that corrects these deficiencies.

Mayor Ashley Swearengin, City Council, & DARM Page 8 February 26, 2016 A few examples of the Draft's inadequate analysis and response include the following:

- Program 1.1.2 One Stop Processing. Program 1.1.2 commits the City to expediting processing of affordable housing projects. The Draft's assessment of the City's implementation of the program describes the Business-Friendly Fresno but does not actually explain what the City has done or not done to expedite processing of affordable housing projects specifically, the effectiveness of those efforts, and whether the City should modify its efforts going forward.
- Program 1.1.4 Institutional Barriers. Program 1.1.4 requires the City to "identify land use policies, ordinances and procedures, and other potential local, state, and federal regulations" that may bar the development and maintenance of affordable housing and development at maximum densities. The City's assessment focuses entirely on the City's 2015 adoption of an updated Development Code but does not any specific identify policies or procedures that limit affordable housing in Fresno, other than maximum densities, that were addressed through the Development Code Update or describe any efforts by the City to identify state or federal regulations.
- Program 1.1.7 Fresno Green. The Draft's assessment of the City's performance in implementing Program 1.1.7 does not address the City's efforts or achievements with respect to the specific components of the Fresno Green Strategy which are incorporated into the program, including the requirement that 20% of City-sponsored affordable housing projects shall meet City-adopted green standards.
- Program 2.1.1 Land Demand. Program 2.1.1 states that the "City will annually monitor the supply of vacant zoned and residential planned land" to ensure a continual supply of planned residential land. The Draft's assessment of this program references the City's Development Code Update, adopted in December 2015. The assessment does not identify any actions taken by the City to implement the program during the planning period prior to 2015. The assessment also does not indicate, as it must, that the standards adopted in the Development Code Update do nothing to increase residential development capacity in the City without adoption of a new city-wide zoning map to apply the Development Code standards to specific parcels, an action which did not occur during the planning period.
- Program 2.1.4 Inner City Residential Development. Program 2.1.4 states that the City would continue to implement the Inner City Fee Program to create approximately 700 housing units. The assessment indicates that only 240 units

Mayor Ashley Swearengin, City Council, & DARM Page 9 February 26, 2016

were approved between 2008 and 2014 but provides no explanation for the City's failure to achieve the target set by Program 2.1.4 by 460 housing units.

- Program 2.1.5 Other Infill Housing. The program provides that the City and RDA shall acquire sites to accommodate the construction of up to 300 units for low-income affordable housing. The assessment indicates that the RDA completed rehabilitation and sale of 13 affordable units but does not indicate that any units were constructed pursuant to the program or explain why the City did not achieve its goal of the construction of 300 units other than to note that the RDA was dissolved in 2012, four years into the planning period.
- Program 2.1.7 Multi-family Land Supply. This program requires that the City annually review applicable state legislation to ensure consistency of its plans and zoning ordinance and that wherever possible, the City shall act to increase housing yield per acre. The assessment of the City's implementation of this program references the City's adoption of the 2015 Development Code Update but does not describe any efforts by the City to annually review applicable state legislation to ensure consistency with local plans and regulations. Nor does any actions by the City to increase housing yield per acre from 2008 to adoption of the Development Code in December 2015. During the planning period, the City in fact approved rezoning of numerous parcels to lower residential densities at the request of developers, a fact which should be included in the City's assessment of its program 2.1.7.
- Programs 2.1.13, 2.1.15, & 2.1.16 Programs 2.1.14, 2.1.15, and 2.1.16 all commit the City to using available funds in order to produce hundreds of transitional, large family, and low-income senior housing units. The assessments of the City's performance of Programs 2.1.15 and 2.1.15 do not indicate whether any units were constructed pursuant to the programs, while the assessment pertaining to Program 2.1.16 indicates that six senior housing developments. The Draft does not provide any explanation for the City's failure to construct the affordable housing units, other than to reference the loss of redevelopment funding in 2012. The Final Housing Element must examine why the City failed to achieve targets for affordable housing construction set by Programs 2.1.13, 2.1.15, and 2.1.16, despite the continued existence of the RDA from 2008 to 2012. The Final Housing Element should also consider whether it is desirable to maintain the programs in a modified format in light of other funding sources for affordable housing now available.
- Program 4.1.2 Preventing and Alleviating Foreclosure. The Draft's description of Program 4.1.2 omits information contained in that program regarding the

Mayor Ashley Swearengin, City Council, & DARM Page 10 February 26, 2016

substantive changes that the update to the City's Vacant Building Ordinance would include, including reduction in time between citation issuance and increased fee scales and citations. The assessment of the City's implementation of this program states that the City adopted two ordinances related to foreclosed properties but does not describe whether those ordinances contain the content promised by Program 4.1.2 or whether further policy change may be merited to address ongoing issues associated with vacant housing.

The Final Housing Element must include improved analysis of past performance which contains a thorough review of actions taken by the City to implement the programs in its 2008 Housing Element, the City's successes and failures in accomplishing the goals established by the programs, and incorporation, deletion or modification of policies and programs into the Final Housing that respond to this analysis.

4. <u>The Draft Fails to Adopt Satisfactory Program Actions</u>

Government Code Section 65583(c) provides that each housing element shall contain:

"A program which sets forth a schedule of actions during the planning period, each with a timeline for implementation,...such that there will be beneficial impacts of the programs within the planning period, that the local government is undertaking or intends to undertake to implement the policies and achieve the goals and objectives of the housing element."

Building Blocks further explains that:

"Programs are the <u>specific action steps</u> the locality will take to implement its policies and achieve goals and objectives. Programs must include <u>a specific time</u> frame for implementation, identify the agencies or officials responsible for implementation and describe the <u>jurisdiction's specific role</u> in implementation." (underline added)

Several programs contained in the Draft lack sufficient clarity with respect to the specific action steps which the City will take which will result in a beneficial impact within the planning period. The Draft further fails to identify a *specific* time frame for implementation of various programs but instead commits ambiguously to "ongoing implementation". See e.g., Programs 1-4, 8, 9, 12.

The following programs must be modified in order to satisfy Government Code Section 65583(c):

Mayor Ashley Swearengin, City Council, & DARM Page 11 February 26, 2016

- Program 5 Special Needs Housing. The "Timeframe/Objective" identified for the program reads, "500 units during the planning period (62.5 units per year)". It is unclear whether the statement constitutes a commitment to the construction of 500 units or something else. The Final Housing Element must specify in clear terms the goal established by Program 5.
- Program 8 Fresno Green. The Program states that the "City will also monitor grant funds for applicable housing related energy-efficient items". In order to achieve beneficial results in the planning period, the program must commit the City not only to monitoring grant funds but also pursuing them in accordance with quantifiable objectives. In addition, the Final Housing Element must clarify whether Program 8 includes a commitment to implementing the entire Fresno Green strategy or only the specific development incentives listed under the program as described in the Draft.
- Program 9 Expedited Processing. Program 9 states, "As needed, the City will assess the incentives needed to facilitate the development of affordable housing." The Program provides no information about how the City will determine whether such assessment is needed. The Final Housing Element must include a clear timeline or trigger for the assessment of incentives needed to facilitate affordable housing development and should ensure the participation of diverse stakeholders in the assessment process, including but not limited to City staff, low-income and special needs residents, affordable housing advocates, and developers.
- Program 10 Development Incentives. Program 10 states, "As funding is available, the city will reduce, or subsidize development and impact fees for affordable housing." The Program does not identify how the City will determine whether "funding is available" to implement this component of Program 10. Implemented city-wide, such a program could support development of affordable housing in existing neighborhoods outside of Downtown which lack affordable housing and in growth areas contemplated for development under the City's General Plan. The Final Housing Element must establish a timeline with specific actions identifying when and how the City will assess the availability of funding to reduce costs associated with the development of affordable housing and appropriately allocate available funding for that purpose.
- Program 11 Agricultural Employees (Farmworker) Housing. The "Timeframe/Objective" included for this program commits the City to "Review Development Code by January 2017". The Timeframe/Objective must specify that the City will also <u>revise</u> the Development Code by January 2017 in order to ensure compliance with the California Employee Housing Act and other laws pertaining to farmworker housing.
- Program 14 Comprehensive Code Enforcement. The Timeframe/Objective included for this program indicates that the City will "Complete 8,000 inspections annually and develop Task Force recommendations by the end of 2016". The

Mayor Ashley Swearengin, City Council, & DARM Page 12 February 26, 2016

program must commit the City not only to inspection of units but also the resolution of cases identified through the inspection process, including through enforcement actions against landlords if necessary. Inspection without further action does nothing to ensure the resolution of code violations identified or associated health and safety issues.

The Final Housing Element must include revised program actions that identify "specific action steps" that the City will take and the "specific timeframe" for the actions such that the program will achieve beneficial results within the planning period. Gov. Code § 65583(c); Building Blocks.

5. <u>Failure to Adequately Identify or Mitigate Drought-Related Barriers to</u> <u>Housing Opportunity</u>

The Draft fails to consider the impact of the ongoing drought, climate change, and changing paradigms for water availability and management practices on housing opportunity in Fresno. The Final Housing Element must include analysis, policies, and programs that address current and future water scarcity, diminished capacity, increased demand and water costs, and changing mandates, including the Sustainable Groundwater Management Act, as they pertain to the City's ability to satisfy the need for affordable housing for all economic segments of the community in Fresno.

The Final Housing Element should include a program committing the City to review and revise City regulations, including the 2015 Development Code, to ensure appropriate management of the City's water resources to ensure that housing needs are met for all income groups. While the Development Code requires applicants for development projects consisting of at least 500 subdivision units to demonstrate the availability of adequate water supplies, the Code does nothing to ensure the availability of sufficient water for subdivision projects consisting of fewer units (which constitute the majority of subdivision projects) or the availability of water for multifamily and affordable housing units.

6. <u>Failure to Adequately Identify or Adopt Programs to Address Habitability</u> <u>Barriers to Housing Opportunity</u>

Every jurisdiction's housing element must include programs which will "conserve and improve the condition of the existing affordable housing stock." Gov. Code § 65583(c)(4). As explained further in Building Blocks:

Mayor Ashley Swearengin, City Council, & DARM Page 13 February 26, 2016

"The existing affordable housing stock is a valuable resource and the element must include programs to conserve and improve the existing affordable housing stock..."

The Draft fails to contain adequate programs that will serve to "conserve and improve" the condition of existing affordable housing in Fresno, including extensive substandard housing conditions that plague residents of low-income rental housing. Program 14 commits the City only to completing "inspections" without any promise of enforcement or resolution of code violations and to the <u>development</u> of recommendations by a Code Enforcement Task Force without any promise of adoption of those recommendations. The Final Housing Element must commit the City to resolving substandard housing conditions through code enforcement action and other means and to adopt and implement policies and procedures in order to "conserve and improve" the City's affordable housing stock.

In addition, in order to ensure the ability of the City's Code Enforcement Task Force in identifying appropriate solutions to substandard property conditions in the City's rental housing stock, the Task Force must include current and/or past rental housing tenants impacted by such conditions. The City must provide the public with notice of and the opportunity to participate in Code Enforcement Task Force meetings, so that Task Force members may hear and discuss public input at its meetings and to ensure transparency and accountability in the process. As a way to ensure that residents from low-income communities and communities of color are designated seats in the Task Force, the City must work with local CBO's to identify resident leaders interested in serving and provide the technical support and/or translation services for non-English speakers to meaningfully participate in the decision-making processes.

The Draft should also include a program to revise the City's municipal code to allow the public to enforce habitability provisions. This would expand available opportunities and resources to ensure that landlords comply with law adopted to ensure healthy and safe living conditions for tenants. Revisions to the City municipal code should include the creation of an effective outreach program to better inform tenants about the process of anonymously reporting landlord and management violations of habitability laws. In our experience, non-English residents from low-income communities and communities of color frequently do not report unhealthy living conditions and landlord abuses, because they are not aware of the process to do so or the City has failed to ensure that previous complaints submitted were addressed, including though enforcement action. Undocumented residents face the fear of both retaliatory eviction and even deportation, and therefore, endure ongoing and un-remediated abuses.

Mayor Ashley Swearengin, City Council, & DARM Page 14 February 26, 2016

Like Draft Program 14, Draft Housing Element Program 17 does not include any commitment to specific actions by the City that will result in a beneficial impact in the planning period. Rather, Program 17 commits the City only to "investigate participation" in the Franchise Tax Board Building Code Program as a tool to reduce the number of substandard units in the City of Fresno. The Final Housing Element must modify this program to establish a date by which the City will make a formal determination as to whether it will participate in the program. The City must also commit to proactive code enforcement as opposed to a complaint based system in order to ensure the needs of residents are met for safe and healthy housing.

7. <u>Inadequate Analysis and Mitigation of Special Needs Populations Housing</u> <u>Needs</u>

The Draft fails to adequately analyze and mitigate the housing needs of the special needs populations identified under Government Code Section 65583(a)(7). Government Code 65583(a)(7) requires that housing elements include an analysis of special housing needs in the jurisdiction, including but not limited to those of the elderly, persons with disabilities, large families, farmworkers, families with female heads of households, and families and persons in need of emergency shelter.

Building Blocks states that the analysis of each special needs group should include the quantification of the number of persons or households in the special needs group; a quantitative and qualitative description of the need; and identification of potential program or policies options and resources to address the need. Building Blocks further specifies additional recommended analysis for each special needs population.

a. The Draft Does Not Adequately Identify and Respond to the Housing Needs of Large Households

The Draft indicates that the share of large households (defined as households with five or more members) in the City's population constitutes 20% of total households in Fresno and is increasing. 2-17. The Draft Housing Element identifies overcrowding and substandard housing conditions as potential problems faced by large households, though the Draft contains no data or specific information about the actual extent to which these issues impact large households in Fresno.

The Draft's analysis of resources available to address the needs of large households states that the City "encourages the development of subsidized and private multi-family rental units citywide that incorporate services and facilities to assist large families..." 2-17. The Draft does not provide any information about specific activities the City performs to "encourage" the development of such housing. In addition, the Draft does not indicate

Mayor Ashley Swearengin, City Council, & DARM Page 15 February 26, 2016 that the City currently does or could undertake any actions to facilitate the development of units sufficient bedrooms to accommodate large households. The Final Housing Element must include supplemental analysis to address these deficiencies.

Draft Chapter 6, "Housing Plan", includes one program, Program 5, which addresses the housing needs of special needs populations, including large households, in Fresno. That program states only that the City and Housing Authority will investigate and apply for funding to assist in the production of large family units. The Draft contains no commitment by the City to apply for funds for or ensure production of any specific number of units suitable for large families in particular and further contains no program actions for the identification and mitigation of barriers to housing opportunity.

The Draft's assessment of past performance with respect to 2008 Housing Element Program 2.1.15, which established a goal of application of funds to assist in the development of 400 large family units, indicates that *no* large family units were in fact constructed as a result of implementation of the program. The City must justify the feasibility of effective implementation of an equivalent program in the 2015-2023 Housing Element or modify the program appropriately to ensure that it will result in a beneficial impact in the planning period.

b. The Draft Fails to Respond to the Needs of Female-Headed Households

The Draft states that female-headed households make up approximately 19.2% of all households in Fresno and face significant challenges in meeting the daily needs of their families, including paying for basic living expenses such as safe and affordable housing, food, and medicine as well as securing child care, medical insurance, and well-paying jobs. Despite this recognition, the Draft contains no programs designed to address the particular needs of female-headed households. The Final Housing Element must incorporate additional analysis of resource and program options available and adopt programs to assist this segment of the population in obtaining safe and affordable housing and a suitable living environment.

c. Failure to Provide Housing Assistance Opportunities for Undocumented Families

The Draft fails to consider the unique housing needs of undocumented residents, including obstacles to accessing financing for housing and subsidized housing opportunities. The Final Housing Element must include programs and policies to address these unique needs including, but not limited to developing partnerships with small, immigrant-friendly community based-credit union banks that offer low-interest mortgage loans and down payment assistant programs to undocumented residents. Mayor Ashley Swearengin, City Council, & DARM Page 16 February 26, 2016

d. Failure of Draft to Identify or Respond to Linguistic, Cultural, and Residency Status Barriers to Affordable Housing

Low-income households in Fresno are disproportionately comprised of Limited English Proficient ("LEP") and Non-English Language speakers, immigrants and refugees, and undocumented residents compared to the population as whole. These households face special barriers to the attainment of safe and affordable housing which the Draft does not identify or respond to through its policies and programs.

In particular, LEP speakers may face barriers to learning about and accessing opportunities for housing assistance offered by the City, the Housing Authority, or other entities as well as their rights to safe and healthy housing under local and state laws. They also face barriers to participating in public processes for the development of policies and programs impacting housing opportunity due to absent or inadequate translation. Immigrants and refugees often face barriers to accessing opportunities and assistance due to lack of contact between themselves and City staff and decision-makers and a corresponding lack of information about available resources. In addition, undocumented residents are ineligible for most housing assistance programs offered by the City and Housing Authority, though they suffer from various housing issues associated with their low-income, LEP, and farmworker status and membership in large households. LEP speakers, immigrants, and undocumented residents all face challenges to access to affordable credit which drastically limits their opportunities to purchase and own safe and affordable housing and results in their reliance on predatory loan terms as well as risky cash payment.

The Final Housing Element must examine and respond to the housing issues impacting low-income residents and special needs populations in Fresno on the basis of language, country of origin, and immigration status.

8. <u>Failure to Examine or Address the Housing Needs of Residents of Mobile</u> <u>Homes</u>

The Draft contains no information, analysis, policy or program actions addressing the various housing issues associated with residency in a mobile home in Fresno.

Residents of mobile homes in Fresno are often subject to extremely high utilities charges in the hundreds of dollars per month by mobile home park owners. These charges in addition to the monthly cost of renting a space in a mobile home park often result in mobile home owners paying in excess of 50% of their income on housing costs. Many residents of mobile homes own their mobile homes and would like opportunities to

Mayor Ashley Swearengin, City Council, & DARM Page 17 February 26, 2016 purchase a space in the mobile home park or elsewhere to avoid paying perpetual rental charges. Many residents of mobile home parks in Fresno are low, very-low, and extremely-low income residents and members of special needs populations (including farmworkers) and protected classes whose particular housing problems must be thoroughly analyzed and address in the Final Housing Element.

The Final Housing Element must include information regarding barriers to the attainment of safe and affordable housing facing residents of mobile homes in Fresno, existing resources and opportunities to address those needs, and program actions to mitigate unmet needs.

9. <u>The City Must Evaluate Barriers to Affordable Housing and Fair Housing</u> <u>Associated with the 2015 Development Code</u>

The City relies on its December 2015 adoption of an updated Development Code as among the only actions taken by the City to implement various programs contained in the City's 2008 Housing Element to further affordable housing opportunities. Given the City's reliance on the Development Code Update as a mechanism to expand affordable housing opportunity in Fresno, the Final Housing Element should include a program to comprehensively evaluate barriers to housing opportunity, including to the maintenance and preservation of housing affordable to low-income populations in neighborhoods throughout the City, associated with the Development Code Update. This analysis would address Article 15-2201(D) in the Code, providing that:

"Nothing in this Article shall be construed as a provision for inclusionary zoning where an applicant is required to provide housing affordable to moderate, low, and very low income households as a condition of approval for a residential development. Furthermore, the Council shall not adopt a provision for inclusionary zoning, as described above, unless and until the Fresno General Plan adopted in December 2014 is updated and superseded by a new General Plan."

The analysis must also address loopholes in provisions calling for the inclusion of multifamily housing in growth areas in the City. These loopholes, if allowed to remain, promise to ensure the repetition of exclusionary growth patterns favoring single-family housing development to the exclusion of other types of housing, including but not limited to townhomes, duplexes, fourplexes, and multi-family housing.

These provisions and others in the Development Code impair the City's ability to ensure it can achieve its RHNA and maintain an adequate supply of residential land to meet the need for affordable housing for all economic segments of the population in Fresno and Mayor Ashley Swearengin, City Council, & DARM Page 18 February 26, 2016 therefore must be appropriately addressed in the housing element through policies and programs.

10. Failure to Affirmatively Further Fair Housing

Government Code Section 65583(c)(5) requires that local governments commit to "[p]romote housing opportunities for all persons regardless of race, religion, sex, marital status, ancestry, national origin, color, familial status, or disability." As explained above in Section 1(b), local governments are bound to comply with civil rights and fair housing laws requiring them to affirmatively further fair housing opportunities in their development and implementation of their housing elements as well as other land use policies, programs, and actions. 42 U.S.C. § 2000d; 42 U.S.C. § 3601, et seq.; 24 C.F.R. § 91.225(a0(1), 91.325, 570.303, 570.304(a); Cal. Gov. Code §§ 11135.

HUD defines "affirmatively furthering fair housing" ("AFFH") as:

"...taking meaningful actions, in addition to combating discrimination, that overcome patterns of segregation and foster inclusive communities free from barriers that restrict access to opportunity based on protected characteristics. Specifically, affirmatively furthering fair housing means taking meaningful actions that, taken together, address significant disparities in housing needs and in access to opportunity, replacing segregated living patterns with truly integrated and balanced living patterns, transforming racially and technically concentrated areas of poverty into areas of opportunity, and fostering and maintaining compliance with civil rights and fair housing laws. The duty to affirmatively further fair housing extends to all of a program participant's activities and programs relating to housing and urban development."² (underline added)

The Draft fails to analyze or adopt programs to address barriers to fair housing in accordance with fair housing and civil rights laws and regulations, including documented patterns of racially and ethnically concentrated poverty, poor health outcomes, and disparities in access to opportunity based on geographic location, race, and income in Fresno.³ The Draft also fails to incorporate information or policies or programs contained in the San Joaquin Valley Fair Housing and Equity Assessment (FHEA), which

² See HUD's Final Affirmatively Furthering Fair Housing rule, available online at http://www.huduser.org/portal/sites/default/files/pdf/AFFH_Final_Rule.pdf

³ We have previously provided information to the City regarding these disparities through written and oral comments on various occasions, including but not limited to in comments attached to Petitioner's complaint in *Familias Addams por un Mejor Futuro v. City of Fresno.*

⁷⁶⁴ P Street, Suite 012, Fresno, California 93721

Mayor Ashley Swearengin, City Council, & DARM Page 19 February 26, 2016 HCD encourages local governments in the Central Valley to use in the preparation of their housing elements.⁴

The Final Housing Element must include an analysis of patterns of racial and ethnic segregation, concentrated poverty, disparities in access to resources and amenities across the City and adopt policies and programs to promote housing opportunities and access to opportunity broadly for residents regardless of protected status. The City is currently updating its 1996 Analysis of Impediments to Fair Housing; the analysis, findings, and program recommendations from the update should be incorporated into the Final Housing Element.

Policies and programs to this end that the City should consider incorporating into the Final Housing Element include those set forth in the FHEA as well as other measures to AFFH applicable to Fresno. Key programs that the Final Housing Element should consider include but are not limited to (1) programs requiring the examination and/or adoption of possible inclusionary housing policies requiring that new development reserve a set percentage of units for housing affordable to low-income populations; (2) a program for the location of development including affordable housing subsidized by state and federal funds received by the City in higher-income areas in North Fresno and in growth areas, (3) the creation of a local or regional source of funding for affordable housing through mechanisms such as a commercial linkage fee, (4) assessment of City land use policies and practices, including its 2015 Development Code, as they pertain to the City's duty to AFFH, and (5) policies and programs to address disparities in access to essential infrastructure, services, amenities, and opportunities between low-income and higher-income neighborhoods in Fresno.

11. <u>Failure to Complete Required SB 244 Analysis and General Plan</u> <u>Revisions</u>

As we have advised the City previously, Gov. Code. § 65302.10 requires all jurisdictions in California to, upon the next revision of their housing element, adopt revisions to the land use element of their General Plan that identify Disadvantaged Unincorporated Communities (DUCs) within their sphere of influence, inventory the basic infrastructure and service needs of those communities, and identify possible funding sources that could support the resolution of these deficiencies. Gov. Code. § 65302.10. Accordingly, the City must complete this analysis concurrent with or prior to the date on which its housing element is due.

⁴ Memorandum to Planning Directors and Interested Parties from Paul McDougall, HCD, regarding "Housing Element Updates and the 2014 San Joaquin Valley Fair Housing and Equity Assessment," dated February 9, 2015. 764 P Street, Suite 012, Fresno, California 93721

Mayor Ashley Swearengin, City Council, & DARM Page 20 February 26, 2016 The City has not completed or, to our knowledge, initiated this analysis to date. The Final Housing Element must contain policies and programs consistent with a analysis completed pursuant to Gov. Code. § 65302.10.

* * * * *

Thank you for your consideration of our comments. Please contact me at my office in order to set up a time to discuss these comments in person.

Sincerely,

Swemer

Ashley Werner, Esq. Leadership Counsel for Justice and Accountability

cc: Jennifer Clark, Director, DARM, City of Fresno
 Sophia Pagoulatos, DARM, City of Fresno
 Doug Sloan, City Attorney
 Paul McDougall, California Department of Housing & Community Development
 Tom Brinkhuis, California Department of Housing & Community Development

Patience Milrod 844 N. Van Ness Ave. Fresno, CA 93728 559.442.3111

February 29, 2016

Sophia Pagoulatos Supervising Planner Sophiap@fresno.gov

> RE: Fresno General Plan 2015-2023 Housing Element Public Review Draft, January 2016

Dear Ms. Pagoulatos:

Please consider this letter pursuant to the requirements of California Public Resources Code § 21091(d).

I write to raise three concerns: First, that the Housing Element draft addresses neither Fresno's historically significant overproduction of above-moderate income housing, nor its historically egregious underproduction of housing for families with moderate and lower incomes. Second, that the draft Housing Element's Sites Inventory Table catalogues available sites by affordability in a manner that perpetuates existing segregated housing patterns, and places the City's Housing Element at odds with its HUD-required Analysis of Impediments to Fair Housing. And third, that the City's public participation process — in this as in other planning efforts — was insufficient to gauge public concerns or to receive adequate public input.

The Housing Element perpetuates underproduction of affordable housing

Fresno's most recent Housing Element Annual Progress Report (2014) reported to HCD on Fresno's Regional Housing Needs Allocation Progress:

- Of the almost 5,000 units of very low income housing needed since 2006, the City had entitled only 923, or 19%.
- Of the almost 3,300 units of low income housing needed since 2006, the City had entitled only 929, or 28%.
- Of the approximately 3,700 units of very low income housing needed since 2006, the City had entitled only 96, or 3%.
- In stark contrast to this sorry record of underproduction, between 2006 and 2014 the City entitled 17,680 above-moderate income units, 192% of those actually needed.

Nevertheless, the draft Housing Element takes credit only for overproduction of above moderate income housing since 2013, and finds an additional 5,000 such units required between now and 2023. Still more problematically, the Sites Inventory allocates sites 60% more than those needed – almost 8,000 new above moderate housing units.

At the lower end of the affordability spectrum, the since-2013 calculus effectively erases the existing 8,500-unit deficit in affordable homes, taking credit for the almost 1,100 such units built since 2013 and setting a new goal of not even 12,000 new homes affordable to families of moderate and lower incomes. For these categories, the Sites Inventory allocates between 25 and 30% more than those needed.

The result, as any first-year economics student knows, is a shortage of supply in an environment of steep demand. In blessing this state of affairs with its tepid production of affordable housing, and its historical refusal to enforce housing codes aggressively, the City of Fresno rigs the market to ensure that landlords will have no need to compete for low income tenants. Such property owners therefore experience no felt need to maintain rental units in habitable condition or otherwise abide by laws intended to ensure renting families safe, decent and secure homes in exchange for their rent payments.

In order to begin to rectify these imbalances, the City must acknowledge its failures in past years to create a coherent affordable housing program that balances reasonable growth in above moderate level housing with adequate provision for those with lower incomes.

The Housing Element perpetuates existing patterns of racial segregation

As the attached maps make clear, the City has designated parcels available for new housing units by assuming maximum capacity in downtown to absorb housing of all types, but without distributing Low or Very Low units into areas that the federal Department of Housing and Urban Development refers to as "Neighborhoods of Opportunity."

The reader must appreciate the heavy allocation of Above Moderate units to the south part of the City. At the same time, the City's decision to preserve the northern fringes (see map at p. 5) as a high-income enclave promotes the racially segregating effect of economic segregation, and undermines the very purposes of the City's HUD-mandated Analysis of Impediments to fair housing (AI), which is also going forward at this very moment.

We respectfully suggest that the City use both the AI and its Housing Element to create a coherent fair housing policy that furthers the City's goals of providing safe and decent housing to all residents, of all income levels, in all areas of the City.

The City must improve its public participation processes

Public participation processes require resources, and skills, that planning staff ordinarily do not have at their disposal. Public participation requires

thoughtful analysis of the ways in which the Housing Element actually matters to members of the public, and a messaging campaign that carries that information compellingly to those most affected. This means messages targeted to the interests of the public, delivered though multiple media (e.g. – among many others – radio and television, in English, Spanish and Hmong; print media; notices in community based organizations' newsletters).

It is unreasonable to expect professional planning staff — who are allocated no resources for these purposes, and whose graduate education would not have included public relations training — to perform the additional messaging and dissemination functions that properly belong to public relations professionals.

The result of these misguided management decisions is a predictably low level of attendance at public meetings, an average of slightly over 6 persons at each of the nine public meetings held. This is by no means an unusual outcome for City planning outreach efforts, and is frustrating for the hardworking planners and other staff who organize and conduct these meetings, as well as for the members of the public who learn belatedly about decisions taken by their city government without adequate public input.

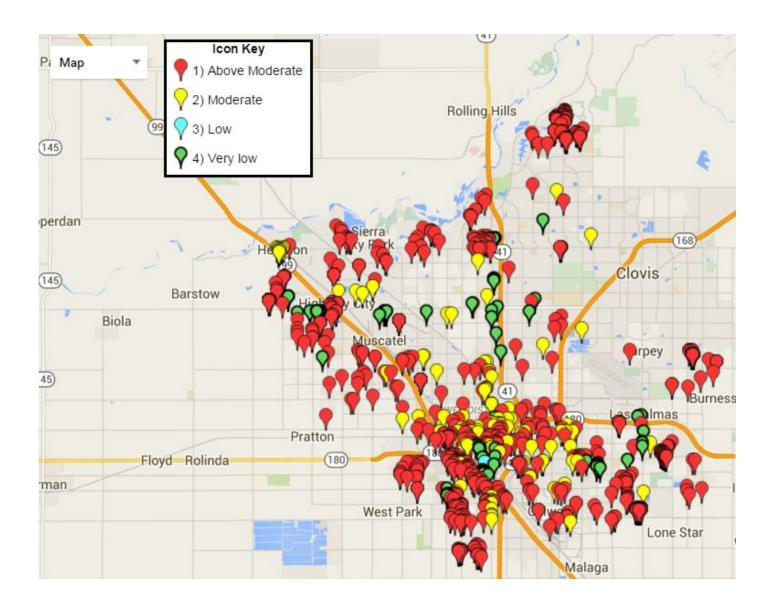
Thanking you for your consideration, I remain,

Very truly yours,

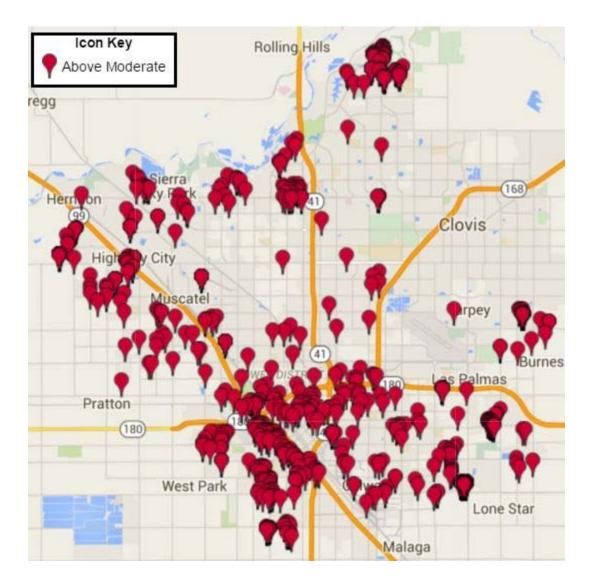
Patience Milrod

cc: Jeff Jackson, HUD Adriana Windham, HUD Doug Sloan, City Attorney

City of Fresno 2015-2023 Housing Element Parcels Available for New Units – all income levels

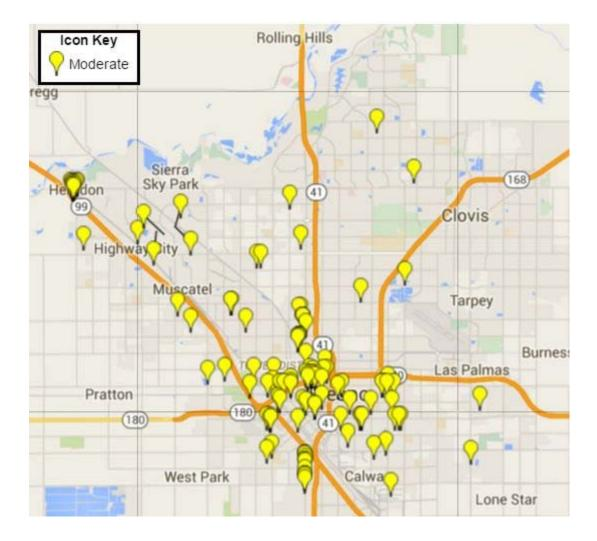


The link at <u>Housing Affordability Ratings</u> will permit closer examination of the map.



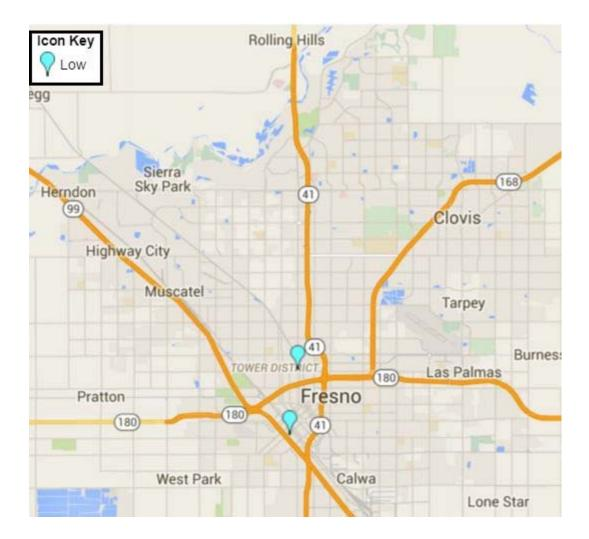
City of Fresno 2015-2023 Housing Element Parcels Available for Above-Moderate Income Units

Each pin represents a parcel in the draft Housing Element Sites Inventory Index (Appendix B), available for Above Moderate income housing and already assigned a street address; 606 parcels are therefore not included. The link at <u>Housing</u> <u>Affordability (Above Moderate)</u> will permit closer examination of the map.



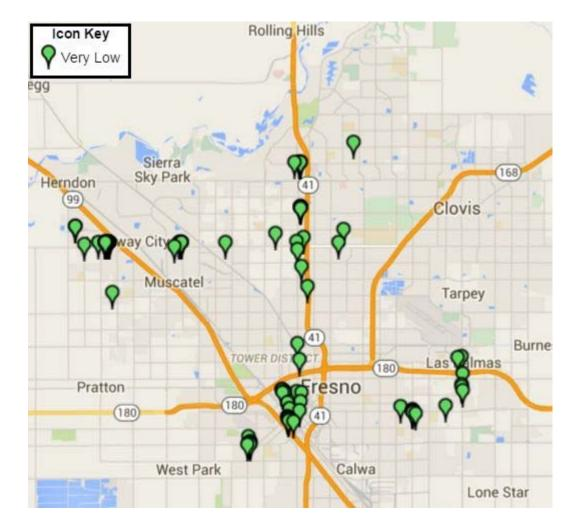
City of Fresno 2015-2023 Housing Element Parcels Available for Moderate Income Units

Each pin represents a parcel in the draft Housing Element Sites Inventory Index (Appendix B), available for Moderate income housing and already assigned a street address. 154 parcels are therefore not included. The link at <u>Housing Affordability</u> <u>Rating (Moderate)</u> will permit closer examination of the map.



City of Fresno 2015-2023 Housing Element Parcels Available for Low Income Units

Each pin represents a parcel in the draft Housing Element Sites Inventory Index (Appendix B), available for Low income housing and already assigned a street address; both parcels are represented here. The link at <u>Housing Affordability Rating</u> (Low) will permit closer examination of the map.



City of Fresno 2015-2023 Housing Element Parcels Available for Very Low Income Units

Each pin represents a parcel in the draft Housing Element Sites Inventory Index (Appendix B), available for Very Low income housing and already assigned a street address; 134 parcels are therefore not included. The link at <u>Housing Affordability</u> <u>Rating (Very Low)</u> will permit closer examination of the map.





CITY SEEKS INPUT ON HOUSING PLAN CHANGES

The City of Fresno is beginning the process of amending its adopted housing element to incorporate changes in 3 areas:

- Mobile Home Park Conservation Program
- Equitable Communities Program
- Housing Need from Prior Housing Element Cycle (2008-2015)

If you have ideas on these topics, you can provide input in the following ways:

- Email comments to housingelement@fresno.gov
- Send written comments to the Development and Resource Management Department, Long Range Planning Division, Fresno City Hall, Rm. 3065, 2600 Fresno Street, Fresno, CA 93721
- Attend one of the upcoming workshops:

Neighborhood Workshop:	December 6, 2016, 6:30 p.m. Cooper Academy Middle School 2277 W. Bellaire Way, Fresno, CA 93705
Stakeholder Workshop:	December 14, 2016, 5:00 p.m. Housing and Community Development Commission Fresno City Hall 2600 Fresno Street, Room 2165, Fresno, CA 93721
Neighborhood Workshop:	December 15, 2016, 6:00 p.m. Wesley United Methodist Church 1343 E. Barstow Ave, Room 4, Fresno, CA 93710

More information is available at <u>www.fresno.gov/housingelement</u> or by calling Sophia Pagoulatos at 621-8062.

The City of Fresnoos goal is to comply with the Americans with Disabilities Act (ADA) in all respects. The meeting room is physically accessible. If, as an attendee or participant at the meeting, you need additional accommodations such as interpreters, signers, assistive listening devices or the services of a translator, please contact the

Office of the City Clerk at (559) 621-7650 or <u>clerk@fresno.gov</u>. To ensure availability, you are advised to make your request at least 48 hours prior to the meeting. The agenda and any related information is available at <u>www.fresno.gov/housingelement</u> as well as in the Office of the City Clerk.

ESPANOL:

CUIDAD BUSCA IDEAS SOBRE CAMBIOS EN EL PLAN DE VIVIENDA

La Ciudad de Fresno está comenzando el proceso de modificación de su elemento de vivienda aprobado para incorporar cambios en 3 áreas:

⁷ Programa de Conservación del Parque de Casas Móviles

["] Programa de Comunidades Equitativas

["] Necesidad de Vivienda Del Anterior Ciclo Del Elemento de Vivienda (2008-2015)

Si tienen ideas sobre estas temas, puede proporcionar información de las siguientes maneras:

- Comentarios por Email <u>housingelement@fresno.gov</u>
- Comentarios por escrito al Departamento de Gestión de Recursos Y Desarrollo, División de Planificación de Largo Alcance, Fresno Ayuntamiento, Cuarto 3065, 2600 Fresno Street, Fresno, CA 93721
- Asistir a uno de los próximos talleres:

Taller:	Diciembre 6, 2016, 6:30 p.m. Cooper Academy Middle School 2277 W. Bellaire Way, Fresno, CA 93705
Taller:	Diciembre 14, 2016, 5:00 p.m. Comisión de Vivienda y Desarrollo Comunitario de Fresno Ayuntamiento 2600 Fresno Street, Cuarto 2165, Fresno, CA 93721
Taller:	Diciembre 15, 2016, 6:00 p.m. La Iglesia Metodista Wesley 1343 E. Barstow Ave, Sala 4, Fresno, CA 93710

Más información está disponible en <u>www.fresno.gov/housingelement</u> o llamando a Sophia Pagoulatos al 621-8062.

La meta de la Ciudad de Fresno, es cumplir con la Ley de Estadounidenses con Discapacidades (ADA) en todos los aspectos. La sala de reuniones está físicamente accesible. Si, como un asistente o un participante en la reunión, necesita acomodaciones adicionales como intérpretes, firmantes, dispositivos de audición o los servicios de un traductor, por favor, póngase en contacto con la Oficina del Secretario de la Ciudad al (559) 621-7650 o Clerk@fresno.gov. Para garantizar la disponibilidad, le recomendamos que haga su solicitud al menos 48 horas antes de la reunión. El programa y toda la información relacionada está disponible en Www.fresno.gov/housingelement así como en la oficina del Secretario de la Cuidad.

НМООВ

Ib tsoom Nomtswv hauv Fresno xav tau Pejxeem cov tswv yim

Tsoomfwv saib xyuas lub nroog Fresno npaj yuav pauv thiab tsim ib cov kev cai tshiab rau sab Vajtsev, yog li ntawd, Tsoomfwv tau caw ib tsoom Pej Xeev suav daws kom nej xa nej cov tswv yim tuaj mus rau lawv. Cov Cai uas yuav pauv yog rau 3 yam kev pab muaj npe xws li hais nram no:

- Mobile Home Park Conservation Program
- Equitable Communities Program
- Housing Need from Prior Housing Element Cycle (2008-2015)

Yog nej leej twg ho muaj ib lub tswv yim xav kom Tsoomfwv saib lub nroog Fresno paub txog no thov nej xa nej cov tswv yim tuaj rau peb. Peb muab 3 txoj kev xa rau nej xaiv:

- Xa Email rau housingelement@fresno.gov, los yogõ
- Sau ntawv rau Development and Resource Management Department, Long Range Planning Division, Fresno City Hall, Rm. 3065, 2600 Fresno Street, Fresno, CA 93721, los yogõ
- Tuaj ntsib peb rau peb cov rooj sib tham:

Kev sib tham rau Pejxeem nyob hauv lub zejzog zaum:

Hnub Tim: December 6, 2016, 6:30 p.m.Qhov Chaw: Cooper Academy Middle School 2277 W. Bellaire Way, Fresno, CA 93705

Kev sib tham rau cov neeg muaj Vajtsev thiab suav daws:

Hnub Tim: December 14, 2016, 5:00 p.m.
Qhov Chaw: Housing and Community Development Commission Fresno City Hall
2600 Fresno Street, Room 2165, Fresno, CA 93721

Kev sib tham rau Pejxeem nyob hauv lub zejzog zaum:

Hnub Tim: December 15, 2016, 6:00 p.m.Qhov Chaw: Wesley United Methodist Church 1343 E. Barstow Ave, Room 4, Fresno, CA 93710 Yog tias koj xav paub ntau tshaj ntxiv qhov no ntsiv no mus rau hau peb lub website, <u>www.fresno.gov/housingelement</u> los sis hu rau Sophia Pagoulatos ntawd (559) 621-8062.

Tsoomfwv lub hom phiaj yog xav ua raws li txoj cai hu ua, Americans with Disabilities Act (ADA) tau zwm tseg. Peb cov tsev sib tham kuj ua kom yooj yim rau cov neeg uas mus tsis tau kev tib si. Thiab yog tias koj ho xav tau kev pab xws li: txhais lus, piav lus, mus rau cov uas mloog lus ntawm lub pob ntseg no thov koj hu rau peb ntawd tus xovtooj (559) 621-7650, los yog xa email rau ntawm <u>clerk@fresno.gov</u>. Peb xav kom koj txais tau kev pab xws li koj lub siab nyiam. Yog li ntawd, thov koj hu rau peb li 48 xuaj moos ua ntej lub rooj sablaj uas koj npaj tuaj. Yog tias koj xav paub tias peb yuav tham txoq dab tsi hauv cov rooj sablaj, koj mus rau lub website. www.fresno.gov/housingelement, los yog tuaj tim lub tuam tsev Fresno City, mus ntsib tus City Clerk.

Public Outreach and Comments on Draft 2017 Housing Element Amendment



HOUSING PLAN AMENDMENT WORKSHOPS

The City of Fresno is holding two workshops on the draft Housing Element Amendment on February 1 and February 8, 2017. The meetings will take place at Fresno City Hall at the times and locations noted below.

In April of 2016 the City of Fresno updated and adopted its Housing Element. The Housing Element is a state-mandated planning document for housing. Following receipt of comments from the California Department of Housing and Community Development, the City prepared a draft amendment to the adopted Housing Element in December of 2016. The draft amendment was made available to the public for a 30-day comment period from December 13, 2016 to January 13, 2017.

The workshops will cover the public comments received about the draft amendment, and proposed revisions to the Housing Element Amendment,

Meeting details:

February 1, 2017, 6:00 p.m. or thereafter Planning Commission Fresno City Hall Council Chamber, Second Floor 2600 Fresno Street, Fresno, CA 93721

February 8, 2017, 5:00 p.m. or thereafter Housing and Community Development Commission Fresno City Hall, Room 2165, Second Floor, 2600 Fresno Street, Fresno, CA 93721

More information is available at <u>www.fresno.gov/housingelement</u> or by calling Sophia Pagoulatos at (559) 621-8062.



TALLERES SOBRE EL PLAN DE VIVIENDA

La Municipalided de Fresno realizará dos talleres sobre el Enmienda del Plan de Vivienda el 1 y el 8 de febrero del 2017. Los talleres se llevará a cabo en la Municipalidad/Fresno City Hall (ver detalles al final para la hora y la ubicación).

En abril del año 2016 el Concejo Municipal de Fresno actualizó y adoptó el Elemento de Vivienda. El Elemento de Vivienda es un documento de planificación requirido por el Departamento de Viviendas y Desarrollo Comunitario del Estado de California. Despues de recibir comentarios del Departamento de Viviendas y Desarrollo Comunitario del Estado de California, la Municipalidad de Fresno preparó un enmienda del Plan de Vivienda en Diciembre del 2016. Se solicitó comentario público sobre este enmienda borrador del Plan de Vivienda desde el 13 de diciembre del 2016 hasta el 13 de enero del 2017. El propósito de los talleres es revisar los comentarios públicos recebidos y las revisiones propuestas al enmienda del Plan de Vivienda.

Detalles de Los Talleres:

February 1, 2017, 6:00 p.m. o a partir de entonces Comisión de Planificación Sala Consistorial del Ayuntamiento, Segundo Piso 2600 Fresno Street, Fresno, CA 93721

February 8, 2017, 5:00 p.m. o a partir de entonces Comisión de Vivienda y Desarrollo Comunitario Fresno City Hall, Cuarto 2165, Segundo Piso, 2600 Fresno Street, Fresno, CA 93721

Para obtener información adicional sobre el proyecto propuesto, tomar contacto con la Ciudad de Fresno Departamento de Desarrollo y Gestión de los Recursos, Ayuntamiento, 2600 Fresno Street, Room 3065, Fresno, California, 93721, o Sophia Pagoulatos en at <u>sophia.pagoulatos@fresno.gov</u> (o por telefono: (559) 621-8062)



October 19, 2016

Mayor Ashley Swearengin 2600 Fresno Street, Room 2075 Fresno, CA 93721

Fresno City Council 2600 Fresno Street, Room 2097 Fresno, CA 93721

Sent via E-mail & U.S. Mail

RE: Council Agenda Item ID 16-1158, Downtown Development Code: Compliance with Housing Element Law Adequate Sites Requirements

Dear Mayor Swearengin and Councilmembers:

We are writing with respect to Council Agenda Item ID 16-1158, which includes a hearing by the City Council to consider adoption of the Downtown Development Code, to remind the City of its obligations under state housing element law to make sites available to meet the City's need for affordable housing pursuant to its regional housing needs allocation for the current housing element planning period and satisfy its unmet need for housing for the prior planning period.

The October 2016 Public Hearing Draft Downtown Development Code posted on the Council website for Agenda Item 16-1158 includes redline revisions that would allow downtown housing projects to obtain by right approval via a Zone Clearance permit for projects that are located Downtown, include a minimum of 16 total dwelling units, have a residential density of at least 20 dwelling units per acre, where at least 50% of the floor area is occupied by residential uses and which have no historic resources located onsite. City Planning Manager Dan Zack, during his presentation to Council as part of a workshop on the Downtown Development Code and City Housing Element on October 5, 2016, stated that staff believes these proposed revisions will satisfy the City's obligation to make sites available to satisfy the City's current RHNA and its unmet need for housing in a manner that satisfies the requirements of Government Code section 65583.2(h). Staff's assessment reflects an inaccurate interpretation of the City's obligations under State Housing Element Law for several reasons.

First, Section 65583.2(h) requires the City to make sites available to accommodate 100% of the un-accommodated need for housing for very low and low

Fresno City Council Page 2 October 19, 2016

income households by right on sites zoned with minimum density and development standards of 16 units per site, at least 20 units per acre and ensure that at least 50% of the sites allow only residential uses or require that residential uses occupy 50% of the total floor area of a mixed use project. The Downtown Development Code revisions do not require development projects to satisfy these standards on identified sites, but rather would allow them to obtain by right approval if they do.

Second, an attempt by the City to accommodate the portion of its RHNA that is not satisfied through its sites inventory and to meet its carry-over obligation solely through sites in the Downtown area would impermissibly exacerbate the concentration of sites for lower-income housing in areas of racially and ethnically concentrated poverty and economically distressed neighborhoods. As we explained to the City in our letter to the City dated July 7, 2016, high density sites identified in the Housing Element Sites Inventory are predominately located in and around Highway City, an economically disadvantaged "Inner City" area as designated by the City that lacks basic services and amenities, as well as in Racially and Ethnically Concentrated Areas of Poverty (R/ECAPs) in the Downtown, West Fresno, and Pinedale. Except for two locations within and adjacent to Pinedale, the Housing Element meanwhile contains *no* high density sites on or North of Herndon Avenue. As explained in our July 7th letter, these areas are characterized by deficient and absent infrastructure and services, including transit service and amenities to support walking and biking; a lack of retail options and health services; and high levels of pollution burden according to the EPA. The City must not further concentrate sites to meet its need for housing affordable to lower-income households in R/ECAPs and economically distressed neighborhoods and must instead make sites available in higher income and higher opportunity neighborhoods that currently lack such housing opportunities. Gov. Code § 65583(c)(5).

Finally, the City must make a diligent effort to achieve the participation of all economic segments of the community in its preparation and adoption of a housing element that substantially complies with state law. Government Code § 65583(c)(7). HCD's findings on the City's 2015-2023 Housing Element dated August 11, 2016 specifically direct the City to engage the community and "provide a variety of meaningful opportunities for input, beyond testimony at a public hearing" to develop revisions that bring the Housing Element into compliance with state law. The City's duty to engage the public in the development of revisions to the Housing Element includes revisions necessary to satisfy the City's RHNA and carry-over need and to comply with Section 65583.2(h). The City has not made efforts to engage the public in the development, including revisions to address is RHNA and carry-over need. Therefore, it is premature for the City to indicate that it adoption of the Draft Downtown Development Code redline revisions will satisfy its obligations under Section 65583.2(h) or other provisions of the housing element statute.

Fresno City Council Page 2 October 19, 2016

The City must prepare revisions to its Housing Element that identify sufficient adequate sites to satisfy its current RHNA as well as its carry-over obligation in accordance with Government Code section 65583.2(h) and address the Housing Element's other deficiencies as detailed in our previous written and oral comments to the City and by HCD in collaboration with residents and community stakeholders.

Please feel free to contact met at (559) 369-2786 to find a time to discuss this letter over the phone or in person.

Sincerely,

dwemer

Ashley E. Werner Attorney

Cc: Douglas Sloan, City Attorney Paul McDougall, HCD





December 7, 2016

Sophia Pagoulatos Development and Resource Management Department Long Range Planning Division Fresno City Hall, Rm. 3065 2600 Fresno Street, Fresno, CA 93721

Sent via Email

Re: 2015-2023 Housing Element Amendment

Dear Ms. Pagoulatos:

We are writing on behalf of our clients, Familias Addams por un Mejor Futuro, in response to the email sent by Amber Piona on December 2, 2016 entitled, "Housing Element amendment" and addressed to "Housing Element Stakeholders". The proposed public participation process for the Housing Element amendment is not sufficient. We ask that the City take steps to effectively engage the public.

The City must "make a diligent effort to achieve public participation of all economic segments of the community" in developing its housing element amendment. Gov. Code § 65583(c)(8). As stated in HCD's letters dated March 7, April 17, and August 11, 2016, the City must release draft revisions to the public for review and input <u>prior</u> to submission by HCD. The City's failure to do so for the drafts of the 2015-2023 "denied the public an important opportunity for public input" and violated its duty to make a diligent effort to engage the public in the development of the housing element pursuant to section 65583(c)(8). HCD, March 7, 2016 Letter, p. 4. The City must incorporate the input received at the resident and stakeholder workshops into the draft housing element revisions before releasing them for public review and allow adequate opportunity for public review of these revisions prior to submission to HCD in order to comply with the law's public engagement requirements.

As we noted to the City via written correspondence dated September 6, 2016, HCD emphasized in August 11th findings that the Housing Element does not comply with state law that:

"Throughout the housing element process, the City must engage the community, including organizations that represent lower-income and special needs households, by making information and revisions regularly available in a timely fashion and considering and incorporating comments where appropriate. Revisions should be well noticed and available prior to submitting the element to the Department. In addition, the City should provide a variety of meaningful opportunities for input, beyond testimony at a public hearing."

Accordingly, the City must ensure that opportunities to provide input on the housing element amendment are well-noticed. Any notices released by the City should be in terms that are easy to

Sophia Pagoulatos Page 2 December 7, 2016

understand for residents and stakeholders not versed in state housing element law and that encourage input. For instance, the email advisory mentioned above in this letter uses technical terminology like "Housing Need from Prior Housing Element Cycle (2015-2023)" that most residents and stakeholders are unlikely to understand and which will not effectively solicit input on the topic of the availability of sites for affordable housing.

In addition, the City must make efforts to inform residents of all income levels and stakeholders of the opportunity to provide input in ways other than email, which many low-income residents lack access to. Just four people attended the first public workshop on the housing element amendment on December 6, 2016. This poor attendance mirrors the poor attendance of the City's workshops on the draft housing element last fall, which the City also relied used email notices to advertise. Email announcements of public workshops are clearly not an effective or adequate method of achieving public participation in the housing element update process, especially if the announcements provide little advance notice of the meeting dates and use technical terminology. In order to comply with Government Code section 65883(c)(8), the City must modify and supplement its efforts to inform the public of the opportunity to provide input on the housing element amendment in a manner designed to *actually* achieve public participation.

As we have recommended in the past, we suggest that the City use local foreign language media, such as Univision, Radio Bilingue, and Hmong TV -- which reach thousands of low-income residents on a daily basis and provide free advertising for community-oriented events -- to encourage the public to attend public workshops. We also suggest that the City directly inform resident leaders of the opportunity to provide input and request that they inform their networks of the opportunity, and that the City partner with schools and local non-profits to hold public workshops in conjunction with regularly scheduled meetings which are attended by residents. Please let us know if we can assist the City in implementing these recommendations by providing the City with contact or other information.

The Housing Element Amendment process must also allow and encourage the public to provide input and incorporate input on all areas of the 2015-2023 Housing Element which are currently deficient in order for the City's to substantially comply with state Housing Element Law. The City's December 2nd email states that the City "is beginning the process of amending its adopted Housing Element to incorporate changes in 3 areas" – the "Mobile Home Park Conservation Program," "Equitable Communities Program," and "Housing Need from Prior Housing Element Cycle (2008-2015)" -- and informs recipients that they may provide input on these topics by submitting written comments to the City by email or at City Hall and by attending one of three public workshops. Yet the Housing Element's deficiencies include not only but extend beyond the topic areas listed in the December 2nd email.

In addition to deficiencies in the topic areas listed, as described in our July 7, 2016 comments, the Housing Element deficiencies include but are not limited to its failure to (1) identify adequate sites to meet the need for housing affordable to all income groups for the current planning; (2) include program actions to zone sites to meet the need for affordable housing, including outside of racially and ethnically concentrated areas of poverty and economically distressed areas and in high opportunity neighborhoods; and (3) analyze the special housing needs of the population, including the needs of Limited English Proficient speakers and undocumented residents. The City's housing element amendment process must not limit input to the three topic areas identified

Sophia Pagoulatos Page 2 December 7, 2016

in the City's December 2nd email but must allow and encourage input on *all* aspects of the 2015-2023 Housing Element which do not currently comply with state law. For your convenience, attached hereto are our comments on the 2015-2023 Housing Element dated July 7, 2016 which identify deficiencies with the Housing Element and provide recommendations for revisions to address those deficiencies. In addition, we have attached our letter to the City dated October 19, 2016 regarding the requirements established by Government Code section 65583.2(h) for sites identified by the City to satisfy its carry-over obligation.

Please contact me at my office at (559) 369-2786 if you have any questions or would like to discuss this letter over the phone or in person.

Sincerely,

Swemer

Ashley Werner Atttorney Leadership Counsel for Justice and Accountability

Il Fer

Valerie Feldman Attorney Public Interest Law Project

cc: Mayor Ashley Swearengin
 Councilmember Esmeralda Soria, District 1
 Councilmember Steve Brandau, District 2
 Councilmember Oliver Baines, District 3
 Councilmember Paul Caprioglio, District 4
 Councilmember Sal Quintero, District 5
 Councilmember Lee Brand, District 6
 Councilmember Clint Olivier, District 7
 Douglas Sloan, City Attorney
 Paul McDougall, California Department of Housing and Community Development

January 12, 2017

Sophia Pagoulatos Development and Resource Management Department Long Range Planning Division CITY OF FRESNO 2600 Fresno Street Fresno, CA 93721

RE: Comments on the City of Fresno's Revised Housing Element Public Draft 2015-2023

Dear Ms. Pagoulatos:

We are writing to make comments on the City of Fresno's Housing Element Revised Public Draft 2015-2023. Thank you for the opportunity to submit comments and for your attention to them.

There is a big need for and lack of access for affordable housing for people of low income and good quality places throughout the city. Many residents struggle to pay rent and the cost of utilities. They live in apartments in poor conditions that threaten their health. They encounter special barriers to access safe and fair-priced homes because of their immigration status, language, or other factors. They live in neighborhoods in south Fresno where they lack access to basic infrastructure and where there is more air pollution due to the city's lack of attention in these places and the lack of affordable housing opportunities in locations with more resources like north Fresno. For this reason, it is very important for us that the City prepare and implement a Housing Element that effectively eliminates barriers to fair housing for all residents, regardless of the level of income or wealth.

1. Public Process

It is critical that the City truly seeks the opinions of residents about their needs and priorities related to housing to prepare their housing element. The City did not do enough to inform the public about the opportunity to contribute to the revision of the housing element. Many residents would like to provide their opinion but do not know of the opportunity to do so. The City should extend the opportunity for comment because most of the public comment period was during the holidays when many people were traveling and with their family. Also, the City should share the opportunity with parents who participate in school councils and coffee hours and use other effective ways to solicit information from the public.

Sophia Pagoulatos January 12, 2017 Page 2

2. Housing Needs for Immigrants That Are Not Documented

The Housing Element Revised Draft does not recognize barriers to fair and good-quality housing that non-legal immigrants (undocumented immigrants) have. These people work, pay taxes, and should have the same opportunity as other people. The Housing Element should recognize the following barriers and include the following programs and commitments to respond to the needs of this population:

- Analyze the housing needs of undocumented people.
- To the extent possible, open all housing assistance programs to undocumented persons. People without citizenship or a social security number cannot benefit from almost all the programs that exists in Fresno to help in access to affordable housing.
- Create a help program for the purchase of homes for people with documentation through help with down payment and low interest loans. Previously, there was a program like this for people with an ITIN number, but it was eliminated. A program like this is especially important for undocumented people because they have a difficult time getting good credit because they lack a social security number. Also, it is very difficult to save the amount of money needed for a cash down payment.
- Eliminate the City of Fresno's requirement that people without a social security card pay a deposit to the City for water service. Undocumented people are often very low income and the extra payment for water service is even harder to pay.

3. Need for Investment in Low Income Disadvantaged Communities and the Creation for Affordable Housing.

Many of us have lived in neighborhoods located in South Fresno and Central Fresno with many needs for many years, but have seen no change. There should not be a difference between the districts of Fresno in terms of access to basic resources - sidewalks, lights, drainage, parks, supermarkets, health clinics, etc. – and access to affordable prices and good quality housing. We are all humans with the similar needs, dreams, rights and ambition, although some earn more. This means that the city and the housing element should have clear and strong programs to eliminate the shortcomings of infrastructure and services in disadvantaged districts in south Fresno and should believe opportunities that no longer exist in neighborhoods located North of Fresno, where these resources if they exist, for housing of people of every income level.

We recommend that:

- *Clear* commitments are included to create opportunities for housing at affordable prices on all sides of the city.
- Re-introduce the program that analyzes and prioritizes eliminating barriers to infrastructure in Program 27. The draft eliminates this commitment without explaining why, but was the most clear commitment, and should be included.

Sophia Pagoulatos January 12, 2017 Page 3

- The City should not allow or put business that do harm within neighborhoods. This includes recycling facilities and factories that emit pollution and generate traffic from trucks. There are many facilities already in neighborhoods in South Fresno that cause harm the quality of life. Fresno should change its rules and zoning to not allow more of these facilities be located within our neighborhoods and should make and implement the industrial compatibility study it promised to make as soon as possible to make a plan to eliminate industrial facilities conflicting with neighborhoods and the wellbeing of the community. Housing element should include a commitment to do this study within a year and implement it immediately.
- 4. Programs for Mobile Home Owners and Residents

The mobile home residents often pay more than half of their income for rent and also the high cost of utilities and often lack of money to properly maintain their trailers. The Housing Element should include the following:

- Clear commitments from the City that it will take action to help with the maintenance of the rent and utilities for the mobile homes. Program 10A only contains commitments from the City to give information to others about resources that exist to help but does not include a commitment from the City itself on how it's going to help directly.
- Policies to protect tenants from mobile homes and/or the land under their mobile home against rent price increases, including a rent control program. Every year, rent in mobile home parks in Fresno increases, but residents' earnings do not rise as well. Then, each year, it is more difficult to pay the rent.
- Programs to support with the remodeling of mobile homes and help with the purchase of land where the mobile homes are parked.

Thank you for your attention to this letter.

We wait for your response,

El 12 de enero de 2017

Sophia Pagoulatos Development and Resource Management Department Long Range Planning Division Fresno City Hall 2600 Fresno Street Fresno CA 93721

RE: Comentarios sobre el Borrador Público de la Revisión del Elemento de Viviendas de 2015-2023 de la Ciudad de Fresno

Querida Sr. Pagoulatos:

Escribimos para hacer comentarios sobre el Boarrador Público del la Revisión del Elemento de Viviendas de 2015-2023 de la Ciudad de Fresno. Gracias por la oportunidad de submitir comentarios y por su atencción a ellos.

Hay un grand necesidad para y falta de aceso a viviendas de precios acesibles a personas de bajos ingresos y de buena calidad en lugares a través de la ciudad. Muchismas residentes tienen que luchar para pagar la renta y la costa de utilidades. Viven en departamentos rentales en pesimas condiciones que amenzan la salud. Encuentran barreras especiales a accede a vivendas seguras y de precios justos por razon de su status de inmigracción, idioma, o otro factor. Y viven en barrios en el sur de Fresno que faltan aceso a infrastructura basica y donde haya más contaminacción debido a la poca atencion pagado por la ciudad en estos lugares y la falta de oportunitidades de viviendas de precios acesibles en lugares en el norte de Fresno con más recursos. Por eso, es muy importante a nosotros que la Ciudad prepare y implemente un Elemento de Viviendas que realamente elimina las barreras al aceso a viviendas justas para todos residentes, sin importa el nivel de ingreso o riqueza.

1. Proceso Público

Es crítico que la Ciudad verdaderamete busca las opiniones de residentes sobre sus necesidades y prioridades relacionado a viviendas para preparar su elemento de viviendas. La Ciudad no hizo suficiente para informar el público sobre la oportunidad de contribuir a la revisión del elemento de viviendas. A muchisimas residentes les gustarían proporcionar sus opiniones pero no saben de la oportunidad de hacerlo. La Ciudad debería extender la oportunidad de dar comentarios, porque la mayoría del periodo de comentario público fue durante los feriados cuando muchas personas están viajando y con su familia. También, la Ciudad debería compartir la oportunidad con padres que participen en los concejales y horas de cafés de las escuelas y usar otros maneras efectivas de solicitar información del público.

2. Necesidades de Viviendas de Inmigrantes Que No Son Documentados

El Borrador de la Revisión del Elemento de Viviendas no reconoce las barreras a aceso de viviendas a precios justos y de buena calidad que tienen inmigrantes sin estatus legal (inmigrantes no documentados). Estos personas trabajan, pagan impuestos, y deberían tener la misma oportunidad a otros personas. El Elemento de Viviendas debería de reconocer las siguientes barreras e incluir los siguientes programas y compromisos para responder a las necesidades de esta población:

• Analysar las necesidades de viviendas de personas sin documentos.

- En la medida que es posible, abre todos los programas de ayuda en temas de viviendas a personas no documentados. Personas sin ciudadanía o un numero de seguridad social no pueden beneficiar de casi todos los programas que existen en Fresno para ayudar en el acceso a viviendas de precios acesibles.
- Creer un programa de ayuda para la compra de casas para personas sin documentaccion, a través de ayuda con la engancha y préstamos de bajo interés. Anteriormente, existen un programa así para personas con un numero ITIN, pero se eliminó. Un programa así es especialmente importante para personas no documentados, porque tienen mucho dificultad en obtener crédito en términos buenos por falta de un numero de seguro social. También, es muy difícil ahorrar el dinero por la engancha todo en efectivo.
- Elimina el requisito de la Ciudad de Fresno de que personas sin un numero de seguridad social paga un deposito a la Ciudad para tener servicio de agua. Personas no documentados, a menudo, son de muy bajos ingresos y el pago extra para servicio de agua es más aún dificil pagar.

3. Necesidad de Invertamiento en Barrios Desfavorecidas y Creación de Oportunidades de Viviendas de Precios Accesibles en Barrios Con Más Oportunidades

Muchos de nosotros han vividos en barrios en el sur de Fresno y Fresno central con muchas necesidades por muchos años, pero no hemos visto cambio. No debería ser diferencia entre los barrios de Fresno en términos de aceso a recursos básicos – banquetas, luces, drenaje, parques, supermercados, clinicas de salud, etc. --- y de aceso a viviendas de precios acesibles y de buena calidad. Todos somos humanos con las mismas necesidades, visión, derechos y ambición, aunque unos ganen más. Esto significa que la Ciudad y el Elemento de Vivienda debería de tener programas claros y fuertes para eliminar las deficiencias de infrastructura y servicios en barrios desfavorecidas en el sur de Fresno y *también* debería de creer oportunidades que ya no existen en barrios en el norte de Fresno, donde estos recursos si existen, para viviendas para personas de cada nivel de ingreso.

Recomendamos que:

- Incluir compromisos *claros* para crear oportunidades de viviendas a precios acesibles en todos lados de la Ciudad.
- Re-incluya el programa de analysar y prioritizar la eliminacción de barreras a infrastructura en el Programa 27. El Borrador elimina el este compromiso sin explicar porque, pero fue lo compromise lo más claro del programa y debería ser incluido.
- No permiten o ponen negocios que causan daño dentro de los barrios. Esto incluye facilidades de reciclaje y fabrícas que emiten pollución y generan trafico de camiones. Hay muchas facilidades así en barrios en el sur de Fresno que causan daño a la calidad de vida. La Ciudad de Fresno deberián de cambiar sus reglas y zonificcación para no permitir que más de ellos ubican dentro de nuestros barrios y deberían hacer y implementar el Estudio de la Compatibilidad de Industrias que lo prometió hacer lo más pronto possible para hacer un plan de como va a eliminar conflictos entre facilidades industriales y la buen estar de la comunidad. El Elemento de Viviendas debería de incluir un compromiso de hacer esto estudio dentro de un año y implementarlo inmediatamente.
- 4. Programas para los Duaños y Residentes de Casas Mobiles

Los residentes de casas mobiles a menudo pagan más de la mitad de sus ingresos para la renta y también el alto costo de utilidades y muchas veces faltan el dinero para mantener adequadamente sus trailers. El Elemento de Viviendas debería incluirlo siguente:

- Compromisos claros de la Ciudad de tomar acción que ayudará con el maintainamiento de y la renta y utilidades para las casas mobiles. El Programa 10A solamente contiene compromisos de la ciudad de dar informacción a otros sobre recursos que existen para ayudar pero no incluya un compromise sobre acción la Ciudad misma va a tomar que va a ayudar directamente.
- Políticas para proteger inquilinos de casas mobiles y/o la tierra debajo su casa mobil en contra de aumentas del precio de la renta, incluso un programa de control de rentas. Cada año, se aumenta la renta en parques de casas mobiles en Fresno, pero las ganancias de los residentes no suben igualmente. Entonces, cada año, es más dificll pagar la renta.
- Programas para apoyar con la remodelación de casa mobiles y ayuda para la compra de la tierra donde casas mobiles están estacionados.

Gracias por su attención a esta carta. Esperamos su respuesta.

Doty My clautía Adriana Gulience Konto Carler Virginia Zaragoza Guillermina Leon Reyna Lein Margune Saluador Alejanolro d. Zülmer B. Monica Vidal Croz. HYNUHPS CUZ Clique Santos Jase Galindo consuelo detata2 Teresa Pablo Di92 Sergio Leon Vasgere fino Forez G. Bosilio aquidar Illaria del Carmen Padron

Sinceremente, Estate Distrito 7 Rosalina Gran Distrito 3 PORTANA FIGUERIA DISTRITO 3 PORTANA FIGUERIA DISTRITO 7 Plandia Valder Distrito 7 Rosa tagoya Distrito 7 Naria Distrito 7

Sophia Pagoulatos, Planning Manager Development and Resource Management Department Long Range Planning Division Fresno City Hall, Rm. 3065 2600 Fresno Street, Fresno, CA 93721

January 13, 2017

Re: City of Fresno 2015-2023 Housing Element Amendment December 2016 Public Review Draft

Dear Ms. Pagoulatos:

We are writing on behalf of our clients, Familias Addams por un Mejor Futuro, Rosalina Carson, and Rosalba Cardenas, with respect to the City of Fresno's 2015-2023 Housing Element Amendment December 2016 Public Review Draft (Draft Amendment). We provide these comments in order to assist the City in developing a final housing element that substantially complies with the requirements of state Housing Element Law and furthers the "early attainment of decent housing and a suitable living environment" for every Fresnan, as envisioned by the Legislature. Gov. Code § 65580(a).

1. <u>The City Continues to Flout the Housing Element Statute's Public Process</u> <u>Requirements</u>

After failing to meet the statutory deadline to adopt a valid housing element by December 31, 2015, the City's hurry to seek HCD's approval of its housing element, resulted in the City repeatedly failing to make a diligent effort to include the public in the housing element's development in violation of Government Code section 65583(c)(8). See HCD's March 7, April 7, and August 11, 2016; Leadership Counsel & Public Interest Law Project letters dated February 6 and 26, March 31, April 21, July 7, 2016. HCD's March 7th letter to the City found that the City "denied the public an important opportunity for public input' by submitting its January Draft Housing Element to the state prior to releasing a draft to the public for review and comment. Nevertheless, the City developed and submitted multiple additional draft housing element revisions to the state with little or no prior public review following HCD's issuance of its March 7th letter. HCD's August 11th letter on the City's adopted Housing Element emphasizes that the City "must engage the community" and "provide a variety of meaningful opportunities for input, beyond testimony at a public hearing."

Despite HCD's clear and repeated direction to the City to engage the public, the City has continued to demonstrate a lack of regard for the Housing Element Statute's public process requirements in the development of its Housing Element Amendment. The City noticed its three public workshops for the Draft Amendment just a few days before the first workshop. The email sent by the City to notify stakeholders used technical terminology (e.g., "Housing Need from Prior Housing Element Cycle (2015-2023)") not readily understandable to the general public.

Sophia Pagoulatos, Planning Manager Page 2 January 11, 2017

We advised the City in written correspondence dated December 7, 2016 that notices from the City relating to the housing element update must use clear language that is accessible to residents and must modify its efforts to achieve public participation, particularly due to the City's poor track record of attaining public participation through email notices in the previous housing element workshops. Exhibit A, attached hereto.

The City's efforts to date to obtain public input into the Draft Amendment do not meet the Government Code's standard. The City's previous efforts related to the current Adopted Housing Element, including workshops hosted by the City last fall do not substitute for public engagement in the Housing Element Amendment process, as City staff suggested at the stakeholder workshop. We urge the City to undertake additional efforts to provide meaningful opportunities for public input into the preparation of the final Housing Element Amendment that reach a greater number and cross-section of residents and stakeholders, including low-income residents with the greatest housing needs We have provided various recommendations in our December 7, 2016 comment letter and other comment letters we have issued to the City pertaining to the 2015-2023 Housing Element for free and low-cost efforts the City can make to engage the public. We encourage the City to consider and utilize those recommendations.

The City also fell short of state law's standards by releasing a draft housing element amendment prior to the completion of public workshops for the amendment. Several residents and commissioners expressed their concern at the City's stakeholder workshop over the City's release of the Draft Amendment before seeking any public input on it.¹ Staff indicated that the timing of the release was a response to requirements of the state to amend their housing element. Yet HCD clearly stated in its August 11th letter and in its previous letters that the City must make diligent efforts to include the public in the **development** of its housing element.

The City further impeded public participation in the development of the Draft Amendment by releasing the Draft for a 30-day comment period during the middle of the holidays, with a comment period of December 13, 2016 to January 13, 2017. HCDC Commissioner Barbara Fiske asked staff at the stakeholder workshop if it could extend the public comment period beyond this period, noting that it is an "unusual time to ask community members and non-profits to engage people on housing." Staff indicated that they would not extend the comment period, but that there would be "public hearings" in March when the public could comment further. The City's actions and statements directly conflict with the direction provided by HCD that the City must make "meaningful opportunities for input, beyond testimony at a public hearing" available for residents.

The City continues to fall short of meeting the law's requirement to make a diligent effort to engage residents of all income levels, preventing the City from developing a housing element that addresses the housing needs of *all* residents.

¹ As West Fresno resident Brunette Harris stated regarding the draft, "The City is supposed to get public input *before* making the plan. How is it that the City can come and plan things in a community, and they don't ask us what we want?"

Sophia Pagoulatos, Planning Manager Page 3 January 11, 2017

2. Draft Revisions Ignore Deficiencies Raised in Other Comment Letters.

The Draft Amendment ignores deficiencies in the Adopted Element raised in previous comment letters that we have submitted, including in letters dated February 6 and 26, March 31, April 21, July 7, 2016. In addition to the deficiencies discussed in this letter below, the deficiencies that the Draft Amendment does not address include but are not limited to the following:

- Failure to analyze and address the needs of household with special housing needs, including in particular large households, single-parents households, non-English and Limited English Proficient speakers, immigrants, and undocumented residents.
- Failure to analyze and address barriers to affordable housing.
- Failure to demonstrate that each of the programs will achieve beneficial impacts within the planning period through the inclusion of specific action steps and time frames for implementation.
- Failure to address governmental constraints on the maintenance and development of affordable housing.
- Failure to address the findings of the 2016 Analysis of Impediments to Fair Housing.

Despite repeated requests by the public for the City to address these deficiencies, the Draft Amendment does not. The City must prepare a revised draft amendment that addresses the deficiencies raised in previous public comment letters before it may be found in compliance with state Housing Element Law.

3. The Inventory Remains Inadequate to Meet the Housing Needs of the Current RHNA and Carry-over from the 2008-2013 RHNA.

a. Carry-over Calculation

The December Draft's carry-over calculation begins with the carry-over calculation² that HCD includes in its November letter regarding the City's Adopted Element - 6,476 units for low, very-low and extremely low income households. The City then reduces the carry-over by taking credit for affordable housing permitted or constructed during the last planning period without identifying the development projects by name or location. For approximately 738 units of affordable housing the City provides no information about the projects in order for the public to verify the project and the affordability of the sites. Simply referring to the Annual Progress Reports for the years indicated on Table 3-4 does not provide adequate information for the public or HCD to verify these units can be credited against the City's carry-over obligation. For

² The City refers to the calculation of the unmet need that must be accommodated in the current housing element with several different terms: the unmet need and the roll-over. We refer to the same with the term "carry-over." The calculation is completed by determining the RHNA for the applicable income levels for the past planning period, then subtracting the number of units approved or constructed by income level from the RHNA, then subtract the number of sites that could be accommodated on sites identified in the housing element for the previous planning period, then subtract any sites re-zoned to meet the housing needs during the last planning period. See HCD's Memorandum AB1233, Updated June 3, 2010.

Sophia Pagoulatos, Planning Manager Page 4 January 11, 2017

example, when HCD calculated the City's carry-over at 6, 476 units, HCD gave the City credit for 1,740 units for the 2008-2013 planning period based on sites identified and available in an inventory in 2008 and 2009 Adopted Housing Elements and for units approved or constructed during the same time frame. It is unclear, and therefore problematic, whether the City is taking credit for some of the same units that HCD has already given the City credit for constructing or approving in its calculation of 6,476 carry-over units.

For the years 2013 to 2015, City takes credit for units approved or constructed and does identify the name of the project along with the number of units by income level. But there are errors in some of total units that indicates these numbers may not be reliable. For example, for 2013 the draft element includes a project called Fultonia West with 34 units affordable for extremely-low or very-low income and 10 units affordable for low income households and one unit affordable to moderate income households. The corresponding 2013 Annual Progress Report lists the Fultonia West development as including 13 units affordable for low income and 19 units affordable for moderate income households. This error, and any others, must be corrected in order to determine whether the City can reduce its carry-over from HCD's 6,476 units.

b. Carry-over site specifications

1.Size

The December draft element correctly re-states the law regarding the specific requirements of site re-zoned to accommodate the unmet need from the prior planning period: the site must allow development by right on a site that can accommodate at least 16 units and permits a density of at least 20 dwelling units to the acre. Fifty percent of the sites must allow only residential use, unless a mixed use site allows 100 percent residential and require that residential use occupy at least 50 percent of the floor space. Government Code § 65583.2(h). The draft element goes on to state on p. 3-27 that six parcels with a capacity of less than 16 units are included in the carry-over inventory. (Appendix B-2) On p. 6-17 of the draft element it states that 7 of the parcels in the carry-over inventory have a capacity for less than 16 units per acre. Notwithstanding the inconsistency between the statements, and a review of Appendix B-3 supports at least 7 parcels with a capacity of less than 16 units, no site with a capacity of less than 16 units per acre can be used to accommodate the unmet housing need from the prior planning period. No exceptions exist in the statute to include sites with a smaller capacity.

2.By Right

Excluding the parcels that do not meet the requirement that sites re-zoned to address the carry-over accommodate at least sixteen units can be accomplished when the draft housing element is modified to incorporate the public comments the City receives prior to submitting the draft to HCD. The more difficult challenge is to demonstrate that all of the carry-over sites allow by right development. By right is typically defined as development that is not required to seek any discretionary approvals. Gov. Code § 65583.2(i). The City's Development Code indicates zone clearance, a ministerial review to determine if a residential development meets all applicable standards, is available for single family homes and single duplexes and all other

Sophia Pagoulatos, Planning Manager Page 5 January 11, 2017 developments must seek a development permit. §15-5203. The development permit process is not a ministerial process and allows for discretionary review of a development.

The Draft Amendment contends in Chapter 3, page 24, that projects subject to the Downtown Development Code ("DDC") are subject only to a zone clearance process. However, as we explained to the City prior to the City's adoption of the DDC in correspondence dated October 19, 2016, attached hereto as Exhibit B, the DDC allows projects located in certain areas of the Downtown to obtain zone clearance approvals only if they have a residential density of 20 units per acre, where at least 50% of the floor area is occupied by residential uses and which have no historic uses on site. Government Code section 65583.2(h), however, requires that the City identify sites to meet its carry-over need where *only* projects meeting the requirements established by that section are permitted. The DDC does not meet this standard, because it does not *require* development projects to satisfy the standards contained in section 65583.2(h) on the sites identified but *allows* them to proceed with zone clearance if they do. The distinction between the Government Code's requirements and the DDC's provisions is significant: the Government Code requires that the City identify sites where projects must meet the minimum density and development standards and may proceed only subject to a zone clearance in order to ensure that projects that proceed on those sites in fact address the city's unmet need for housing for lower-income residents from the prior planning period.

3.Capacity

The City's recent modifications increasing permitted densities and height limits in the downtown area are a recent change and there is no development pattern for the City to rely on to support the estimated capacity included for the sites on the carry-over inventory (Appendix B-2). The City relies on the projected capacity of several proposed projects but cannot point to development patterns that support calculating future capacity on the downtown sites at 283 units/acre - Table 3-9, on page 3-24 and 3-25, gives examples of affordable housing in the past that had a build out averaging 18.9 units a floor in a 2 or 3 story development, the new height limits have no track record and assuming that all projects that **can** build out at 10 or 15 stories **will do so** is speculative and not an adequate analysis to support the capacity included in the inventory.

c. Current RHNA Inventory

1. Underutilized Sites

Non-vacant parcels are included in both the carry-over inventory and 2013-2023 RHNA inventory as is permitted if the housing element includes a comprehensive analysis of the development potential during the planning period on the non-vacant sites. Gov. Code § 65583.2(g). ³ In the Draft Amendment inventories, the current use of the non-vacant parcels is identified but this falls short of the analysis required by law. As HCD's building blocks explains the analysis must assess whether non-vacant or underutilized sites can be realistically developed

³ This analyses is required for all non-vacant sites whether the site is identified to meet the 2015-2023 RHNA or the unmet housing need from the last planning period.

Sophia Pagoulatos, Planning Manager Page 6 January 11, 2017 within the planning period. Further an

within the planning period. Further analysis is necessary for sites in both the carry-over and current RHNA inventories to determine whether re-development of these non-vacant sites is realistic during the remaining time in the planning period. The City's inventory include non-vacant parcels that include operating businesses, including a church, and the City must complete the analysis of the specific sites and their realistic development potential and not simply identify what the current use is on the site.

2.Site Capacity

As indicated in previous comment letters the capacity of the City's identified sites to accommodate housing affordable to lower income households is greatly overstated on large sites of over 10 acres in size. The available funding sources and past development patterns do not support affordable residential projects developing at 30 units/acre on thirty acres resulting in 913 affordable units on one site. See parcel 2027 in Inventory B-1, Appendix B. The City uses one example of an affordable residential development on a large site, the proposed Fracher project which will support 440 affordable units on 91 acres on p. 3-15. That results in a development of less than 20 units/acre and does not support the development predictions of other large sites at 30 units/acre and higher. The capacity calculation for large sites, more than 10 acres in size, overstates the actual development capacity because of available financing for affordable housing. On the City's list of TCAC funded projects on p. 4-28, only two of the 34 developments built with tax credits has more than 250 units. The lack of availability of tax credit financing for developments of over 250 units poses limit on the development of large sites for affordable housing. And by including such large sites, which cannot compete the available funding for affordable housing in the inventory, the City has created a constraint on the production of affordable housing.

3.Mixed Use Sites

The Draft Amendment identifies a specifics' that would allow some of the mixed use sites to allow commercial-only development on p. 3-9 (projects less than 20,000 sq. ft, beyond a certain distance to a BRT route, and for projects with a development permit application before 2019). These sites do not belong in the inventory identified to meet residential housing needs, and although the parcels that meet the first two criteria should be somewhat easy to isolate and remove from the B-1 and B-2 inventories, it is unclear how to identify the sites that may submit a development application between now and 2019.

4. Governmental Constraints

The site inventory for the Draft Amendment includes numerous parcels indentified to meet the housing needs of lower income households that are ten acres or greater in size, including parcels over 20 acres in size. The decision to identify sites for affordable housing development that cannot compete for tax credit financing because of the size of the parcels and the number of units on one parcel. This is a constraint on the development of affordable housing that the City has chosen to impose. Because the City is required to identify any governmental constraints on development and remove those constraints, the City must either remove the constraint by identifying parcels for affordable housing that can compete for tax credit financing,

Sophia Pagoulatos, Planning Manager Page 7 January 11, 2017

or adopt a program to commit City funds to develop these sites for affordable housing. All of he sites in the inventory should suitable and available for residential development within the current planning period, a phasing plan to help large size parcels develop for affordable housing limits the development potential during the current planning period and is an inadequate mitigation to this self-imposed constraint on development.

5. The Draft Revisions Exacerbate the Unlawful Concentration of Sites for Affordable Housing in R/ECAPs and Economically Disadvantaged Neighborhoods

As noted in our previous letters, the high-density sites identified in the Housing Element Sites Inventory to meet the housing needs of lower income households are located almost entirely in, or immediately adjacent to, racially and ethnically concentrated areas of poverty (R/ECAPs) and economically distressed neighborhoods that lack access to essential infrastructure, services, and amenities and that are disproportionately exposed to multiple sources of pollution, and that a revised housing element must include programmatic commitments to rezone sites to higher densities in higher income and higher opportunity areas.. HCD's August 11th letter also states that a revised housing element should include a "specific commitment to rezone more housing choices in high opportunity areas."

Nevertheless, the Draft Amendment does nothing to identify or commit the City to rezone sites for affordable housing in high opportunity areas. In fact, the City proposes in the Draft Amendment to meet *100%* of its carry-over need with sites located in an R/ECAP, the Downtown. p. 3-26. The City's persistence in refusing to make sites available to meet the need for housing affordable to lower income residents outside of R/ECAPs and low income neighborhoods lacking critical infrastructure and services violates the Housing Element Law's requirement that jurisdictions "[p]romote housing opportunities for all persons" regardless of protected class status. § 65583(c)(5) and other state and federal laws prohibiting housing discrimination. 42 U.S.C. § 2000d; 42 U.S.C. 3601, *et seq.*; Gov. Code §§ 11135, 12900, 65008.

In fact the Draft Amendment's only analysis of racially and ethnically concentrated areas of poverty is to determine that these concentrations of poverty occur in certain areas because of the proximity of these areas to transportation. p.3-31. Although this response is insufficient and fails to assess Fresno's status as the most segregated city in America, the next logical step would be to identify a program, including specific actions, to zone sites and provide incentives for affordable housing development and increase the access to transportation in other areas of the City in order to de-concentrate poverty. Since the City is currently updating its transportation system network, the City could include a program in a revised Draft Amendment that includes a commitment to analyze the impact of the transportation network on affordable housing opportunities and extend or modify the network as necessary to eliminate transit-related barriers to fair housing identified.

The City must identify sites or include a program to rezone sites to meet the need for housing affordable to lower-income residents outside of R/ECAPs and economically distressed neighborhoods and in higher income and higher opportunity neighborhoods that currently lack affordable housing options.

Sophia Pagoulatos, Planning Manager Page 8 January 11, 2017

6. Additional Analysis is Required to Conserve the Existing Housing Stock

The City has identified numerous efforts to redevelop sites in the downtown area. As an R/ECAP, the Downtown is disproportionately comprised of low, very-low, and extremely-low income residents compared to the City as whole. The Housing Element indicates that lower-income residents face extremely high levels of housing cost burden, including 92.9% of ELI, 82.7% of VLI, and 59.5% of LI renter households. Thus, residents in the Downtown subject to revitalization efforts are extremely vulnerable to price increases resulting from sustained investment in the area by the City. The City's revitalization efforts therefore may give rise to a governmental barrier to affordable housing and must be accompanied by programs in the housing element to prevent the displacement of existing residents and to maintain the existing stock of housing in these neighborhoods. These include but are not limited to implementation of the Anti-Displacement Task Force identified in the Downtown Neighborhoods Communities Plans; requirements that City property sold for private development include housing affordable to ELI, VLI, and LI residents; inclusionary zoning requirements; rent control; and/or other mechanisms to ensure long-term affordability for existing lower-income residents.

7. The Draft Revisions Fail to Rectify the Housing Element's Programmatic Deficiencies

As we explained in previous comments, programs contained in the Housing Element and its various draft iterations lack the specificity and "specific action steps" necessary to demonstrate that those programs will result in beneficial impacts on the City's housing goals within the planning period as required by the Housing Element Law. § 65583(c); HCD's Building Blocks for Effective Housing Elements. HCD's August 11th letter states that the Housing Element must include "additional revisions to assure a beneficial impact towards Fresno's goals and objectives" and specifically identifies Program 10A (Mobile Home Parks) and Program 27 (Equitable Communities) as requiring revision. The City's proposed revisions to fail to rectify these deficiencies.

a. Program 10A - Mobile Home Parks

The revisions to Program 10A represent a positive but insufficient step towards compliance with the Housing Element Law's beneficial impact requirement. The City's commitment to provide assistance with funding applications should specify a target number of applications with which the City will assist. In addition, instead of simply making a list of organizations that "can assist in the preservation of mobile home units," the City should commit to take specific action itself to facilitate the preservation of these units. This may, for example, take the form of conducting a assessment of housing-related needs in mobile home parks through communications with residents and owners, identifying city, state, federal, and private resources available to address those needs, and identifying actions the City will take to use the resources and policy-options available to it to address those needs.

b. Program 16 Requires Action in Response to Survey Results.

The Draft Amendment includes Program 16 to monitor development on sites identified in the inventory but does not identify any action or commitment that the City will take based on

Sophia Pagoulatos, Planning Manager

Page 9

January 11, 2017

the outcome of the survey. For all of the reasons stated above regarding large parcels included in the inventory, it is an important step to monitor the actual development of these sites for affordable housing. However, the housing element must also identify an action the City will take if survey results show that challenges exist to the development of these sites as affordable housing.

c. Programs Needed to Prevent Displacememnt Activity.

The draft element described the comprehensive plans the City is taking to encourage new development in the downtown area. pp. 3-23 to 3-28. As discussed above, these efforts toward revitalization in the downtown area must be paired with efforts to prevent the displacement of existing housing in and around the downtown area not only as a direct result of identifying non-vacant sites in the City's inventory but also due to increased housing costs associated in the surrounding area.

a. Program 27 – Equitable Communities

The City's proposed revisions to Program 27 fail to include "specific action steps and timelines" that "assure a beneficial impact" on the City's housing goals, as HCD's August 11th letter directed, and in fact would undermine the program's goal of the equitable distribution of housing and investment by eliminating the program components which are most likely to result in a beneficial impact due to the specificity of the actions, outcomes and timelines of those programs. The City must modify its proposed revisions to Program 27 to assure that the program will result in a beneficial impact pursuant to section 65583(c).

i. The Draft Revisions Do Not Enhance but In Fact Weaken Program 27's Commitment to Facilitate Investment in Older Neighborhoods

The Draft Revision's modifications relating to public and private investment priorities do not include specific action steps necessary to result in a beneficial impact on the City's goal of investment in older neighborhoods but rather consist of broadly worded proposals not tied to a clear outcome and the elimination of Program 27's strongest commitments.

The first bullet point included under Program 27 in the Draft Revisions states that the City will:

"Publish a General Plan Annual Report every December which will detail the location of public investments...in addition to the location of building permit activity by sector as a metric of private investment."

The Draft Revision's proposal to provide information about the location of investment nor does not act to achieve the stated goal of equitable distribution of housing and investment during the planning period. Gathering information to inform a further action would be relevant, but only gathering information does not result in equitable distribution.

The second bullet point included under Draft Revision Program 27 proposes to, "Establish a General Plan Implementation Committee...to review progress on the priorities established in the General Plan" and states that the "committee will convene in early 2017 and have opportunities to provide recommendations to the City on prioritization of future investments." Again, this bullet point indicates no specific action the City will to achieve the goal of the equitable

Sophia Pagoulatos, Planning Manager

Page 10

January 11, 2017

distribution of housing and investment: the formation of a committee which will have "opportunities to provide recommendations" – recommendations which the City may or may not adopt -- does not move toward the attainment of any impact on the city's housing and investment goals at all.

At the same time, the Draft Revisions would delete the following commitments contained in Housing Element Program 27:

- "Identify areas of high need and target an integrated approach to service provision in those neighborhoods."
- "Establish written policies and procedures that ensure that infrastructure and public services provisions and code enforcement activities are prioritized for high need areas. Prioritize basic infrastructure improvements like water, sewer, and street lights in high need communities and potential strategies for addressing those needs."

The Draft Revisions would also eliminate the associated objective, that the City: "Identify high need areas and create a list of infrastructure and public service needs in high need areas and potential strategies by January 2017."

Unlike other components of Program 27, the commitments and objectives which the Draft Revisions propose to delete identify specific actions and clear outcomes that will achieve a beneficial impact on the distribution of the investment of public resources in Fresno pursuant to an established timeline. The deletion of these commitments coupled with the addition of broadly worded commitments to provide information about the location of investments and form a committee do not assure that Program 27 will result in a beneficial impact on Fresno's housing goals, but in fact make it less likely to do so.

ii. The Draft Revisions Do Not Identify Specific Actions that Will Result in a Beneficial Impact on the Equitable Distribution of Housing Opportunity

HCD's August 11th letter states that Program 27 should "include specific commitment to rezone more housing choices in high opportunity areas." The Draft Amendment includes no such commitment by the City and in fact, *further exacerbates* the nearly complete concentration of sites included in the Sites Inventory for affordable housing in R/ECAPs and economically distressed neighborhoods. See above. The City must revise the Draft Amendment to include a commitment rezone sites for multi-family housing affordable to low and very-low income residents outside of low and moderate income and in higher income / opportunity neighborhoods.

The Draft Amendment states that the steps the City will take to expand affordable housing opportunities "[include], but [are] not limited to, supporting owner-initiated zoning and General Plan land use amendments that expand affordable housing opportunities outside of low- and moderate-income areas." Yet the Draft Revision provides no information about what "support" the City will provide for owner-initiated zoning or land use amendments or any indication that that "support" will result in a beneficial impact on the distribution of affordable housing

Sophia Pagoulatos, Planning Manager Page 11

January 11, 2017

opportunities in Fresno and abdicates the *City*'s duty to affirmatively further fair housing to developers. The City itself must take action to create housing opportunities outside of R/ECAPs. Further, historical development patterns in Fresno indicate that market-driven zoning does not further fair housing but rather leads to the lack of diverse housing opportunities for residents across the income spectrum.

The Draft Revisions' statement that the actions the City will take to expand affordable housing opportunities "includ[e], but [are] not limited to" supporting owner-initiated zoning and land use amendments indicates that there are additional but unspecified actions the City may take to this end. The City cannot rely on vague commitments to take unspecified actions to expand affordable housing opportunity but must state the "specific actions" it will take achieve them.

The Draft Amendment include additions to Programs 5 and 8 to include language relating to the expansion of affordable housing opportunities outside of low and moderate income neighborhoods. While these proposed revisions represent a positive step by the City to address HCD's comments with respect to Program 27, they, like the revisions to Program 27, do not assure that they will result in a "beneficial impact" as drafted. Program 5 includes provisions to pursue funding to assist the development and preservation of housing, with an "emphasis on the development mixed-income residential neighborhoods and the expansion of affordable housing opportunities outside of the City's low- and moderate-income areas" but does not identify any objective for the number of units that will be constructed in those areas or timeline to assure that the revision will result in a beneficial impact on the expansion of affordable housing opportunities in the City. The Draft Amendment must be revised to identify specific objectives and timelines for the City's attainment of funding to facilitate the development and preservation of affordable housing

Draft Amendment Program 8 includes modifications that indicate that program regulations for Home Buyer Assistance limit homebuyers to purchase housing in low and moderate income census tracts in Fresno but state that the City will work with HCD to "explore" the potential for homebuyers to purchase homes outside of those areas. While the addition represents a positive step by the City to consider options to expand affordable housing opportunities within its limits, the Housing Element does not indicate what - if any - potential exists for the City to bypass state funding regulations with respect to the CalHome program and therefore whether the program in fact has the potential to result in a beneficial impact on the expansion of affordable housing opportunities in Fresno. In addition, revised Program 8 does not identify any specific actions the City will take that will result in a beneficial impact on the expansion of affordable housing opportunities in the City, since "exploration" by the City of the possibilities for homebuyers to purchase homes outside of low and moderate income areas will not actually result in the purchase of any homes outside of those areas. To address this deficiency, the City could revise the Draft Amendment to state that the City will pursue funding to support the purchase of a certain number of homes per year in high opportunity census tracts if permitted by HCD regulations and that the City will identify and pursue alternative sources of local, state, and federal funding to meet the objective if not.

Sophia Pagoulatos, Planning Manager Page 12 January 11, 2017

The City must modify its Draft Revisions to identify and include specific programmatic commitments that will result in the expansion of affordable housing opportunities outside of low and moderate income neighborhoods.

* * * * *

Thank you for your attention to our comments. Please contact Ashley Werner at awerner@leadershipcounsel.org or (559) 369-2786 if you would like to find a time to discuss them over the phone or in person.

Sincerely,

Swemer

Ashley Werner Attorney Leadership Counsel for Justice & Accountability

Il Ter

Valerie Feldman Attorney Public Interest Law Project

Appendix B: Sites Inventory Table This page intentionally left blank.

		F	- F	TAB	LE B-1 \$	SITES IN	VENTORY (2013	-2023 RHNA)	T	a		
Site Type	Zone APN Code	Zoning	General Plan	Acre	Zoning Min. Density	Zoning Max. Density	Density Used for Capacity	Minimum Capacity	Affordability Level	Existing Use	Development Area	Environment al Constraints	е
Cap and Trade (Fancher)	3131012 2 CR	Commercial - Regional	Commercial Regional	4.14			Based on project	oupuony	20101	Mostly vacant, one SF home	BRT Corridors (Non-Vacant Land Infill)	No	No
	3130210							440	Very Low		BRT Corridors (Non-Vacant		
ap and Trade (Fancher)	1 CR 3131012	Commercial - Regional	Commercial Regional	46.84	1 12	2 16	Based on project	440	Very Low	Vacant	Land Infill) BRT Corridors (Non-Vacant	No	No
ap and Trade (Fancher) ending Infill Project: Van Ness/		Commercial - Regional	Commercial Regional	40.08	3 12	2 16	Based on project			Vacant	Land Infill)	No	No
tanislaus	3 DTN	Downtown Neighborhood	Downtown Neighborhoods	0.34	NA	NA	Based on Project			Vacant	Downtown (Non-Vacant Land Infill)	No	No
ending Infill Project: Van Ness/	4661420 4 DTN	Downtown Neighborhood	Downtown Neighborhoods	0.21	NΔ	NA	Based on Project			Vacant	Downtown (Non-Vacant Land	No	No
Pending Infill Project: Van Ness/	4661420		Downtown Cultural Arts					70	Moderate		Downtown (Non-Vacant Land	110	
Stanislaus Pending Infill Project: Van Ness/	7 DTN 4661420	Downtown Neighborhood	District Downtown Cultural Arts	0.26	5 NA	NA	Based on Project	-		Vacant	Infill) Downtown (Non-Vacant Land	No	No
Stanislaus Pending Infill Project: 3143 E.	8 DTN 4200201	Downtown Neighborhood	District	0.17	NA	NA	Based on Project			Vacant	Infill) Existing Neighborhoods North	No	No
Atoian Way	5T PI	Public and Institutional	Public Facility College	3.65	5 30	45	5 3	0 110	Moderate	Vacant on BRT coriddor	of Shaw	No	No
Pending Infill Project: Slackstone/ Clinton	4440920 4 NMX	Neighborhood Mixed Use	Mixed Use Neighborhood	0.17	· 1:	2 10	Based on Project	_		Partly vacant site with a one story residence, a one story deferred maintenance residence, a two story vacant dilapidated residence, two one story vacant dilapidated residences, and two one story vacant deferred maintenance commercial (restaurant and tire shop) buildings on the BRT Corridor Partly vacant site with a one story residence, a one story deferred maintenance residence, a two story vacant dilapidated residence, two one story vacant dilapidated residences, and two one story	Downtown (Non-Vacant Land Infill)	No	No
ending Infill Project: lackstone/ Clinton	4440920 5 NMX	Neighborhood Mixed Use	Mixed Use Neighborhood	0.21	12	2 16	Based on Project	_		vacant deferred maintenance commercial (restaurant and tire shop) buildings on the BRT Corridor Partly vacant site with a one story	Downtown (Non-Vacant Land Infill)	No	No
Backstone/ Clinton	4440921 3 NMX 4440921	Neighborhood Mixed Use	Mixed Use Neighborhood				Based on Project	122	Moderate	residence, a one story deferred maintenance residence, a two story vacant dilapidated residence, two one story vacant dilapidated residences, and two one story vacant deferred maintenance commercial (restaurant and tire shop) buildings on the BRT Corridor Partly vacant site with a one story residence, a one story deferred maintenance residence, a two story vacant dilapidated residence, two one story vacant dilapidated residences, and two one story vacant deferred maintenance commercial (restaurant and tire shop) buildings on the BRT	Downtown (Non-Vacant Land Infil) Downtown (Non-Vacant Land	No	No
	6 NMX	Neighborhood Mixed Use	Mixed Use Neighborhood				6 Based on Project			Corridor Partly vacant site with a one story residence, a one story deferred maintenance residence, a two story vacant dilapidated residence, two one story vacant dilapidated residences, and two one story vacant deferred maintenance commercial (restaurant and tire shop) buildings on the BRT	Infil)	No	No
lackstone/ Clinton ending Infill Project: lackstone/ Olive	7 NMX 4520611 8 NMX	Neighborhood Mixed Use	Mixed Use Neighborhood	0.49			Based on Project	2 2'	3 Moderate	Corridor Partly vacant site with one story vacant deferred maintenane commercial building and parking on BRT Corridor	Infill) Downtown (Non-Vacant Land Infill)	No	No
	4682810		Mixed Use Neighborhood Downtown Central								Downtown (Non-Vacant Land		
ending Infill Project: JC Penny ending Infill Project: South	1 DTC 4682844	Downtown Core	Business District Downtown Central	0.57	30	0 45	5 3	u 17	7 Moderate	Six story vacant dilapidated building Vacant and parking portion of	Infill) Downtown (Non-Vacant Land	No	No
tadium, Phase 4	5T DTC 4030604	Downtown Core Residential Multi-Family, Urban	Business District Residential Urban	2.69	30	0 45	Based on Project	14	1 Moderate	baseball stadium site	Infill) Existing Neighborhoods North	No	No
	4030604 6 RM-2	Neighborhood	Neighborhood	8.81	16	6 30	0 1	6 162	2 Above Moderate	partial vacant 1 unit	of Shaw	No	No
nderutilized			Downtown Central	0.17					5 Very Low/Low	parking for building, undeveloped	Downtown (Non-Vacant Land Infill)	No	No
nderutilized	4670620	Downtown Noighborhood	Rusiness District			43	ע 3	v (JVELY LOW/LOW	parking for building, undeveloped	11 H H H J	UNU	INU
nderutilized	4670620 7 DTN 4670740	Downtown Neighborhood	Business District Downtown Chinatown								Downtown (Non-Vacant Land		
nderutilized nderutilized nderutilized	4670620 7 DTN 4670740 4 DTN	Downtown Neighborhood Downtown Neighborhood	Downtown Chinatown District	0.17			5 3	0 5	5 Very Low/Low	boarded up commerical building	Infill)	No	No
nderutilized nderutilized nderutilized nderutilized	4670620 7 DTN 4670740 4 DTN 4492311 8 NMX	Downtown Neighborhood Neighborhood Mixed Use	Downtown Chinatown		30) 45			5 Very Low/Low 5 Moderate	boarded up commerical building 1 small building and parking and vacant portion	Infill) Downtown (Non-Vacant Land Infill)	No No	No No
nderutilized nderutilized nderutilized nderutilized	4670620 7 DTN 4670740 4 DTN 4492311 8 NMX 4792700	Downtown Neighborhood Neighborhood Mixed Use Residential Multi-Family, High	Downtown Chinatown District Downtown Corridor General	0.17	7 <u>3</u> 0	2 16	5 1	2 25	5 Moderate	1 small building and parking and vacant portion	Infill) Downtown (Non-Vacant Land Infill) DA-1 South (Southwest	No	No
iderutilized iderutilized iderutilized iderutilized iderutilized	4670620 7 DTN 4670740 4 DTN 4492311 8 NMX	Downtown Neighborhood Neighborhood Mixed Use	Downtown Chinatown District Downtown Corridor	0.17	7 30 1 12 3 30) 45 2 16) 45	<u>5</u> 1 533	2 25 0 143		1 small building and parking and	Infill) Downtown (Non-Vacant Land Infill)		

					TABL	.E B-1 S		/ENTORY (2013-2	023 RHNA))				
						Zoning	Zoning						Environment	Infrastructur
Site Type	APN	Zone Code	Zoning	General Plan	Acre	Min. Density	Max. Density	Density Used for Capacity	Minimum Capacity	Affordability Level	Existing Use	Development Area	al Constraints	e Constraints
	4184501				3							Existing Neighborhoods North		
Underutilized	5080300	RMX	Regional Mixed Use	Mixed Use Regional	0.92	30	45	30		Very Low/Low	parking lot Small building with old batting	of Shaw DA-1 North (West Growth	No	No
Underutilized	6 5050602	RMX	Regional Mixed Use	Mixed Use Regional	28.06	30	45	30		Very Low/Low	cages	Area North of Clinton) DA-1 North (West Growth	No	No
Underutilized	0 4590511	RMX	Regional Mixed Use	Mixed Use Regional	2.84	30	45	30	85	Very Low/Low	1 SF unit	Area North of Clinton) Existing Neighborhoods South	No	No
Vacant	9S 4590430	CMS	Commercial - Main Street	Commercial Main Street	0.29	12	16	12	4	Moderate	Vacant	of Shaw Existing Neighborhoods South	No	No
Vacant	3 4590433	CMS	Commercial - Main Street	Commercial Main Street	0.20	12	16	12	2	Moderate	Vacant	of Shaw Existing Neighborhoods South	No	No
Vacant	6	CMS	Commercial - Main Street	Commercial Main Street	0.20	12	16	12	2	Moderate	Vacant	of Shaw	No	No
Vacant	4590410 1	CMS	Commercial - Main Street	Commercial Main Street	0.47	12	16	12	6	Moderate	Vacant	Existing Neighborhoods South of Shaw	No	No
Vacant	4590330 4	CMS	Commercial - Main Street	Commercial Main Street	0.14	12	16	12	2	Moderate	Vacant	Existing Neighborhoods South of Shaw	No	No
Vacant	4502732 6	CMS	Commercial - Main Street	Commercial Main Street	0.33	12	16	12	4	Moderate	Vacant	Existing Neighborhoods South of Shaw	No	No
	4502711	CMS	Commercial - Main Street	Commercial Main Street	0.24	12	16	12		Moderate		Existing Neighborhoods South of Shaw	No	No
Vacant	4522641										Vacant	Existing Neighborhoods South		
Vacant	1 4502600	CMS	Commercial - Main Street	Commercial Main Street	0.40	12	16	12		Moderate	Vacant	of Shaw Existing Neighborhoods South	No	No
Vacant	3T 4502740	CMS	Commercial - Main Street	Commercial Main Street	0.21	12	16	12	2	Moderate	Vacant	of Shaw Existing Neighborhoods South	No	No
Vacant	3 4522741	CMS	Commercial - Main Street	Commercial Main Street	0.24	12	16	12	3	Moderate	Vacant	of Shaw Existing Neighborhoods South	No	No
Vacant	7 4521121	CMS	Commercial - Main Street	Commercial Main Street	0.82	12	16	12	10	Moderate	Vacant	of Shaw Existing Neighborhoods South	No	No
Vacant	2 4501551	CMS	Commercial - Main Street	Commercial Main Street	0.14	12	16	12	2	Moderate	Vacant	of Shaw	No	No
Vacant	6	CMS	Commercial - Main Street	Commercial Main Street	0.45	12	16	12	5	Moderate	Vacant	Existing Neighborhoods South of Shaw	No	No
Vacant	4512511 1	CMS	Commercial - Main Street	Commercial Main Street	0.47	12	16	12	6	Moderate	Vacant	Existing Neighborhoods South of Shaw	No	No
Vacant	4501540 9T	CMS	Commercial - Main Street	Commercial Main Street	1.03	12	16	12	12	Moderate	Vacant	Existing Neighborhoods South of Shaw	No	No
Vacant	4520410	CMS	Commercial - Main Street	Commercial Main Street	0.74	12	16	12		Moderate	Vacant	Existing Neighborhoods South of Shaw	No	No
	4522070	CMS			0.14	12	16				Vacant	Existing Neighborhoods South	Ne	No
Vacant	4522821		Commercial - Main Street	Commercial Main Street				12		Moderate		of Shaw Existing Neighborhoods South	No	
Vacant	6 4522821	CMS	Commercial - Main Street	Commercial Main Street	0.19	12	16	12	2	Moderate	Vacant	of Shaw Existing Neighborhoods South	No	No
Vacant	7 4522822	CMS	Commercial - Main Street	Commercial Main Street	0.19	12	16	12	2	Moderate	Vacant	of Shaw Existing Neighborhoods South	No	No
Vacant	1 4770404	CMS	Commercial - Main Street	Commercial Main Street	0.18	12	16	12	2	Moderate	Vacant	of Shaw DA-1 South (Southwest	No	No
Vacant	9 4770405	СМХ	Corridor/Center Mixed Use	Mixed Use Corridor/Center	1.80	16	30	16	29	Very Low/Low	Vacant	Growth Area) DA-1 South (Southwest	No	No
Vacant	2 4770403	СМХ	Corridor/Center Mixed Use	Mixed Use Corridor/Center	0.36	16	30	16	6	Very Low/Low	Vacant	Growth Area)	No	No
Vacant	3T	СМХ	Corridor/Center Mixed Use	Mixed Use Corridor/Center	8.06	16	30	16	129	Very Low/Low	Vacant	DA-1 South (Southwest Growth Area)	No	No
Vacant	4641730 6	СМХ	Corridor/Center Mixed Use	Mixed Use Corridor/Center	0.67	16	30	16	11	Very Low/Low	Vacant	DA-1 South (Southwest Growth Area)	No	No
Vacant	4641020 8T	СМХ	Corridor/Center Mixed Use	Mixed Use Corridor/Center	0.44	16	30	16		Very Low/Low	Vacant	DA-1 South (Southwest Growth Area)	No	No
Vacant	4641021	СМХ	Corridor/Center Mixed Use	Mixed Use Corridor/Center	1.25	16	30	16		Very Low/Low	Vacant	DA-1 South (Southwest Growth Area)	No	No
	4740305											Existing Neighborhoods South	No.	
Vacant	4740307	CMX	Corridor/Center Mixed Use	Mixed Use Corridor/Center		16	30	16		Very Low/Low	Vacant	of Shaw Existing Neighborhoods South	NO	No
Vacant	1T 4740307	CMX	Corridor/Center Mixed Use	Mixed Use Corridor/Center	0.13	16	30	16	2	Very Low/Low	Vacant	of Shaw Existing Neighborhoods South	No	No
Vacant	5 3130210	СМХ	Corridor/Center Mixed Use	Mixed Use Corridor/Center	0.33	16	30	16	5	Very Low/Low	Vacant	of Shaw Existing Neighborhoods South	No	No
Vacant	3T 3132213	CMX	Corridor/Center Mixed Use	Mixed Use Corridor/Center	2.51	16	30	16	40	Very Low/Low	Vacant	of Shaw Existing Neighborhoods South	No	No
Vacant	1 3132213	СМХ	Corridor/Center Mixed Use	Mixed Use Corridor/Center	0.30	16	30	16	5	Very Low/Low	Vacant	of Shaw Existing Neighborhoods South	No	No
Vacant	3	СМХ	Corridor/Center Mixed Use	Mixed Use Corridor/Center	0.32	16	30	16	5	Very Low/Low	Vacant	of Shaw	No	No
Vacant	4620200 9	СМХ	Corridor/Center Mixed Use	Mixed Use Corridor/Center	4.61	16	30	16	74	Very Low/Low	Vacant	Existing Neighborhoods South of Shaw	No	No
Vacant	4620202 9	СМХ	Corridor/Center Mixed Use	Mixed Use Corridor/Center	2.46	16	30	16	39	Very Low/Low	Vacant	Existing Neighborhoods South of Shaw	No	No
Vacant	4621820	СМХ	Corridor/Center Mixed Use	Mixed Use Corridor/Center		16	30	16		Very Low/Low	Vacant	Existing Neighborhoods South of Shaw	No	No
Vacant	4621821	CMX	Corridor/Center Mixed Use	Mixed Use Corridor/Center		16	30	16		Very Low/Low	Vacant	Existing Neighborhoods South of Shaw	No	No
	1 3130912											BRT Corridors (Non-Vacant		
Vacant	2S 3130912	CMX	Corridor/Center Mixed Use	Mixed Use Corridor/Center		16		16		Very Low/Low	Vacant	Land Infill) BRT Corridors (Non-Vacant	No	No
Vacant	7 4560305	CMX	Corridor/Center Mixed Use	Mixed Use Corridor/Center		16	30	16		Very Low/Low	Vacant	Land Infill) Existing Neighborhoods South	No	No
Vacant	5T 4303222	CMX	Corridor/Center Mixed Use	Mixed Use Corridor/Center	2.08	16	30	16	33	Very Low/Low	Vacant	of Shaw BRT Corridors (Non-Vacant	No	No
Vacant	6 5050602	СМХ	Corridor/Center Mixed Use	Mixed Use Corridor/Center	0.21	16	30	16	3	Very Low/Low	Vacant	Land Infill) DA-1 North (West Growth	No	No
Vacant	4	СМХ	Corridor/Center Mixed Use	Mixed Use Corridor/Center	3.30	16	30	16	53	Very Low/Low	Vacant	Area North of Clinton)	No	No
Vacant	5050600 8	СМХ	Corridor/Center Mixed Use	Mixed Use Corridor/Center	19.10	16	30	16	306	Very Low/Low	Vacant	DA-1 North (West Growth Area North of Clinton)	No	No
Vacant	5680102 0	СМХ	Corridor/Center Mixed Use	Mixed Use Corridor/Center	20.02	16	30	16		Very Low/Low	Vacant	Existing Neighborhoods North of Shaw	No	No
	4771110 9ST	СМХ	Corridor/Center Mixed Use	Mixed Use Corridor/Center		16	30	16		Very Low/Low	Vacant	DA-1 South (Southwest Growth Area)	No	No

		Zone		Acre	Zoning Min.	Zoning Max.	Density Used for	Minimum	Affordability			Environment al	Infrastructu
Site Type	APN 4771111	Code	Zoning	General Plan s	Density	Density	Capacity	Capacity	Level	Existing Use	Development Area	Constraints	Constraints
Vacant	от	СМХ	Corridor/Center Mixed Use	Mixed Use Corridor/Center 0.52	2 16	30	16	8	Very Low/Low	Vacant	DA-1 South (Southwest Growth Area)	No	No
Vacant	4771311 2	СМХ	Corridor/Center Mixed Use	Mixed Use Corridor/Center 0.1	B 16	30	16	3	Very Low/Low	Vacant	DA-1 South (Southwest Growth Area)	No	No
Vacant	4771130 1	СМХ	Corridor/Center Mixed Use	Mixed Use Corridor/Center 0.7	9 16	30	16	13	Very Low/Low	Vacant	DA-1 South (Southwest Growth Area)	No	No
Vacant	4771130	СМХ	Corridor/Center Mixed Use	Mixed Use Corridor/Center 0.4		30	16		Very Low/Low	Vacant	DA-1 South (Southwest Growth Area)	No	No
Vacant	4771130	СМХ	Corridor/Center Mixed Use	Mixed Use Corridor/Center 0.8		30	16		Very Low/Low	Vacant	DA-1 South (Southwest Growth Area)	No	No
	4771130										DA-1 South (Southwest		
Vacant	4771310	CMX	Corridor/Center Mixed Use	Mixed Use Corridor/Center 0.93		30	16		Very Low/Low	Vacant	Growth Area) DA-1 South (Southwest	No	No
Vacant	4771310	CMX	Corridor/Center Mixed Use	Mixed Use Corridor/Center 0.6		30	16		Very Low/Low	Vacant	Growth Area) DA-1 South (Southwest	No	No
Vacant	2 4771310	CMX	Corridor/Center Mixed Use	Mixed Use Corridor/Center 0.83	3 16	30	16	13	Very Low/Low	Vacant	Growth Area) DA-1 South (Southwest	No	No
Vacant	4 3132408	CMX	Corridor/Center Mixed Use	Mixed Use Corridor/Center 0.1	9 16	30	16	3	Very Low/Low	Vacant	Growth Area) Existing Neighborhoods South	No	No
Vacant	2 4240620	СМХ	Corridor/Center Mixed Use	Mixed Use Corridor/Center 1.9	9 16	30	16	32	Very Low/Low	Vacant	of Shaw Existing Neighborhoods South	No	No
Vacant	1 4182014	СМХ	Corridor/Center Mixed Use	Mixed Use Corridor/Center 0.52	2 16	30	16	8	Very Low/Low	Vacant	of Shaw Existing Neighborhoods North	No	No
Vacant	5	СМХ	Corridor/Center Mixed Use	Mixed Use Corridor/Center 0.6	1 16	30	16	10	Very Low/Low	Vacant	of Shaw	No	No
Vacant	4560303 7	СМХ	Corridor/Center Mixed Use	Mixed Use Corridor/Center 1.4	7 16	30	16	24	Very Low/Low	Vacant	Existing Neighborhoods South of Shaw	No	No
Vacant	4560303 8	СМХ	Corridor/Center Mixed Use	Mixed Use Corridor/Center 1.10	0 16	30	16	18	Very Low/Low	Vacant	Existing Neighborhoods South of Shaw	No	No
Vacant	4560304 4	СМХ	Corridor/Center Mixed Use	Mixed Use Corridor/Center 5.5	1 16	30	16	88	Very Low/Low	Vacant	Existing Neighborhoods South of Shaw	No	No
Vacant	4560304 8	СМХ	Corridor/Center Mixed Use	Mixed Use Corridor/Center 5.3		30	16		Very Low/Low	Vacant	Existing Neighborhoods South of Shaw	No	No
Vacant	4091404	СМХ	Corridor/Center Mixed Use	Mixed Use Corridor/Center 0.30		30	16		Very Low/Low	Vacant	BRT Corridors (Non-Vacant Land Infill)	No	No
	4091505										Existing Neighborhoods North		
Vacant	1 3030622	CMX	Corridor/Center Mixed Use	Mixed Use Corridor/Center 1.7		30	16		Very Low/Low	Vacant	of Shaw Existing Neighborhoods North	No	No
Vacant	5 3030530	CMX	Corridor/Center Mixed Use	Mixed Use Corridor/Center 0.14	4 16	30	16	2	Very Low/Low	Vacant	of Shaw Existing Neighborhoods North	No	No
Vacant	8 4270714	CMX	Corridor/Center Mixed Use	Mixed Use Corridor/Center 0.1	5 16	30	16	2	Very Low/Low	Vacant	of Shaw Existing Neighborhoods South	No	No
Vacant	0 4180911	СМХ	Corridor/Center Mixed Use	Mixed Use Corridor/Center 0.32	2 16	30	16	5	Very Low/Low	Vacant	of Shaw Existing Neighborhoods North	No	No
Vacant	8 4512963	СМХ	Corridor/Center Mixed Use	Mixed Use Corridor/Center 2.34	4 16	30	16	37	Very Low/Low	Vacant	of Shaw Existing Neighborhoods South	No	No
Vacant	3 4721720	СМХ	Corridor/Center Mixed Use	Mixed Use Corridor/Center 0.2	7 16	30	16	4	Very Low/Low	Vacant	of Shaw Existing Neighborhoods South	No	No
Vacant	8	СМХ	Corridor/Center Mixed Use	Mixed Use Corridor/Center 0.4	5 16	30	16	7	Very Low/Low	Vacant	of Shaw	No	No
Vacant	4630502 9T	СМХ	Corridor/Center Mixed Use	Mixed Use Corridor/Center 0.3	6 16	30	16	6	Very Low/Low	Vacant	Existing Neighborhoods South of Shaw	No	No
Vacant	4630504 0T	СМХ	Corridor/Center Mixed Use	Mixed Use Corridor/Center 0.13	3 16	30	16	2	Very Low/Low	Vacant	Existing Neighborhoods South of Shaw	No	No
Vacant	5050600 8	СМХ	Corridor/Center Mixed Use	Mixed Use Corridor/Center 8.43	3 16	30	16	135	Very Low/Low	Vacant	DA-1 North (West Growth Area North of Clinton)	No	No
Vacant	3101114 7	СМХ	Corridor/Center Mixed Use	Mixed Use Corridor/Center 1.0		30	16		Very Low/Low	Vacant	Existing Neighborhoods South of Shaw	No	No
Vacant	4630502 9T	СМХ	Corridor/Center Mixed Use	Mixed Use Corridor/Center 0.13		30	16		Very Low/Low	Vacant	Existing Neighborhoods South of Shaw	No	No
	5040813					16					Existing Neighborhoods North of Shaw	No	
Vacant	5040911	CR	Commercial - Regional	Commercial Regional 6.9			12		Moderate	Vacant	Existing Neighborhoods North	NO	No
Vacant	1S 5040912	CR	Commercial - Regional	Commercial Regional 9.29		16	12		Moderate	Vacant	of Shaw Existing Neighborhoods North	No	No
Vacant	8S 5040914	CR	Commercial - Regional	Commercial Regional 1.33		16	12		Moderate	Vacant	of Shaw Existing Neighborhoods North	No	No
Vacant	3S 5040914	CR	Commercial - Regional	Commercial Regional 3.63	3 12	16	12	44	Moderate	Vacant	of Shaw Existing Neighborhoods North	No	No
Vacant	5S 4670633	CR	Commercial - Regional	Commercial Regional 4.03 Downtown Central	3 12	16	12	48	Moderate	Vacant	of Shaw Downtown (Non-Vacant Land	No	No
Vacant	8 4670660	DTN	Downtown Neighborhood		6 NA	NA	113	29	Very Low/Low	Vacant	Infill) Downtown (Non-Vacant Land	No	No
Vacant	4670660	DTN	Downtown Neighborhood		7 NA	NA	113	19	Very Low/Low	Vacant	Infill) Downtown (Non-Vacant Land	No	No
Vacant	5	DTN	Downtown Neighborhood	District 0.22	2 NA	NA	113	24	Very Low/Low	Vacant	Infill)	No	No
Vacant	4670632 5	DTN	Downtown Neighborhood	Downtown Chinatown District 0.1	7 NA	NA	113	20	Very Low/Low	Vacant	Downtown (Non-Vacant Land Infill)	No	No
Vacant	4670632 9	DTN	Downtown Neighborhood	Downtown Chinatown District 0.1	7 NA	NA	113		Very Low/Low	Vacant	Downtown (Non-Vacant Land Infill)	No	No
Vacant	4670633 4	DTN	Downtown Neighborhood	Downtown Chinatown District 0.43	3 NA	NA	113		Very Low/Low	Vacant	Downtown (Non-Vacant Land	No	No
Vacant	4670650	DTN	Downtown Neighborhood	Downtown Chinatown	7 NA	NA	113		Very Low/Low	Vacant	Downtown (Non-Vacant Land	No	No
	4670650	DTN	Downtown Neighborhood	Downtown Chinatown	3 NA	NA	113		Very Low/Low	Vacant	Downtown (Non-Vacant Land Infill)	No	No
Vacant	4683905										Downtown (Non-Vacant Land		
Vacant	5S 4683906		Downtown Neighborhood		1 NA	NA	113		Very Low/Low	vacant	Infill) Downtown (Non-Vacant Land	No	No
Vacant	3	DTN	Downtown Neighborhood	Downtown Town Center 0.24	4 NA	NA	113	27	Very Low/Low	vacant	Infill)	No	No
			1		1				1	1			1
				Downtown South Stadium							Downtown (Non-Vacant Land		

Site Type Vacant	####### 4670851 7T	DTN	Zoning Downtown Neighborhood Downtown Neighborhood Downtown Neighborhood - Apt. House Overlay Neighborhood Mixed Use	General Plan Downtown South Stadium District Downtown South Stadium District Downtown Neighborhoods Downtown Corridor General	Acre s 0.08 0.06 0.25 0.69 0.50 0.59	NA	Zoning Max. Density NA NA NA	Density Used for Capacity 113 113 57	7	Very Low/Low	Existing Use	Development Area Downtown (Non-Vacant Land Infil) Downtown (Non-Vacant Land Infil) Downtown (Non-Vacant Land		e
Vacant	######## 4670851 7T 4782613 5 5 4782540 2 4781912 2 4781912 2 4781913 4781830 6 4781840 6 4781340 6 7	Code DTN DTN-AH NMX NMX NMX NMX	Downtown Neighborhood Downtown Neighborhood Downtown Neighborhood - Apt. House Overlay Neighborhood Mixed Use Neighborhood Mixed Use Neighborhood Mixed Use Neighborhood Mixed Use	General Plan Downtown South Stadium District Downtown South Stadium District Downtown Neighborhoods Downtown Corridor General	s 0.08 0.06 0.25 0.69 0.50	NA NA NA NA 12	Density NA NA	Capacity 113 113 57	Capacity 10	Level	vacant	Downtown (Non-Vacant Land Infil) Downtown (Non-Vacant Land Infil) Downtown (Non-Vacant Land	Constraints No	No
Vacant	######## 4670851 7T 4782613 5 5 4782540 2 4781912 2 4781912 2 4781913 4781830 6 4781840 6 4781340 6 7	DTN DTN-AH NMX NMX NMX NMX	Downtown Neighborhood Downtown Neighborhood Downtown Neighborhood - Apt. House Overlay Neighborhood Mixed Use Neighborhood Mixed Use Neighborhood Mixed Use Neighborhood Mixed Use	Downtown South Stadium District Downtown South Stadium District Downtown Neighborhoods Downtown Corridor General Downtown Corridor General Downtown Corridor General Downtown Corridor General	0.06 0.25 0.69 0.50	NA	NA NA	113 113 57	10	Very Low/Low	vacant	Downtown (Non-Vacant Land Infil) Downtown (Non-Vacant Land Infil) Downtown (Non-Vacant Land	No	No
Vacant Vacant Vacant Vacant Vacant Vacant Vacant Vacant	4670851 7T 4782613 5 4782540 2 2 4781912 2 4781912 2 4781913 4781831 7 7 4781340 6 4781340 7 7	DTN-AH NMX NMX NMX NMX NMX	Downtown Neighborhood Downtown Neighborhood - Apt. House Overlay Neighborhood Mixed Use Neighborhood Mixed Use Neighborhood Mixed Use Neighborhood Mixed Use	District Downtown South Stadium District Downtown Neighborhoods Downtown Corridor General	0.06 0.25 0.69 0.50	NA NA 12	NA	113	7			Infill) Downtown (Non-Vacant Land Infill) Downtown (Non-Vacant Land		
Vacant Vacant Vacant Vacant Vacant Vacant Vacant Vacant	4670851 7T 4782613 5 4782540 2 2 4781912 2 4781912 2 4781913 4781831 7 7 4781340 6 4781340 7 7	DTN-AH NMX NMX NMX NMX NMX	Downtown Neighborhood Downtown Neighborhood - Apt. House Overlay Neighborhood Mixed Use Neighborhood Mixed Use Neighborhood Mixed Use Neighborhood Mixed Use	District Downtown South Stadium District Downtown Neighborhoods Downtown Corridor General	0.06 0.25 0.69 0.50	NA NA 12	NA	113	7			Infill) Downtown (Non-Vacant Land Infill) Downtown (Non-Vacant Land		
Vacant Vacant Vacant Vacant Vacant Vacant Vacant Vacant	7T ####### 4782613 5 4782540 2 2 4781913 2 4781913 4781930 6 4781830 6 4781340 6 4781340 6 4781340	DTN-AH NMX NMX NMX NMX NMX	Downtown Neighborhood - Apt. I House Overlay Neighborhood Mixed Use Neighborhood Mixed Use Neighborhood Mixed Use	District Downtown Neighborhoods, Downtown Corridor General	0.25 0.69 0.50	NA 12	NA	57		Very Low/Low	vacant	Infill) Downtown (Non-Vacant Land	No	No
Vacant Vacant Vacant Vacant Vacant Vacant Vacant Vacant	7T ####### 4782613 5 4782540 2 2 4781913 2 4781913 4781930 6 4781830 6 4781340 6 4781340 6 4781340	DTN-AH NMX NMX NMX NMX NMX	Downtown Neighborhood - Apt. I House Overlay Neighborhood Mixed Use Neighborhood Mixed Use Neighborhood Mixed Use	District Downtown Neighborhoods, Downtown Corridor General	0.25 0.69 0.50	NA 12	NA	57		Very Low/Low	vacant	Infill) Downtown (Non-Vacant Land	No	No
Vacant Vacant Vacant Vacant Vacant Vacant Vacant Vacant	7T ####### 4782613 5 4782540 2 2 4781913 2 4781913 4781930 6 4781830 6 4781340 6 4781340 6 4781340	DTN-AH NMX NMX NMX NMX NMX	Downtown Neighborhood - Apt. I House Overlay Neighborhood Mixed Use Neighborhood Mixed Use Neighborhood Mixed Use	District Downtown Neighborhoods, Downtown Corridor General	0.25 0.69 0.50	NA 12	NA	57		Very Low/Low	vacant	Infill) Downtown (Non-Vacant Land	No	No
Vacant Vacant Vacant Vacant Vacant Vacant Vacant Vacant	4782613 5 4782540 2 4781912 2 4781913 2 4781830 6 4781831 7 7 4781340 6 4781340 7	NMX NMX NMX NMX NMX	t House Overlay Neighborhood Mixed Use Neighborhood Mixed Use Neighborhood Mixed Use Neighborhood Mixed Use	Downtown Corridor General Downtown Corridor General Downtown Corridor General Downtown Corridor General	0.69	12			14					
Vacant Vacant Vacant Vacant Vacant Vacant Vacant	4782613 5 4782540 2 4781912 2 4781913 2 4781830 6 4781831 7 7 4781340 6 4781340 7	NMX NMX NMX NMX NMX	t House Overlay Neighborhood Mixed Use Neighborhood Mixed Use Neighborhood Mixed Use Neighborhood Mixed Use	Downtown Corridor General Downtown Corridor General Downtown Corridor General Downtown Corridor General	0.69	12			14					
Vacant Vacant Vacant Vacant Vacant Vacant Vacant Vacant	4782613 5 4782540 2 4781912 2 4781913 2 4781830 6 4781831 7 7 4781340 6 4781340 7	NMX NMX NMX NMX NMX	t House Overlay Neighborhood Mixed Use Neighborhood Mixed Use Neighborhood Mixed Use Neighborhood Mixed Use	Downtown Corridor General Downtown Corridor General Downtown Corridor General Downtown Corridor General	0.69	12			14		i i i i i i i i i i i i i i i i i i i			i.
Vacant Vacant Vacant Vacant Vacant Vacant	5 4782540 2 4781912 2 4781913 2 4781830 6 4781831 7 7 4781340 6 4781340 7	NMX NMX NMX	Neighborhood Mixed Use Neighborhood Mixed Use Neighborhood Mixed Use	General Downtown Corridor General Downtown Corridor General Downtown Corridor General	0.50		16		14	Very Low/Low	Vacant	Infill)	No	No
Vacant Vacant Vacant Vacant Vacant Vacant	2 4781912 2 4781913 2 4781830 6 4781831 7 4781831 7 4781340 6 4781340 7	NMX NMX NMX	Neighborhood Mixed Use Neighborhood Mixed Use Neighborhood Mixed Use	General Downtown Corridor General Downtown Corridor General	0.50	12		12	8	Moderate	Vacant	Downtown (Non-Vacant Land Infill)	No	No
Vacant Vacant Vacant Vacant Vacant	2 4781913 2 4781830 6 4781831 7 4781340 6 4781340 7	NMX NMX NMX	Neighborhood Mixed Use Neighborhood Mixed Use	Downtown Corridor General Downtown Corridor General		12	16		6	Moderate	Vacant	Downtown (Non-Vacant Land Infill)	No	No
Vacant Vacant Vacant Vacant	2 4781830 6 4781831 7 4781340 6 4781340 7	NMX NMX	Neighborhood Mixed Use	Downtown Corridor General	0.59							Downtown (Non-Vacant Land		
Vacant Vacant Vacant	2 4781830 6 4781831 7 4781340 6 4781340 7	NMX		General		12	16	12	7	Moderate	Vacant	Infill) Downtown (Non-Vacant Land	No	No
Vacant Vacant	6 4781831 7 4781340 6 4781340 7		Neighborhood Mixed Use	Downtown Corridor	0.17	12	16	12	2	Moderate	Vacant	Infill) Downtown (Non-Vacant Land	No	No
Vacant	7 4781340 6 4781340 7	NMX		General	0.35	12	16	12	4	Moderate	Vacant	Infill)	No	No
Vacant	6 4781340 7	. 4191/	Neighborhood Mixed Use	Downtown Corridor General	2.36	12	16			Moderate	Vacant	Downtown (Non-Vacant Land Infill)		No
	7			Downtown Corridor								Downtown (Non-Vacant Land		
Vacant	7	NMX	Neighborhood Mixed Use	General Downtown Corridor	0.19	12	16	12	2	Moderate	Vacant	Infill) Downtown (Non-Vacant Land	No	No
	4701342	NMX	Neighborhood Mixed Use	General Downtown Corridor	0.38	12	16	12	5	Moderate	Vacant	Infill) Downtown (Non-Vacant Land	No	No
Vacant	4	NMX	Neighborhood Mixed Use	General	0.23	12	16	12	3	Moderate	Vacant	Infill)	No	No
Vacant	4781342	NMX	Neighborhood Mixed Use	Downtown Corridor General	0.16	12	16	12	2	Moderate	Vacant	Downtown (Non-Vacant Land Infill)	No	No
	4672620			Downtown Corridor								Downtown (Non-Vacant Land		
Vacant	4T 4672620	NMX	Neighborhood Mixed Use	General Downtown Corridor	0.14	12	16	12	2	Moderate	Vacant	Infill) Downtown (Non-Vacant Land	No	No
Vacant	1T 4672620	NMX	Neighborhood Mixed Use	General Downtown Corridor	0.17	12	16	12	2	Moderate	Vacant	Infill) Downtown (Non-Vacant Land	No	No
Vacant	2T	NMX	Neighborhood Mixed Use	General	0.17	12	16	12	2	Moderate	Vacant	Infill)	No	No
Vacant	4672620 3T	NMX	Neighborhood Mixed Use	Downtown Corridor General	0.35	12	16	12	4	Moderate	Vacant	Downtown (Non-Vacant Land Infill)	No	No
	4671251			Downtown Corridor								Downtown (Non-Vacant Land		
Vacant	4672711	NMX	Neighborhood Mixed Use	General Downtown Corridor	0.27	12			3	Moderate	Vacant	Infill) Downtown (Non-Vacant Land	No	No
Vacant	2 4672710	NMX	Neighborhood Mixed Use	General Downtown Corridor	0.23	12	16	12	3	Moderate	Vacant	Infill) Downtown (Non-Vacant Land	No	No
Vacant	6	NMX	Neighborhood Mixed Use	General	0.15	12	16	12	2	Moderate	Vacant	Infill)	No	No
Vacant	4710410 2	NMX	Neighborhood Mixed Use	Downtown Corridor General	0.17	12	16	12	2	Moderate	Vacant	Downtown (Non-Vacant Land Infill)	No	No
	4702621	NMX	Neighborhood Mixed Use	Downtown Corridor General	0.15	12	16			Moderate		Downtown (Non-Vacant Land Infill)		
Vacant	4702730			Downtown Corridor							Vacant	Downtown (Non-Vacant Land		No
Vacant	5 4701513	NMX	Neighborhood Mixed Use	General Downtown Corridor	0.19	12	16	12	2	Moderate	Vacant	Infill) Downtown (Non-Vacant Land	No	No
Vacant	3	NMX	Neighborhood Mixed Use	General	0.13	12	16	12	2	Moderate	Vacant	Infill)	No	No
Vacant	4700530 1	NMX	Neighborhood Mixed Use	Downtown Corridor General	0.19	12	16	12	2	Moderate	Vacant	Downtown (Non-Vacant Land Infill)	No	No
Vacant	4612933	NMX	Neighborhood Mixed Use	Downtown Corridor General	0.38	12	16	12		Moderate	Vacant	Downtown (Non-Vacant Land Infill)	No	No
	4612912			Downtown Corridor								Downtown (Non-Vacant Land		
Vacant	2 4613030	NMX	Neighborhood Mixed Use	General Downtown Corridor	0.14	12	16	12	2	Moderate	Vacant	Infill) Downtown (Non-Vacant Land	No	No
Vacant	9	NMX	Neighborhood Mixed Use	General Downtown Corridor	0.31	12	16	12	4	Moderate	Vacant	Infill) Downtown (Non-Vacant Land	No	No
Vacant	4612651 0	NMX	Neighborhood Mixed Use	General	0.17	12	16	12	2	Moderate	Vacant	Infill)	No	No
Vacant	4612651	NMX	Neighborhood Mixed Use	Downtown Corridor General	0.35	12	16	12	4	Moderate	Vacant	Downtown (Non-Vacant Land Infill)	No	No
	4612651			Downtown Corridor								Downtown (Non-Vacant Land		
Vacant	3 4612641	NMX	Neighborhood Mixed Use	General Downtown Corridor	0.21	12	16	12	2	Moderate	Vacant	Infill) Downtown (Non-Vacant Land	No	No
Vacant	0 4613021	NMX	Neighborhood Mixed Use	General Downtown Corridor	0.17	12	16	12	2	Moderate	Vacant	Infill) Downtown (Non-Vacant Land	No	No
Vacant	7	NMX	Neighborhood Mixed Use	General	0.23	12	16	12	3	Moderate	Vacant	Infill)	No	No
Vacant	4660431 1	NMX	Neighborhood Mixed Use	Downtown Corridor General	0.55	12	16	12	7	Moderate	Vacant	Downtown (Non-Vacant Land Infill)	No	No
	4610732			Downtown Corridor								Downtown (Non-Vacant Land		
Vacant	5 4660710	NMX	Neighborhood Mixed Use	General Downtown Corridor	0.16	12				Moderate	Vacant	Infill) Downtown (Non-Vacant Land	No	No
Vacant	1 4603233	NMX	Neighborhood Mixed Use	General Downtown Corridor	0.17	12	16	12	2	Moderate	Vacant	Infill) Downtown (Non-Vacant Land	No	No
Vacant	9	NMX	Neighborhood Mixed Use	General	0.34	12	16	12	4	Moderate	Vacant	Infill)	No	No
Vacant	4593270 1	NMX	Neighborhood Mixed Use	Downtown Corridor General	0.22	12	16	12	3	Moderate	Vacant	Downtown (Non-Vacant Land Infill)	No	No
	4593270			Downtown Corridor								Downtown (Non-Vacant Land		
Vacant	2 4661312	NMX	Neighborhood Mixed Use	General Downtown Corridor	0.48	12				Moderate	Vacant	Infill) Downtown (Non-Vacant Land		No
Vacant	4 4661312	NMX	Neighborhood Mixed Use	General Downtown Corridor	0.34	12	16	12	4	Moderate	Vacant	Infill) Downtown (Non-Vacant Land	No	No
Vacant	5	NMX	Neighborhood Mixed Use	General	0.23	12	16	12	3	Moderate	Vacant	Infill)	No	No
Vacant	4661033 2	NMX	Neighborhood Mixed Use	Downtown Corridor General	0.29	12	16	12	3	Moderate	Vacant	Downtown (Non-Vacant Land Infill)	No	No
Vacant	4650200	NMX	Neighborhood Mixed Use	Downtown Corridor General	0.79					Moderate	Vacant	Downtown (Non-Vacant Land Infill)		No

					TABL	.E B-1 S		/ENTORY (2013-2	2023 RHNA)				
						Zoning	Zoning						Environment	Infrastructur
o:		Zone	_ .		Acre	Min.	Max.	Density Used for	Minimum	Affordability			al	е
Site Type	APN 4593250	Code	Zoning	General Plan Downtown Corridor	s	Density	Density	Capacity	Capacity	Level	Existing Use	Development Area Downtown (Non-Vacant Land	Constraints	Constraints
Vacant	6 4593180	NMX	Neighborhood Mixed Use	General Downtown Corridor	0.21	12	16	12	2	2 Moderate	Vacant	Infill) Downtown (Non-Vacant Land	No	No
Vacant	9 4593050	NMX	Neighborhood Mixed Use	General Downtown Corridor	0.37	12	16	12	4	4 Moderate	Vacant	Infill) Downtown (Non-Vacant Land	No	No
Vacant	2	NMX	Neighborhood Mixed Use	General	0.13	12	16	12	2	2 Moderate	Vacant	Infill)	No	No
Vacant	4593513 4	NMX	Neighborhood Mixed Use	Downtown Corridor General	0.17	12	16	12		2 Moderate	Vacant	Downtown (Non-Vacant Land Infill)	No	No
Vacant	4582501	NMX	Neighborhood Mixed Use	Downtown Corridor General	1.04	12		12		2 Moderate	Vacant	Downtown (Non-Vacant Land Infill)	No	No
	4582502			Downtown Corridor								Downtown (Non-Vacant Land		
Vacant	4T 4592000	NMX	Neighborhood Mixed Use	General Downtown Corridor	0.48	12	16	12		6 Moderate	Vacant	Infill) Downtown (Non-Vacant Land	No	No
Vacant	7 4592711	NMX	Neighborhood Mixed Use	General Downtown Corridor	0.19	12	16	12	2	2 Moderate	Vacant	Infill) Downtown (Non-Vacant Land	No	No
Vacant	6 4592712	NMX	Neighborhood Mixed Use	General Downtown Corridor	0.14	12	16	12	2	2 Moderate	Vacant	Infill) Downtown (Non-Vacant Land	No	No
Vacant	0 4592712	NMX	Neighborhood Mixed Use	General	0.13	12	16	12	1	2 Moderate	Vacant	Infill)	No	No
Vacant	8	NMX	Neighborhood Mixed Use	Downtown Corridor General	0.14	12	16	12	2	2 Moderate	Vacant	Downtown (Non-Vacant Land Infill)	No	No
Vacant	4601542 7T	NMX	Neighborhood Mixed Use	Downtown Corridor General	0.24	12	16	12	:	Moderate	Vacant	Downtown (Non-Vacant Land Infill)	No	No
	4591732	NMX	Neighborhood Mixed Use	Downtown Corridor General	0.14	12		12		2 Moderate	Vacant	Downtown (Non-Vacant Land	No	No
Vacant	4591734			Downtown Corridor								Downtown (Non-Vacant Land		
Vacant	0 4600912	NMX	Neighborhood Mixed Use	General Downtown Corridor	0.35	12	16	12	4	4 Moderate	Vacant	Infill) Downtown (Non-Vacant Land	No	No
Vacant	5 4600710	NMX	Neighborhood Mixed Use	General Downtown Corridor	0.16	12	16	12	2	2 Moderate	Vacant	Infill) Downtown (Non-Vacant Land	No	No
Vacant	5 4600620	NMX	Neighborhood Mixed Use	General	0.24	12	16	12	:	3 Moderate	Vacant	Infill)	No	No
Vacant	3	NMX	Neighborhood Mixed Use	Downtown Corridor General	0.12	12	16	12	,	Moderate	vacant	Downtown (Non-Vacant Land Infill)	No	No
Vacant	4600421 7	NMX	Neighborhood Mixed Use	Downtown Corridor General	0.39	12	16	12	ę	Moderate	Vacant	Downtown (Non-Vacant Land Infill)	No	No
	4590823			Downtown Corridor								Downtown (Non-Vacant Land	NI-	
Vacant	4590810	NMX	Neighborhood Mixed Use	General Downtown Corridor	0.30	12		12		1 Moderate	Vacant	Downtown (Non-Vacant Land	No	No
Vacant	3 4590741	NMX	Neighborhood Mixed Use	General Downtown Corridor	0.13	12	16	12	2	2 Moderate	Vacant	Infill) Downtown (Non-Vacant Land	No	No
Vacant	6 4581140	NMX	Neighborhood Mixed Use	General Downtown Corridor	0.22	12	16	12	:	3 Moderate	Vacant	Infill) Downtown (Non-Vacant Land	No	No
Vacant	2	NMX	Neighborhood Mixed Use	General	3.51	12	16	12	42	2 Moderate	Vacant	Infill)	No	No
Vacant	4543241 4	NMX	Neighborhood Mixed Use	Downtown Corridor General	0.35	12	16	12	4	4 Moderate	Vacant	Downtown (Non-Vacant Land Infill)	No	No
Vacant	4543132 7	NMX	Neighborhood Mixed Use	Downtown Corridor General	0.37	12	16	12	4	1 Moderate	Vacant	Downtown (Non-Vacant Land Infill)	No	No
	4543032	NMX		Downtown Corridor General				12			Vacant	Downtown (Non-Vacant Land	No	No
Vacant	4542621		Neighborhood Mixed Use	Downtown Corridor	0.40	12				5 Moderate	Vacant	Downtown (Non-Vacant Land	INU	No
Vacant	5 4522931	NMX	Neighborhood Mixed Use	General Downtown Corridor	0.14	12	16	12	2	2 Moderate	Vacant	Infill) Downtown (Non-Vacant Land	No	No
Vacant	5 4523012	NMX	Neighborhood Mixed Use	General Downtown Corridor	0.17	12	16	12	2	2 Moderate	Vacant	Infill) Downtown (Non-Vacant Land	No	No
Vacant	6T	NMX	Neighborhood Mixed Use	General	0.19	12	16	12	2	2 Moderate	Vacant	Infill)	No	No
Vacant	4523012 7T	NMX	Neighborhood Mixed Use	Downtown Corridor General	0.18	12	16	12	2	2 Moderate	Vacant	Downtown (Non-Vacant Land Infill)	No	No
Vacant	4523241	NMX	Neighborhood Mixed Use	Downtown Corridor General	0.17	12	16	12		2 Moderate	Vacant	Downtown (Non-Vacant Land Infill)	No	No
	4522441			Downtown Corridor								Downtown (Non-Vacant Land	N-	
Vacant	4542410	NMX	Neighborhood Mixed Use	General Downtown Corridor	0.35	12	16	12		1 Moderate	Vacant	Infill) Downtown (Non-Vacant Land	INO	No
Vacant	3 4493211	NMX	Neighborhood Mixed Use	General Downtown Corridor	2.12	12	16	12	25	Moderate	Vacant	Infill) Downtown (Non-Vacant Land	No	No
Vacant	8 4492312	NMX	Neighborhood Mixed Use	General Downtown Corridor	0.85	12	16	12	1(Moderate	Vacant	Infill) Downtown (Non-Vacant Land	No	No
Vacant	7	NMX	Neighborhood Mixed Use	General	1.26	12	16	12	15	5 Moderate	Vacant	Infill)	No	No
Vacant	4492312 8	NMX	Neighborhood Mixed Use	Downtown Corridor General	0.51	12	16	12	(6 Moderate	Vacant	Downtown (Non-Vacant Land Infill)	No	No
Vacant	4492312 9	NMX	Neighborhood Mixed Use	Downtown Corridor General	0.50	12	16	12	,	6 Moderate	Vacant	Downtown (Non-Vacant Land Infill)	No	No
	4492313			Downtown Corridor		12	16	12		6 Moderate		Downtown (Non-Vacant Land	No	
Vacant	4492313	NMX	Neighborhood Mixed Use	General Downtown Corridor	0.52	12	16	12	ť	Sivioderate	Vacant	Infill) Downtown (Non-Vacant Land	INO	No
Vacant	5 4420901	NMX	Neighborhood Mixed Use	General Downtown Corridor	0.51	12	16	12	(6 Moderate	Vacant	Infill) Downtown (Non-Vacant Land	No	No
Vacant	8 4771210	NMX	Neighborhood Mixed Use	General Downtown Neighborhood	0.70	12	16	12	8	8 Moderate	Vacant	Infill) Downtown (Non-Vacant Land	No	No
Vacant	1	NMX	Neighborhood Mixed Use	Center	0.28	12	16	12	3	B Moderate	Vacant	Infill)	No	No
Vacant	4771210 2	NMX	Neighborhood Mixed Use	Downtown Neighborhood Center	0.36	12	16	12	4	4 Moderate	Vacant	Downtown (Non-Vacant Land Infill)	No	No
Vacant	4771210 4	NMX	Neighborhood Mixed Use	Downtown Neighborhood Center	0.18	12	16	12		2 Moderate	Vacant	Downtown (Non-Vacant Land Infill)	No	No
	4771210			Downtown Neighborhood								Downtown (Non-Vacant Land	No	
Vacant	5T 4771210	NMX	Neighborhood Mixed Use	Center Downtown Neighborhood	0.18	12		12		2 Moderate	Vacant	Infill) Downtown (Non-Vacant Land	No	No
Vacant	6T 4771243	NMX	Neighborhood Mixed Use	Center Downtown Neighborhood	0.19	12	16	12	2	2 Moderate	Vacant	Infill) Downtown (Non-Vacant Land	No	No
Vacant	6 4651861	NMX	Neighborhood Mixed Use	Center	0.65	12	16	12	8	8 Moderate	Vacant	Infill)	No	No
Vacant	3	NMX	Neighborhood Mixed Use	Downtown Neighborhood Center	0.16	12	16	12		2 Moderate	Vacant	Downtown (Non-Vacant Land Infill)	No	No
Vacant	4651851 5	NMX	Neighborhood Mixed Use	Downtown Neighborhood Center	0.16	12	16	12		2 Moderate	Vacant	Downtown (Non-Vacant Land Infill)	No	No
	4700320	NMX	Neighborhood Mixed Use	Downtown Neighborhood Center	0.42	12				5 Moderate	Vacant	Downtown (Non-Vacant Land Infill)	No	No

				T				VENTORY (2013-2		/				
		Zone			Acre	Zoning Min.	Zoning Max.	Density Used for	Minimum	Affordability			Environment al	lnfrastructur e
Site Type	APN	Code	Zoning	General Plan	s	Density	Density	Capacity	Capacity	Level	Existing Use	Development Area	Constraints	Constraints
Vacant	4612721 0T	NMX	Neighborhood Mixed Use	Downtown Neighborhood Center	0.35	12	16	12	4	4 Moderate	Vacant	Downtown (Non-Vacant Land Infill)	No	No
Vacant	4612721 1T	NMX	Neighborhood Mixed Use	Downtown Neighborhood Center	0.26	12	16	12		Moderate	Vacant	Downtown (Non-Vacant Land	No	No
	4612721 6T	NMX	Neighborhood Mixed Use	Downtown Neighborhood	0.33	12		12		1 Moderate		Downtown (Non-Vacant Land Infill)	No	
Vacant	4612721		Ť	Center Downtown Neighborhood							Vacant	Downtown (Non-Vacant Land	No	No
Vacant	7T 4651820	NMX	Neighborhood Mixed Use	Center Downtown Neighborhood	0.28	12	16	12	3	3 Moderate	Vacant	Infill) Downtown (Non-Vacant Land	No	No
Vacant	8 4651810	NMX	Neighborhood Mixed Use	Center Downtown Neighborhood	0.13	12	16	12	2	2 Moderate	Vacant	Infill) Downtown (Non-Vacant Land	No	No
Vacant	7	NMX	Neighborhood Mixed Use	Center	0.17	12	16	12	2	2 Moderate	Vacant	Infill)	No	No
Vacant	4602960 9	NMX	Neighborhood Mixed Use	Downtown Neighborhood Center	0.56	12	16	12	7	Moderate	Vacant	Downtown (Non-Vacant Land Infill)	No	No
Vacant	4602740 9	NMX	Neighborhood Mixed Use	Downtown Neighborhood Center	0.60	12	16	12	-	Moderate	Vacant	Downtown (Non-Vacant Land Infill)	No	No
	4591022			Downtown Neighborhood								Downtown (Non-Vacant Land		
Vacant	4600722	NMX	Neighborhood Mixed Use	Center Downtown Neighborhood	0.21	12	16	12		8 Moderate	Vacant	Infill) Downtown (Non-Vacant Land	No	No
Vacant	7 4600523	NMX	Neighborhood Mixed Use	Center Downtown Neighborhood	0.23	12	16	12	3	3 Moderate	Vacant	Infill) Downtown (Non-Vacant Land	No	No
Vacant	9 4492600	NMX	Neighborhood Mixed Use	Center Downtown Neighborhood	0.18	12	16	12	2	2 Moderate	Vacant	Infill) Downtown (Non-Vacant Land	No	No
Vacant	1	NMX	Neighborhood Mixed Use	Center	4.27	12	16	12	51	Moderate	Vacant	Infill)	No	No
Vacant	4421112 0	NMX	Neighborhood Mixed Use	Downtown Neighborhood Center	1.75	12	16	12		Moderate	Vacant	Downtown (Non-Vacant Land Infill)	No	No
	4420904		Neighborhood Mixed Use	Downtown Neighborhood	0.51	12		12		6 Moderate		Downtown (Non-Vacant Land	No	
Vacant	4420904	NMX		Center Downtown Neighborhood			16				Vacant	Infill) Downtown (Non-Vacant Land	NO	No
Vacant	8 3160220	NMX	Neighborhood Mixed Use	Center	0.69	12	16	12	8	8 Moderate	Vacant	Infill) Existing Neighborhoods South	No	No
Vacant	1 4720402	NMX	Neighborhood Mixed Use	Mixed Use Neighborhood	6.48	12	16	12	78	3 Moderate	Vacant	of Shaw Existing Neighborhoods South	No	No
Vacant	5	NMX	Neighborhood Mixed Use	Mixed Use Neighborhood	0.64	12	16	12	8	8 Moderate	Vacant	of Shaw	No	No
Vacant	4720402	NMX	Neighborhood Mixed Use	Mixed Use Neighborhood	0.64	12	16	12	ş	Moderate	Vacant	Existing Neighborhoods South of Shaw	No	No
	4720402											Existing Neighborhoods South		
Vacant	4720402	NMX	Neighborhood Mixed Use	Mixed Use Neighborhood	0.64	12		12		8 Moderate	Vacant	of Shaw Existing Neighborhoods South	No	No
Vacant	8 4522240	NMX	Neighborhood Mixed Use	Mixed Use Neighborhood	0.64	12	16	12	8	8 Moderate	Vacant	of Shaw Existing Neighborhoods South	No	No
Vacant	6 4522240	NMX	Neighborhood Mixed Use	Mixed Use Neighborhood	0.17	12	16	12	2	2 Moderate	Vacant	of Shaw	No	No
Vacant	5T	NMX	Neighborhood Mixed Use	Mixed Use Neighborhood	0.17	12	16	12	2	2 Moderate	Vacant	Existing Neighborhoods South of Shaw	No	No
Vacant	4522241 5	NMX	Neighborhood Mixed Use	Mixed Use Neighborhood	0.24	12	16	12	2	Moderate	Vacant	Existing Neighborhoods South of Shaw	No	No
	4521460	NMX										Existing Neighborhoods South of Shaw		
Vacant	4521460		Neighborhood Mixed Use	Mixed Use Neighborhood	0.20	12		12		2 Moderate	Vacant	Existing Neighborhoods South	No	No
Vacant	8 4521411	NMX	Neighborhood Mixed Use	Mixed Use Neighborhood	0.15	12	16	12	2	2 Moderate	Vacant	of Shaw BRT Corridors (Non-Vacant	No	No
Vacant	7 4521430	NMX	Neighborhood Mixed Use	Mixed Use Neighborhood	0.30	12	16	12	4	1 Moderate	Vacant	Land Infill) Existing Neighborhoods South	No	No
Vacant	2	NMX	Neighborhood Mixed Use	Mixed Use Neighborhood	0.24	12	16	12	3	Moderate	Vacant	of Shaw	No	No
Vacant	4520620 7	NMX	Neighborhood Mixed Use	Mixed Use Neighborhood	0.13	12	16	12	2	2 Moderate	Vacant	Existing Neighborhoods South of Shaw	No	No
	4512121	NMX	Neighborhood Mixed Use	Mixed Use Neighborhood	0.15	12		12		2 Moderate		Existing Neighborhoods South of Shaw	No	No
Vacant	3123001					12					Vacant	DA-1 North (West Growth		
Vacant	2 3120813	RE	Residential Estate	Residential Low Density	1.54	0	0.2	0.2	(Above Moderate	Vacant	Area North of Clinton) DA-4 West (West Growth Area	No	No
Vacant	6 5050600	RE	Residential Estate Residential Multi-Family, Medium	Residential Low Density Residential Medium High	2.03	0	0.2	0.2	(Above Moderate	Vacant	South of Clinton) DA-1 North (West Growth	No	No
Vacant	8	RM-1	High Density	Density	15.14	12	15	12	182	2 Moderate	Vacant	Area North of Clinton)	No	No
Vacant	5790746 5S	RM-1	Residential Multi-Family, Medium High Density	Residential Medium High Density	11.23	12	15	12	135	Moderate	Vacant	Existing Neighborhoods North of Shaw	No	No
Vacant	5113632	RM-1	Residential Multi-Family, Medium High Density	Residential Medium High Density	2.34	12		12	20	3 Moderate	Vacant	DA-1 North (West Growth Area North of Clinton)	No	No
	4170705		Residential Multi-Family, Medium	Residential Medium High								Existing Neighborhoods North		
Vacant	8 4811302	RM-1	High Density Residential Multi-Family, Medium	Density Residential Medium High	1.86	12	15	12	22	2 Moderate	vacant	of Shaw Existing Neighborhoods South	No	No
Vacant	6 4790203	RM-1	High Density Residential Multi-Family, Medium	Density Residential Medium High	5.96	12	15	12	71	Moderate	Vacant	of Shaw DA-1 South (Southwest	No	No
Vacant	3	RM-1	High Density	Density	0.41	12	15	12	5	5 Moderate	Vacant	Growth Area)	No	No
Vacant	4790203 5	RM-1	Residential Multi-Family, Medium High Density	Residential Medium High Density	3.97	12	15	12	48	Moderate	Vacant	DA-1 South (Southwest Growth Area)	No	No
	4790203	RM-1	Residential Multi-Family, Medium	Residential Medium High				12		1 Moderate	Vacant	DA-1 South (Southwest		No
Vacant	4790204		High Density Residential Multi-Family, Medium	Density Residential Medium High	2.00	12						Growth Area) DA-1 South (Southwest	No	
Vacant	3 4713400	RM-1	High Density Residential Multi-Family, Medium	Density Residential Medium High	6.48	12	15	12	78	3 Moderate	Vacant	Growth Area) Existing Neighborhoods South	No	No
Vacant	1 4712200	RM-1	High Density Residential Multi-Family, Medium	Density Residential Medium High	2.27	12	15	12	27	7 Moderate	Vacant	of Shaw Existing Neighborhoods South	No	No
Vacant	5	RM-1	High Density	Density	0.96	12	15	12	12	2 Moderate	Vacant	of Shaw	No	No
Vacant	4710622 9	RM-1	Residential Multi-Family, Medium High Density	Residential Medium High Density	0.17	12	15	12		2 Moderate	Vacant	Existing Neighborhoods South of Shaw	No	No
	4721903		Residential Multi-Family, Medium	Residential Medium High								Existing Neighborhoods South		
Vacant	5 4721903	RM-1	High Density Residential Multi-Family, Medium	Density Residential Medium High	0.60	12	15	12		Moderate	Vacant	of Shaw Existing Neighborhoods South	No	No
Vacant	6 472200X	RM-1	High Density Residential Multi-Family, Medium	Density Residential Medium High	0.60	12	15	12	7	Moderate	Vacant	of Shaw Existing Neighborhoods South	No	No
Vacant	в	RM-1	High Density	Density	2.11	12	15	12	25	5 Moderate	Vacant	of Shaw	No	No
Vacant	4522261	RM-1	Residential Multi-Family, Medium High Density	Residential Medium High Density	0.43	12	15	12		Moderate	Vacant	Existing Neighborhoods South of Shaw	No	No

					TABLE	E B-1 S	ITES IN	VENTORY (2013-2	2023 RHNA)					
						Zonina	Zoning		,				Environment	t Infrastructur
		Zone			Acre	Min.	Max.	Density Used for	Minimum	Affordability			al	е
Site Type	4522331	Code	Zoning Residential Multi-Family, Medium	General Plan Residential Medium High	s I	Density	Density	Capacity	Capacity	Level	Existing Use	Development Area Existing Neighborhoods South	Constraints	Constraints
Vacant	8	RM-1	High Density	Density	0.32	12	15	12	4	Moderate	Vacant	of Shaw	No	No
Vacant	4522322	RM-1	Residential Multi-Family, Medium High Density	Residential Medium High Density	1.14	12	15	12	14	Moderate	Vacant	Existing Neighborhoods South of Shaw	No	No
	4522322		Residential Multi-Family, Medium	Residential Medium High								Existing Neighborhoods South	110	
Vacant	3 4522412	RM-1	High Density Residential Multi-Family, Medium	Density Residential Medium High	0.35	12	15	12	4	Moderate	Vacant	of Shaw Existing Neighborhoods South	No	No
Vacant	1	RM-1	High Density	Density	0.17	12	15	12	2	Moderate	Vacant	of Shaw	No	No
Vacant	4521552	RM-1	Residential Multi-Family, Medium High Density	Residential Medium High Density	0.15	12	15	12	2	Moderate	Vacant	Existing Neighborhoods South of Shaw	No	No
	4521551		Residential Multi-Family, Medium	Residential Medium High								Existing Neighborhoods South	110	
Vacant	2 4521651	RM-1	High Density Residential Multi-Family, Medium	Density Residential Medium High	0.15	12	15	12	2	Moderate	Vacant	of Shaw Existing Neighborhoods South	No	No
Vacant	3	RM-1	High Density	Density	0.15	12	15	12	2	Moderate	Vacant	of Shaw	No	No
Vacant	4521651 4	RM-1	Residential Multi-Family, Medium High Density	Residential Medium High Density	0.52	12	15	12	6	Moderate	Vacant	Existing Neighborhoods South of Shaw	No	No
	4520660		Residential Multi-Family, Medium	Residential Medium High								Existing Neighborhoods South		
Vacant	2 4520821	RM-1	High Density Residential Multi-Family, Medium	Density Residential Medium High	0.15	12	15	12	2	Moderate	Vacant	of Shaw Existing Neighborhoods South	No	No
Vacant	1	RM-1	High Density	Density	0.18	12	15	12	2	Moderate	Vacant	of Shaw	No	No
Vacant	4520811 2	RM-1	Residential Multi-Family, Medium High Density	Residential Medium High Density	0.18	12	15	12	2	Moderate	Vacant	Existing Neighborhoods South of Shaw	No	No
	4501540		Residential Multi-Family, Medium	Residential Medium High								Existing Neighborhoods South		
Vacant	1T 4532511	RM-1	High Density Residential Multi-Family, Medium	Density Residential Medium High	0.16	12	15	12	2	Moderate	Vacant	of Shaw Existing Neighborhoods South	No	No
Vacant	2	RM-1	High Density	Density	0.31	12	15	12	4	Moderate	Vacant	of Shaw	No	No
Vacant	4512310 3	RM-1	Residential Multi-Family, Medium High Density	Residential Medium High Density	0.16	12	15	12	2	Moderate	Vacant	Existing Neighborhoods South of Shaw	No	No
	4473032		Residential Multi-Family, Medium	Residential Medium High								Existing Neighborhoods South		
Vacant	4473032	RM-1	High Density Residential Multi-Family, Medium	Density Residential Medium High	0.31	12	15	12	4	Moderate	Vacant	of Shaw Existing Neighborhoods South	No	No
Vacant	8 4440930	RM-1	High Density Residential Multi-Family, Medium	Density Residential Medium High	0.13	12	15	12	2	Moderate	Vacant	of Shaw	No	No
Vacant	1	RM-1	High Density	Density	0.16	12	15	12	2	Moderate	Vacant	Existing Neighborhoods South of Shaw	No	No
	4440931	DM 4	Residential Multi-Family, Medium	Residential Medium High	0.40	40	45	40		Ma - 1 4 -	V	Existing Neighborhoods South	N	NI-
Vacant	4440931	RM-1	High Density Residential Multi-Family, Medium	Density Residential Medium High	0.13	12	15	12		Moderate	Vacant	of Shaw Existing Neighborhoods South	No	No
Vacant	2 4440860	RM-1	High Density Residential Multi-Family, Medium	Density Residential Medium High	0.16	12	15	12	2	Moderate	Vacant	of Shaw Existing Neighborhoods South	No	No
Vacant	7	RM-1	High Density	Density	0.15	12	15	12	2	Moderate	Vacant	of Shaw	No	No
) (t	4440861	RM-1	Residential Multi-Family, Medium High Density	Residential Medium High	0.24	12	15	12		Moderate	Vacant	Existing Neighborhoods South of Shaw	No	No
Vacant	4440911	KIVI-I	Residential Multi-Family, Medium	Density Residential Medium High	0.24	12	15	12		woderate	Vacant	Existing Neighborhoods South	INU	INU
Vacant	0 4433362	RM-1	High Density Residential Multi-Family, Medium	Density Residential Medium High	0.14	12	15	12	2	Moderate	Vacant	of Shaw Existing Neighborhoods South	No	No
Vacant	3	RM-1	High Density	Density	0.35	12	15	12	4	Moderate	Vacant	of Shaw	No	No
Vacant	4431111	RM-1	Residential Multi-Family, Medium High Density	Residential Medium High Density	0.15	12	15	12		Moderate	Vacant	Existing Neighborhoods South of Shaw	No	No
Vacant	4332300		Residential Multi-Family, Medium	Residential Medium High								Existing Neighborhoods South	110	140
Vacant	3 4332300	RM-1	High Density Residential Multi-Family, Medium	Density Residential Medium High	1.15	12	15	12	14	Moderate	Vacant	of Shaw Existing Neighborhoods South	No	No
Vacant	6	RM-1	High Density	Density	0.58	12	15	12	7	Moderate	Vacant	of Shaw	No	No
Vacant	5110125	RM-1	Residential Multi-Family, Medium High Density	Residential Medium High Density	1.87	12	15	12	22	Moderate	Vacant	DA-1 North (West Growth Area North of Clinton)	No	No
	4330500		Residential Multi-Family, Medium	Residential Medium High								DA-1 North (West Growth		
Vacant	6 5112403	RM-1	High Density Residential Multi-Family, Medium	Density Residential Medium High	1.48	12	15	12	18	Moderate	Vacant	Area North of Clinton) DA-1 North (West Growth	No	No
Vacant	3	RM-1	High Density	Density	9.58	12	15	12	115	Moderate	Vacant	Area North of Clinton)	No	No
Vacant	5112403 6	RM-1	Residential Multi-Family, Medium High Density	Residential Medium High Density	0.62	12	15	12	7	Moderate	Vacant	DA-1 North (West Growth Area North of Clinton)	No	No
Vacant	5112403		Residential Multi-Family, Medium	Residential Medium High								DA-1 North (West Growth	110	
Vacant	7 4360807	RM-1	High Density Residential Multi-Family, Medium	Density Residential Medium High	9.74	12	15	12	117	Moderate	Vacant	Area North of Clinton) Existing Neighborhoods South	No	No
Vacant	2	RM-1	High Density	Density	0.40	12	15	12	5	Moderate	Vacant	of Shaw	No	No
Vacant	4360807 4	RM-1	Residential Multi-Family, Medium High Density	Residential Medium High Density	0.16	12	15	12	, , , , , , , , , , , , , , , , , , , ,	Moderate	Vacant	Existing Neighborhoods South of Shaw	No	No
	4262911		Residential Multi-Family, Medium	Residential Medium High		12						Existing Neighborhoods South		
Vacant	6 4302100	RM-1	High Density Residential Multi-Family, Medium	Density Residential Medium High	0.53	12	15	12	6	Moderate	Vacant	of Shaw Existing Neighborhoods South	No	No
Vacant	7	RM-1	High Density	Density	0.90	12	15	12	11	Moderate	Vacant	of Shaw	No	No
Vacant	4303813 1	RM-1	Residential Multi-Family, Medium High Density	Residential Medium High Density	1.12	12	15	12	19	Moderate	Vacant	Existing Neighborhoods South of Shaw	No	No
	4245012		Residential Multi-Family, Medium	Residential Medium High			15	40				Existing Neighborhoods South		
Vacant	6 4160400	RM-1	High Density Residential Multi-Family, Medium	Density Residential Medium High	3.66	12	15	12	44	Moderate	Vacant	of Shaw Existing Neighborhoods North	No	No
Vacant	9	RM-1	High Density	Density	2.68	12	15	12	32	Moderate	Vacant	of Shaw	No	No
Vacant	5092200 1S	RM-1	Residential Multi-Family, Medium High Density	Residential Medium High Density	0.21	12	15	12	2	Moderate	Vacant	Existing Neighborhoods North of Shaw	No	No
	5092100		High Density Residential Multi-Family, Medium	Residential Medium High								Existing Neighborhoods North		
Vacant	1S 5093604	RM-1	High Density Residential Multi-Family, Medium	Density Residential Medium High	0.21	12	15	12	2	Moderate	Vacant	of Shaw Existing Neighborhoods North	No	No
Vacant	0S	RM-1	High Density	Density	2.56	12	15	12	31	Moderate	Vacant	of Shaw	No	No
Vacant	5093604 1	RM-1	Residential Multi-Family, Medium High Density	Residential Medium High Density	2.51	12	15	12	30	Moderate	Vacant	Existing Neighborhoods North of Shaw	No	No
	5090306		Residential Multi-Family, Medium	Residential Medium High								Existing Neighborhoods North		
Vacant	9S 4156852	RM-1	High Density Residential Multi-Family, Medium	Density Residential Medium High	4.48	12	15	12	54	Moderate	vacant	of Shaw Existing Neighborhoods North	No	No
Vacant	6	RM-1	High Density	Density	0.34	12	15	12	4	Moderate	Vacant	of Shaw	No	No
Vacant	4156852 7	RM-1	Residential Multi-Family, Medium High Density	Residential Medium High Density	0.34	12	15	12		Moderate	Vacant	Existing Neighborhoods North of Shaw	No	No
	4156853		High Density Residential Multi-Family, Medium	Residential Medium High								Existing Neighborhoods North		
Vacant	6 4156853	RM-1	High Density Residential Multi-Family, Medium	Density Residential Medium High	0.35	12	15	12	4	Moderate	Vacant	of Shaw Existing Neighborhoods North	No	No
Vacant	9	RM-1	High Density	Density	0.47	12	15	12	e	Moderate	Vacant	of Shaw	No	No

		1						VENTORY (2013-2					1	1
		Zone			Acre	Zoning Min.	Zoning Max.	Density Used for	Minimum	Affordability			Environment al	Infrastructur e
Site Type	APN	Code	Zoning	General Plan	s	Density	Density	Capacity	Capacity	Level	Existing Use	Development Area	Constraints	Constraints
Vacant	4150281 7U	RM-1	Residential Multi-Family, Medium High Density	Residential Medium High Density	6.98	12	15	12	84	Moderate	Vacant	Existing Neighborhoods North of Shaw	No	No
Vacant	5041040	RM-1	Residential Multi-Family, Medium High Density	Residential Medium High Density	0.17	12	15	12		Moderate	Vacant	Existing Neighborhoods North of Shaw	No	No
	5041011		Residential Multi-Family, Medium	Residential Medium High								Existing Neighborhoods North	NO	
Vacant	1 5041011	RM-1	High Density Residential Multi-Family, Medium	Density Residential Medium High	0.26	12	15	12	3	Moderate	Vacant	of Shaw Existing Neighborhoods North	No	No
Vacant	3	RM-1	High Density	Density	0.17	12	15	12	2	Moderate	Vacant	of Shaw	No	No
Vacant	5041010 4	RM-1	Residential Multi-Family, Medium High Density	Residential Medium High Density	0.17	12	15	12	2	Moderate	Vacant	Existing Neighborhoods North of Shaw	No	No
Vacant	5041130 1S	RM-1	Residential Multi-Family, Medium High Density	Residential Medium High Density	0.14	12	15	12		Moderate	Vacant	Existing Neighborhoods North of Shaw	No	No
	5041221		Residential Multi-Family, Medium	Residential Medium High								Existing Neighborhoods North	INU	
Vacant	6S 5041120	RM-1	High Density Residential Multi-Family, Medium	Density Residential Medium High	0.35	12	15	12	4	Moderate	Vacant	of Shaw Existing Neighborhoods North	No	No
Vacant	1 5041112	RM-1	High Density Residential Multi-Family, Medium	Density Residential Medium High	0.17	12	15	12	2	Moderate	Vacant	of Shaw	No	No
Vacant	0	RM-1	High Density	Residential Medium High Density	0.19	12	15	12	2	Moderate	Vacant	Existing Neighborhoods North of Shaw	No	No
	5041112	RM-1	Residential Multi-Family, Medium High Density	Residential Medium High	0.35	12	15	12		Moderate	Vacant	Existing Neighborhoods North of Shaw	No	No
Vacant	5041210	rtivi- i	Residential Multi-Family, Medium	Density Residential Medium High	0.35	12	15				Vacant	Existing Neighborhoods North	INU	No
Vacant	6S 5041211	RM-1	High Density Residential Multi-Family, Medium	Density Residential Medium High	0.17	12	15	12	2	Moderate	Vacant	of Shaw Existing Neighborhoods North	No	No
Vacant	0S	RM-1	High Density	Density	0.17	12	15	12	2	Moderate	Vacant	of Shaw	No	No
Vacant	5041230 9S	RM-1	Residential Multi-Family, Medium High Density	Residential Medium High Density	0.17	12	15	12	2	Moderate	Vacant	Existing Neighborhoods North of Shaw	No	No
	5041230 1S		Residential Multi-Family, Medium	Residential Medium High		12		12		Moderate		Existing Neighborhoods North of Shaw	No	
Vacant	5041230	RM-1	High Density Residential Multi-Family, Medium	Density Residential Medium High	0.17	12	15				Vacant	Existing Neighborhoods North	NO	No
Vacant	3S 5030200	RM-1	High Density Residential Multi-Family, Medium	Density Residential Medium High	0.23	12	15	12	3	Moderate	Vacant	of Shaw Existing Neighborhoods North	No	No
Vacant	8	RM-1	High Density	Density	4.03	12	15	12	48	Moderate	Vacant	of Shaw	No	No
Vacant	4040904	RM-1	Residential Multi-Family, Medium High Density	Residential Medium High Density	8.72	12	15	12	105	Moderate	Vacant	Existing Neighborhoods North of Shaw	No	No
	4040904		Residential Multi-Family, Medium	Residential Medium High								Existing Neighborhoods North		
Vacant	7 4030300	RM-1	High Density Residential Multi-Family, Medium	Density Residential Medium High	8.32	12	15	12	100	Moderate	Vacant	of Shaw Existing Neighborhoods North	No	No
Vacant	7 5670306	RM-1	High Density Residential Multi Family, Medium	Density Residential Medium High	2.77	12	15	12	33	Moderate	Vacant	of Shaw	No	No
Vacant	4	RM-1	Residential Multi-Family, Medium High Density	Residential Medium High Density	4.32	12	15	12	52	Moderate	Vacant	Existing Neighborhoods North of Shaw	No	No
Vecent	5780101	RM-1	Residential Multi-Family, Medium High Density	Residential Medium High	4.24	10	15	12	51	Moderate	Vacant	Existing Neighborhoods North of Shaw	No	No
Vacant	5772107		Residential Multi-Family, Medium	Density Residential Medium High		12					Vacant	Existing Neighborhoods North	INU	No
Vacant	9 5790902	RM-1	High Density Residential Multi-Family, Medium	Density Residential Medium High	1.87	12	15	12	22	Moderate	Vacant	of Shaw Existing Neighborhoods North	No	No
Vacant	3S	RM-1	High Density	Density	12.07	12	15	12	145	Moderate	Vacant	of Shaw	No	No
Vacant	5790740 1S	RM-1	Residential Multi-Family, Medium High Density	Residential Medium High Density	13.78	12	15	12	165	Moderate	Vacant	Existing Neighborhoods North of Shaw	No	No
	5112500		Residential Multi-Family, Medium	Residential Medium High		12						DA-1 North (West Growth	No	
Vacant	5090307	RM-1	High Density Residential Multi-Family, Medium	Density Residential Medium High	4.85		15	12		Moderate	Vacant	Area North of Clinton) Existing Neighborhoods North	NO	No
Vacant	4S 5090306	RM-1	High Density Residential Multi-Family, Medium	Density Residential Medium	8.22	12	15	12	99	Moderate	Vacant	of Shaw Existing Neighborhoods North	No	No
Vacant	9S	RM-1	High Density	Density	5.57	12	15	12	67	Moderate	vacant	of Shaw	No	No
Vacant	5790902 0S	RM-1	Residential Multi-Family, Medium High Density	Residential Medium High Density	10.81	12	15	12	130	Moderate	Vacant	Existing Neighborhoods North of Shaw	No	No
	4420300		Residential Multi-Family, Medium	Residential Medium High		40						DA-1 North (West Growth	NI-	
Vacant	5061300	RM-1	High Density Residential Multi-Family, Medium	Density Residential Medium High	2.19	12	15	12	26	Moderate	Vacant	Area North of Clinton) Existing Neighborhoods North	No	No
Vacant	8S 5061300	RM-1	High Density Residential Multi-Family, Medium	Density Residential Medium High	5.77	12	15	12	69	Moderate	Vacant	of Shaw Existing Neighborhoods North	No	No
Vacant	9S	RM-1	High Density	Density	0.93	12	15	12	11	Moderate	Vacant	of Shaw	No	No
Vacant	5073302 2ST	RM-1	Residential Multi-Family, Medium High Density	Residential Medium High Density	0.27	12	15	12	3	Moderate	Vacant	Existing Neighborhoods North of Shaw	No	No
	5073302		Residential Multi-Family, Medium	Residential Medium High								Existing Neighborhoods North	NI-	
Vacant	5073200	RM-1	High Density Residential Multi-Family, Medium	Density Residential Medium High	0.20	12	15	12		Moderate	Vacant	of Shaw Existing Neighborhoods North	No	No
Vacant	1 4460203	RM-1	High Density Residential Multi-Family, Medium	Density Residential Medium High	2.70	12	15	12	32	Moderate	Vacant	of Shaw Existing Neighborhoods South	No	No
Vacant	8	RM-1	High Density	Density	0.47	12	15	12	6	Moderate	Vacant	of Shaw	No	No
Vacant	4460204 0T	RM-1	Residential Multi-Family, Medium High Density	Residential Medium High Density	4.49	12	15	12	54	Moderate	Vacant	Existing Neighborhoods South of Shaw	No	No
	4810500		Residential Multi-Family, Medium	Residential Medium High								Existing Neighborhoods South		
Vacant	3 4811000	RM-1	High Density Residential Multi-Family, Medium	Density Residential Medium High	23.18	12	15	12	278	Moderate	Vacant	Existing Neighborhoods South	No	No
Vacant	9 4811001	RM-1	High Density Residential Multi-Family, Medium	Density Residential Medium High	2.71	12	15	12	32	Moderate	Vacant	of Shaw Existing Neighborhoods South	No	No
Vacant	0	RM-1	High Density Residential Multi-Family, Medium	Density	22.79	12	15	12	274	Moderate	Vacant	of Shaw	No	No
Vacant	3132910	RM-1	Residential Multi-Family, Medium High Density	Residential Medium High Density	0.15	12	15	12		Moderate	Vacant	Existing Neighborhoods South of Shaw	No	No
	4351730		Residential Multi-Family, Medium	Residential Medium High								Existing Neighborhoods South	INO	
Vacant	2 4351730	RM-1	High Density Residential Multi-Family, Medium	Density Residential Medium High	0.21	12	15	12	2	Moderate	Vacant	of Shaw Existing Neighborhoods South	No	No
Vacant	8	RM-1	High Density	Density	0.69	12	15	12	8	Moderate	Vacant	of Shaw	No	No
Vacant	4250421 5	RM-1	Residential Multi-Family, Medium High Density	Residential Medium High Density	0.44	12	15	12	F	Moderate	Vacant	Existing Neighborhoods South of Shaw	No	No
	4250413		Residential Multi-Family, Medium	Residential Medium High								Existing Neighborhoods South		
Vacant	6 4340205	RM-1	High Density Residential Multi-Family, Medium	Density Residential Medium High	0.34	12	15	12	4	Moderate	Vacant	of Shaw Existing Neighborhoods South	No	No
Vacant	7 4340200	RM-1	High Density Residential Multi-Family, Medium	Density Residential Medium High	0.70	12	15	12	8	Moderate	Vacant	of Shaw Existing Neighborhoods South	No	No
Vacant	6T	RM-1	High Density	Density	0.72	12	15	12	9	Moderate	Vacant	of Shaw	No	No
	4340207	1	Residential Multi-Family, Medium	Residential Medium High						1		Existing Neighborhoods South	1	1

					TABL	E B-1 S		/ENTORY (2013-2	2023 RHNA)					
						Zonina	Zoning		,				Environment	Infrastructur
		Zone			Acre	Min.	Max.	Density Used for	Minimum	Affordability			al	е
Site Type	4340208	Code	Zoning Residential Multi-Family, Medium	General Plan Residential Medium High	S	Density	Density	Capacity	Capacity	Level	Existing Use	Development Area Existing Neighborhoods South	Constraints	Constraints
Vacant	1 4330320	RM-1	High Density Residential Multi-Family, Medium	Density Residential Medium High	6.00	12	15	12	72	Moderate	Vacant	of Shaw DA-1 North (West Growth	No	No
Vacant	7	RM-1	High Density	Density	7.26	12	15	12	87	Moderate	Vacant	Area North of Clinton)	No	No
Vacant	4330902 4S	RM-1	Residential Multi-Family, Medium High Density	Residential Medium High Density	3.06	12	15	12	37	Moderate	Vacant	DA-1 North (West Growth Area North of Clinton)	No	No
	4352642		Residential Multi-Family, Medium	Residential Medium High								Existing Neighborhoods South		
Vacant	4420100	RM-1	High Density Residential Multi-Family, Medium	Density Residential Medium High	0.16	12	15	12		Moderate	Vacant	of Shaw Existing Neighborhoods South	No	No
Vacant	2U 4811100	RM-1	High Density Residential Multi-Family, Medium	Density Residential Medium High	1.73	12	15	12	21	Moderate	Vacant	of Shaw Existing Neighborhoods South	No	No
Vacant	5 4811102	RM-1	High Density Residential Multi-Family, Medium	Density	6.27	12	15	12	75	Moderate	Vacant	of Shaw Existing Neighborhoods South	No	No
Vacant	4811102	RM-1	High Density	Residential Medium High Density	2.65	12	15	12	32	Moderate	Vacant	of Shaw	No	No
Vacant	4560303 4T	RM-1	Residential Multi-Family, Medium High Density	Residential Medium High Density	4.17	12	15	12	50	Moderate	Vacant	Existing Neighborhoods South of Shaw	No	No
	5030201		Residential Multi-Family, Medium	Residential Medium High								Existing Neighborhoods North		
Vacant	1 4072040	RM-1	High Density Residential Multi-Family, Medium	Density Residential Medium High	11.20	12	15	12		Moderate	Vacant	of Shaw Existing Neighborhoods North	No	No
Vacant	2 4540910	RM-1	High Density Residential Multi-Family, Medium	Density Residential Medium High	2.56	12	15	12	31	Moderate	Vacant	of Shaw Existing Neighborhoods South	No	No
Vacant	2	RM-1	High Density	Density	0.20	12	15	12	2	Moderate	Vacant	of Shaw	No	No
Vacant	4631203 0	RM-1	Residential Multi-Family, Medium High Density	Residential Medium High Density	0.18	12	15	12	2	Moderate	Vacant	Existing Neighborhoods South of Shaw	No	No
Vecent	4790203	RM-1	Residential Multi-Family, Medium	Residential Medium High	0.26	12	15	12		Moderate	Vacant	DA-1 South (Southwest	No	No
Vacant	4800306		High Density Residential Multi-Family, Urban	Density Residential Urban								Growth Area) Existing Neighborhoods South	No	No
Vacant	0 5090203	RM-2	Neighborhood Residential Multi-Family, Urban	Neighborhood Residential Urban	3.53	16	30	16	57	Very Low/Low	Vacant	of Shaw Existing Neighborhoods North	No	No
Vacant	5S	RM-2	Neighborhood	Neighborhood Residential Urbon	10.76	16	30	16	172	Very Low/Low	Vacant	of Shaw	No	No
Vacant	4770407 5ST	RM-2	Residential Multi-Family, Urban Neighborhood	Residential Urban Neighborhood	1.19	16	30	16	19	Very Low/Low	Vacant	DA-1 South (Southwest Growth Area)	No	No
Vacant	4770407 5ST	RM-2	Residential Multi-Family, Urban Neighborhood	Residential Urban Neighborhood	4.91	16	30	16	79	Very Low/Low	Vacant	DA-1 South (Southwest Growth Area)	No	No
	5100220		Residential Multi-Family, Urban	Residential Urban								DA-1 North (West Growth		
Vacant	1S 5050606	RM-2	Neighborhood Residential Multi-Family, Urban	Neighborhood Residential Urban	4.76	16	30	16	76	Very Low/Low	Vacant	Area North of Clinton) DA-1 North (West Growth	No	No
Vacant	6 5050607	RM-2	Neighborhood Residential Multi-Family, Urban	Neighborhood Residential Urban	1.33	16	30	16	21	Very Low/Low	Vacant	Area North of Clinton) DA-1 North (West Growth	No	No
Vacant	0	RM-2	Neighborhood	Neighborhood	0.45	16	30	16	7	Very Low/Low	Vacant	Area North of Clinton)	No	No
Vacant	5050607 4	RM-2	Residential Multi-Family, Urban Neighborhood	Residential Urban Neighborhood	24.32	16	30	16	389	Very Low/Low	Vacant	DA-1 North (West Growth Area North of Clinton)	No	No
	5061302 1T	RM-2	Residential Multi-Family, Urban	Residential Urban Neighborhood	0.54	16	30	16		Very Low/Low	Vacant	Existing Neighborhoods North of Shaw	No	No
Vacant	5061302		Neighborhood Residential Multi-Family, Urban	Residential Urban								Existing Neighborhoods North		No
Vacant	8 5060101	RM-2	Neighborhood Residential Multi-Family, Urban	Neighborhood Residential Urban	16.45	16	30	16	263	Very Low/Low	Vacant	of Shaw Existing Neighborhoods North	No	No
Vacant	4T 5002002	RM-2	Neighborhood Residential Multi-Family, Urban	Neighborhood Residential Urban	4.04	16	30	16	65	Very Low/Low	Vacant	of Shaw Existing Neighborhoods North	No	No
Vacant	7S	RM-2	Neighborhood	Neighborhood	0.81	16	30	16	13	Very Low/Low	Vacant	of Shaw	No	No
Vacant	5002002 8S	RM-2	Residential Multi-Family, Urban Neighborhood	Residential Urban Neighborhood	0.93	16	30	16	15	Very Low/Low	Vacant	Existing Neighborhoods North of Shaw	No	No
	5002002	RM-2	Residential Multi-Family, Urban	Residential Urban	2.04	16	30			1		Existing Neighborhoods North of Shaw		
Vacant	9S 5004501		Neighborhood Residential Multi-Family, Urban	Neighborhood Residential Urban				16		Very Low/Low	Vacant	Existing Neighborhoods North	No	No
Vacant	X 4040210	RM-2	Neighborhood Residential Multi-Family, Urban	Neighborhood Residential Urban	0.59	16	30	16	9	Very Low/Low	Vacant	of Shaw Existing Neighborhoods North	No	No
Vacant	2	RM-2	Neighborhood	Neighborhood Residential Urban	4.52	16	30	16	72	Very Low/Low	Vacant	of Shaw Existing Neighborhoods North	No	No
Vacant	5040911 7	RM-2	Residential Multi-Family, Urban Neighborhood	Neighborhood	12.81	16	30	16	205	Very Low/Low	Vacant	of Shaw	No	No
Vacant	5040911 8ST	RM-2	Residential Multi-Family, Urban Neighborhood	Residential Urban Neighborhood	0.28	16	30	16	5	Very Low/Low	Vacant	Existing Neighborhoods North of Shaw	No	No
	5790740		Residential Multi-Family, Urban	Residential Urban								Existing Neighborhoods North		
Vacant	1S 5090307	RM-2	Neighborhood Residential Multi-Family, Urban	Neighborhood Residential Urban	3.34	16		16		Very Low/Low	Vacant	of Shaw Existing Neighborhoods North	No	No
Vacant	2S 5110230	RM-2	Neighborhood Residential Multi-Family, Urban	Neighborhood Residential Urban	3.23	16	30	16	52	Very Low/Low	vacant	of Shaw DA-1 North (West Growth	No	No
Vacant	1	RM-2	Neighborhood Residential Multi-Family, Urban	Neighborhood	14.57	16	30	16	233	Very Low/Low	Vacant	Area North of Clinton)	No	No
Vacant	5040913 5	RM-2	Residential Multi-Family, Urban Neighborhood	Residential Urban Neighborhood	5.30	16	30	16	85	Very Low/Low	Vacant	Existing Neighborhoods North of Shaw	No	No
Vacant	5040913 7	RM-2	Residential Multi-Family, Urban Neighborhood	Residential Urban Neighborhood	8.70	16	30	16	120	Very Low/Low	Vacant	Existing Neighborhoods North of Shaw	No	No
vacant	5790902	11101-2	Residential Multi-Family, Urban	Residential Urban	0.70	10		10			vacan	Existing Neighborhoods North	INO	INO
Vacant	2S 5100400	RM-2	Neighborhood Residential Multi-Family, Urban	Neighborhood Residential Urban	20.71	16	30	16	331	Very Low/Low	Vacant	of Shaw DA-1 North (West Growth	No	No
Vacant	3 5100400	RM-2	Neighborhood Residential Multi-Family, Urban	Neighborhood Residential Urban	1.56	16	30	16	25	Very Low/Low	Vacant	Area North of Clinton) DA-1 North (West Growth	No	No
Vacant	4	RM-2	Neighborhood	Neighborhood	0.34	16	30	16	5	Very Low/Low	Vacant	Area North of Clinton)	No	No
Vacant	5100400 7	RM-2	Residential Multi-Family, Urban Neighborhood	Residential Urban Neighborhood	0.25	16	30	16	4	Very Low/Low	Vacant	DA-1 North (West Growth Area North of Clinton)	No	No
	5100400		Residential Multi-Family, Urban	Residential Urban	0.49	16						DA-1 North (West Growth		
Vacant	8 5100400	RM-2	Neighborhood Residential Multi-Family, Urban	Neighborhood Residential Urban				16		Very Low/Low	Vacant	Area North of Clinton) DA-1 North (West Growth	No	No
Vacant	9 5100401	RM-2	Neighborhood Residential Multi-Family, Urban	Neighborhood Residential Urban	0.37	16	30	16	6	Very Low/Low	Vacant	Area North of Clinton) DA-1 North (West Growth	No	No
Vacant	1	RM-2	Neighborhood	Neighborhood	0.37	16	30	16	6	Very Low/Low	Vacant	Area North of Clinton)	No	No
Vacant	5100401 3	RM-2	Residential Multi-Family, Urban Neighborhood	Residential Urban Neighborhood	0.50	16	30	16	8	Very Low/Low	Vacant	DA-1 North (West Growth Area North of Clinton)	No	No
Vacant	5101100	RM-2	Residential Multi-Family, Urban Neighborhood	Residential Urban	0.49	16		16		Very Low/Low	Vacant	DA-1 North (West Growth Area North of Clinton)	No	No
	5101100		Residential Multi-Family, Urban	Neighborhood Residential Urban								DA-1 North (West Growth		
Vacant	6 5101100	RM-2	Neighborhood Residential Multi-Family, Urban	Neighborhood Residential Urban	0.98	16	30	16	16	Very Low/Low	Vacant	Area North of Clinton) DA-1 North (West Growth	No	No
Vacant	8	RM-2	Neighborhood	Neighborhood	1.27	16	30	16	20	Very Low/Low	Vacant	Area North of Clinton)	No	No

						-E D-I 3	DITES IN	/ENTORY (2013-2			1	1	-	
		Zone			Acre	Zoning Min.	Zoning Max.	Density Used for	Minimum	Affordability			Environment	t Infrastructur
Site Type	APN	Code	Zoning	General Plan	s	Density	Density	Capacity	Capacity	Level	Existing Use	Development Area	Constraints	Constraints
Vacant	5101100 9	RM-2	Residential Multi-Family, Urban Neighborhood	Residential Urban Neighborhood	0.13	16	30	16	2	Very Low/Low	Vacant	DA-1 North (West Growth Area North of Clinton)	No	No
	5101102		Residential Multi-Family, Urban	Residential Urban		40				,		DA-1 North (West Growth	Ne	
Vacant	5101102	RM-2	Neighborhood Residential Multi-Family, Urban	Neighborhood Residential Urban	0.17	16		16		Very Low/Low	Vacant	Area North of Clinton) DA-1 North (West Growth	No	No
Vacant	4 5101102	RM-2	Neighborhood Residential Multi-Family, Urban	Neighborhood Residential Urban	0.27	16	30	16	4	Very Low/Low	Vacant	Area North of Clinton) DA-1 North (West Growth	No	No
Vacant	5	RM-2	Neighborhood	Neighborhood	0.23	16	30	16	4	Very Low/Low	Vacant	Area North of Clinton)	No	No
Vacant	5101102 9	RM-2	Residential Multi-Family, Urban Neighborhood	Residential Urban Neighborhood	0.28	16	30	16	4	Very Low/Low	Vacant	DA-1 North (West Growth Area North of Clinton)	No	No
Vecent	5101103	RM-2	Residential Multi-Family, Urban Neighborhood	Residential Urban Neighborhood	0.26	16	30	16		Very Low/Low	Vacant	DA-1 North (West Growth Area North of Clinton)	No	No
Vacant	5101103		Residential Multi-Family, Urban	Residential Urban								DA-1 North (West Growth		
Vacant	1 5101103	RM-2	Neighborhood Residential Multi-Family, Urban	Neighborhood Residential Urban	0.24	16	30	16	4	Very Low/Low	Vacant	Area North of Clinton) DA-1 North (West Growth	No	No
Vacant	2 5101103	RM-2	Neighborhood Residential Multi-Family, Urban	Neighborhood Residential Urban	0.49	16	30	16	8	Very Low/Low	Vacant	Area North of Clinton) DA-1 North (West Growth	No	No
Vacant	3	RM-2	Neighborhood	Neighborhood	0.49	16	30	16	8	Very Low/Low	Vacant	Area North of Clinton)	No	No
Vacant	5101103 4	RM-2	Residential Multi-Family, Urban Neighborhood	Residential Urban Neighborhood	0.35	16	30	16	F	Very Low/Low	Vacant	DA-1 North (West Growth Area North of Clinton)	No	No
	5101103		Residential Multi-Family, Urban	Residential Urban								DA-1 North (West Growth		
Vacant	5 5101103	RM-2	Neighborhood Residential Multi-Family, Urban	Neighborhood Residential Urban	0.43	16	30	16	7	Very Low/Low	Vacant	Area North of Clinton) DA-1 North (West Growth	No	No
Vacant	7 5101104	RM-2	Neighborhood Residential Multi-Family, Urban	Neighborhood Residential Urban	0.14	16	30	16	2	Very Low/Low	Vacant	Area North of Clinton) DA-1 North (West Growth	No	No
Vacant	0	RM-2	Neighborhood	Neighborhood	0.15	16	30	16	2	Very Low/Low	Vacant	Area North of Clinton)	No	No
Vacant	4790401 4	RM-3	Residential Multi-Family, High Desnity	Residential High Density	5.27	30	45	30	158	Very Low/Low	Vacant	DA-1 South (Southwest Growth Area)	No	No
	4792700 2T		Residential Multi-Family, High					30				Growth Area) DA-1 South (Southwest		
Vacant	4792700	RM-3	Desnity Residential Multi-Family, High	Residential High Density	1.02	30	45		31	Very Low/Low	Vacant	Growth Area) DA-1 South (Southwest	No	No
Vacant	3T 4792700	RM-3	Desnity Residential Multi-Family, High	Residential High Density	1.65	30	45	30	49	Very Low/Low	Vacant	Growth Area) DA-1 South (Southwest	No	No
Vacant	4T	RM-3	Desnity	Residential High Density	1.18	30	45	30	35	Very Low/Low	Vacant	Growth Area)	No	No
Vacant	4792700 5T	RM-3	Residential Multi-Family, High Desnity	Residential High Density	1.02	30	45	30	31	Very Low/Low	Vacant	DA-1 South (Southwest Growth Area)	No	No
	4792700		Residential Multi-Family, High							Verv Low/Low		DA-1 South (Southwest		
Vacant	6T 4792701	RM-3	Desnity Residential Multi-Family, High	Residential High Density	1.10	30	45	30			Vacant	Growth Area) DA-1 South (Southwest	No	No
Vacant	6T 4792702	RM-3	Desnity Residential Multi-Family, High	Residential High Density	0.43	30	45	30	13	Very Low/Low	Vacant	Growth Area) DA-1 South (Southwest	No	No
Vacant	4T	RM-3	Desnity	Residential High Density	1.01	30	45	30	30	Very Low/Low	Vacant	Growth Area)	No	No
Vacant	3036302 1	RM-3	Residential Multi-Family, High Desnity	Residential High Density	1.64	30	45	30	49	Very Low/Low	Vacant	Existing Neighborhoods North of Shaw	No	No
	4025700	RM-3	Residential Multi-Family, High Desnity	Residential High Density	0.74	30	45	30		Very Low/Low	Vacant	Existing Neighborhoods North of Shaw	No	No
Vacant	4025700		Residential Multi-Family, High								vacant	Existing Neighborhoods North	INO	
Vacant	9 4181630	RM-3	Desnity Residential Multi-Family, High	Residential High Density	1.90	30	45	30	57	Very Low/Low	Vacant	of Shaw Existing Neighborhoods North	No	No
Vacant	6S 4181610	RM-3	Desnity Residential Multi-Family, High	Residential High Density	0.79	30	45	30	24	Very Low/Low	Vacant	of Shaw Existing Neighborhoods North	No	No
Vacant	2S	RM-3	Desnity	Residential High Density	0.18	30	45	30	6	Very Low/Low	Vacant	of Shaw	No	No
Vacant	4490903 3S	RM-MH	Mobile Home Park	Residential Medium High Density	9.03	12	16	12	109	Moderate	Vacant	DA-4 West (West Growth Area South of Clinton)	a No	No
	5120303										Voodin	DA-1 North (West Growth		
Vacant	1 5120303	RMX	Regional Mixed Use	Regional Mixed Use	1.67	30	45	30	50	Very Low/Low		Area North of Clinton) DA-1 North (West Growth	No	No
Vacant	3 5120303	RMX	Regional Mixed Use	Regional Mixed Use	0.84	30	45	30	25	Very Low/Low	Vacant	Area North of Clinton) DA-1 North (West Growth	No	No
Vacant	7T	RMX	Regional Mixed Use	Regional Mixed Use	0.84	30	45	30	25	Very Low/Low	Vacant	Area North of Clinton)	No	No
Vacant	5120303 8	RMX	Regional Mixed Use	Regional Mixed Use	1.02	30	45	30	31	Very Low/Low	Vacant	DA-1 North (West Growth Area North of Clinton)	No	No
	5120305			Regional Mixed Use	0.71	30		30		Very Low/Low	\/t	DA-1 North (West Growth Area North of Clinton)	Ne	NI-
Vacant	5120308	RMX	Regional Mixed Use								Vacant	DA-1 North (West Growth	No	No
Vacant	2 4361930	RMX	Regional Mixed Use	Regional Mixed Use	10.57	30	45	30	317	Very Low/Low	Vacant	Area North of Clinton) Existing Neighborhoods South	No	No
Vacant	8 4360221	RMX	Regional Mixed Use	Regional Mixed Use	0.14	30	45	30	4	Very Low/Low	Vacant	of Shaw	No	No
Vacant	0	RMX	Regional Mixed Use	Regional Mixed Use	0.18	30	45	30	5	Very Low/Low	Vacant	Existing Neighborhoods South of Shaw	No	No
Vacant	4360222 8	RMX	Regional Mixed Use	Regional Mixed Use	0.31	30	45	30		Very Low/Low	Vacant	Existing Neighborhoods South of Shaw	No	No
	4240221											Existing Neighborhoods South		
Vacant	6 4240221	RMX	Regional Mixed Use	Regional Mixed Use	0.60	30	45	30	18	Very Low/Low	Vacant	of Shaw Existing Neighborhoods South	No	No
Vacant	7 4246401	RMX	Regional Mixed Use	Regional Mixed Use	0.66	30	45	30	20	Very Low/Low	Vacant	of Shaw BRT Corridors (Non-Vacant	No	No
Vacant	0	RMX	Regional Mixed Use	Regional Mixed Use	0.25	30	45	30		Very Low/Low	Vacant	Land Infill) BRT Corridors (Non-Vacant	No	No
Vacant	4246600 2	RMX	Regional Mixed Use	Regional Mixed Use	0.24	30		30		Very Low/Low	Vacant	BRT Corridors (Non-Vacant Land Infill)	No	No
	4246600											BRT Corridors (Non-Vacant		
Vacant	4 4246600	RMX	Regional Mixed Use	Regional Mixed Use	0.22	30	45	30		Very Low/Low	Vacant	Land Infill) BRT Corridors (Non-Vacant	No	No
Vacant	5 4246600	RMX	Regional Mixed Use	Regional Mixed Use	0.22	30	45	30	7	Very Low/Low	Vacant	Land Infill) BRT Corridors (Non-Vacant	No	No
Vacant	7	RMX	Regional Mixed Use	Regional Mixed Use	0.24	30	45	30	7	Very Low/Low	Vacant	Land Infill)	No	No
Vacant	4150444 9	RMX	Regional Mixed Use	Regional Mixed Use	1.23	30		30		Very Low/Low		Existing Neighborhoods North of Shaw	No	No
	4150444											Existing Neighborhoods North		
Vacant	0 5080300	RMX	Regional Mixed Use	Regional Mixed Use	0.85	30		30		Very Low/Low	Vacant	of Shaw DA-1 North (West Growth	No	No
Vacant	4 5080300	RMX	Regional Mixed Use	Regional Mixed Use	5.56	30	45	30	167	Very Low/Low	Vacant	Area North of Clinton) DA-1 North (West Growth	No	No
Vacant	5060300	RMX	Regional Mixed Use	Regional Mixed Use	11.16	30	45	30	335	Very Low/Low	Vacant	Area North of Clinton)	No	No

					TABL	E B-1 S	ITES IN	VENTORY (2013-2	2023 RHNA))				
						Zoning	Zoning						Environment	t Infrastructur
Site Type	APN	Zone Code	Zoning	General Plan	Acre	Min. Density	Max. Density	Density Used for Capacity	Minimum Capacity	Affordability Level	Existing Use	Development Area	al Constraints	e Constraints
	4172311		•		3							Existing Neighborhoods North		
Vacant	7 4172403	RMX	Regional Mixed Use	Regional Mixed Use	0.19	30	45	30	6	Very Low/Low	Vacant	of Shaw Existing Neighborhoods North	No	No
Vacant	7 4381424	RMX	Regional Mixed Use Residential Single Family,	Regional Mixed Use	1.34	30	45	30	40	Very Low/Low	Vacant	of Shaw Existing Neighborhoods South	No	No
Vacant	5T	RS-1	Extremely Low Density	Residential Low Density	0.56	0.0	1.2	1.2	1	Above Moderate	Vacant	of Shaw	No	No
Vacant	4381412 7T	RS-1	Residential Single Family, Extremely Low Density	Residential Low Density	1.22	0.0	1.2	1.2	1	Above Moderate	Vacant	Existing Neighborhoods South of Shaw	No	No
Vacant	5002800 1S	RS-1	Residential Single Family, Extremely Low Density	Residential Low Density	1.16	0.0	1.2	1.2		Above Moderate	Vacant	Existing Neighborhoods North of Shaw	No	No
	4050501		Residential Single Family,									Existing Neighborhoods North		
Vacant	6 3102012	RS-1	Extremely Low Density Residential Single Family,	Residential Low Density	0.96	0.0	1.2	1.2	1	Above Moderate	Vacant	of Shaw Existing Neighborhoods South	No	No
Vacant	4 3102501	RS-1	Extremely Low Density Residential Single Family,	Residential Low Density	1.00	0.0	1.2	1.2	1	Above Moderate	Vacant	of Shaw Existing Neighborhoods South	No	No
Vacant	2	RS-1	Extremely Low Density	Residential Low Density	2.97	0.0	1.2	1.2	4	Above Moderate	Vacant	of Shaw	No	No
Vacant	3120823 5	RS-1	Residential Single Family, Extremely Low Density	Residential Low Density	2.03	0.0	1.2	1.2	2	Above Moderate	Vacant	DA-4 West (West Growth Area South of Clinton)	No	No
Vacant	4060913	RS-1	Residential Single Family, Extremely Low Density	Residential Low Density	1.08	0.0	1.2	1.2	1	Above Moderate	Vacant	Existing Neighborhoods North of Shaw	No	No
	4055803		Residential Single Family,									Existing Neighborhoods North		
Vacant	4721301	RS-1	Extremely Low Density Residential Single Family, Very Low		0.87	0.0	1.2	1.2	1	Above Moderate	Vacant	of Shaw Existing Neighborhoods South	No	No
Vacant	6 4721303	RS-2	Density Residential Single Family, Very Lov	Residential Low Density	0.46	0.0	2.2	2.2	1	Above Moderate	Vacant	of Shaw Existing Neighborhoods South	No	No
Vacant	0	RS-2	Density	Residential Low Density	0.55	0.0	2.2	2.2	1	Above Moderate	Vacant	of Shaw	No	No
Vacant	4053508 1S	RS-2	Residential Single Family, Very Lov Density	Residential Low Density	0.46	0.0	2.2	2.2	1	Above Moderate	Vacant	Existing Neighborhoods North of Shaw	No	No
Vacant	4053509 5S	RS-2	Residential Single Family, Very Lov Density	Residential Low Density	2.02	0.0	2.2	2.2		Above Moderate	Vacant	Existing Neighborhoods North of Shaw	No	No
	4055230		Residential Single Family, Very Lov	í í								Existing Neighborhoods North		
Vacant	9S 4060605	RS-2	Density Residential Single Family, Very Lov		0.69	0.0	2.2	2.2		Above Moderate	Vacant	of Shaw Existing Neighborhoods North	No	No
Vacant	5 5781403	RS-2	Density Residential Single Family, Very Lov	Residential Low Density	0.48	0.0	2.2	2.2	1	Above Moderate	Vacant	of Shaw Existing Neighborhoods North	No	No
Vacant	4	RS-2	Density	Residential Low Density	0.57	0.0	2.2	2.2	1	Above Moderate	Vacant	of Shaw	No	No
Vacant	5781403 7	RS-2	Residential Single Family, Very Lov Density	Residential Low Density	0.46	0.0	2.2	2.2	1	Above Moderate	Vacant	Existing Neighborhoods North of Shaw	No	No
Vacant	5781403	RS-2	Residential Single Family, Very Lov Density	Residential Low Density	0.51	0.0	2.2	2.2	1	Above Moderate	Vacant	Existing Neighborhoods North of Shaw	No	No
	4814933		Residential Single Family, Very Lov	1								Existing Neighborhoods South		
Vacant	7S 4814935	RS-2	Density Residential Single Family, Very Lov	Residential Low Density	0.46	0.0	2.2	2.2	1	Above Moderate	Vacant	of Shaw Existing Neighborhoods South	No	No
Vacant	2S 4813750	RS-2	Density Residential Single Family, Very Lov	Residential Low Density	0.47	0.0	2.2	2.2	1	Above Moderate	Vacant	of Shaw Existing Neighborhoods South	No	No
Vacant	1S	RS-2	Density	Residential Low Density	0.46	0.0	2.2	2.2	1	Above Moderate	Vacant	of Shaw	No	No
Vacant	4813750 2S	RS-2	Residential Single Family, Very Lov Density	Residential Low Density	0.46	0.0	2.2	2.2	1	Above Moderate	Vacant	Existing Neighborhoods South of Shaw	No	No
Vacant	4814933 8S	RS-2	Residential Single Family, Very Lov Density	Residential Low Density	0.46	0.0	2.2	2.2	1	Above Moderate	Vacant	Existing Neighborhoods South of Shaw	No	No
	4814933 9S		Residential Single Family, Very Lov	Residential Low Density	0.46	0.0		2.2		Above Moderate		Existing Neighborhoods South of Shaw	No	
Vacant	4055802	RS-2	Density Residential Single Family, Very Lov	í í							Vacant	Existing Neighborhoods North	INO	No
Vacant	6 4055802	RS-2	Density Residential Single Family, Very Lov	Residential Low Density	0.46	0.0	2.2	2.2	1	Above Moderate	Vacant	of Shaw Existing Neighborhoods North	No	No
Vacant	8 4055802	RS-2	Density Residential Single Family, Very Lov	Residential Low Density	0.46	0.0	2.2	2.2	1	Above Moderate	Vacant	of Shaw Existing Neighborhoods North	No	No
Vacant	9	RS-2	Density	Residential Low Density	0.50	0.0	2.2	2.2	1	Above Moderate	Vacant	of Shaw	No	No
Vacant	4055803	RS-2	Residential Single Family, Very Lov Density	Residential Low Density	0.57	0.0	2.2	2.2	1	Above Moderate	Vacant	Existing Neighborhoods North of Shaw	No	No
	4055803		Residential Single Family, Very Lov	1				2.2				Existing Neighborhoods North		
Vacant	4055803	RS-2	Density Residential Single Family, Very Lov	Residential Low Density	0.57	0.0				Above Moderate	Vacant	of Shaw Existing Neighborhoods North	No	No
Vacant	3 4055803	RS-2	Density Residential Single Family, Very Lov	Residential Low Density	0.51	0.0	2.2	2.2	1	Above Moderate	Vacant	of Shaw Existing Neighborhoods North	No	No
Vacant	4 4055804	RS-2	Density Residential Single Family, Very Lov	Residential Low Density	0.59	0.0	2.2	2.2	1	Above Moderate	Vacant	of Shaw Existing Neighborhoods North	No	No
Vacant	4	RS-2	Density	Residential Low Density	0.61	0.0	2.2	2.2	1	Above Moderate	Vacant	of Shaw	No	No
Vacant	4802140 1	RS-3	Residential Single Family, Low Density	Residential Low Density	0.19	0.2	3.5	0.2	C	Above Moderate	Vacant	Existing Neighborhoods South of Shaw	No	No
Vacant	4802140	RS-3	Residential Single Family, Low Density	Residential Low Density	0.23	0.2	3.5	0.2		Above Moderate		Existing Neighborhoods South of Shaw	No	No
	4642604		Residential Single Family, Low									DA-1 South (Southwest		
Vacant	0 4642604	RS-3	Density Residential Single Family, Low	Residential Low Density	0.23	0.2	3.5	0.2	C	Above Moderate	vacant	Growth Area) DA-1 South (Southwest	No	No
Vacant	2 3262501	RS-3	Density Residential Single Family, Low	Residential Low Density	0.24	0.2	3.5	0.2	C	Above Moderate	Vacant	Growth Area) DA-1 South (Southwest	No	No
Vacant	9	RS-3	Density	Residential Low Density	0.29	0.2	3.5	0.2	C	Above Moderate	Vacant	Growth Area) DA-1 South (Southwest	No	No
Vacant	3262502 0	RS-3	Residential Single Family, Low Density	Residential Low Density	0.17	0.2	3.5	0.2	C	Above Moderate	Vacant	Growth Area)	No	No
Vacant	3262402	RS-3	Residential Single Family, Low Density	Residential Low Density	0.23	0.2	3.5	0.2		Above Moderate		DA-1 South (Southwest Growth Area)	No	No
	3262402		Residential Single Family, Low									DA-1 South (Southwest		
Vacant	5 5052602	RS-3	Density Residential Single Family, Low	Residential Low Density	0.19	0.2		0.2		Above Moderate		Growth Area) DA-1 North (West Growth	No	No
Vacant	7 5052700	RS-3	Density Residential Single Family, Low	Residential Low Density	0.31	0.2	3.5	0.2	C	Above Moderate	Vacant	Area North of Clinton) DA-1 North (West Growth	No	No
Vacant	4	RS-3	Density	Residential Low Density	0.30	0.2	3.5	0.2	C	Above Moderate	Vacant	Area North of Clinton)	No	No
Vacant	5052500 3	RS-3	Residential Single Family, Low Density	Residential Low Density	0.36	0.2	3.5	0.2	C	Above Moderate	Vacant	DA-1 North (West Growth Area North of Clinton)	No	No
	5020830 1	RS-3	Residential Single Family, Low Density	Residential Low Density	0.22	0.2		0.2		Above Moderate		Existing Neighborhoods North of Shaw	No	No
Vacant	5002701		Residential Single Family, Low									Existing Neighborhoods North		
Vacant	5S	RS-3	Density	Residential Low Density	0.27	0.2	3.5	0.2	C	Above Moderate	Vacant	of Shaw	No	No

					TABL	E B-1 S	ITES IN	/ENTORY (2013-2	2023 RHNA))				
						Zoning	Zoning						Environment	t Infrastructur
Site Type	APN	Zone Code	Zoning	General Plan	Acre	Min. Density	Max. Density	Density Used for Capacity	Minimum Capacity	Affordability Level	Existing Use	Development Area	al Constraints	e Constraints
	5020860		Residential Single Family, Low		3							Existing Neighborhoods North		
Vacant	7 5020860	RS-3	Density Residential Single Family, Low	Residential Low Density	0.22	0.2	3.5	0.2	(Above Moderate	Vacant	of Shaw Existing Neighborhoods North	No	No
Vacant	8 5020730	RS-3	Density Residential Single Family, Low	Residential Low Density	0.26	0.2	3.5	0.2	(Above Moderate	Vacant	of Shaw Existing Neighborhoods North	No	No
Vacant	2 5020730	RS-3	Density	Residential Low Density	0.26	0.2	3.5	0.2	(Above Moderate	Vacant	of Shaw	No	No
Vacant	5	RS-3	Residential Single Family, Low Density	Residential Low Density	0.26	0.2	3.5	0.2	(Above Moderate	Vacant	Existing Neighborhoods North of Shaw	No	No
Vacant	5023201 5	RS-3	Residential Single Family, Low Density	Residential Low Density	0.73	0.2	3.5	0.2	(Above Moderate	Vacant	Existing Neighborhoods North of Shaw	No	No
	5023430 1S	RS-3	Residential Single Family, Low Density	Residential Low Density	0.38	0.2	3.5	0.2		Above Moderate		Existing Neighborhoods North of Shaw	No	No
Vacant	5022713		Residential Single Family, Low									Existing Neighborhoods North		
Vacant	1S 5022713	RS-3	Density Residential Single Family, Low	Residential Low Density	0.26	0.2	3.5	0.2	(Above Moderate	Vacant	of Shaw Existing Neighborhoods North	No	No
Vacant	5S 5023420	RS-3	Density Residential Single Family, Low	Residential Low Density	0.46	0.2	3.5	0.2	(Above Moderate	Vacant	of Shaw Existing Neighborhoods North	No	No
Vacant	2S 5023420	RS-3	Density	Residential Low Density	0.33	0.2	3.5	0.2	(Above Moderate	Vacant	of Shaw	No	No
Vacant	4S	RS-3	Residential Single Family, Low Density	Residential Low Density	0.33	0.2	3.5	0.2	(Above Moderate	Vacant	Existing Neighborhoods North of Shaw	No	No
Vacant	4027700 5	RS-3	Residential Single Family, Low Density	Residential Low Density	0.27	0.2	3.5	0.2	(Above Moderate	Vacant	Existing Neighborhoods North of Shaw	No	No
	4027700	RS-3	Residential Single Family, Low Density	Residential Low Density	0.24	0.2	3.5	0.2		Above Moderate		Existing Neighborhoods North of Shaw	No	No
Vacant	4027701		Residential Single Family, Low									Existing Neighborhoods North		
Vacant	1 4038103	RS-3	Density Residential Single Family, Low	Residential Low Density	0.32	0.2	3.5	0.2	(Above Moderate	Vacant	of Shaw Existing Neighborhoods North	No	No
Vacant	2 5772002	RS-3	Density Residential Single Family, Low	Residential Low Density	0.46	0.2	3.5	0.2	(Above Moderate	Vacant	of Shaw Existing Neighborhoods North	No	No
Vacant	7S	RS-3	Density	Residential Low Density	0.45	0.2	3.5	0.2	(Above Moderate	Vacant	of Shaw	No	No
Vacant	5781900 1S	RS-3	Residential Single Family, Low Density	Residential Low Density	0.38	0.2	3.5	0.2	(Above Moderate	Vacant	Existing Neighborhoods North of Shaw	No	No
Vacant	5781900 3S	RS-3	Residential Single Family, Low Density	Residential Low Density	0.34	0.2	3.5	0.2		Above Moderate	Vacant	Existing Neighborhoods North of Shaw	No	No
	5780100		Residential Single Family, Low									Existing Neighborhoods North		
Vacant	5 5781404	RS-3	Density Residential Single Family, Low	Residential Low Density	2.33	0.2	3.5	0.2	(Above Moderate	Vacant	of Shaw Existing Neighborhoods North	No	No
Vacant	1S 5781404	RS-3	Density Residential Single Family, Low	Residential Low Density	0.36	0.2	3.5	0.2	(Above Moderate	Vacant	of Shaw Existing Neighborhoods North	No	No
Vacant	2S	RS-3	Density	Residential Low Density	0.37	0.2	3.5	0.2	(Above Moderate	Vacant	of Shaw	No	No
Vacant	5781404 3S	RS-3	Residential Single Family, Low Density	Residential Low Density	0.38	0.2	3.5	0.2	(Above Moderate	Vacant	Existing Neighborhoods North of Shaw	No	No
Vacant	5772702	RS-3	Residential Single Family, Low Density	Residential Low Density	0.53	0.2	3.5	0.2	(Above Moderate	Vacant	Existing Neighborhoods North of Shaw	No	No
	5772704		Residential Single Family, Low									Existing Neighborhoods North		
Vacant	5772704	RS-3	Density Residential Single Family, Low	Residential Low Density	0.37	0.2	3.5	0.2	(Above Moderate	Vacant	of Shaw Existing Neighborhoods North	No	No
Vacant	5	RS-3	Density Residential Single Family, Low	Residential Low Density	0.44	0.2	3.5	0.2	(Above Moderate	Vacant	of Shaw Existing Neighborhoods North	No	No
Vacant	6 5781702	RS-3	Density Residential Single Family, Low	Residential Low Density	0.34	0.2	3.5	0.2	(Above Moderate	Vacant	of Shaw Existing Neighborhoods North	No	No
Vacant	7	RS-3	Density	Residential Low Density	0.32	0.2	3.5	0.2	(Above Moderate	Vacant	of Shaw	No	No
Vacant	5781703 0	RS-3	Residential Single Family, Low Density	Residential Low Density	0.41	0.2	3.5	0.2	(Above Moderate	Vacant	Existing Neighborhoods North of Shaw	No	No
	5781803	RS-3	Residential Single Family, Low	Residential Low Density	0.37	0.2	3.5	0.2		Above Moderate		Existing Neighborhoods North of Shaw		
Vacant	5791402		Density Residential Single Family, Low								Vacant	Existing Neighborhoods North	No	No
Vacant	2S 5791402	RS-3	Density Residential Single Family, Low	Residential Low Density	0.29	0.2	3.5	0.2	(Above Moderate	Vacant	of Shaw Existing Neighborhoods North	No	No
Vacant	3S 5791501	RS-3	Density Residential Single Family, Low	Residential Low Density	0.28	0.2	3.5	0.2	(Above Moderate	Vacant	of Shaw Existing Neighborhoods North	No	No
Vacant	9S	RS-3	Density	Residential Low Density	0.50	0.2	3.5	0.2	(Above Moderate	Vacant	of Shaw	No	No
Vacant	5791302 4S	RS-3	Residential Single Family, Low Density	Residential Low Density	0.30	0.2	3.5	0.2	(Above Moderate	Vacant	Existing Neighborhoods North of Shaw	No	No
Vacant	5791302 5S	RS-3	Residential Single Family, Low Density	Residential Low Density	0.32	0.2	3.5	0.2		Above Moderate	Vacant	Existing Neighborhoods North of Shaw	No	No
	5791301		Residential Single Family, Low									Existing Neighborhoods North		
Vacant	7S 5791301	RS-3	Density Residential Single Family, Low	Residential Low Density	0.34	0.2	3.5	0.2		Above Moderate	Vacant	of Shaw Existing Neighborhoods North	No	No
Vacant	8S 5791301	RS-3	Density Residential Single Family, Low	Residential Low Density	0.34	0.2	3.5	0.2	(Above Moderate	Vacant	of Shaw Existing Neighborhoods North	No	No
Vacant	9S 5791303	RS-3	Density Residential Single Family, Low	Residential Low Density	0.30	0.2	3.5	0.2	(Above Moderate	Vacant	of Shaw Existing Neighborhoods North	No	No
Vacant	3S	RS-3	Density	Residential Low Density	0.28	0.2	3.5	0.2	(Above Moderate	Vacant	of Shaw	No	No
Vacant	5791303 5S	RS-3	Residential Single Family, Low Density	Residential Low Density	0.30	0.2	3.5	0.2		Above Moderate		Existing Neighborhoods North of Shaw	No	No
	5791701		Residential Single Family, Low			0.2		0.2				Existing Neighborhoods North of Shaw	No	No
Vacant	5S 5791701	RS-3	Density Residential Single Family, Low	Residential Low Density	0.35		3.5			Above Moderate		Existing Neighborhoods North		
Vacant	6S 5791700	RS-3	Density Residential Single Family, Low	Residential Low Density	0.34	0.2	3.5	0.2	(Above Moderate	Vacant	of Shaw Existing Neighborhoods North	No	No
Vacant	8S 5791701	RS-3	Density Residential Single Family, Low	Residential Low Density	0.50	0.2	3.5	0.2	(Above Moderate	Vacant	of Shaw Existing Neighborhoods North	No	No
Vacant	0S	RS-3	Density	Residential Low Density	0.32	0.2	3.5	0.2	(Above Moderate	Vacant	of Shaw	No	No
Vacant	5791800 1S	RS-3	Residential Single Family, Low Density	Residential Low Density	0.43	0.2	3.5	0.2		Above Moderate	Vacant	Existing Neighborhoods North of Shaw	No	No
Vacant	5791800 2S	RS-3	Residential Single Family, Low Density	Residential Low Density	0.43	0.2	3.5	0.2		Above Moderate		Existing Neighborhoods North of Shaw	No	No
	5791800		Residential Single Family, Low									Existing Neighborhoods North		
Vacant	5S 5791800	RS-3	Density Residential Single Family, Low	Residential Low Density	0.37	0.2	3.5	0.2	(Above Moderate	Vacant	of Shaw Existing Neighborhoods North	No	No
Vacant	6S 5791800	RS-3	Density Residential Single Family, Low	Residential Low Density	0.41	0.2	3.5	0.2	(Above Moderate	Vacant	of Shaw Existing Neighborhoods North	No	No
Vacant	5791800 8S	RS-3	Density	Residential Low Density	0.47	0.2	3.5	0.2	ſ	Above Moderate	Vacant	of Shaw	No	No

TABLE B-1 SITES INVENTORY (2013-2023 RHNA)													
					Zoning	Zoning						Environment	t Infrastructu
Site Type	Zone APN Code	Zoning	General Plan	Acre	Min. Density	Max. Density	Density Used for Capacity	Minimum Capacity	Affordability Level	Existing Use	Development Area	al Constraints	e Constraints
	5791800	Residential Single Family, Low		3							Existing Neighborhoods North		
Vacant	9S RS-3 5791500	Density Residential Single Family, Low	Residential Low Density	0.37	0.2	3.5	0.2	(Above Moderate	Vacant	of Shaw Existing Neighborhoods North	No	No
Vacant	2S RS-3 5791500	Density Residential Single Family, Low	Residential Low Density	0.27	0.2	3.5	0.2	(Above Moderate	Vacant	of Shaw Existing Neighborhoods North	No	No
Vacant	3S RS-3 5791500	Density	Residential Low Density	0.27	0.2	3.5	0.2	(Above Moderate	Vacant	of Shaw	No	No
Vacant	5S RS-3	Residential Single Family, Low Density	Residential Low Density	0.29	0.2	3.5	0.2	(Above Moderate	Vacant	Existing Neighborhoods North of Shaw	No	No
Vacant	5791500 6S RS-3	Residential Single Family, Low Density	Residential Low Density	0.34	0.2	3.5	0.2	(Above Moderate	Vacant	Existing Neighborhoods North of Shaw	No	No
Vacant	5791500 8S RS-3	Residential Single Family, Low Density	Residential Low Density	0.29	0.2		0.2		Above Moderate		Existing Neighborhoods North of Shaw	No	No
	5791500	Residential Single Family, Low									Existing Neighborhoods North		
Vacant	9S RS-3 5791502	Density Residential Single Family, Low	Residential Low Density	0.36	0.2	3.5	0.2	(Above Moderate	Vacant	of Shaw Existing Neighborhoods North	No	No
Vacant	1S RS-3 5791502	Density Residential Single Family, Low	Residential Low Density	0.27	0.2	3.5	0.2	(Above Moderate	Vacant	of Shaw Existing Neighborhoods North	No	No
Vacant	2S RS-3 5791502	Density	Residential Low Density	0.27	0.2	3.5	0.2	(Above Moderate	Vacant	of Shaw	No	No
Vacant	3S RS-3	Residential Single Family, Low Density	Residential Low Density	0.27	0.2	3.5	0.2	(Above Moderate	Vacant	Existing Neighborhoods North of Shaw	No	No
Vacant	5791502 7S RS-3	Residential Single Family, Low Density	Residential Low Density	0.44	0.2	3.5	0.2	(Above Moderate	Vacant	Existing Neighborhoods North of Shaw	No	No
	5791300 3S RS-3	Residential Single Family, Low Density	Residential Low Density	0.30	0.2		0.2		Above Moderate		Existing Neighborhoods North of Shaw	No	No
Vacant	5791400	Residential Single Family, Low									Existing Neighborhoods North	INU	
Vacant	3S RS-3 5791400	Density Residential Single Family, Low	Residential Low Density	0.31	0.2	3.5	0.2	(Above Moderate	Vacant	of Shaw Existing Neighborhoods North	No	No
Vacant	4S RS-3 5791400	Density Residential Single Family, Low	Residential Low Density	0.32	0.2	3.5	0.2	(Above Moderate	Vacant	of Shaw Existing Neighborhoods North	No	No
Vacant	5S RS-3	Density	Residential Low Density	0.32	0.2	3.5	0.2	(Above Moderate	Vacant	of Shaw	No	No
Vacant	4730940 3 RS-3	Residential Single Family, Low Density	Residential Low Density	0.46	0.2	3.5	0.2	(Above Moderate	Vacant	Existing Neighborhoods South of Shaw	No	No
Vacant	4731040 3 RS-3	Residential Single Family, Low Density	Residential Low Density	0.41	0.2		0.2		Above Moderate		Existing Neighborhoods South of Shaw	No	No
	4731040	Residential Single Family, Low									Existing Neighborhoods South		
Vacant	4 RS-3 4731040	Density Residential Single Family, Low	Residential Low Density	0.38	0.2	3.5	0.2	(Above Moderate	Vacant	of Shaw Existing Neighborhoods South	No	No
Vacant	5 RS-3 4731040	Density Residential Single Family, Low	Residential Low Density	0.39	0.2	3.5	0.2	(Above Moderate	Vacant	of Shaw Existing Neighborhoods South	No	No
Vacant	6 RS-3	Density	Residential Low Density	0.52	0.2	3.5	0.2	(Above Moderate	Vacant	of Shaw	No	No
Vacant	5072771 8 RS-3	Residential Single Family, Low Density	Residential Low Density	0.28	0.2	3.5	0.2	(Above Moderate	Vacant	Existing Neighborhoods North of Shaw	No	No
Vacant	5072771 9 RS-3	Residential Single Family, Low Density	Residential Low Density	0.27	0.2		0.2		Above Moderate		Existing Neighborhoods North of Shaw		No
	5072772	Residential Single Family, Low									Existing Neighborhoods North	No	
Vacant	2 RS-3 4730931	Density Residential Single Family, Low	Residential Low Density	0.27	0.2	3.5	0.2	(Above Moderate	Vacant	of Shaw Existing Neighborhoods South	No	No
Vacant	0 RS-3 4730931	Density Residential Single Family, Low	Residential Low Density	0.63	0.2	3.5	0.2	(Above Moderate	Vacant	of Shaw Existing Neighborhoods South	No	No
Vacant	1 RS-3	Density	Residential Low Density	0.52	0.2	3.5	0.2	(Above Moderate	Vacant	of Shaw	No	No
Vacant	4730931 5S RS-3	Residential Single Family, Low Density	Residential Low Density	0.41	0.2	3.5	0.2	(Above Moderate	Vacant	Existing Neighborhoods South of Shaw	No	No
Vacant	4730931 6S RS-3	Residential Single Family, Low Density	Residential Low Density	0.41	0.2	3.5	0.2	(Above Moderate	Vacant	Existing Neighborhoods South of Shaw	No	No
	4730931	Residential Single Family, Low									Existing Neighborhoods South		
Vacant	7S RS-3 4731030	Density Residential Single Family, Low	Residential Low Density	0.41	0.2		0.2	(Above Moderate	Vacant	of Shaw Existing Neighborhoods South	No	No
Vacant	7 RS-3 4181410	Density Residential Single Family, Low	Residential Low Density	0.56	0.2	3.5	0.2	(Above Moderate	Vacant	of Shaw Existing Neighborhoods North	No	No
Vacant	8 RS-3	Density	Residential Low Density	0.23	0.2	3.5	0.2	(Above Moderate	Vacant	of Shaw	No	No
Vacant	4181450 2 RS-3	Residential Single Family, Low Density	Residential Low Density	0.22	0.2	3.5	0.2	(Above Moderate	Vacant	Existing Neighborhoods North of Shaw	No	No
Vacant	5792600 7S RS-3	Residential Single Family, Low Density	Residential Low Density	0.59	0.2	3.5	0.2	(Above Moderate	Vacant	Existing Neighborhoods North of Shaw	No	No
	5792600	Residential Single Family, Low									Existing Neighborhoods North		
Vacant	8S RS-3 5792700	Density Residential Single Family, Low	Residential Low Density	0.49	0.2		0.2		Above Moderate		of Shaw Existing Neighborhoods North	No	No
Vacant	1S RS-3 5792700	Density Residential Single Family, Low	Residential Low Density	0.53	0.2	3.5	0.2	(Above Moderate	Vacant	of Shaw Existing Neighborhoods North	No	No
Vacant	2S RS-3 5792701	Density Residential Single Family, Low	Residential Low Density	0.53	0.2	3.5	0.2	(Above Moderate	Vacant	of Shaw	No	No
Vacant	3S RS-3	Density	Residential Low Density	0.18	0.2	3.5	0.2	(Above Moderate	Vacant	Existing Neighborhoods North of Shaw	No	No
Vacant	5792600 3S RS-3	Residential Single Family, Low Density	Residential Low Density	0.40	0.2	3.5	0.2	(Above Moderate	Vacant	Existing Neighborhoods North of Shaw	No	No
	5792600	Residential Single Family, Low									Existing Neighborhoods North		
Vacant	4S RS-3 5792600	Density Residential Single Family, Low	Residential Low Density	0.36	0.2		0.2		Above Moderate		of Shaw Existing Neighborhoods North	INO	No
Vacant	5S RS-3 5792600	Density Residential Single Family, Low	Residential Low Density	0.45	0.2	3.5	0.2	(Above Moderate	Vacant	of Shaw Existing Neighborhoods North	No	No
Vacant	6S RS-3	Density Residential Single Family, Low	Residential Low Density	0.52	0.2	3.5	0.2	(Above Moderate	Vacant	of Shaw Existing Neighborhoods North	No	No
Vacant	5790743 4S RS-3	Density	Residential Low Density	1.15	0.2	3.5	0.2	(Above Moderate	Vacant	of Shaw	No	No
Vacant	5792700 3S RS-3	Residential Single Family, Low Density	Residential Low Density	0.62	0.2		0.2		Above Moderate		Existing Neighborhoods North of Shaw	No	No
	5792700	Residential Single Family, Low									Existing Neighborhoods North		
Vacant	4S RS-3 5792700	Density Residential Single Family, Low	Residential Low Density	0.73	0.2		0.2		Above Moderate		of Shaw Existing Neighborhoods North	No	No
Vacant	5S RS-3 5792700	Density Residential Single Family, Low	Residential Low Density	0.66	0.2	3.5	0.2	(Above Moderate	Vacant	of Shaw Existing Neighborhoods North	No	No
Vacant	6S RS-3	Density	Residential Low Density	0.62	0.2	3.5	0.2	(Above Moderate	Vacant	of Shaw Existing Neighborhoods North	No	No
Vacant	5792700 7S RS-3	Residential Single Family, Low Density	Residential Low Density	0.45	0.2	3.5	0.2	(Above Moderate	Vacant	of Shaw	No	No
Vacant	5792700 8S RS-3	Residential Single Family, Low Density	Residential Low Density	0.48	0.2		0.2		Above Moderate		Existing Neighborhoods North of Shaw	No	No

TABLE B-1 SITES INVENTORY (2013-2023 RHNA)													
					Zoning	Zoning							t Infrastructu
Site Type	Zone APN Code	Zoning	General Plan	Acre s	Min. Density	Max. Density	Density Used for Capacity	Minimum Capacity	Affordability Level	Existing Use	Development Area	al Constraints	e Constraints
Vacant	5792700 9S RS-3	Residential Single Family, Low Density	Residential Low Density	0.54	0.2	3.5	0.2		Above Moderate		Existing Neighborhoods North of Shaw	No	No
Vacani	5792701	Residential Single Family, Low									Existing Neighborhoods North	INU	
Vacant	0S RS-3 5792701	Density Residential Single Family, Low	Residential Low Density	0.49	0.2	3.5	0.2	(Above Moderate	Vacant	of Shaw Existing Neighborhoods North	No	No
Vacant	1S RS-3	Density	Residential Low Density	0.42	0.2	3.5	0.2	(Above Moderate	Vacant	of Shaw	No	No
Vacant	5792701 2S RS-3	Residential Single Family, Low Density	Residential Low Density	0.73	0.2	3.5	0.2	(Above Moderate	Vacant	Existing Neighborhoods North of Shaw	No	No
Vacant	5792600 1S RS-3	Residential Single Family, Low Density	Residential Low Density	0.53	0.2	3.5	0.2		Above Moderate		Existing Neighborhoods North of Shaw	No	No
	5792600	Residential Single Family, Low									Existing Neighborhoods North	INO	
Vacant	2S RS-3 4640522	Density Residential Single Family, Low	Residential Low Density	0.43	0.2	3.5	0.2	(Above Moderate	Vacant	of Shaw DA-1 South (Southwest	No	No
Vacant	0 RS-3	Density Residential Single Family, Low	Residential Low Density	1.45	0.2	3.5	0.2	(Above Moderate	Vacant	Growth Area)	No	No
Vacant	4642723 8 RS-3	Density	Residential Low Density	1.10	0.2	3.5	0.2	(Above Moderate	Vacant	DA-1 South (Southwest Growth Area)	No	No
Vacant	5790745 8S RS-3	Residential Single Family, Low Density	Residential Low Density	25.99	0.2	3.5	0.2	4	Above Moderate	Vacant	Existing Neighborhoods North of Shaw	No	No
	5790745	Residential Single Family, Low									Existing Neighborhoods North		
Vacant	9 RS-3 3123003	Density Residential Single Family, Low	Residential Low Density	4.10	0.2	3.5	0.2	1	Above Moderate	Vacant	of Shaw DA-1 North (West Growth	No	No
Vacant	2 RS-3 4640200	Density	Residential Low Density Residential Medium Low	0.20	0.2	3.5	0.2	(Above Moderate	Vacant	Area North of Clinton)	No	No
Vacant	4640200 7 RS-4	Residential Single Family, Medium Low Density	Density	10.83	3.5	6.0	3.5	38	Above Moderate	Vacant	DA-1 South (Southwest Growth Area)	No	No
Vecent	4640200 8 RS-4	Residential Single Family, Medium Low Density	Residential Medium Low	1.11	3.5	6.0	3.5	,	Above Moderate	Vacant	DA-1 South (Southwest Growth Area)	No	No
Vacant	4640200	Residential Single Family, Medium									DA-1 South (Southwest		No
Vacant	9 RS-4 4640201	Low Density Residential Single Family, Medium	Density Residential Medium Low	1.59	3.5	6.0	3.5	6	Above Moderate	Vacant	Growth Area) DA-1 South (Southwest	No	No
Vacant	2 RS-4	Low Density	Density	4.69	3.5	6.0	3.5	16	Above Moderate	Vacant	Growth Area)	No	No
Vacant	4640201 3 RS-4	Residential Single Family, Medium Low Density	Residential Medium Low Density	4.92	3.5	6.0	3.5	17	Above Moderate	Vacant	DA-1 South (Southwest Growth Area)	No	No
	4640201	Residential Single Family, Medium	Residential Medium Low								DA-1 South (Southwest Growth Area)		
Vacant	5 RS-4 4640201	Low Density Residential Single Family, Medium	Density Residential Medium Low	18.34	3.5	6.0	3.5	62	Above Moderate	Vacant	DA-1 South (Southwest	No	No
Vacant	9 RS-4 4640202	Low Density Residential Single Family, Medium	Density Residential Medium Low	9.38	3.5	6.0	3.5	33	Above Moderate	Vacant	Growth Area) DA-1 South (Southwest	No	No
Vacant	4 RS-4	Low Density	Density	2.00	3.5	6.0	3.5	7	Above Moderate	Vacant	Growth Area)	No	No
Vacant	4640202 5 RS-4	Residential Single Family, Medium Low Density	Residential Medium Low Density	24.72	3.5	6.0	3.5	87	Above Moderate	Vacant	DA-1 South (Southwest Growth Area)	No	No
	4640202	Residential Single Family, Medium	Residential Medium Low								DA-1 South (Southwest		
Vacant	6 RS-4 4640202	Low Density Residential Single Family, Medium	Density Residential Medium Low	5.83	3.5	6.0	3.5	20	Above Moderate	Vacant	Growth Area) DA-1 South (Southwest	No	No
Vacant	8 RS-4 4640202	Low Density Residential Single Family, Medium	Density Residential Medium Low	7.80	3.5	6.0	3.5	27	Above Moderate	Vacant	Growth Area) DA-1 South (Southwest	No	No
Vacant	9 RS-4	Low Density	Density	9.49	3.5	6.0	3.5	33	Above Moderate	Vacant	Growth Area)	No	No
Vacant	4640203 0 RS-4	Residential Single Family, Medium Low Density	Residential Medium Low Density	9.50	3.5	6.0	3.5	33	Above Moderate	Vacant	DA-1 South (Southwest Growth Area)	No	No
	4640203	Residential Single Family, Medium	Residential Medium Low								DA-1 South (Southwest		
Vacant	1 RS-4 4640203	Low Density Residential Single Family, Medium	Density Residential Medium Low	9.49	3.5	6.0	3.5	33	Above Moderate	Vacant	Growth Area) DA-1 South (Southwest	No	No
Vacant	4 RS-4 4640203	Low Density	Density Residential Medium Low	4.69	3.5	6.0	3.5	16	Above Moderate	Vacant	Growth Area)	No	No
Vacant	5 RS-4	Residential Single Family, Medium Low Density	Density	1.76	3.5	6.0	3.5	6	Above Moderate	Vacant	DA-1 South (Southwest Growth Area)	No	No
Vacant	4640203 6 RS-4	Residential Single Family, Medium Low Density	Residential Medium Low Density	9.31	3.5	6.0	3.5	33	Above Moderate	Vacant	DA-1 South (Southwest Growth Area)	No	No
	4640203	Residential Single Family, Medium	Residential Medium Low								DA-1 South (Southwest		
Vacant	7 RS-4 5790743	Low Density Residential Single Family, Medium	Density Residential Medium Low	4.55	3.5	6.0	3.5	16	Above Moderate	Vacant	Growth Area) Existing Neighborhoods North	No	No
Vacant	7S RS-4 3281330	Low Density Residential Single Family, Medium	Density Residential Medium Low	9.54	3.5	6.0	3.5	33	Above Moderate	Vacant	of Shaw DA-1 South (Southwest	No	No
Vacant	2 RS-4	Low Density	Density	0.29	3.5	6.0	3.5	1	Above Moderate	Vacant	Growth Area)	No	No
Vacant	3281330 3 RS-4	Residential Single Family, Medium Low Density	Residential Medium Low Density	0.15	3.5	6.0	3.5	1	Above Moderate	Vacant	DA-1 South (Southwest Growth Area)	No	No
	3281330	Residential Single Family, Medium	Residential Medium Low								DA-1 South (Southwest		
Vacant	4 RS-4 3281330	Low Density Residential Single Family, Medium	Density Residential Medium Low	0.15	3.5	6.0	3.5	1	Above Moderate	Vacant	Growth Area) DA-1 South (Southwest	No	No
Vacant	9 RS-4 3281331	Low Density Residential Single Family, Medium	Density Residential Medium Low	0.15	3.5	6.0	3.5	1	Above Moderate	Vacant	Growth Area) DA-1 South (Southwest	No	No
Vacant	3 RS-4	Low Density	Density	0.15	3.5	6.0	3.5	1	Above Moderate	Vacant	Growth Area)	No	No
Vacant	3281331 4 RS-4	Residential Single Family, Medium Low Density	Residential Medium Low Density	0.22	3.5	6.0	3.5	1	Above Moderate	Vacant	DA-1 South (Southwest Growth Area)	No	No
	3281320	Residential Single Family, Medium	Residential Medium Low								DA-1 South (Southwest		
Vacant	4 RS-4 3281320	Low Density Residential Single Family, Medium	Residential Medium Low	0.15	3.5	6.0	3.5	1	Above Moderate	Vacant	DA-1 South (Southwest	No	No
Vacant	5 RS-4 3281321	Low Density Residential Single Family, Medium	Density Residential Medium Low	0.15	3.5	6.0	3.5	1	Above Moderate	Vacant	Growth Area) DA-1 South (Southwest	No	No
Vacant	3 RS-4	Low Density Residential Single Family, Medium	Density	0.17	3.5	6.0	3.5	1	Above Moderate	Vacant	Growth Area) DA-1 South (Southwest	No	No
Vacant	3281322 2 RS-4	Residential Single Family, Medium Low Density	Residential Medium Low Density	0.14	3.5	6.0	3.5	1	Above Moderate	Vacant	DA-1 South (Southwest Growth Area)	No	No
	3281322	Residential Single Family, Medium	Residential Medium Low								DA-1 South (Southwest		
Vacant	6 RS-4 4815010	Low Density Residential Single Family, Medium	Density Residential Medium Low	0.29	3.5	6.0	3.5	1	Above Moderate	Vacant	Growth Area) Existing Neighborhoods South	No	No
Vacant	7S RS-4	Low Density Residential Single Family, Medium	Density	0.15	3.5	6.0	3.5	1	Above Moderate	Vacant	of Shaw	No	No
Vacant	4815010 8S RS-4	Low Density	Density	0.15	3.5	6.0	3.5	1	Above Moderate	Vacant	Existing Neighborhoods South of Shaw	No	No
Vacant	4815010 9S RS-4	Residential Single Family, Medium Low Density	Residential Medium Low Density	0.15			3.5		Above Moderate		Existing Neighborhoods South of Shaw	No	No
	4814350	Residential Single Family, Medium	Residential Medium Low								Existing Neighborhoods South		
Vacant	2 RS-4 4814340	Low Density Residential Single Family, Medium	Density Residential Medium Low	0.17	3.5	6.0	3.5	1	Above Moderate	Vacant	of Shaw Existing Neighborhoods South	No	No
Vacant	1 RS-4	Low Density	Density	0.15	3.5	6.0	3.5	1	Above Moderate	Vacant	of Shaw	No	No
	4814340	Residential Single Family, Medium	Residential Medium Low	1		1			1	Vacant	Existing Neighborhoods South	1	1

				ТА	BLE B-1		ENTORY (2013-2	2023 RHNA)				
					Zoning	Zoning						Environment	Infrastructur
Site Type	APN	Zone Code	Zoning General Plan	Aci	e Min. Density	Max. Density	Density Used for Capacity	Minimum Capacity	Affordability Level	Existing Use	Development Area	al Constraints	e Constraints
	4814340		Residential Single Family, Medium Residential Mediun								Existing Neighborhoods South		
Vacant	3 4814340	RS-4	Low Density Density Residential Single Family, Medium Residential Medium	n Low	14 3.5	5 6.0	3.5		Above Moderate	Vacant	of Shaw Existing Neighborhoods South	No	No
Vacant	4 4814340	RS-4	Low Density Residential Single Family, Medium Residential Medium	0. n Low	14 3.5	5 6.0	3.5	(Above Moderate	Vacant	of Shaw Existing Neighborhoods South	No	No
Vacant	5	RS-4	Low Density Density	0.	14 3.5	5 6.0	3.5	(Above Moderate	Vacant	of Shaw	No	No
Vacant	4814340 6	RS-4	Residential Single Family, Medium Residential Medium Low Density Density	n Low 0.	14 3.5	5 6.0	3.5	(Above Moderate	Vacant	Existing Neighborhoods South of Shaw	No	No
Vacant	4814340	RS-4	Residential Single Family, Medium Residential Medium Low Density Density	n Low 0.	14 3.5	5 6.0	3.5		Above Moderate	Vacant	Existing Neighborhoods South of Shaw	No	No
	4814340		Residential Single Family, Medium Residential Mediun	n Low							Existing Neighborhoods South		
Vacant	8 4814340	RS-4	Low Density Density Residential Single Family, Medium Residential Medium	n Low	14 3.5	5 6.0	3.5	(Above Moderate	Vacant	of Shaw Existing Neighborhoods South	No	No
Vacant	9 4814341	RS-4	Low Density Density Residential Single Family, Medium Residential Medium	0.	14 3.5	5 6.0	3.5	(Above Moderate	Vacant	of Shaw Existing Neighborhoods South	No	No
Vacant	0	RS-4	Low Density Density	0.	14 3.5	5 6.0	3.5	(Above Moderate	Vacant	of Shaw	No	No
Vacant	4814341 1	RS-4	Residential Single Family, Medium Residential Medium Low Density Density	0.	14 3.5	5 6.0	3.5	(Above Moderate	Vacant	Existing Neighborhoods South of Shaw	No	No
Vacant	4814341	RS-4	Residential Single Family, Medium Residential Medium Low Density Density	n Low 0.	14 3.9	5 6.0	3.5		Above Moderate	Vacant	Existing Neighborhoods South of Shaw	No	No
	4814341		Residential Single Family, Medium Residential Mediun	n Low							Existing Neighborhoods South		
Vacant	3 4814341	RS-4	Low Density Density Residential Single Family, Medium Residential Medium	n Low	14 3.	5 6.0	3.5	(Above Moderate	Vacant	of Shaw Existing Neighborhoods South	No	No
Vacant	4 4814341	RS-4	Low Density Density Residential Single Family, Medium Residential Medium	0.	14 3.	5 6.0	3.5	(Above Moderate	Vacant	of Shaw Existing Neighborhoods South	No	No
Vacant	5	RS-4	Low Density Density	0.	15 3.	5 6.0	3.5		1 Above Moderate	Vacant	of Shaw	No	No
Vacant	4814341 6	RS-4	Residential Single Family, Medium Residential Medium Low Density Density	0.	15 3.4	5 6.0	3.5		Above Moderate	Vacant	Existing Neighborhoods South of Shaw	No	No
Vacant	4814341	RS-4	Residential Single Family, Medium Residential Medium Low Density Density	n Low			3.5		Above Moderate		Existing Neighborhoods South of Shaw	No	No
	4814341		Residential Single Family, Medium Residential Medium	n Low							Existing Neighborhoods South		
Vacant	8 4814341	RS-4	Low Density Density Residential Single Family, Medium Residential Medium	n Low	14 3.5	5 6.0	3.5	(Above Moderate	Vacant	of Shaw Existing Neighborhoods South	No	No
Vacant	9 4814342	RS-4	Low Density Density Residential Single Family, Medium Residential Medium	0.	14 3.	5 6.0	3.5	(Above Moderate	Vacant	of Shaw Existing Neighborhoods South	No	No
Vacant	0	RS-4	Low Density Density	0.	14 3.	5 6.0	3.5	(Above Moderate	Vacant	of Shaw	No	No
Vacant	4814342 1	RS-4	Residential Single Family, Medium Low Density Density	n Low 0.	14 3.4	5 6.0	3.5	(Above Moderate	Vacant	Existing Neighborhoods South of Shaw	No	No
	4814342		Residential Single Family, Medium Residential Mediun				3.5		Above Moderate		Existing Neighborhoods South of Shaw	No	
Vacant	4814342	RS-4	Residential Single Family, Medium Residential Mediun								Existing Neighborhoods South	INO	No
Vacant	3 4814342	RS-4	Low Density Density Residential Single Family, Medium Residential Medium	0. n Low	14 3.	5 6.0	3.5	(Above Moderate	Vacant	of Shaw Existing Neighborhoods South	No	No
Vacant	4 4814342	RS-4	Low Density Density Residential Single Family, Medium Residential Medium	0.	14 3.5	5 6.0	3.5	(Above Moderate	Vacant	of Shaw Existing Neighborhoods South	No	No
Vacant	5	RS-4	Low Density Density	0.	14 3.	5 6.0	3.5	(Above Moderate	Vacant	of Shaw	No	No
Vacant	4814342 6	RS-4	Residential Single Family, Medium Low Density Density	n Low 0.	14 3.4	5 6.0	3.5	(Above Moderate	Vacant	Existing Neighborhoods South of Shaw	No	No
	4814342	RS-4	Residential Single Family, Medium Residential Medium Low Density Density				3.5		Above Moderate	Vacant	Existing Neighborhoods South of Shaw	No	No
Vacant	4814342		Residential Single Family, Medium Residential Mediun	n Low							Existing Neighborhoods South		
Vacant	8 4814342	RS-4	Low Density Density Residential Single Family, Medium Residential Medium	0. n Low	14 3.	5 6.0	3.5	(Above Moderate	Vacant	of Shaw Existing Neighborhoods South	No	No
Vacant	9 4814310	RS-4	Low Density Density Residential Single Family, Medium Residential Medium	0.	14 3.	5 6.0	3.5	(Above Moderate	Vacant	of Shaw Existing Neighborhoods South	No	No
Vacant	1	RS-4	Low Density Density	0.	14 3.5	5 6.0	3.5	(Above Moderate	Vacant	of Shaw	No	No
Vacant	4814310 2	RS-4	Residential Single Family, Medium Residential Medium Low Density Density	n Low 0.	14 3.5	5 6.0	3.5	(Above Moderate	Vacant	Existing Neighborhoods South of Shaw	No	No
	4814310	RS-4	Residential Single Family, Medium Residential Medium	n Low 0.			3.5		Above Moderate	Vecent	Existing Neighborhoods South of Shaw	No	No
Vacant	4814310		Residential Single Family, Medium Residential Medium	n Low							Existing Neighborhoods South		
Vacant	4 4814330	RS-4	Low Density Density Residential Single Family, Medium Residential Medium	0. n Low	15 3.	5 6.0	3.5		1 Above Moderate	Vacant	of Shaw Existing Neighborhoods South	No	No
Vacant	1 4814330	RS-4	Low Density Density Residential Single Family, Medium Residential Medium	0.	15 3.5	5 6.0	3.5		1 Above Moderate	Vacant	of Shaw Existing Neighborhoods South	No	No
Vacant	2	RS-4	Low Density Density	0.	14 3.	6.0	3.5	(Above Moderate	Vacant	of Shaw	No	No
Vacant	4814330 3	RS-4	Residential Single Family, Medium Residential Medium Low Density Density	0.	14 3.4	5 6.0	3.5	(Above Moderate	Vacant	Existing Neighborhoods South of Shaw	No	No
Vacant	4814330	RS-4	Residential Single Family, Medium Residential Medium Low Density Density				3.5		Above Moderate	Vacant	Existing Neighborhoods South of Shaw	No	No
	4 4814330		Residential Single Family, Medium Residential Medium	n Low							Existing Neighborhoods South		
Vacant	5 4814330	RS-4	Low Density Density Residential Single Family, Medium Residential Medium	n Low	14 3.	5 6.0	3.5	(Above Moderate	Vacant	of Shaw Existing Neighborhoods South	No	No
Vacant	6 4814330	RS-4	Low Density Density Residential Single Family, Medium Residential Medium	0.	14 3.	5 6.0	3.5	(Above Moderate	Vacant	of Shaw Existing Neighborhoods South	No	No
Vacant	7	RS-4	Low Density Density	0.	14 3.	5 6.0	3.5	(Above Moderate	Vacant	of Shaw	No	No
Vacant	4814330 8	RS-4	Residential Single Family, Medium Residential Medium Low Density Density Residential Single Family, Medium Residential Medium	0.	14 3.5	5 6.0	3.5	(Above Moderate	Vacant	Existing Neighborhoods South of Shaw	No	No
Vacant	4814330 9	RS-4	Residential Single Family, Medium Residential Medium Low Density Density	n Low	14 3.5		3.5		Above Moderate		Existing Neighborhoods South of Shaw	No	No
	4814331		Residential Single Family, Medium Residential Mediun	n Low							Existing Neighborhoods South		
Vacant	0 4814331	RS-4	Low Density Residential Single Family, Medium Residential Medium	n Low			3.5		Above Moderate		of Shaw Existing Neighborhoods South	No	No
Vacant	1 4814331	RS-4	Low Density Density Residential Single Family, Medium Residential Medium	0.	15 3.5	5 6.0	3.5		1 Above Moderate	Vacant	of Shaw Existing Neighborhoods South	No	No
Vacant	2	RS-4	Low Density Density	0.	15 3.	5 6.0	3.5	-	1 Above Moderate	Vacant	of Shaw	No	No
Vacant	4814331 3	RS-4	Residential Single Family, Medium Residential Medium Low Density Density	n Low 0.	14 3.4	5 6.0	3.5	(Above Moderate	Vacant	Existing Neighborhoods South of Shaw	No	No
	4814331		Residential Single Family, Medium Residential Mediun	n Low 0.							Existing Neighborhoods South of Shaw	No	
Vacant	4 4814331	RS-4	Low Density Residential Single Family, Medium Residential Medium	n Low			3.5		Above Moderate		Existing Neighborhoods South		No
Vacant	5 4814331	RS-4	Low Density Density Residential Single Family, Medium Residential Medium	0. n Low	14 3.	5 6.0	3.5	(Above Moderate	Vacant	of Shaw Existing Neighborhoods South	No	No
Vacant	6	RS-4	Low Density Density		14 3.	5 6.0	3.5	(Above Moderate	Vacant	of Shaw	No	No

	TABLE B-1 SITES INVENTORY (2013-2023 RHNA)													
						Zoning	Zoning						Environment	t Infrastructur
Site Tune	APN	Zone	Zoning	General Plan	Acre	Min.	Max.	Density Used for	Minimum	Affordability	Existing Use	Development Area	al Constraints	e Constraints
Site Type	4814331	Code		Residential Medium Low	5	Density	Density	Capacity	Capacity	Level		Development Area Existing Neighborhoods South		
Vacant	7 4814331	RS-4	Low Density Residential Single Family, Medium	Density Residential Medium Low	0.14	3.5	6.0	3.5	(Above Moderate	Vacant	of Shaw Existing Neighborhoods South	No	No
Vacant	8 4814331	RS-4	Low Density Residential Single Family, Medium	Density Residential Medium Low	0.14	3.5	6.0	3.5	(Above Moderate	Vacant	of Shaw Existing Neighborhoods South	No	No
Vacant	9	RS-4	Low Density	Density	0.14	3.5	6.0	3.5	(Above Moderate	Vacant	of Shaw	No	No
Vacant	4814332 0	RS-4	Residential Single Family, Medium Low Density	Residential Medium Low Density	0.14	3.5	6.0	3.5	(Above Moderate	Vacant	Existing Neighborhoods South of Shaw	No	No
	4814332	RS-4	Residential Single Family, Medium Low Density	Residential Medium Low Density	0.14	3.5	6.0	3.5		Above Moderate		Existing Neighborhoods South of Shaw	No	No
Vacant	4814332		Residential Single Family, Medium	Residential Medium Low								Existing Neighborhoods South	INU	
Vacant	2 4814321	RS-4	Low Density Residential Single Family, Medium	Density Residential Medium Low	0.15	3.5	6.0	3.5	1	Above Moderate	Vacant	of Shaw Existing Neighborhoods South	No	No
Vacant	1 4814321	RS-4	Low Density Residential Single Family, Medium	Density Residential Medium Low	0.15	3.5	6.0	3.5	1	Above Moderate	Vacant	of Shaw Existing Neighborhoods South	No	No
Vacant	2	RS-4	Low Density	Density	0.15	3.5	6.0	3.5	1	Above Moderate	Vacant	of Shaw	No	No
Vacant	4814321 3	RS-4	Residential Single Family, Medium Low Density	Residential Medium Low Density	0.15	3.5	6.0	3.5	1	Above Moderate	Vacant	Existing Neighborhoods South of Shaw	No	No
Vacant	4814321	RS-4	Residential Single Family, Medium Low Density	Residential Medium Low Density	0.15	3.5	6.0	3.5		Above Moderate	Vacant	Existing Neighborhoods South of Shaw	No	No
	4814321		Residential Single Family, Medium	Residential Medium Low								Existing Neighborhoods South		
Vacant	5 4814321	RS-4	Low Density Residential Single Family, Medium	Density Residential Medium Low	0.15	3.5	6.0	3.5	1	Above Moderate	Vacant	of Shaw Existing Neighborhoods South	No	No
Vacant	6 4814321	RS-4	Low Density Residential Single Family, Medium	Density Residential Medium Low	0.15	3.5	6.0	3.5	1	Above Moderate	Vacant	of Shaw Existing Neighborhoods South	No	No
Vacant	7	RS-4	Low Density	Density	0.15	3.5	6.0	3.5	1	Above Moderate	Vacant	of Shaw	No	No
Vacant	4814321 8	RS-4	Residential Single Family, Medium Low Density	Residential Medium Low Density	0.15	3.5	6.0	3.5	1	Above Moderate	Vacant	Existing Neighborhoods South of Shaw	No	No
Vacant	4814321	RS-4	Residential Single Family, Medium Low Density	Residential Medium Low Density	0.17	3.5	6.0	3.5	1	Above Moderate	Vacant	Existing Neighborhoods South of Shaw	No	No
	4814322		Residential Single Family, Medium	Residential Medium Low								Existing Neighborhoods South		
Vacant	0 4814322	RS-4	Low Density Residential Single Family, Medium	Density Residential Medium Low	0.26	3.5	6.0	3.5	1	Above Moderate	Vacant	of Shaw Existing Neighborhoods South	No	No
Vacant	1 4814322	RS-4	Low Density Residential Single Family, Medium	Density Residential Medium Low	0.17	3.5	6.0	3.5	1	Above Moderate	Vacant	of Shaw Existing Neighborhoods South	No	No
Vacant	2	RS-4	Low Density	Density	0.14	3.5	6.0	3.5	1	Above Moderate	Vacant	of Shaw	No	No
Vacant	4814322 3	RS-4	Residential Single Family, Medium Low Density	Residential Medium Low Density	0.14	3.5	6.0	3.5	1	Above Moderate	Vacant	Existing Neighborhoods South of Shaw	No	No
Vacant	4814322	RS-4	Residential Single Family, Medium Low Density	Residential Medium Low Density	0.15	3.5	6.0	3.5	-	Above Moderate	Vacant	Existing Neighborhoods South of Shaw	No	No
	4813003		Residential Single Family, Medium	Residential Medium Low								Existing Neighborhoods South		
Vacant	3ST 4810401	RS-4	Low Density Residential Single Family, Medium	Density Residential Medium Low	5.68	3.5	6.0	3.5	20	Above Moderate	Vacant	of Shaw Existing Neighborhoods South	No	No
Vacant	2S 4643002	RS-4	Low Density Residential Single Family, Medium	Density Residential Medium Low	7.84	3.5	6.0	3.5	27	Above Moderate	Vacant	of Shaw DA-1 South (Southwest	No	No
Vacant	9 4643002	RS-4	Low Density Residential Single Family, Medium	Density Residential Medium Low	0.73	3.5	6.0	3.5	3	B Above Moderate	Vacant	Growth Area)	No	No
Vacant	0	RS-4	Low Density	Density	0.13	3.5	6.0	3.5	(Above Moderate	Vacant	DA-1 South (Southwest Growth Area)	No	No
Vacant	4643002 2	RS-4	Residential Single Family, Medium Low Density	Residential Medium Low Density	0.39	3.5	6.0	3.5	1	Above Moderate	Vacant	DA-1 South (Southwest Growth Area)	No	No
Vacant	4640601	RS-4	Residential Single Family, Medium Low Density	Residential Medium Low Density	17.06	3.5	6.0	3.5		Above Moderate	Vacant	DA-1 South (Southwest Growth Area)	No	No
	4731110		Residential Single Family, Medium	Residential Medium Low								Existing Neighborhoods South		
Vacant	9S 4640601	RS-4	Low Density Residential Single Family, Medium	Density Residential Medium Low	0.31	3.5	6.0	3.5	1	Above Moderate	Vacant	of Shaw DA-1 South (Southwest	No	No
Vacant	7 4640601	RS-4	Low Density Residential Single Family, Medium	Density Residential Medium Low	16.75	3.5	6.0	3.5	59	Above Moderate	Vacant	Growth Area) DA-1 South (Southwest	No	No
Vacant	6T	RS-4	Low Density	Density	0.97	3.5	6.0	3.5	3	Above Moderate	Vacant	Growth Area)	No	No
Vacant	4640601 7	RS-4	Residential Single Family, Medium Low Density	Residential Medium Low Density	33.48	3.5	6.0	3.5	117	Above Moderate	Vacant	DA-1 South (Southwest Growth Area)	No	No
Vacant	4640601	RS-4	Residential Single Family, Medium Low Density	Residential Medium Low Density	17.22	3.5	6.0	3.5		Above Moderate		DA-1 South (Southwest Growth Area)	No	No
	4720221		Residential Single Family, Medium	Residential Medium Low								Existing Neighborhoods South		
Vacant	5 4720222	RS-4	Low Density Residential Single Family, Medium	Density Residential Medium Low	9.87	3.5	6.0	3.5	35	5 Above Moderate	Vacant	of Shaw Existing Neighborhoods South	No	No
Vacant	6 4643121	RS-4	Low Density Residential Single Family, Medium	Density Residential Medium Low	5.18	3.5	6.0	3.5	18	B Above Moderate	Vacant	of Shaw DA-1 South (Southwest	No	No
Vacant	0T 4643121	RS-4	Low Density Residential Single Family, Medium	Density Residential Medium Low	0.18	3.5	6.0	3.5	1	Above Moderate	Vacant	Growth Area) DA-1 South (Southwest	No	No
Vacant	1T	RS-4	Low Density	Density	0.23	3.5	6.0	3.5	1	Above Moderate	Vacant	Growth Area)	No	No
Vacant	4643121 2T	RS-4	Residential Single Family, Medium Low Density	Residential Medium Low Density	0.24	3.5	6.0	3.5	1	Above Moderate	Vacant	DA-1 South (Southwest Growth Area)	No	No
	4643121 2T		Residential Single Family, Medium	Residential Medium Low								DA-1 South (Southwest		
Vacant	4643121	RS-4	Low Density Residential Single Family, Medium		0.46	3.5	6.0	3.5		2 Above Moderate		Growth Area) DA-1 South (Southwest	No	No
Vacant	4T 4642723	RS-4	Low Density Residential Single Family, Medium	Density Residential Medium Low	0.39	3.5	6.0	3.5	1	Above Moderate	Vacant	Growth Area) DA-1 South (Southwest	No	No
Vacant	7T 4642723	RS-4	Low Density Residential Single Family, Medium	Density Residential Medium Low	1.05	3.5	6.0	3.5	4	Above Moderate	Vacant	Growth Area) DA-1 South (Southwest	No	No
Vacant	8	RS-4	Low Density	Density	0.80	3.5	6.0	3.5	3	Above Moderate	Vacant	Growth Area)	No	No
Vacant	4640404 2	RS-4		Residential Medium Low Density	2.40	3.5	6.0	3.5	8	Above Moderate	Vacant	DA-1 South (Southwest Growth Area)	No	No
Vacant	4640405 9T	RS-4	Low Density Residential Single Family, Medium Low Density	Residential Medium Low Density	1.23	3.5	6.0	3.5		Above Moderate		DA-1 South (Southwest Growth Area)	No	No
	4640407		Residential Single Family, Medium	Residential Medium Low								DA-1 South (Southwest		
Vacant	3T 3137860	RS-4	Low Density Residential Single Family, Medium	Density Residential Medium Low	2.32	3.5	6.0	3.5	8	Above Moderate	Vacant	Growth Area) Existing Neighborhoods South	No	No
Vacant	1 3137860	RS-4	Low Density Residential Single Family, Medium	Density Residential Medium Low	0.27	3.5	6.0	3.5	1	Above Moderate	Vacant	of Shaw Existing Neighborhoods South	No	No
Vacant	2	RS-4	Low Density	Density	0.27	3.5	6.0	3.5	1	Above Moderate	Vacant	of Shaw	No	No
Vacant	3137860 3	RS-4	Residential Single Family, Medium Low Density	Residential Medium Low Density	0.28	3.5	6.0	3.5	1	Above Moderate	Vacant	Existing Neighborhoods South of Shaw	No	No
	3138360		Residential Single Family, Medium	Residential Medium Low		2.0	2.0	0.0			1	Existing Neighborhoods South	1	1

	TABLE B-1 SITES INVENTORY (2013-2023 RHNA)													
						Zoning	Zoning						Environment	Infrastructur
044 T	4.5%	Zone	7 i		Acre	Min.	Max.	Density Used for	Minimum	Affordability	Foisting Use	Development Area	al	e
Site Type	APN 3138360	Code	Zoning Residential Single Family, Medium	General Plan Residential Medium Low	s	Density	Density	Capacity	Capacity	Level	Existing Use	Development Area Existing Neighborhoods South	Constraints	Constraints
Vacant	2 3138360	RS-4	Low Density Residential Single Family, Medium	Density Residential Medium Low	0.25	3.5	6.0	3.5	1	Above Moderate	Vacant	of Shaw Existing Neighborhoods South	No	No
Vacant	3	RS-4	Low Density	Density	0.27	3.5	6.0	3.5	1	Above Moderate	Vacant	of Shaw	No	No
Vacant	3138360 4	RS-4	Residential Single Family, Medium Low Density	Residential Medium Low Density	0.27	3.5	6.0	3.5	1	Above Moderate	Vacant	Existing Neighborhoods South of Shaw	No	No
	3138360		Residential Single Family, Medium	Residential Medium Low	0.27							Existing Neighborhoods South	NI-	
Vacant	3138360	RS-4	Low Density Residential Single Family, Medium	Density Residential Medium Low		3.5	6.0	3.5		Above Moderate	Vacant	of Shaw Existing Neighborhoods South	NO	No
Vacant	6 3138360	RS-4	Low Density Residential Single Family, Medium	Density Residential Medium Low	0.27	3.5	6.0	3.5	1	Above Moderate	Vacant	of Shaw Existing Neighborhoods South	No	No
Vacant	7	RS-4	Low Density	Density	0.26	3.5	6.0	3.5	1	Above Moderate	Vacant	of Shaw	No	No
Vacant	3138360 8	RS-4	Residential Single Family, Medium Low Density	Residential Medium Low Density	0.26	3.5	6.0	3.5	1	Above Moderate	Vacant	Existing Neighborhoods South of Shaw	No	No
Vacant	3138360	RS-4	Residential Single Family, Medium Low Density	Residential Medium Low Density	0.26	3.5		3.5		Above Moderate	Vacant	Existing Neighborhoods South of Shaw	No	No
Vacani	3138361		Residential Single Family, Medium	Residential Medium Low							Vacant	Existing Neighborhoods South	INU	
Vacant	0 3138361	RS-4	Low Density Residential Single Family, Medium	Density Residential Medium Low	0.26	3.5	6.0	3.5	1	Above Moderate	Vacant	of Shaw Existing Neighborhoods South	No	No
Vacant	1	RS-4	Low Density	Density	0.27	3.5	6.0	3.5	1	Above Moderate	Vacant	of Shaw	No	No
Vacant	3138361 2	RS-4	Residential Single Family, Medium Low Density	Residential Medium Low Density	0.31	3.5	6.0	3.5	1	Above Moderate	Vacant	Existing Neighborhoods South of Shaw	No	No
	3137870		Residential Single Family, Medium Low Density	Residential Medium Low			6.0					Existing Neighborhoods South of Shaw	No	
Vacant	3137870	RS-4	Residential Single Family, Medium	Density Residential Medium Low	0.28	3.5		3.5		Above Moderate	Vacant	Existing Neighborhoods South	NO	No
Vacant	2 3137870	RS-4	Low Density Residential Single Family, Medium	Density Residential Medium Low	0.24	3.5	6.0	3.5	1	Above Moderate	Vacant	of Shaw Existing Neighborhoods South	No	No
Vacant	3	RS-4	Low Density	Density	0.24	3.5	6.0	3.5	1	Above Moderate	Vacant	of Shaw	No	No
Vacant	3137870 4	RS-4	Residential Single Family, Medium Low Density	Residential Medium Low Density	0.24	3.5	6.0	3.5	1	Above Moderate	Vacant	Existing Neighborhoods South of Shaw	No	No
	3137870		Residential Single Family, Medium	Residential Medium Low								Existing Neighborhoods South		
Vacant	5 3137870	RS-4	Low Density Residential Single Family, Medium	Density Residential Medium Low	0.24	3.5	6.0	3.5	1	Above Moderate	Vacant	of Shaw Existing Neighborhoods South	No	No
Vacant	6 3137870	RS-4	Low Density Residential Single Family, Medium	Density Residential Medium Low	0.26	3.5	6.0	3.5	1	Above Moderate	Vacant	of Shaw Existing Neighborhoods South	No	No
Vacant	7	RS-4	Low Density	Density	0.26	3.5	6.0	3.5	1	Above Moderate	Vacant	of Shaw	No	No
Vacant	3137870 8	RS-4	Residential Single Family, Medium Low Density	Residential Medium Low Density	0.26	3.5	6.0	3.5	1	Above Moderate	Vacant	Existing Neighborhoods South of Shaw	No	No
	3137870		Residential Single Family, Medium	Residential Medium Low								Existing Neighborhoods South		
Vacant	9 3137871	RS-4	Low Density Residential Single Family, Medium	Density Residential Medium Low	0.26	3.5	6.0	3.5	1	Above Moderate	Vacant	of Shaw Existing Neighborhoods South	No	No
Vacant	0 3137940	RS-4	Low Density Residential Single Family, Medium	Density Residential Medium Low	0.32	3.5	6.0	3.5	1	Above Moderate	Vacant	of Shaw Existing Neighborhoods South	No	No
Vacant	1	RS-4	Low Density	Density	0.35	3.5	6.0	3.5	1	Above Moderate	Vacant	of Shaw	No	No
Vacant	3137940	RS-4	Residential Single Family, Medium Low Density	Residential Medium Low Density	0.32	3.5	6.0	3.5	1	Above Moderate	Vacant	Existing Neighborhoods South of Shaw	No	No
	3137940		Residential Single Family, Medium	Residential Medium Low								Existing Neighborhoods South		
Vacant	3 3137940	RS-4	Low Density Residential Single Family, Medium	Density Residential Medium Low	0.26	3.5	6.0	3.5	1	Above Moderate	Vacant	of Shaw Existing Neighborhoods South	No	No
Vacant	4 4631001	RS-4	Low Density Residential Single Family, Medium	Density Residential Medium Low	0.26	3.5	6.0	3.5	1	Above Moderate	Vacant	of Shaw Existing Neighborhoods South	No	No
Vacant	7T	RS-4	Low Density	Density	0.65	3.5	6.0	3.5	2	Above Moderate	Vacant	of Shaw	No	No
Vacant	3132804	RS-4	Residential Single Family, Medium Low Density	Residential Medium Low Density	22.22	3.5	6.0	3.5	75	Above Moderate	Vacant	Existing Neighborhoods South of Shaw	No	No
	3132705		Residential Single Family, Medium	Residential Medium Low								Existing Neighborhoods South		
Vacant	1S 3132806	RS-4	Low Density Residential Single Family, Medium	Density Residential Medium Low	4.62	3.5	6.0	3.5	16	Above Moderate	Vacant	of Shaw Existing Neighborhoods South	No	No
Vacant	5 3126501	RS-4	Low Density Residential Single Family, Medium	Density Residential Medium Low	0.14	3.5	6.0	3.5	(Above Moderate	Vacant	of Shaw DA-4 West (West Growth Area	No	No
Vacant	0S	RS-4	Low Density	Density	0.18	3.5	6.0	3.5	1	Above Moderate	Vacant	South of Clinton)	No	No
Vacant	3102103 8	RS-4	Residential Single Family, Medium Low Density	Residential Medium Low Density	32.30	3.5	6.0	3.5	113	Above Moderate	Vacant	Existing Neighborhoods South of Shaw	No	No
	3100413		Residential Single Family, Medium	Residential Medium Low								Existing Neighborhoods South		
Vacant	8 3128720	RS-4	Low Density Residential Single Family, Medium	Density Residential Medium Low	26.08	3.5	6.0	3.5	91	Above Moderate	Vacant	of Shaw DA-1 North (West Growth	No	No
Vacant	1 3128720	RS-4	Low Density Residential Single Family, Medium	Density Residential Medium Low	0.14	3.5	6.0	3.5	1	Above Moderate	Vacant	Area North of Clinton) DA-1 North (West Growth	No	No
Vacant	2	RS-4	Low Density	Density	0.14	3.5	6.0	3.5	1	Above Moderate	Vacant	Area North of Clinton)	No	No
Vacant	3128720	RS-4	Residential Single Family, Medium Low Density	Residential Medium Low Density	0.15	3.5	6.0	3.5	1	Above Moderate	Vacant	DA-1 North (West Growth Area North of Clinton)	No	No
	3128720		Residential Single Family, Medium	Residential Medium Low								DA-1 North (West Growth		
Vacant	4 3128722	RS-4		Density Residential Medium Low	0.15	3.5	6.0	3.5	1	Above Moderate	Vacant	Area North of Clinton) DA-1 North (West Growth	No	No
Vacant	8	RS-4	Low Density Residential Single Family, Medium	Density	0.16	3.5	6.0	3.5	1	Above Moderate	Vacant	Area North of Clinton)	No	No
Vacant	3128722 9	RS-4	Low Density	Density	0.14	3.5	6.0	3.5	1	Above Moderate	Vacant	DA-1 North (West Growth Area North of Clinton)	No	No
Vacant	3128723	RS-4	Residential Single Family, Medium	Residential Medium Low Density	0.14	3.5		3.5		Above Moderate		DA-1 North (West Growth	No	No
	3128251		Low Density Residential Single Family, Medium	Residential Medium Low								Area North of Clinton) DA-1 North (West Growth		
Vacant	0 3102601	RS-4	Low Density Residential Single Family, Medium	Density Residential Medium Low	0.16	3.5	6.0	3.5	1	Above Moderate	Vacant	Area North of Clinton) DA-2 North (North of 180, East	No	No
Vacant	7	RS-4	Low Density Residential Single Family, Medium	Density	38.75	3.5	6.0	3.5	136	Above Moderate	Vacant	of Clovis) DA-2 North (North of 180, East	No	No
Vacant	3102604 9	RS-4	Low Density	Density	7.50	3.5	6.0	3.5	26	Above Moderate	Vacant	of Clovis)	No	No
	3102605		Residential Single Family, Medium	Residential Medium Low			6.0					DA-2 North (North of 180, East of Clovis)		
Vacant	4470412	RS-4	Low Density Residential Single Family, Medium	Density Residential Medium Low	7.50	3.5		3.5		Above Moderate		Existing Neighborhoods South	No	No
Vacant	4 3128711	RS-4	Low Density Residential Single Family, Medium	Density Residential Medium Low	0.14	3.5	6.0	3.5	(Above Moderate	Vacant	of Shaw DA-1 North (West Growth	No	No
Vacant	5	RS-4	Low Density	Density	0.14	3.5	6.0	3.5	(Above Moderate	Vacant	Area North of Clinton)	No	No
Vacant	3128711 6	RS-4	Residential Single Family, Medium Low Density	Residential Medium Low Density	0.14	3.5	6.0	3.5	ſ	Above Moderate	Vacant	DA-1 North (West Growth Area North of Clinton)	No	No
	3128711	1	Residential Single Family, Medium	Residential Medium Low	1	0.0	0.0	0.0				DA-1 North (West Growth	-	1

					TABL	.E B-1 S	ITES IN	/ENTORY (2013-2	2023 RHNA)				
						Zoning	Zoning						Environment	Infrastructur
Site Tune	APN	Zone Code	Zoning	General Plan	Acre	Min. Density	Max. Density	Density Used for Capacity	Minimum Capacity	Affordability Level	Existing Use	Development Area	al Constraints	e Constraints
Site Type	3128711		Zoning Residential Single Family, Medium	Residential Medium Low	5				Capacity			DA-1 North (West Growth		
Vacant	8 3128711	RS-4	Low Density Residential Single Family, Medium	Density Residential Medium Low	0.14	3.5	6.0	3.5	1	Above Moderate	Vacant	Area North of Clinton) DA-1 North (West Growth	No	No
Vacant	9 3128712	RS-4	Low Density Residential Single Family, Medium	Density	0.14	3.5	6.0	3.5	1	Above Moderate	Vacant	Area North of Clinton) DA-1 North (West Growth	No	No
Vacant	0	RS-4	Low Density	Density	0.14	3.5	6.0	3.5	1	Above Moderate	Vacant	Area North of Clinton)	No	No
Vacant	3128712	RS-4	Residential Single Family, Medium Low Density	Residential Medium Low Density	0.14	3.5	6.0	3.5		Above Moderate	Vacant	DA-1 North (West Growth Area North of Clinton)	No	No
	3128712		Residential Single Family, Medium	Residential Medium Low								DA-1 North (West Growth		
Vacant	2 3128712	RS-4	Low Density Residential Single Family, Medium	Density Residential Medium Low	0.14	3.5	6.0	3.5	1	Above Moderate	Vacant	Area North of Clinton) DA-1 North (West Growth	No	No
Vacant	3 3128712	RS-4	Low Density Residential Single Family, Medium	Density Residential Medium Low	0.14	3.5	6.0	3.5	(Above Moderate	Vacant	Area North of Clinton) DA-1 North (West Growth	No	No
Vacant	4	RS-4	Low Density	Density	0.16	3.5	6.0	3.5	1	Above Moderate	Vacant	Area North of Clinton)	No	No
Vacant	3128712 5	RS-4	Residential Single Family, Medium Low Density	Residential Medium Low Density	0.29	3.5	6.0	3.5	1	Above Moderate	Vacant	DA-1 North (West Growth Area North of Clinton)	No	No
	5113520		Residential Single Family, Medium	Residential Medium Low								DA-1 North (West Growth		
Vacant	1ST 3106630	RS-4	Low Density Residential Single Family, Medium		0.26	3.5	6.0	3.5	1	Above Moderate	Vacant	Area North of Clinton) Existing Neighborhoods South	No	No
Vacant	1 3106630	RS-4	Low Density Residential Single Family, Medium	Density Residential Medium Low	0.20	3.5	6.0	3.5	1	Above Moderate	Vacant	of Shaw Existing Neighborhoods South	No	No
Vacant	2	RS-4	Low Density	Density	0.19	3.5	6.0	3.5	1	Above Moderate	Vacant	of Shaw	No	No
Vacant	3106630 3	RS-4	Residential Single Family, Medium Low Density	Residential Medium Low Density	0.19	3.5	6.0	3.5	1	Above Moderate	Vacant	Existing Neighborhoods South of Shaw	No	No
	3106630		Residential Single Family, Medium	Residential Medium Low								Existing Neighborhoods South	N	
Vacant	3106620	RS-4	Low Density Residential Single Family, Medium	Density Residential Medium Low	0.19	3.5	6.0	3.5		Above Moderate		of Shaw Existing Neighborhoods South	No	No
Vacant	1 3106620	RS-4	Low Density Residential Single Family, Medium	Density Residential Medium Low	0.16	3.5	6.0	3.5	1	Above Moderate	Vacant	of Shaw Existing Neighborhoods South	No	No
Vacant	2	RS-4	Low Density	Density	0.14	3.5	6.0	3.5	(Above Moderate	Vacant	of Shaw	No	No
Vacant	3106620 3	RS-4	Residential Single Family, Medium Low Density	Density	0.14	3.5	6.0	3.5	(Above Moderate	Vacant	Existing Neighborhoods South of Shaw	No	No
Vacant	3106620	RS-4	Residential Single Family, Medium Low Density	Residential Medium Low Density	0.14	3.5	6.0	3.5		Above Moderate		Existing Neighborhoods South of Shaw	No	No
	3106620		Residential Single Family, Medium	Residential Medium Low								Existing Neighborhoods South		
Vacant	9 3106621	RS-4	Low Density Residential Single Family, Medium	Density Residential Medium Low	0.16	3.5	6.0	3.5	1	Above Moderate	Vacant	of Shaw Existing Neighborhoods South	No	No
Vacant	0 3106621	RS-4	Low Density Residential Single Family, Medium	Density	0.14	3.5	6.0	3.5	(Above Moderate	Vacant	of Shaw	No	No
Vacant	1	RS-4	Low Density	Residential Medium Low Density	0.14	3.5	6.0	3.5	(Above Moderate	Vacant	Existing Neighborhoods South of Shaw	No	No
Vacant	3106621	RS-4	Residential Single Family, Medium Low Density	Residential Medium Low Density	0.14	3.5	6.0	3.5	(Above Moderate	Vacant	Existing Neighborhoods South of Shaw	No	No
	3106621		Residential Single Family, Medium	Residential Medium Low								Existing Neighborhoods South	110	
Vacant	3 3106621	RS-4	Low Density Residential Single Family, Medium	Density Residential Medium Low	0.14	3.5	6.0	3.5	(Above Moderate	Vacant	of Shaw Existing Neighborhoods South	No	No
Vacant	4 3106621	RS-4	Low Density Residential Single Family, Medium	Density Residential Medium Low	0.14	3.5	6.0	3.5	(Above Moderate	Vacant	of Shaw Existing Neighborhoods South	No	No
Vacant	5	RS-4	Low Density	Density	0.14	3.5	6.0	3.5	(Above Moderate	Vacant	of Shaw	No	No
Vacant	3106621 6	RS-4	Residential Single Family, Medium Low Density	Residential Medium Low Density	0.16	3.5	6.0	3.5	1	Above Moderate	Vacant	Existing Neighborhoods South of Shaw	No	No
	5112141		Residential Single Family, Medium	Residential Medium Low								DA-1 North (West Growth		
Vacant	4362110	RS-4	Low Density Residential Single Family, Medium	Density Residential Medium Low	12.33	3.5	6.0	3.5	43	B Above Moderate	Vacant	Area North of Clinton) Existing Neighborhoods South	No	No
Vacant	7 4362131	RS-4	Low Density Residential Single Family, Medium	Density Residential Medium Low	0.23	3.5	6.0	3.5	1	Above Moderate	Vacant	of Shaw Existing Neighborhoods South	No	No
Vacant	4	RS-4	Low Density	Density	0.18	3.5	6.0	3.5	1	Above Moderate	Vacant	of Shaw	No	No
Vacant	4362131 6	RS-4	Residential Single Family, Medium Low Density	Residential Medium Low Density	0.16	3.5	6.0	3.5	1	Above Moderate	Vacant	Existing Neighborhoods South of Shaw	No	No
	4362131		Residential Single Family, Medium	Residential Medium Low								Existing Neighborhoods South	N -	Nie
Vacant	4362131	RS-4	Low Density Residential Single Family, Medium	Density Residential Medium Low	0.17	3.5	6.0	3.5		Above Moderate	Vacant	of Shaw Existing Neighborhoods South	No	No
Vacant	9 4362132	RS-4	Low Density Residential Single Family, Medium	Density Residential Medium Low	0.23	3.5	6.0	3.5	1	Above Moderate	Vacant	of Shaw Existing Neighborhoods South	No	No
Vacant	0	RS-4	Low Density	Density	0.15	3.5	6.0	3.5	1	Above Moderate	Vacant	of Shaw	No	No
Vacant	4362132 2	RS-4	Residential Single Family, Medium Low Density	Residential Medium Low Density	0.22	3.5	6.0	3.5	1	Above Moderate	Vacant	Existing Neighborhoods South of Shaw	No	No
	4361321		Residential Single Family, Medium	Residential Medium Low		3.5						Existing Neighborhoods South		
Vacant	7 5110741	RS-4	Low Density Residential Single Family, Medium		0.30		6.0	3.5	1	Above Moderate		of Shaw DA-1 North (West Growth	No	No
Vacant	0 4301501	RS-4	Low Density Residential Single Family, Medium	Density Residential Medium Low	2.12	3.5	6.0	3.5	7	Above Moderate	Vacant	Area North of Clinton) Existing Neighborhoods South	No	No
Vacant	5	RS-4	Low Density	Density	0.26	3.5	6.0	3.5	1	Above Moderate	Vacant	of Shaw	No	No
Vacant	4301406 3	RS-4	Residential Single Family, Medium Low Density	Density	0.33	3.5	6.0	3.5	1	Above Moderate	Vacant	Existing Neighborhoods South of Shaw	No	No
	4301508		Residential Single Family, Medium	Residential Medium Low	0.28							Existing Neighborhoods South	No	
Vacant	4301203	RS-4	Low Density Residential Single Family, Medium	Density Residential Medium Low		3.5		3.5		Above Moderate		of Shaw Existing Neighborhoods South	No	No
Vacant	9 4301204	RS-4	Low Density Residential Single Family, Medium	Density Residential Medium Low	0.37	3.5	6.0	3.5	1	Above Moderate	Vacant	of Shaw Existing Neighborhoods South	No	No
Vacant	2	RS-4	Low Density	Density	0.34	3.5	6.0	3.5	1	Above Moderate	Vacant	of Shaw	No	No
Vacant	4301105 0	RS-4	Residential Single Family, Medium Low Density	Density	0.40	3.5	6.0	3.5	1	Above Moderate	Vacant	Existing Neighborhoods South of Shaw	No	No
Vacant	4300904	RS-4	Residential Single Family, Medium Low Density	Residential Medium Low Density	0.37	3.5		3.5				Existing Neighborhoods South of Shaw	No	No
	4153101		Residential Single Family, Medium	Residential Medium Low						Above Moderate		Existing Neighborhoods North		
Vacant	1 5052205	RS-4	Low Density Residential Single Family, Medium	Density Residential Medium Low	0.22	3.5	6.0	3.5	1	Above Moderate	Vacant	of Shaw DA-1 North (West Growth	No	No
Vacant	9	RS-4	Low Density	Density	0.64	3.5	6.0	3.5	2	Above Moderate	Vacant	Area North of Clinton)	No	No
Vacant	5093902 2	RS-4	Residential Single Family, Medium Low Density Residential Single Family, Medium	Residential Medium Low Density	0.26	3.5	6.0	3.5	1	Above Moderate	Vacant	Existing Neighborhoods North of Shaw	No	No
Vacant	5093902	RS-4	Residential Single Family, Medium Low Density	Residential Medium Low Density	0.20	3.5		3.5		Above Moderate		Existing Neighborhoods North of Shaw	No	No
	5093900		Residential Single Family, Medium	Residential Medium Low								Existing Neighborhoods North		No
Vacant	5093900 9	RS-4	Residential Single Family, Medium Low Density	Residential Medium Low Density	0.20	3.5		3.5		Above Moderate		Existing Neighborhoods North of Shaw	ľ	No

				IABL	LE B-1 S	STES INV	/ENTORY (2013-2	2023 RHNA	/				
					Zoning	Zoning						Environment	Infrastructur
Site Type	APN	Zone Code	Zoning General Plan	Acre	Min. Density	Max. Density	Density Used for Capacity	Minimum Capacity	Affordability Level	Existing Use	Development Area	al Constraints	e Constraints
	5093901	RS-4	Residential Single Family, Medium Residential Medium Low Low Density Density	v 0.14	3.5	6.0	3.5		Above Moderate	Vacant	Existing Neighborhoods North of Shaw	No	No
Vacant	4153313		Residential Single Family, Medium Residential Medium Lo	v							Existing Neighborhoods North		
Vacant	1 5052205	RS-4	Low Density Density Residential Single Family, Medium Residential Medium Low	0.35	3.5	6.0	3.5	1	Above Moderate	Vacant	of Shaw DA-1 North (West Growth	No	No
Vacant	8	RS-4	Low Density Density	0.71	3.5	6.0	3.5	2	Above Moderate	Vacant	Area North of Clinton)	No	No
Vacant	5002621 2S	RS-4	Residential Single Family, Medium Residential Medium Low Low Density Density	0.29	3.5	6.0	3.5	1	Above Moderate	Vacant	Existing Neighborhoods North of Shaw	No	No
Vacant	5030413 8S	RS-4	Residential Single Family, Medium Residential Medium Low Low Density Density	v 4.30	3.5	6.0	3.5	15	Above Moderate	Vacant	Existing Neighborhoods North of Shaw	No	No
	5011341		Residential Single Family, Medium Residential Medium Lo	v							Existing Neighborhoods North		
Vacant	4051140	RS-4	Low Density Density Residential Single Family, Medium Residential Medium Low		3.5	6.0	3.5	1	Above Moderate	Vacant	of Shaw Existing Neighborhoods North	No	No
Vacant	2S 4054731	RS-4	Low Density Density Residential Single Family, Medium Residential Medium Low	0.34	3.5	6.0	3.5	1	Above Moderate	Vacant	of Shaw Existing Neighborhoods North	No	No
Vacant	7S	RS-4	Low Density Density Residential Single Family, Medium Residential Medium Low	0.25	3.5	6.0	3.5	1	Above Moderate	Vacant	of Shaw Existing Neighborhoods North	No	No
Vacant	5020621 0	RS-4	Low Density Density	0.22	3.5	6.0	3.5	1	Above Moderate	Vacant	of Shaw	No	No
Vacant	4025803 0S	RS-4	Residential Single Family, Medium Residential Medium Low Low Density Density	v 0.55	3.5	6.0	3.5		Above Moderate	Vacant	Existing Neighborhoods North of Shaw	No	No
	4030220		Residential Single Family, Medium Residential Medium Lo	v							Existing Neighborhoods North		
Vacant	4035511	RS-4	Low Density Density Residential Single Family, Medium Residential Medium Low		3.5	6.0	3.5		B Above Moderate		of Shaw Existing Neighborhoods North	No	No
Vacant	8S 4035522	RS-4	Low Density Density Residential Single Family, Medium Residential Medium Low	0.17	3.5	6.0	3.5	1	Above Moderate	Vacant	of Shaw Existing Neighborhoods North	No	No
Vacant	9S 4026021	RS-4	Low Density Density	0.45	3.5	6.0	3.5	2	Above Moderate	Vacant	of Shaw	No	No
Vacant	5	RS-4	Low Density Density	0.31	3.5	6.0	3.5	1	Above Moderate	Vacant	Existing Neighborhoods North of Shaw	No	No
Vacant	4027010	RS-4	Residential Single Family, Medium Residential Medium Low Low Density Density	v 0.45	3.5	6.0	3.5		Above Moderate	Vacant	Existing Neighborhoods North of Shaw	No	No
	4010820		Residential Single Family, Medium Residential Medium Lo	v							Existing Neighborhoods North		
Vacant	4 5772431	RS-4	Low Density Density Residential Single Family, Medium Residential Medium Low		3.5	6.0	3.5		Above Moderate	Vacant	of Shaw Existing Neighborhoods North	No	No
Vacant	0S 5772431	RS-4	Low Density Density Residential Single Family, Medium Residential Medium Low	0.34	3.5	6.0	3.5	1	Above Moderate	Vacant	of Shaw Existing Neighborhoods North	No	No
Vacant	1S	RS-4	Low Density Density	0.31	3.5	6.0	3.5	1	Above Moderate	Vacant	of Shaw	No	No
Vacant	5772431 2S	RS-4	Residential Single Family, Medium Residential Medium Low Low Density Density	0.31	3.5	6.0	3.5	1	Above Moderate	Vacant	Existing Neighborhoods North of Shaw	No	No
Vacant	5772440 6S	RS-4	Residential Single Family, Medium Residential Medium Lo	v 0.33		6.0	3.5		Above Moderate	Vacant	Existing Neighborhoods North of Shaw	No	No
	5772440		Residential Single Family, Medium Residential Medium Lo	v							Existing Neighborhoods North		
Vacant	7S 5772440	RS-4	Low Density Density Residential Single Family, Medium Residential Medium Low	0.33 v	3.5	6.0	3.5	1	Above Moderate	Vacant	of Shaw Existing Neighborhoods North	No	No
Vacant	9S 5772441	RS-4	Low Density Density Residential Single Family, Medium Residential Medium Low	0.33	3.5	6.0	3.5	1	Above Moderate	Vacant	of Shaw Existing Neighborhoods North	No	No
Vacant	0S	RS-4	Low Density Density	0.33	3.5	6.0	3.5	1	Above Moderate	Vacant	of Shaw	No	No
Vacant	5772441 1S	RS-4	Residential Single Family, Medium Residential Medium Low Low Density Density	v 0.32	3.5	6.0	3.5	1	Above Moderate	Vacant	Existing Neighborhoods North of Shaw	No	No
Vacant	5772441 2S	RS-4	Residential Single Family, Medium Residential Medium Low Low Density Density		3.5	6.0	3.5		2 Above Moderate	Vacant	Existing Neighborhoods North of Shaw	No	No
	5772441		Residential Single Family, Medium Residential Medium Lo	v							Existing Neighborhoods North		
Vacant	4S 5772441	RS-4	Low Density Density Residential Single Family, Medium Residential Medium Low	0.31 v	3.5	6.0	3.5	1	Above Moderate	Vacant	of Shaw Existing Neighborhoods North	No	No
Vacant	5S 5772441	RS-4	Low Density Density Residential Single Family, Medium Residential Medium Low	0.30	3.5	6.0	3.5	1	Above Moderate	Vacant	of Shaw Existing Neighborhoods North	No	No
Vacant	7S	RS-4	Low Density Density	0.31	3.5	6.0	3.5	1	Above Moderate	Vacant	of Shaw	No	No
Vacant	5772441 8S	RS-4	Residential Single Family, Medium Residential Medium Low Low Density Density	v 0.34	3.5	6.0	3.5	1	Above Moderate	Vacant	Existing Neighborhoods North of Shaw	No	No
Vacant	5772440 2S	RS-4	Residential Single Family, Medium Residential Medium Low Low Density Density	v 0.33	3.5	6.0	3.5		Above Moderate	Vacant	Existing Neighborhoods North of Shaw	No	No
	5772440		Residential Single Family, Medium Residential Medium Lo	v							Existing Neighborhoods North		
Vacant	4S 5781901	RS-4	Low Density Density Residential Single Family, Medium Residential Medium Low	0.33 v	3.5	6.0	3.5	1	Above Moderate	Vacant	of Shaw Existing Neighborhoods North	No	No
Vacant	3S 5781901	RS-4	Low Density Density Residential Single Family, Medium Residential Medium Low	0.24	3.5	6.0	3.5	1	Above Moderate	Vacant	of Shaw Existing Neighborhoods North	No	No
Vacant	4S	RS-4	Low Density Density	0.27	3.5	6.0	3.5	1	Above Moderate	Vacant	of Shaw	No	No
Vacant	5781901 5S	RS-4	Residential Single Family, Medium Residential Medium Low Low Density Density	0.22	3.5	6.0	3.5	1	Above Moderate	Vacant	Existing Neighborhoods North of Shaw	No	No
Vacant	5781901 7S	RS-4	Residential Single Family, Medium Residential Medium Low Low Density Density			6.0	3.5		Above Moderate	Vacant	Existing Neighborhoods North of Shaw	No	No
	5781901		Residential Single Family, Medium Residential Medium Lo	v							Existing Neighborhoods North		
Vacant	9S 5762411	RS-4	Low Density Density Residential Single Family, Medium Residential Medium Low	0.38	3.5	6.0	3.5	1	Above Moderate	Vacant	of Shaw Existing Neighborhoods North	No	No
Vacant	8S 5762412	RS-4	Low Density Density Residential Single Family, Medium Residential Medium Low	0.28	3.5	6.0	3.5	1	Above Moderate	Vacant	of Shaw Existing Neighborhoods North	No	No
Vacant	5S	RS-4	Low Density Density	0.26	3.5	6.0	3.5	1	Above Moderate	Vacant	of Shaw	No	No
Vacant	5792202 6S	RS-4	Residential Single Family, Medium Residential Medium Low Low Density Density	2.51	3.5	6.0	3.5	ç	Above Moderate	Vacant	Existing Neighborhoods North of Shaw	No	No
	6S 5792202 7S	RS-4	Residential Single Family, Medium Residential Medium Lo	v 1.37			3.5		5 Above Moderate		Existing Neighborhoods North of Shaw	No	No
Vacant	5790742		Residential Single Family, Medium Residential Medium Lo	v							Existing Neighborhoods North		
Vacant	6S 5790742	RS-4	Low Density Density Residential Single Family, Medium Residential Medium Low	5.00	3.5	6.0	3.5	17	Above Moderate	Vacant	of Shaw Existing Neighborhoods North	No	No
Vacant	7S	RS-4	Low Density Residential Single Family, Medium Residential Medium Low	5.00	3.5	6.0	3.5	18	Above Moderate	Vacant	of Shaw Existing Neighborhoods North	No	No
Vacant	5790743 1S	RS-4	Low Density Density	4.79	3.5	6.0	3.5	17	Above Moderate	Vacant	of Shaw	No	No
Vacant	579074X 1	RS-4	Residential Single Family, Medium Residential Medium Low Low Density Density	v 0.22			3.5		Above Moderate		Existing Neighborhoods North of Shaw	No	No
	5791603		Residential Single Family, Medium Residential Medium Lo	v							Existing Neighborhoods North		
Vacant	7S 5791604	RS-4	Low Density Density Residential Single Family, Medium Residential Medium Low				3.5		Above Moderate		of Shaw Existing Neighborhoods North	No	No
Vacant	0S 5791604	RS-4	Low Density Density Residential Single Family, Medium Residential Medium Low	0.16	3.5	6.0	3.5	1	Above Moderate	Vacant	of Shaw Existing Neighborhoods North	No	No
Vacant	1S	RS-4	Low Density Density	0.16	3.5	6.0	3.5	1	Above Moderate	Vacant	of Shaw	No	No

				IABL	<u>E B-1</u> S	STES INV	/ENTORY (2013-2	2023 RHNA)				
	Zone			Acre	Zoning Min.	Zoning Max.	Density Used for	Minimum	Affordability			Environment al	t Infrastructu e
Site Type	APN Code	Zoning	General Plan	s	Density	Density	Capacity	Capacity	Level	Existing Use	Development Area	Constraints	Constraints
Vacant	5791604 2S RS-4	Residential Single Family, Medium Low Density	Residential Medium Low Density	0.16	3.5	6.0	3.5		1 Above Moderate	Vacant	Existing Neighborhoods North of Shaw	No	No
	5791604	Residential Single Family, Medium	Residential Medium Low						1 Above Moderate		Existing Neighborhoods North	NI-	Ne
Vacant	3S RS-4 5791604	Low Density Residential Single Family, Medium	Density Residential Medium Low	0.16	3.5	6.0	3.5				of Shaw Existing Neighborhoods North	No	No
Vacant	6S RS-4 5791604	Low Density Residential Single Family, Medium	Density Residential Medium Low	0.16	3.5	6.0	3.5		1 Above Moderate	Vacant	of Shaw Existing Neighborhoods North	No	No
Vacant	7S RS-4	Low Density	Density	0.16	3.5	6.0	3.5		1 Above Moderate	Vacant	of Shaw	No	No
Vacant	5791604 8S RS-4	Residential Single Family, Medium Low Density	Residential Medium Low Density	0.16	3.5	6.0	3.5		1 Above Moderate	Vacant	Existing Neighborhoods North of Shaw	No	No
	5791604 9S RS-4	Residential Single Family, Medium	Residential Medium Low Density	0.16	3.5	6.0	3.5		1 Above Moderate		Existing Neighborhoods North of Shaw	NI-	No
Vacant	5791605	Residential Single Family, Medium	Residential Medium Low								Existing Neighborhoods North	No	INU
Vacant	0S RS-4 5791605	Low Density Residential Single Family, Medium	Density Residential Medium Low	0.16	3.5	6.0	3.5		1 Above Moderate	Vacant	of Shaw Existing Neighborhoods North	No	No
Vacant	1S RS-4	Low Density Residential Single Family, Medium	Density Residential Medium Low	0.16	3.5	6.0	3.5		1 Above Moderate	Vacant	of Shaw Existing Neighborhoods North	No	No
Vacant	5791605 2S RS-4	Low Density	Density	0.16	3.5	6.0	3.5		1 Above Moderate	Vacant	of Shaw	No	No
Vacant	5791605 3S RS-4	Residential Single Family, Medium Low Density	Residential Medium Low Density	0.16	3.5	6.0	3.5		1 Above Moderate	Vacant	Existing Neighborhoods North of Shaw	No	No
	5791603	Residential Single Family, Medium	Residential Medium Low								Existing Neighborhoods North		
Vacant	4S RS-4 5791600	Low Density Residential Single Family, Medium	Density Residential Medium Low	0.17	3.5	6.0	3.5		1 Above Moderate	Vacant	of Shaw Existing Neighborhoods North	No	No
Vacant	9S RS-4 5791602	Low Density Residential Single Family, Medium	Density Residential Medium Low	0.16	3.5	6.0	3.5		1 Above Moderate	Vacant	of Shaw Existing Neighborhoods North	No	No
Vacant	5S RS-4	Low Density	Density	0.17	3.5	6.0	3.5		1 Above Moderate	Vacant	of Shaw	No	No
Vacant	579160X C RS-4	Residential Single Family, Medium Low Density	Residential Medium Low Density	0.24	3.5	6.0	3.5		1 Above Moderate	Vacant	Existing Neighborhoods North of Shaw	No	No
	5791702	Residential Single Family, Medium	Residential Medium Low	0.17					1 Above Moderate		Existing Neighborhoods North of Shaw	NI-	
Vacant	3S RS-4 5791702	Low Density Residential Single Family, Medium	Density Residential Medium Low		3.5	6.0	3.5			Vacant	Existing Neighborhoods North	No	No
Vacant	5S RS-4 5791702	Low Density Residential Single Family, Medium	Density Residential Medium Low	0.19	3.5	6.0	3.5		1 Above Moderate	Vacant	of Shaw Existing Neighborhoods North	No	No
Vacant	8S RS-4	Low Density	Density	0.17	3.5	6.0	3.5		1 Above Moderate	Vacant	of Shaw	No	No
Vacant	5790740 7S RS-4	Residential Single Family, Medium Low Density	Residential Medium Low Density	16.71	3.5	6.0	3.5	58	B Above Moderate	Vacant	Existing Neighborhoods North of Shaw	No	No
	5790745 2 RS-4	Residential Single Family, Medium	Residential Medium Low Density		3.5	6.0			6 Above Moderate		Existing Neighborhoods North of Shaw	No	No
Vacant	5790745	Low Density Residential Single Family, Medium	Residential Medium Low	16.11			3.5				Existing Neighborhoods North	INU	
Vacant	4S RS-4 5790745	Low Density Residential Single Family, Medium	Density Residential Medium Low	19.41	3.5	6.0	3.5	68	B Above Moderate	Vacant	of Shaw Existing Neighborhoods North	No	No
Vacant	7 RS-4	Low Density	Density	10.65	3.5	6.0	3.5	37	7 Above Moderate	Vacant	of Shaw Existing Neighborhoods North	No	No
Vacant	5790740 5S RS-4	Residential Single Family, Medium Low Density	Residential Medium Low Density	0.50	3.5	6.0	3.5	2	2 Above Moderate	Vacant	of Shaw	No	No
Vacant	5790740 6S RS-4	Residential Single Family, Medium Low Density	Residential Medium Low	14.37	3.5	6.0	3.5	5(Above Moderate	Vacant	Existing Neighborhoods North of Shaw	No	No
Vacant	5790745	Residential Single Family, Medium	Density Residential Medium Low								Existing Neighborhoods North		
Vacant	6 RS-4 5790741	Low Density Residential Single Family, Medium	Density Residential Medium Low	52.61	3.5	6.0	3.5	184	4 Above Moderate	Vacant	of Shaw Existing Neighborhoods North	No	No
Vacant	9S RS-4 5792300	Low Density Residential Single Family, Medium	Density Residential Medium Low	0.18	3.5	6.0	3.5		1 Above Moderate	Vacant	of Shaw Existing Neighborhoods North	No	No
Vacant	9S RS-4	Low Density	Density	0.21	3.5	6.0	3.5		Above Moderate	Vacant	of Shaw	No	No
Vacant	3132703 0 RS-4	Residential Single Family, Medium Low Density	Residential Medium Low Density	0.59	3.5	6.0	3.5		2 Above Moderate	Vacant	Existing Neighborhoods South of Shaw	No	No
	3106560	Residential Single Family, Medium	Residential Medium Low								Existing Neighborhoods South		
Vacant	4 RS-4 3106560	Low Density Residential Single Family, Medium	Density Residential Medium Low	0.15	3.5	6.0	3.5		1 Above Moderate	Vacant	of Shaw Existing Neighborhoods South	No	No
Vacant	6 RS-4 3106560	Low Density Residential Single Family, Medium	Density Residential Medium Low	0.14	3.5	6.0	3.5	(Above Moderate	Vacant	of Shaw Existing Neighborhoods South	No	No
Vacant	8 RS-4	Low Density	Density	0.14	3.5	6.0	3.5	(Above Moderate	Vacant	of Shaw	No	No
Vacant	3106561 4 RS-4	Residential Single Family, Medium Low Density	Residential Medium Low Density	0.15	3.5	6.0	3.5		1 Above Moderate	Vacant	Existing Neighborhoods South of Shaw	No	No
	3106261	Residential Single Family, Medium	Residential Medium Low								Existing Neighborhoods South		
Vacant	6 RS-4 4064110	Low Density Residential Single Family, Medium	Density Residential Medium Low	0.39	3.5	6.0	3.5		1 Above Moderate		of Shaw Existing Neighborhoods North	No	No
Vacant	7S RS-4 4064212	Low Density Residential Single Family, Medium	Density Residential Medium Low	0.39	3.5	6.0	3.5		1 Above Moderate	Vacant	of Shaw Existing Neighborhoods North	No	No
Vacant	6S RS-4	Low Density	Density	0.28	3.5	6.0	3.5		1 Above Moderate	Vacant	of Shaw	No	No
Vacant	4064520 8S RS-4	Residential Single Family, Medium Low Density	Residential Medium Low Density	0.27	3.5	6.0	3.5		1 Above Moderate	Vacant	Existing Neighborhoods North of Shaw	No	No
	5053031	Residential Single Family, Medium	Residential Medium Low						1 Above Moderate		DA-1 North (West Growth Area North of Clinton)	NI-	
Vacant	8S RS-4 5053031	Low Density Residential Single Family, Medium	Density Residential Medium Low	0.32	3.5	6.0	3.5		Above Moderate	Vacant	DA-1 North (West Growth	No	No
Vacant	9S RS-4 5053032	Low Density Residential Single Family, Medium	Density Residential Medium Low	0.25	3.5	6.0	3.5		1 Above Moderate	Vacant	Area North of Clinton) DA-1 North (West Growth	No	No
Vacant	0S RS-4	Low Density Residential Single Family, Medium	Density	0.22	3.5	6.0	3.5		1 Above Moderate	Vacant	Area North of Clinton)	No	No
Vacant	5053040 5S RS-4 5053110	Residential Single Family, Medium Low Density Residential Single Family, Medium	Residential Medium Low Density	0.18	3.5	6.0	3.5		1 Above Moderate	Vacant	DA-1 North (West Growth Area North of Clinton) DA-1 North (West Growth	No	No
Vecent	5053110 2S RS-4		Residential Medium Low Density	0.16			3.5		1 Above Moderate		DA-1 North (West Growth Area North of Clinton)	No	No
Vacant	3130408	Low Density Residential Single Family, Medium	Residential Medium Low		3.5						Existing Neighborhoods South		
Vacant	3T RS-4 3130408	Low Density Residential Single Family, Medium	Density Residential Medium Low	0.17	3.5	6.0	3.5		1 Above Moderate	Vacant	of Shaw Existing Neighborhoods South	No	No
Vacant	4 RS-4	Low Density	Density	18.38	3.5	6.0	3.5	64	4 Above Moderate	Vacant	of Shaw	No	No
Vacant	3136350 3 RS-4	Residential Single Family, Medium Low Density	Residential Medium Low Density	0.65	3.5	6.0	3.5	:	2 Above Moderate	Vacant	Existing Neighborhoods South of Shaw	No	No
	5110111	Residential Single Family, Medium	Residential Medium Low		3.5				6 Above Moderate		DA-1 North (West Growth Area North of Clinton)		
Vacant	8 RS-4 4810206	Low Density Residential Single Family, Medium	Density Residential Medium Low	18.95			3.5				Existing Neighborhoods South	No	No
Vacant	0S RS-4 4813712	Low Density Residential Single Family, Medium	Density Residential Medium Low	5.49	3.5	6.0	3.5	19	Above Moderate	Vacant	of Shaw Existing Neighborhoods South	No	No
Vacant	4S RS-4	Low Density	Density	0.15	3.5	6.0	3.5		1 Above Moderate	Vacant	of Shaw	No	No
Vacant	4802011 7 RS-4	Residential Single Family, Medium Low Density	Residential Medium Low Density	1.15	3.5	6.0	3.5		4 Above Moderate		Existing Neighborhoods South of Shaw	No	No

			1	1	IADL	E D-1 3	ILES INV	/ENTORY (2013-2	023 RHNA)					-,
						Zoning	Zoning						Environment	t Infrastructur
Site Type	APN	Zone Code	Zoning	General Plan	Acre	Min. Density	Max. Density	Density Used for Capacity	Minimum Capacity	Affordability Level	Existing Use	Development Area	al Constraints	e Constraints
	4802012		Residential Single Family, Medium	Residential Medium Low	3							Existing Neighborhoods South		
Vacant	0 4802012	RS-4	Low Density Residential Single Family, Medium	Density Residential Medium Low	1.37	3.5	6.0	3.5	5	5 Above Moderate	Vacant	of Shaw Existing Neighborhoods South	No	No
Vacant	1 3161920	RS-4	Low Density Residential Single Family, Medium	Density Residential Medium Low	0.18	3.5	6.0	3.5	1	Above Moderate	Vacant	of Shaw Existing Neighborhoods South	No	No
Vacant	7T	RS-4	Low Density	Density	0.17	3.5	6.0	3.5	1	Above Moderate	Vacant	of Shaw	No	No
Vacant	3161920 8T	RS-4	Residential Single Family, Medium Low Density	Residential Medium Low Density	0.22	3.5	6.0	3.5	1	Above Moderate	Vacant	Existing Neighborhoods South of Shaw	No	No
	3138205		Residential Single Family, Medium	Residential Medium Low								Existing Neighborhoods South		
Vacant	0 3133210	RS-4	Low Density Residential Single Family, Medium	Density Residential Medium Low	5.14	3.5	6.0	3.5	18	Above Moderate	Vacant	of Shaw Existing Neighborhoods South	No	No
Vacant	7 3138011	RS-4	Low Density Residential Single Family, Medium	Density Residential Medium Low	0.45	3.5	6.0	3.5	2	2 Above Moderate	Vacant	of Shaw Existing Neighborhoods South	No	No
Vacant	2T	RS-4	Low Density	Density	0.98	3.5	6.0	3.5	3	Above Moderate	Vacant	of Shaw	No	No
Vacant	4263312	RS-4	Residential Single Family, Medium Low Density	Residential Medium Low Density	0.29	3.5	6.0	3.5	1	Above Moderate	Vacant	Existing Neighborhoods South of Shaw	No	No
	4262810		Residential Single Family, Medium	Residential Medium Low								Existing Neighborhoods South		
Vacant	2 4262810	RS-4	Low Density Residential Single Family, Medium	Density Residential Medium Low	0.38	3.5	6.0	3.5	1	Above Moderate	Vacant	of Shaw Existing Neighborhoods South	No	No
Vacant	3 4260100	RS-4	Low Density Residential Single Family, Medium	Density Residential Medium Low	0.30	3.5	6.0	3.5	1	Above Moderate	Vacant	of Shaw Existing Neighborhoods South	No	No
Vacant	3	RS-4	Low Density	Density	4.49	3.5	6.0	3.5	16	Above Moderate	Vacant	of Shaw	No	No
Vacant	4261110	RS-4	Residential Single Family, Medium Low Density	Residential Medium Low Density	0.41	3.5	6.0	3.5	1	Above Moderate	Vacant	Existing Neighborhoods South of Shaw	No	No
	4802910		Residential Single Family, Medium	Residential Medium Low								Existing Neighborhoods South		
Vacant	4 4181832	RS-4	Low Density Residential Single Family, Medium	Density Residential Medium Low	0.14	3.5	6.0	3.5	C	Above Moderate	Vacant	of Shaw Existing Neighborhoods North	No	No
Vacant	2 4181911	RS-4	Low Density Residential Single Family, Medium	Density Residential Medium Low	0.23	3.5	6.0	3.5	1	Above Moderate	Vacant	of Shaw Existing Neighborhoods North	No	No
Vacant	3T	RS-4	Low Density	Density	0.37	3.5	6.0	3.5	1	Above Moderate	Vacant	of Shaw	No	No
Vacant	4071731	RS-4	Residential Single Family, Medium Low Density	Residential Medium Low Density	0.21	3.5	6.0	3.5	1	Above Moderate	Vacant	Existing Neighborhoods North of Shaw	No	No
	3130401		Residential Single Family, Medium	Residential Medium Low								Existing Neighborhoods South	INU	
Vacant	8S 3130401	RS-4	Low Density Residential Single Family, Medium	Density Residential Medium Low	18.61	3.5	6.0	3.5	65	5 Above Moderate	Vacant	of Shaw Existing Neighborhoods South	No	No
Vacant	9	RS-4	Low Density	Density	20.12	3.5	6.0	3.5	70	Above Moderate	Vacant	of Shaw	No	No
Vacant	3130405 0	RS-4	Residential Single Family, Medium Low Density	Residential Medium Low Density	19.97	3.5	6.0	3.5	70	Above Moderate	Vacant	Existing Neighborhoods South of Shaw	No	No
	5772803	DO 4	Residential Single Family, Medium	Residential Medium Low	4.74					Abarra Mandanata	Vacant	Existing Neighborhoods North of Shaw	NI-	No
Vacant	4061331	RS-4	Low Density Residential Single Family, Medium	Density Residential Medium Low	1.74	3.5	6.0	3.5	c	Above Moderate	Vacant	Existing Neighborhoods North	No	INO
Vacant	4S 4061331	RS-4	Low Density Residential Single Family, Medium	Density Residential Medium Low	0.13	3.5	6.0	3.5	C	Above Moderate	Vacant	of Shaw Existing Neighborhoods North	No	No
Vacant	5	RS-4	Low Density	Density	0.23	3.5	6.0	3.5	1	Above Moderate	Vacant	of Shaw	No	No
Vacant	5041910 1	RS-4	Residential Single Family, Medium Low Density	Residential Medium Low Density	0.19	3.5	6.0	3.5	1	Above Moderate	Vacant	DA-1 North (West Growth Area North of Clinton)	No	No
	5042010		Residential Single Family, Medium Low Density	Residential Medium Low	0.00	0.5	6.0				1/	DA-1 North (West Growth Area North of Clinton)	NI-	NI-
Vacant	5042010	RS-4	Residential Single Family, Medium	Density Residential Medium Low	0.28	3.5		3.5		Above Moderate	Vacant	DA-1 North (West Growth	No	No
Vacant	7 5042010	RS-4	Low Density Residential Single Family, Medium	Density Residential Medium Low	0.29	3.5	6.0	3.5	1	Above Moderate	Vacant	Area North of Clinton) DA-1 North (West Growth	No	No
Vacant	8	RS-4	Low Density	Density	0.21	3.5	6.0	3.5	1	Above Moderate	Vacant	Area North of Clinton)	No	No
Vacant	5042011 6	RS-4	Residential Single Family, Medium Low Density	Residential Medium Low Density	0.17	3.5	6.0	3.5	1	Above Moderate	Vacant	DA-1 North (West Growth Area North of Clinton)	No	No
Vacant	5042011	RS-4	Residential Single Family, Medium Low Density	Residential Medium Low Density	0.22	3.5	6.0	3.5		Above Moderate		DA-1 North (West Growth Area North of Clinton)	No	No
Vacani	5040811		Residential Single Family, Medium	Residential Medium Low							Vacant	DA-1 North (West Growth	INU	
Vacant	5S 5050408	RS-4	Low Density Residential Single Family, Medium	Density Residential Medium Low	9.51	3.5	6.0	3.5	33	B Above Moderate	Vacant	Area North of Clinton) DA-1 North (West Growth	No	No
Vacant	4	RS-4	Low Density	Density	16.02	3.5	6.0	3.5	56	Above Moderate	Vacant	Area North of Clinton)	No	No
Vacant	5053210 1	RS-4	Residential Single Family, Medium Low Density	Residential Medium Low Density	0.18	3.5	6.0	3.5	1	Above Moderate	Vacant	DA-1 North (West Growth Area North of Clinton)	No	No
	5053210		Residential Single Family, Medium	Residential Medium Low								DA-1 North (West Growth Area North of Clinton)	NI-	NI-
Vacant	5053210	RS-4	Low Density Residential Single Family, Medium	Density Residential Medium Low	0.15	3.5	6.0	3.5		Above Moderate	Vacant	DA-1 North (West Growth	No	No
Vacant	3 5053210	RS-4	Low Density Residential Single Family, Medium	Density Residential Medium Low	0.15	3.5	6.0	3.5	1	Above Moderate	Vacant	Area North of Clinton) DA-1 North (West Growth	No	No
Vacant	4	RS-4	Low Density	Density	0.15	3.5	6.0	3.5	1	Above Moderate	Vacant	Area North of Clinton)	No	No
Vacant	5053210	RS-4	Residential Single Family, Medium Low Density	Residential Medium Low Density	0.15	3.5	6.0	3.5	1	Above Moderate	Vacant	DA-1 North (West Growth Area North of Clinton)	No	No
Vacant	5053210	RS-4	Residential Single Family, Medium Low Density	Residential Medium Low Density	0.16	3.5	6.0	3.5		Above Moderate	Vacant	DA-1 North (West Growth Area North of Clinton)	No	No
vaodiit	5053210	1\0-4	Residential Single Family, Medium	Residential Medium Low	0.10	3.5	0.0	3.5		Above woderate	vaodiit	DA-1 North (West Growth		
Vacant	7 5053210	RS-4	Low Density Residential Single Family, Medium	Density Residential Medium Low	0.22	3.5	6.0	3.5	1	Above Moderate	Vacant	Area North of Clinton) DA-1 North (West Growth	No	No
Vacant	8 4420713	RS-4	Low Density	Density Residential Medium Low	0.24	3.5	6.0	3.5	1	Above Moderate	Vacant	Area North of Clinton) DA-1 North (West Growth	No	No
Vacant	2	RS-4	Residential Single Family, Medium Low Density Residential Single Family, Medium	Density	2.07	3.5	6.0	3.5	7	Above Moderate	Vacant	Area North (West Growth Area North of Clinton) DA-1 North (West Growth	No	No
Vacant	4420714 9	RS-4	Residential Single Family, Medium Low Density	Residential Medium Low Density	2.28	3.5	6.0	3.5		Above Moderate		DA-1 North (West Growth Area North of Clinton)	No	No
	3281310		Residential Single Family, Medium	Residential Medium Low								DA-1 South (Southwest		
Vacant	1 3281310	RS-4	Low Density Residential Single Family, Medium	Density Residential Medium Low	0.15	3.5	6.0	3.5	1	Above Moderate	Vacant	Growth Area) DA-1 South (Southwest	No	No
Vacant	4	RS-4	Low Density	Density	0.15	3.5	6.0	3.5	1	Above Moderate	Vacant	Growth Area)	No	No
Vacant	3281311 0	RS-4	Residential Single Family, Medium Low Density	Residential Medium Low Density	0.15	3.5	6.0	3.5	1	Above Moderate	Vacant	DA-1 South (Southwest Growth Area)	No	No
Vacant	3281312 8	RS-4	Residential Single Family, Medium Low Density	Residential Medium Low Density	0.52	3.5	6.0	3.5		Above Moderate		DA-1 South (Southwest Growth Area)	No	No
	3161200		Residential Single Family, Medium	Residential Medium Low								Existing Neighborhoods South		
Vacant	1 3161603	RS-4	Low Density Residential Single Family, Medium	Density Residential Medium Low	1.11	3.5	6.0	3.5	4	Above Moderate	Vacant	of Shaw DA-2 South (South of	No	No
Vacant	3	RS-4	Low Density	Density	19.80	3.5	6.0	3.5	69	Above Moderate	Vacant	California, East of Fowler)	No	No
Vacant	3161606	RS-4	Residential Single Family, Medium Low Density	Residential Medium Low Density	54.60	3.5	6.0	3.5	101	Above Moderate	Vacant	DA-2 South (South of California, East of Fowler)	No	No

					TABL	E B-1 S	SITES IN	/ENTORY (2013-2	2023 RHNA					
						Zoning	Zoning	,	· · · · · · · · · · · · · · · · · · ·				Environment	Infrastructur
Site Tune	APN	Zone	Zoning	Conorol Blon	Acre	Min.	Max.	Density Used for	Minimum	Affordability	Eviating Llas	Development Area	al Constraints	e
Site Type	4940810	Code	Residential Single Family, Medium	General Plan Residential Medium Low	5	Density	Density	Capacity	Capacity	Level	Existing Use	Existing Neighborhoods South	Constraints	Constraints
Vacant	3T 4940810	RS-4	Low Density Residential Single Family, Medium	Density Residential Medium Low	0.19	3.5	6.0	3.5	1	Above Moderate	Vacant	of Shaw Existing Neighborhoods South	No	No
Vacant	4T 4940810	RS-4	Low Density Residential Single Family, Medium	Density Residential Medium Low	0.19	3.5	6.0	3.5	1	Above Moderate	Vacant	of Shaw Existing Neighborhoods South	No	No
Vacant	5T	RS-4	Low Density	Density	0.19	3.5	6.0	3.5	1	Above Moderate	Vacant	of Shaw	No	No
Vacant	4940810 6T	RS-4	Residential Single Family, Medium Low Density	Residential Medium Low Density	0.19	3.5	6.0	3.5	1	Above Moderate	Vacant	Existing Neighborhoods South of Shaw	No	No
	4940810 7T		Residential Single Family, Medium	Residential Medium Low								Existing Neighborhoods South		
Vacant	4940810	RS-4	Low Density Residential Single Family, Medium	Density Residential Medium Low	0.19	3.5	6.0	3.5		Above Moderate	Vacant	of Shaw Existing Neighborhoods South	No	No
Vacant	8T 4940810	RS-4	Low Density Residential Single Family, Medium	Density Residential Medium Low	0.19	3.5	6.0	3.5	1	Above Moderate	Vacant	of Shaw Existing Neighborhoods South	No	No
Vacant	9T 4940811	RS-4	Low Density Residential Single Family, Medium	Density Residential Medium Low	0.19	3.5	6.0	3.5	1	Above Moderate	Vacant	of Shaw Existing Neighborhoods South	No	No
Vacant	0T	RS-4	Low Density	Density	0.19	3.5	6.0	3.5	1	Above Moderate	Vacant	of Shaw	No	No
Vacant	4940811 1T	RS-4	Residential Single Family, Medium Low Density	Residential Medium Low Density	0.19	3.5	6.0	3.5	1	Above Moderate	Vacant	Existing Neighborhoods South of Shaw	No	No
	4940811 2T	RS-4	Residential Single Family, Medium Low Density	Residential Medium Low Density	0.19	3.5		3.5		Above Moderate	Vacant	Existing Neighborhoods South of Shaw	No	No
Vacant	5790744		Residential Single Family, Medium	Residential Medium Low								Existing Neighborhoods North	INU	
Vacant	9 3100413	RS-4	Low Density Residential Single Family, Medium	Density Residential Medium	14.97	3.5	6.0	3.5	52	Above Moderate	Vacant	of Shaw Existing Neighborhoods South	No	No
Vacant	9 4782540	RS-5	Density Residential Single Family, Medium	Density	2.11	5	5 12	5	11	Above Moderate	Vacant	of Shaw Downtown (Non-Vacant Land	No	No
Vacant	5	RS-5	Density	Downtown Neighborhoods	0.44	5	5 12	5	2	Above Moderate	Vacant	Infill)	No	No
Vacant	4782540 6	RS-5	Residential Single Family, Medium Density	Downtown Neighborhoods	0.33	5	5 12	5	2	Above Moderate	Vacant	Downtown (Non-Vacant Land Infill)	No	No
Vacant	4782531	RS-5	Residential Single Family, Medium Density	Downtown Neighborhoods	0.14	5	5 12	5	1	Above Moderate	Vacant	Downtown (Non-Vacant Land Infill)	No	No
	4782523		Residential Single Family, Medium			5		5				Downtown (Non-Vacant Land		
Vacant	7 4782742	RS-5	Density Residential Single Family, Medium	Downtown Neighborhoods	0.17	5	5 12	5		Above Moderate	Vacant	Infill) Downtown (Non-Vacant Land	No	No
Vacant	8 4781921	RS-5	Density Residential Single Family, Medium	Downtown Neighborhoods	0.16	5	5 12	5	1	Above Moderate	Vacant	Infill) Downtown (Non-Vacant Land	No	No
Vacant	8	RS-5	Density	Downtown Neighborhoods	0.14	5	i 12	5	1	Above Moderate	Vacant	Infill)	No	No
Vacant	4781830 8	RS-5	Residential Single Family, Medium Density	Downtown Neighborhoods	0.91	5	12	5	5	Above Moderate	Vacant	Downtown (Non-Vacant Land Infill)	No	No
Vacant	4781831	RS-5	Residential Single Family, Medium Density	Downtown Neighborhoods	1.14	5	5 12	5	e	Above Moderate	Vacant	Downtown (Non-Vacant Land Infill)	No	No
	4781831		Residential Single Family, Medium			-						Downtown (Non-Vacant Land		
Vacant	9 4781810	RS-5	Density Residential Single Family, Medium	Downtown Neighborhoods	0.65	5	5 12	5	3	Above Moderate	Vacant	Infill) Downtown (Non-Vacant Land	No	No
Vacant	9 4781820	RS-5	Density Residential Single Family, Medium	Downtown Neighborhoods	0.15	5	5 12	5	1	Above Moderate	Vacant	Infill) Downtown (Non-Vacant Land	No	No
Vacant	2 4781821	RS-5	Density Residential Single Family, Medium	Downtown Neighborhoods	0.26	5	5 12	5	1	Above Moderate	Vacant	Infill) Downtown (Non-Vacant Land	No	No
Vacant	5	RS-5	Density	Downtown Neighborhoods	0.25	5	5 12	5	1	Above Moderate	Vacant	Infill)	No	No
Vacant	4781820 1	RS-5	Residential Single Family, Medium Density	Downtown Neighborhoods	0.17	5	5 12	5	1	Above Moderate	Vacant	Downtown (Non-Vacant Land Infill)	No	No
Vacant	4781823	RS-5	Residential Single Family, Medium Density	Downtown Neighborhoods	0.16	5	5 12	5		Above Moderate	Vacant	Downtown (Non-Vacant Land Infill)	No	No
	4781823		Residential Single Family, Medium			-						Downtown (Non-Vacant Land		
Vacant	7 4781610	RS-5	Density Residential Single Family, Medium	Downtown Neighborhoods	0.16	5	5 12	5	1	Above Moderate	Vacant	Infill) Downtown (Non-Vacant Land	No	No
Vacant	5 4781610	RS-5	Density Residential Single Family, Medium	Downtown Neighborhoods	0.20	5	5 12	5	1	Above Moderate	Vacant	Infill) Downtown (Non-Vacant Land	No	No
Vacant	1 4781610	RS-5	Density Residential Single Family, Medium	Downtown Neighborhoods	0.14	5	i 12	5	1	Above Moderate	Vacant	Infill) Downtown (Non-Vacant Land	No	No
Vacant	2	RS-5	Density	Downtown Neighborhoods	0.17	5	12	5	1	Above Moderate	Vacant	Infill)	No	No
Vacant	4781610 4	RS-5	Residential Single Family, Medium Density	Downtown Neighborhoods	0.26	5	5 12	5	1	Above Moderate	Vacant	Downtown (Non-Vacant Land Infill)	No	No
	4771440 1T	RS-5	Residential Single Family, Medium		0.15	-	5 12	5			Vacant	Downtown (Non-Vacant Land Infill)	No	No
Vacant	4771440		Density Residential Single Family, Medium	Downtown Neighborhoods		0		5		Above Moderate		Downtown (Non-Vacant Land	INU	
Vacant	2T 4771440	RS-5	Density Residential Single Family, Medium	Downtown Neighborhoods	0.15	5	5 12	5	1	Above Moderate	Vacant	Infill) Downtown (Non-Vacant Land	No	No
Vacant	3T 4771440	RS-5	Density Residential Single Family, Medium	Downtown Neighborhoods	0.44	5	5 12	5	2	Above Moderate	Vacant	Infill) Downtown (Non-Vacant Land	No	No
Vacant	4T	RS-5	Density	Downtown Neighborhoods	0.15	5	5 12	5	1	Above Moderate	Vacant	Infill)	No	No
Vacant	4771440 5T	RS-5	Residential Single Family, Medium Density	Downtown Neighborhoods	0.15	5	12	5	1	Above Moderate	Vacant	Downtown (Non-Vacant Land Infill)	No	No
Vacant	4771440 6T	RS-5	Residential Single Family, Medium Density	Downtown Neighborhoods	0.22	5	12	5	1	Above Moderate	Vacant	Downtown (Non-Vacant Land Infill)	No	No
	4771440		Residential Single Family, Medium			-	. 12					Downtown (Non-Vacant Land		
Vacant	9T 4771441	RS-5	Density Residential Single Family, Medium	Downtown Neighborhoods	0.15	5	5 12	5		Above Moderate		Infill) Downtown (Non-Vacant Land	NO	No
Vacant	2T 4771441	RS-5	Density Residential Single Family, Medium	Downtown Neighborhoods	0.89	5	5 12	5	4	Above Moderate	Vacant	Infill) Downtown (Non-Vacant Land	No	No
Vacant	3T 4771441	RS-5	Density Residential Single Family, Medium	Downtown Neighborhoods	0.37	5	5 12	5	2	Above Moderate	Vacant	Infill) Downtown (Non-Vacant Land	No	No
Vacant	4T	RS-5	Density	Downtown Neighborhoods	0.22	5	5 12	5	1	Above Moderate	Vacant	Infill)	No	No
Vacant	4771441 5T	RS-5	Residential Single Family, Medium Density	Downtown Neighborhoods	0.37	5	5 12	5		Above Moderate	Vacant	Downtown (Non-Vacant Land Infill)	No	No
	4771441		Residential Single Family, Medium			-						Downtown (Non-Vacant Land		
Vacant	6T 4771441	RS-5	Density Residential Single Family, Medium	Downtown Neighborhoods	0.22	5	5 12	5		Above Moderate		Infill) Downtown (Non-Vacant Land	No	No
Vacant	7T 4771441	RS-5	Density Residential Single Family, Medium	Downtown Neighborhoods	0.61	5	5 12	5	3	Above Moderate	Vacant	Infill) Downtown (Non-Vacant Land	No	No
Vacant	8T 4771441	RS-5	Density Residential Single Family, Medium	Downtown Neighborhoods	0.40	5	5 12	5	2	Above Moderate	Vacant	Infill) Downtown (Non-Vacant Land	No	No
Vacant	9T	RS-5	Density	Downtown Neighborhoods	0.42	5	5 12	5	2	Above Moderate	Vacant	Infill)	No	No
	4771442	RS-5	Residential Single Family, Medium Density	Downtown Neighborhoods	0.42		5 12			Above Moderate		Downtown (Non-Vacant Land Infill)	No	No

					TABLE B-1	SITES IN	VENTORY (2013-2	2023 RHNA)				
					Zoning	Zoning		() () () () () () () () () ()				Environment	Infrastructur
Site Tune	APN	Zone	Zoning	General Plan	Acre Min. s Density	Max.	Density Used for	Minimum	Affordability	Eviating Line	Development Area	al Constraints	e Constraints
Site Type	4771442	Code	Zoning Residential Single Family, Medium			Density	Capacity	Capacity	Level	Existing Use	Development Area Downtown (Non-Vacant Land	Constraints	
Vacant	4771443	RS-5	Density Residential Single Family, Medium	Downtown Neighborhoods	0.42	5 12	5	2	Above Moderate	Vacant	Infill) Downtown (Non-Vacant Land	No	No
Vacant	0T 4771443	RS-5	Density Residential Single Family, Medium	Downtown Neighborhoods	0.23	5 12	5	1	Above Moderate	Vacant	Infill) Downtown (Non-Vacant Land	No	No
Vacant	1T	RS-5	Density	Downtown Neighborhoods	0.22	5 12	5	1	Above Moderate	Vacant	Infill)	No	No
Vacant	4771443 2T	RS-5	Residential Single Family, Medium Density	Downtown Neighborhoods	0.19	5 12	5	1	Above Moderate	Vacant	Downtown (Non-Vacant Land Infill)	No	No
Vacant	4771443 3T	RS-5	Residential Single Family, Medium Density	Downtown Neighborhoods	0.19	5 12	5	1	Above Moderate	Vacant	Downtown (Non-Vacant Land Infill)	No	No
	4781541		Residential Single Family, Medium								Downtown (Non-Vacant Land		
Vacant	4771421	RS-5	Density Residential Single Family, Medium	Downtown Neighborhoods	0.27	5 12			Above Moderate	Vacant	Infill) Downtown (Non-Vacant Land	No	No
Vacant	2T 4771421	RS-5	Density Residential Single Family, Medium	Downtown Neighborhoods	0.15	5 12	5	1	Above Moderate	Vacant	Infill) Downtown (Non-Vacant Land	No	No
Vacant	3T 4771421	RS-5	Density Residential Single Family, Medium	Downtown Neighborhoods	0.15	5 12	5	1	Above Moderate	Vacant	Infill) Downtown (Non-Vacant Land	No	No
Vacant	4T	RS-5	Density	Downtown Neighborhoods	0.15	5 12	5	1	Above Moderate	Vacant	Infill)	No	No
Vacant	4771421 5T	RS-5	Residential Single Family, Medium Density	Downtown Neighborhoods	0.15	5 12	5	1	Above Moderate	Vacant	Downtown (Non-Vacant Land Infill)	No	No
Vacant	4771421 6T	RS-5	Residential Single Family, Medium Density	Downtown Neighborhoods	0.15	5 12	5	1	Above Moderate	Vacant	Downtown (Non-Vacant Land Infill)	No	No
	4771421 7T		Residential Single Family, Medium								Downtown (Non-Vacant Land	No	
Vacant	4771421	RS-5	Density Residential Single Family, Medium	Downtown Neighborhoods	0.15	5 12			Above Moderate	Vacant	Infill) Downtown (Non-Vacant Land	No	No
Vacant	8T 4771421	RS-5	Density Residential Single Family, Medium	Downtown Neighborhoods	0.15	5 12	5	1	Above Moderate	Vacant	Infill) Downtown (Non-Vacant Land	No	No
Vacant	9T 4771422	RS-5	Density Residential Single Family, Medium	Downtown Neighborhoods	0.15	5 12	5	1	Above Moderate	Vacant	Infill) Downtown (Non-Vacant Land	No	No
Vacant	0T	RS-5	Density	Downtown Neighborhoods	0.15	5 12	5	1	Above Moderate	Vacant	Infill)	No	No
Vacant	4771422 6	RS-5	Residential Single Family, Medium Density	Downtown Neighborhoods	0.35	5 12	5		Above Moderate	Vacant	Downtown (Non-Vacant Land Infill)	No	No
	4781530		Residential Single Family, Medium								Downtown (Non-Vacant Land Infill)	No	
Vacant	4781533	RS-5	Density Residential Single Family, Medium	Downtown Neighborhoods	0.13	5 12		1	Above Moderate	Vacant	Downtown (Non-Vacant Land	No	No
Vacant	2 4781530	RS-5	Density Residential Single Family, Medium	Downtown Neighborhoods	0.30	5 12	5	1	Above Moderate	Vacant	Infill) Downtown (Non-Vacant Land	No	No
Vacant	1 4781522	RS-5	Density Residential Single Family, Medium	Downtown Neighborhoods	0.17	5 12	5	1	Above Moderate	Vacant	Infill)	No	No
Vacant	8	RS-5	Density	Downtown Neighborhoods	0.29	5 12	5	1	Above Moderate	Vacant	Downtown (Non-Vacant Land Infill)	No	No
Vacant	4781731 2	RS-5	Residential Single Family, Medium Density	Downtown Neighborhoods	0.14	5 12	5	1	Above Moderate	Vacant	Downtown (Non-Vacant Land Infill)	No	No
	4771410		Residential Single Family, Medium								Downtown (Non-Vacant Land Infill)	NI-	
Vacant	4771411	RS-5	Density Residential Single Family, Medium	Downtown Neighborhoods	0.19	5 12	5		Above Moderate	Vacant	Downtown (Non-Vacant Land	INO	No
Vacant	6 4781540	RS-5	Density Residential Single Family, Medium	Downtown Neighborhoods	0.19	5 12	5	1	Above Moderate	Vacant	Infill) Downtown (Non-Vacant Land	No	No
Vacant	9 4771420	RS-5	Density Residential Single Family, Medium	Downtown Neighborhoods	0.13	5 12	5	1	Above Moderate	Vacant	Infill) Downtown (Non-Vacant Land	No	No
Vacant	2T 4771420	RS-5	Density	Downtown Neighborhoods	0.13	5 12	5	1	Above Moderate	Vacant	Infill)	No	No
Vacant	3Т	RS-5	Residential Single Family, Medium Density	Downtown Neighborhoods	0.15	5 12	5	1	Above Moderate	Vacant	Downtown (Non-Vacant Land Infill)	No	No
Vacant	4771420 4T	RS-5	Residential Single Family, Medium Density	Downtown Neighborhoods	0.15	5 12	5	1	Above Moderate	Vacant	Downtown (Non-Vacant Land Infill)	No	No
	4771420 5T		Residential Single Family, Medium	Downtown Neighborhoods							Downtown (Non-Vacant Land Infill)	No	
Vacant	4771420	RS-5	Density Residential Single Family, Medium		0.15	5 12			Above Moderate	Vacant	Downtown (Non-Vacant Land	INO	No
Vacant	6T 4780834	RS-5	Density Residential Single Family, Medium	Downtown Neighborhoods	0.15	5 12	5	1	Above Moderate	Vacant	Infill) Downtown (Non-Vacant Land	No	No
Vacant	0 4771230	RS-5	Density Residential Single Family, Medium	Downtown Neighborhoods	0.23	5 12	5	1	Above Moderate	Vacant	Infill) Downtown (Non-Vacant Land	No	No
Vacant	6	RS-5	Density	Downtown Neighborhoods	0.19	5 12	5	1	Above Moderate	Vacant	Infill)	No	No
Vacant	4771231 3	RS-5	Residential Single Family, Medium Density	Downtown Neighborhoods	0.19	5 12	5	1	Above Moderate	Vacant	Downtown (Non-Vacant Land Infill)	No	No
	4771231		Residential Single Family, Medium		0.19					Vacant	Downtown (Non-Vacant Land Infill)	No	No
Vacant	4780930	RS-5	Density Residential Single Family, Medium	Downtown Neighborhoods		5 12			Above Moderate		Downtown (Non-Vacant Land	INO	
Vacant	5 4771211	RS-5	Density Residential Single Family, Medium	Downtown Neighborhoods	0.13	5 12	5	1	Above Moderate	Vacant	Infill) Downtown (Non-Vacant Land	No	No
Vacant	3T 4780951	RS-5	Density Residential Single Family, Medium	Downtown Neighborhoods	0.21	5 12	5	1	Above Moderate	Vacant	Infill) Downtown (Non-Vacant Land	No	No
Vacant	2	RS-5	Density	Downtown Neighborhoods	0.14	5 12	5	1	Above Moderate	Vacant	Infill)	No	No
Vacant	4780951 3	RS-5	Residential Single Family, Medium Density	Downtown Neighborhoods	0.14	5 12	5	1	Above Moderate	Vacant	Downtown (Non-Vacant Land Infill)	No	No
	4780832	RS-5	Residential Single Family, Medium Density	Downtown Neighborhoods	0.22	5 12	F		Above Moderate		Downtown (Non-Vacant Land Infill)	No	No
Vacant	4780721		Residential Single Family, Medium								Downtown (Non-Vacant Land		
Vacant	9 4671361	RS-5	Density Residential Single Family, Medium	Downtown Neighborhoods	0.19	5 12			Above Moderate		Infill) Downtown (Non-Vacant Land	NO	No
Vacant	1 4712650	RS-5	Density Residential Single Family, Medium	Downtown Neighborhoods	0.48	5 12	5	2	Above Moderate	Vacant	Infill) Downtown (Non-Vacant Land	No	No
Vacant	8	RS-5	Density	Downtown Neighborhoods	0.15	5 12	5	1	Above Moderate	Vacant	Infill)	No	No
Vacant	4712651 9	RS-5	Residential Single Family, Medium Density	Downtown Neighborhoods	0.21	5 12	5	1	Above Moderate	Vacant	Downtown (Non-Vacant Land Infill)	No	No
	4712652	RS-5	Residential Single Family, Medium Density	Downtown Neighborhoods	0.26	5 12			Above Moderate		Downtown (Non-Vacant Land Infill)	No	No
Vacant	4712530		Residential Single Family, Medium								Downtown (Non-Vacant Land		
Vacant	2 4712530	RS-5	Density Residential Single Family, Medium	Downtown Neighborhoods	0.40	5 12	5	2	Above Moderate	vacant	Infill) Downtown (Non-Vacant Land	No	No
Vacant	3 4712530	RS-5	Density Residential Single Family, Medium	Downtown Neighborhoods	0.20	5 12	5	1	Above Moderate	Vacant	Infill) Downtown (Non-Vacant Land	No	No
Vacant	4	RS-5	Density	Downtown Neighborhoods	0.20	5 12	5	1	Above Moderate	Vacant	Infill) Downtown (Non-Vacant Land	No	No
	4712530	i i	Residential Single Family, Medium	1		1	1		1			1	1

					TABLE B-	1 SITES IN	VENTORY (2013-	2023 RHNA)				
					Zonir							Environment	Infrastructur
Site Type	APN	Zone Code	Zoning	General Plan	Acre Min s Densi		Density Used for Capacity	Minimum Capacity	Affordability Level	Existing Use	Development Area	al Constraints	e Constraints
	4712530		Residential Single Family, Medium								Downtown (Non-Vacant Land		
Vacant	6 4712530	RS-5	Density Residential Single Family, Medium	Downtown Neighborhoods	0.20	5 12	5		Above Moderate	Vacant	Infill) Downtown (Non-Vacant Land	No	No
Vacant	7 4712530	RS-5	Density Residential Single Family, Medium	Downtown Neighborhoods	0.20	5 12	5		Above Moderate	Vacant	Infill) Downtown (Non-Vacant Land	No	No
Vacant	8	RS-5	Density	Downtown Neighborhoods	0.34	5 12	5		Above Moderate	Vacant	Infill)	No	No
Vacant	4672450 8T	RS-5	Residential Single Family, Medium Density	Downtown Neighborhoods	0.34	5 12	5		Above Moderate	Vacant	Downtown (Non-Vacant Land Infill)	No	No
Vacant	4672450 9T	RS-5	Residential Single Family, Medium Density	Downtown Neighborhoods	0.17	5 12	5		Above Moderate	Vacant	Downtown (Non-Vacant Land Infill)	No	No
	4672451 0T		Residential Single Family, Medium								Downtown (Non-Vacant Land		
Vacant	4672451	RS-5	Density Residential Single Family, Medium	Downtown Neighborhoods	0.34	5 12			2 Above Moderate	Vacant	Infill) Downtown (Non-Vacant Land	No	No
Vacant	1T 4672451	RS-5	Density Residential Single Family, Medium	Downtown Neighborhoods	0.17	5 12	5		Above Moderate	Vacant	Infill) Downtown (Non-Vacant Land	No	No
Vacant	2T 4672450	RS-5	Density Residential Single Family, Medium	Downtown Neighborhoods	0.17	5 12	5		Above Moderate	Vacant	Infill) Downtown (Non-Vacant Land	No	No
Vacant	6T	RS-5	Density	Downtown Neighborhoods	0.18	5 12	5		Above Moderate	Vacant	Infill)	No	No
Vacant	4671351 3	RS-5	Residential Single Family, Medium Density	Downtown Neighborhoods	0.54	5 12	5		Above Moderate	Vacant	Downtown (Non-Vacant Land Infill)	No	No
	4671330	RS-5	Residential Single Family, Medium Density	Downtown Neighborhoods	0.17	5 12	-		Above Moderate	Vacant	Downtown (Non-Vacant Land Infill)	No	No
Vacant	4671721		Residential Single Family, Medium				5				Downtown (Non-Vacant Land		
Vacant	0 4671721	RS-5	Density Residential Single Family, Medium	Downtown Neighborhoods	0.17	5 12			Above Moderate	Vacant	Infill) Downtown (Non-Vacant Land	No	No
Vacant	5 4671320	RS-5	Density Residential Single Family, Medium	Downtown Neighborhoods	0.13	5 12	5		Above Moderate	Vacant	Infill) Downtown (Non-Vacant Land	No	No
Vacant	2	RS-5	Density	Downtown Neighborhoods	0.16	5 12	5		Above Moderate	Vacant	Infill)	No	No
Vacant	4671320 3	RS-5	Residential Single Family, Medium Density	Downtown Neighborhoods	0.17	5 12	5		Above Moderate	Vacant	Downtown (Non-Vacant Land Infill)	No	No
Vacant	4671251 0	RS-5	Residential Single Family, Medium Density	Downtown Neighborhoods	0.22	5 12			Above Moderate	Vacant	Downtown (Non-Vacant Land Infill)	No	No
	4671721	RS-5	Residential Single Family, Medium	Downtown Neighborhoods	0.22	5 12			Above Moderate		Downtown (Non-Vacant Land	No	
Vacant	9 4711820	RS-5	Density Residential Single Family, Medium	Downtown Neighborhoods	0.26				Above Moderate	Vacant	Downtown (Non-Vacant Land	NO	No
Vacant	5 4652840	RS-5	Density Residential Single Family, Medium	Downtown Neighborhoods	0.15	5 12	5		Above Moderate	Vacant	Infill) Downtown (Non-Vacant Land	No	No
Vacant	9 4672361	RS-5	Density	Downtown Neighborhoods	0.17	5 12	5		Above Moderate	Vacant	Infill)	No	No
Vacant	3	RS-5	Residential Single Family, Medium Density	Downtown Neighborhoods	0.17	5 12	5		Above Moderate	Vacant	Downtown (Non-Vacant Land Infill)	No	No
Vacant	4672361 4	RS-5	Residential Single Family, Medium Density	Downtown Neighborhoods	0.26	5 12	5		Above Moderate	Vacant	Downtown (Non-Vacant Land Infill)	No	No
	4671660		Residential Single Family, Medium	× · · · ·							Downtown (Non-Vacant Land Infill)	N.	
Vacant	4672360	RS-5	Density Residential Single Family, Medium	Downtown Neighborhoods	0.17	5 12			Above Moderate	Vacant	Downtown (Non-Vacant Land	INO	No
Vacant	8 4671160	RS-5	Density Residential Single Family, Medium	Downtown Neighborhoods	0.17	5 12	5		Above Moderate	Vacant	Infill) Downtown (Non-Vacant Land	No	No
Vacant	5 4671160	RS-5	Density Residential Single Family, Medium	Downtown Neighborhoods	0.13	5 12	5		Above Moderate	Vacant	Infill) Downtown (Non-Vacant Land	No	No
Vacant	6 4671870	RS-5	Density Residential Single Family, Medium	Downtown Neighborhoods	0.13	5 12	5		Above Moderate	Vacant	Infill) Downtown (Non-Vacant Land	No	No
Vacant	7	RS-5	Density	Downtown Neighborhoods	0.17	5 12	5		Above Moderate	Vacant	Infill)	No	No
Vacant	4711030 6	RS-5	Residential Single Family, Medium Density	Downtown Neighborhoods	0.13	5 12	5		Above Moderate	Vacant	Downtown (Non-Vacant Land Infill)	No	No
Vacant	4671860 9T	RS-5	Residential Single Family, Medium Density	Downtown Neighborhoods	0.34	5 12			Above Moderate	Vacant	Downtown (Non-Vacant Land Infill)	No	No
	4671841		Residential Single Family, Medium								Downtown (Non-Vacant Land	INU	
Vacant	4 4671640	RS-5	Density Residential Single Family, Medium	Downtown Neighborhoods	0.17	5 12	5		Above Moderate	Vacant	Infill) Downtown (Non-Vacant Land	No	No
Vacant	2 4671640	RS-5	Density Residential Single Family, Medium	Downtown Neighborhoods	0.34	5 12	5	1	2 Above Moderate	Vacant	Infill) Downtown (Non-Vacant Land	No	No
Vacant	4	RS-5	Density	Downtown Neighborhoods	0.17	5 12	5		Above Moderate	Vacant	Infill)	No	No
Vacant	4671640 6	RS-5	Residential Single Family, Medium Density	Downtown Neighborhoods	0.17	5 12	5		Above Moderate	Vacant	Downtown (Non-Vacant Land Infill)	No	No
Vacant	4671150 1	RS-5	Residential Single Family, Medium Density	Downtown Neighborhoods	0.37	5 12			Above Moderate	Vacant	Downtown (Non-Vacant Land Infill)	No	No
	4671862		Residential Single Family, Medium	Downtown Neighborhoods	0.17	5 12			Above Moderate	Vacant	Downtown (Non-Vacant Land	No	No
Vacant	4652611	RS-5	Density Residential Single Family, Medium								Downtown (Non-Vacant Land	110	
Vacant	3 4671610	RS-5	Density Residential Single Family, Medium	Downtown Neighborhoods	0.17	5 12	5	· · · ·	Above Moderate	Vacant	Infill) Downtown (Non-Vacant Land	No	No
Vacant	1 4671560	RS-5	Density Residential Single Family, Medium	Downtown Neighborhoods	0.34	5 12	5		Above Moderate	Vacant	Infill) Downtown (Non-Vacant Land	No	No
Vacant	2	RS-5	Density	Downtown Neighborhoods	0.17	5 12	5		Above Moderate	Vacant	Infill)	No	No
Vacant	4671141 1	RS-5	Residential Single Family, Medium Density	Downtown Neighborhoods	0.30	5 12	5		Above Moderate	Vacant	Downtown (Non-Vacant Land Infill)	No	No
Vacant	4671141 2	RS-5	Residential Single Family, Medium Density	Downtown Neighborhoods	0.29	5 12			Above Moderate		Downtown (Non-Vacant Land Infill)	No	No
	4671141		Residential Single Family, Medium								Downtown (Non-Vacant Land	No	
Vacant	3 4671551	RS-5	Density Residential Single Family, Medium	Downtown Neighborhoods	0.28	5 12			Above Moderate		Infill) Downtown (Non-Vacant Land	No	No
Vacant	0 4671530	RS-5	Density Residential Single Family, Medium	Downtown Neighborhoods	0.17	5 12	5		Above Moderate	Vacant	Infill) Downtown (Non-Vacant Land	No	No
Vacant	1 4671530	RS-5	Density Residential Single Family, Medium	Downtown Neighborhoods	0.35	5 12	5		2 Above Moderate	Vacant	Infill) Downtown (Non-Vacant Land	No	No
Vacant	2	RS-5	Density	Downtown Neighborhoods	0.17	5 12	5		Above Moderate	Vacant	Infill)	No	No
Vacant	4671530 3	RS-5	Residential Single Family, Medium Density	Downtown Neighborhoods	0.17	5 12	5		Above Moderate		Downtown (Non-Vacant Land Infill)	No	No
	4671550 7T	RS-5	Residential Single Family, Medium Density	Downtown Neighborhoods	0.15	5 12			Above Moderate		Downtown (Non-Vacant Land	No	No
Vacant	4671551		Residential Single Family, Medium								Downtown (Non-Vacant Land		
Vacant	6 4702540	RS-5	Density Residential Single Family, Medium	Downtown Neighborhoods	0.26	5 12	5	-	Above Moderate	Vacant	Infill) Downtown (Non-Vacant Land	No	No
Vacant	3	RS-5	Density	Downtown Neighborhoods	0.17	5 12	5	; ·	Above Moderate	Vacant	Infill)	No	No

					TABLE B-1	SITES IN	VENTORY (2013-	2023 RHNA)				
					Zoning	Zoning						Environment	Infrastructur
04- T	4.5%	Zone	7		Acre Min.	Max.	Density Used for	Minimum	Affordability	Fui-time Her	Development Area	al	e
Site Type	APN 4671521	Code	Zoning Residential Single Family, Medium	General Plan	s Density		Capacity	Capacity	Level	Existing Use	Development Area Downtown (Non-Vacant Land	Constraints	Constraints
Vacant	1 4671060	RS-5	Density Residential Single Family, Medium	Downtown Neighborhoods	0.17	5 12	5		Above Moderate	Vacant	Infill) Downtown (Non-Vacant Land	No	No
Vacant	1 4702721	RS-5	Density Residential Single Family, Medium	Downtown Neighborhoods	0.32	5 12	5	2	Above Moderate	Vacant	Infill) Downtown (Non-Vacant Land	No	No
Vacant	5	RS-5	Density	Downtown Neighborhoods	0.14	5 12	5		Above Moderate	Vacant	Infill)	No	No
Vacant	4671541 4	RS-5	Residential Single Family, Medium Density	Downtown Neighborhoods	0.13	5 12	5		Above Moderate	Vacant	Downtown (Non-Vacant Land Infill)	No	No
Vacant	4671541 5T	RS-5	Residential Single Family, Medium Density	Downtown Neighborhoods	0.13	5 12			Above Moderate		Downtown (Non-Vacant Land Infill)	No	No
	4671540		Residential Single Family, Medium								Downtown (Non-Vacant Land		
Vacant	4671541	RS-5	Density Residential Single Family, Medium	Downtown Neighborhoods	0.22	5 12			Above Moderate	Vacant	Infill) Downtown (Non-Vacant Land	No	No
Vacant	8 4652510	RS-5	Density Residential Single Family, Medium	Downtown Neighborhoods	0.17	5 12	5		Above Moderate	Vacant	Infill) Downtown (Non-Vacant Land	No	No
Vacant	5 4702022	RS-5	Density Residential Single Family, Medium	Downtown Neighborhoods	0.16	5 12	5		Above Moderate	Vacant	Infill) Downtown (Non-Vacant Land	No	No
Vacant	9	RS-5	Density	Downtown Neighborhoods	0.13	5 12	5		Above Moderate	Vacant	Infill)	No	No
Vacant	4652151 6	RS-5	Residential Single Family, Medium Density	Downtown Neighborhoods	0.16	5 12	5		Above Moderate	Vacant	Downtown (Non-Vacant Land Infill)	No	No
	4651760		Residential Single Family, Medium				-				Downtown (Non-Vacant Land	N.	
Vacant	1 4652160	RS-5	Density Residential Single Family, Medium	Downtown Neighborhoods	0.17	5 12	5		Above Moderate		Infill) Downtown (Non-Vacant Land		No
Vacant	4 4652150	RS-5	Density Residential Single Family, Medium	Downtown Neighborhoods	0.16	5 12			Above Moderate	Vacant	Infill) Downtown (Non-Vacant Land	No	No
Vacant	3 4651750	RS-5	Density Residential Single Family, Medium	Downtown Neighborhoods	0.16	5 12	5		Above Moderate	Vacant	Infill) Downtown (Non-Vacant Land	No	No
Vacant	2	RS-5	Density	Downtown Neighborhoods	0.17	5 12	5		Above Moderate	Vacant	Infill)	No	No
Vacant	4651750 3	RS-5	Residential Single Family, Medium Density	Downtown Neighborhoods	0.17	5 12	5		Above Moderate	Vacant	Downtown (Non-Vacant Land Infill)	No	No
Vacant	4701313	RS-5	Residential Single Family, Medium Density	Downtown Neighborhoods	0.30	5 12			2 Above Moderate	Vacant	Downtown (Non-Vacant Land Infill)	No	No
	4652130		Residential Single Family, Medium								Downtown (Non-Vacant Land		
Vacant	4651721	RS-5	Density Residential Single Family, Medium	Downtown Neighborhoods	0.24	5 12	5		Above Moderate	Vacant	Infill) Downtown (Non-Vacant Land	No	No
Vacant	1 4651721	RS-5	Density Residential Single Family, Medium	Downtown Neighborhoods	0.17	5 12	5		Above Moderate	Vacant	Infill) Downtown (Non-Vacant Land	No	No
Vacant	2	RS-5	Density	Downtown Neighborhoods	0.17	5 12	5		Above Moderate	Vacant	Infill)	No	No
Vacant	4651721 3	RS-5	Residential Single Family, Medium Density	Downtown Neighborhoods	0.17	5 12	5		Above Moderate	Vacant	Downtown (Non-Vacant Land Infill)	No	No
Vacant	4651721	RS-5	Residential Single Family, Medium Density	Downtown Neighborhoods	0.35	5 12	5		Above Moderate	Vacant	Downtown (Non-Vacant Land Infill)	No	No
	4651741		Residential Single Family, Medium	× · · · ·							Downtown (Non-Vacant Land		
Vacant	4641220	RS-5	Density Residential Single Family, Medium	Downtown Neighborhoods	0.13	5 12	5		Above Moderate	Vacant	Infill) Downtown (Non-Vacant Land	NO	No
Vacant	7 4651740	RS-5	Density Residential Single Family, Medium	Downtown Neighborhoods	0.36	5 12	5	2	2 Above Moderate	Vacant	Infill) Downtown (Non-Vacant Land	No	No
Vacant	1 4651740	RS-5	Density Residential Single Family, Medium	Downtown Neighborhoods	0.17	5 12	5		Above Moderate	Vacant	Infill) Downtown (Non-Vacant Land	No	No
Vacant	2	RS-5	Density	Downtown Neighborhoods	0.17	5 12	5		Above Moderate	Vacant	Infill)	No	No
Vacant	4651742 1T	RS-5	Residential Single Family, Medium Density	Downtown Neighborhoods	0.13	5 12	5		Above Moderate	Vacant	Downtown (Non-Vacant Land Infill)	No	No
Vacant	4651742 2T	RS-5	Residential Single Family, Medium Density	Downtown Neighborhoods	0.13	5 12	5		Above Moderate	Vacant	Downtown (Non-Vacant Land Infill)	No	No
	4651951		Residential Single Family, Medium								Downtown (Non-Vacant Land	110	
Vacant	4651951	RS-5	Density Residential Single Family, Medium	Downtown Neighborhoods	0.16	5 12			Above Moderate	Vacant	Infill) Downtown (Non-Vacant Land	NO	No
Vacant	6 4651711	RS-5	Density Residential Single Family, Medium	Downtown Neighborhoods	0.16	5 12	5		Above Moderate	Vacant	Infill) Downtown (Non-Vacant Land	No	No
Vacant	3 4651711	RS-5	Density Residential Single Family, Medium	Downtown Neighborhoods	0.17	5 12	5		Above Moderate	Vacant	Infill) Downtown (Non-Vacant Land	No	No
Vacant	4	RS-5	Density	Downtown Neighborhoods	0.26	5 12	5		Above Moderate	Vacant	Infill)	No	No
Vacant	4651711 5	RS-5	Residential Single Family, Medium Density	Downtown Neighborhoods	0.17	5 12	5		Above Moderate	Vacant	Downtown (Non-Vacant Land Infill)	No	No
Vacant	4651710	RS-5	Residential Single Family, Medium Density	Downtown Neighborhoods	0.13	5 12			Above Moderate		Downtown (Non-Vacant Land Infill)	No	No
	4651651		Residential Single Family, Medium								Downtown (Non-Vacant Land		
Vacant	8 4651921	RS-5	Density Residential Single Family, Medium	Downtown Neighborhoods	0.26	5 12			Above Moderate	Vacant	Infill) Downtown (Non-Vacant Land	No	No
Vacant	1 4651930	RS-5	Density Residential Single Family, Medium	Downtown Neighborhoods	0.16	5 12	5		Above Moderate	Vacant	Infill) Downtown (Non-Vacant Land	No	No
Vacant	3 4641131	RS-5	Density Residential Single Family, Medium	Downtown Neighborhoods	0.13	5 12	5		Above Moderate	Vacant	Infill) Downtown (Non-Vacant Land	No	No
Vacant	0	RS-5	Density	Downtown Neighborhoods	0.37	5 12	5		Above Moderate	Vacant	Infill)	No	No
Vacant	4641131 1	RS-5	Residential Single Family, Medium Density	Downtown Neighborhoods	0.67	5 12	5	:	Above Moderate	Vacant	Downtown (Non-Vacant Land Infill)	No	No
	4641131		Residential Single Family, Medium	Downtown Neighborhoods	0.67	5 12			Above Moderate		Downtown (Non-Vacant Land Infill)	No	No
Vacant	4641131	RS-5	Density Residential Single Family, Medium								Downtown (Non-Vacant Land		
Vacant	3T 4641131	RS-5	Density Residential Single Family, Medium	Downtown Neighborhoods	0.14	5 12	5		Above Moderate	Vacant	Infill) Downtown (Non-Vacant Land	No	No
Vacant	4 4641131	RS-5	Density Residential Single Family, Medium	Downtown Neighborhoods	0.25	5 12	5		Above Moderate	Vacant	Infill) Downtown (Non-Vacant Land	No	No
Vacant	8	RS-5	Density	Downtown Neighborhoods	0.54	5 12	5	:	Above Moderate	Vacant	Infill)	No	No
Vacant	4701240 7T	RS-5	Residential Single Family, Medium Density	Downtown Neighborhoods	0.46	5 12	5	2	2 Above Moderate	Vacant	Downtown (Non-Vacant Land Infill)	No	No
Vacant	4701240 9T	RS-5	Residential Single Family, Medium Density	Downtown Neighborhoods	0.35	5 12			2 Above Moderate		Downtown (Non-Vacant Land Infill)	No	No
	4701330		Residential Single Family, Medium								Downtown (Non-Vacant Land		
Vacant	1T 4701330	RS-5	Density Residential Single Family, Medium	Downtown Neighborhoods		5 12			B Above Moderate		Infill) Downtown (Non-Vacant Land	No	No
Vacant	9 4700510	RS-5	Density Residential Single Family, Medium	Downtown Neighborhoods	0.18	5 12	5	-	Above Moderate	Vacant	Infill) Downtown (Non-Vacant Land	No	No
Vacant	5	RS-5	Density	Downtown Neighborhoods	0.23	5 12	5		Above Moderate	Vacant	Infill)	No	No

					TABLE B-1	SITES IN	VENTORY (2013-	2023 RHNA)				
					Zoning							Environment	Infrastructur
04- T		Zone	7		Acre Min.	Max.	Density Used for	Minimum	Affordability	Evisting U.S.	Development Area	al	e
Site Type	APN 4700511	Code	Zoning Residential Single Family, Medium	General Plan	s Densit		Capacity	Capacity	Level	Existing Use	Development Area Downtown (Non-Vacant Land	Constraints	Constraints
Vacant	5 4681311	RS-5	Density Residential Single Family, Medium	Downtown Neighborhoods	0.21	5 12	5		Above Moderate	Vacant	Infill) Downtown (Non-Vacant Land	No	No
Vacant	6 4700730	RS-5	Density Residential Single Family, Medium	Downtown Neighborhoods	0.16	5 12	5		Above Moderate	Vacant	Infill) Downtown (Non-Vacant Land	No	No
Vacant	6	RS-5	Density	Downtown Neighborhoods	0.16	5 12	5		Above Moderate	Vacant	Infill)	No	No
Vacant	4701530 6T	RS-5	Residential Single Family, Medium Density	Downtown Neighborhoods	0.16	5 12	5		Above Moderate	Vacant	Downtown (Non-Vacant Land Infill)	No	No
Vacant	4701530 7T	RS-5	Residential Single Family, Medium Density	Downtown Neighborhoods	0.40	5 12			2 Above Moderate		Downtown (Non-Vacant Land Infill)	No	No
	4701530		Residential Single Family, Medium								Downtown (Non-Vacant Land		
Vacant	4700710	RS-5	Density Residential Single Family, Medium	Downtown Neighborhoods	0.16	5 12			Above Moderate	Vacant	Infill) Downtown (Non-Vacant Land	No	No
Vacant	9 4651861	RS-5	Density Residential Single Family, Medium	Downtown Neighborhoods	0.24	5 12	5		Above Moderate	Vacant	Infill) Downtown (Non-Vacant Land	No	No
Vacant	2 4651250	RS-5	Density Residential Single Family, Medium	Downtown Neighborhoods	0.16	5 12	5		Above Moderate	Vacant	Infill) Downtown (Non-Vacant Land	No	No
Vacant	3	RS-5	Density	Downtown Neighborhoods	0.17	5 12	5		Above Moderate	Vacant	Infill)	No	No
Vacant	4681400 7	RS-5	Residential Single Family, Medium Density	Downtown Neighborhoods	0.15	5 12	5		Above Moderate	Vacant	Downtown (Non-Vacant Land Infill)	No	No
Vacant	4681400	RS-5	Residential Single Family, Medium Density	Downtown Neighborhoods	0.30	5 12	5		Above Moderate	Vacant	Downtown (Non-Vacant Land Infill)	No	No
	4681401		Residential Single Family, Medium				-				Downtown (Non-Vacant Land		
Vacant	0 4651611	RS-5	Density Residential Single Family, Medium	Downtown Neighborhoods	0.15	5 12			Above Moderate	Vacant	Infill) Downtown (Non-Vacant Land	No	No
Vacant	2 4651630	RS-5	Density Residential Single Family, Medium	Downtown Neighborhoods	0.17	5 12	5		Above Moderate	Vacant	Infill) Downtown (Non-Vacant Land	No	No
Vacant	2T	RS-5	Density	Downtown Neighborhoods	0.24	5 12	5		Above Moderate	Vacant	Infill)	No	No
Vacant	4641110 7	RS-5	Residential Single Family, Medium Density	Downtown Neighborhoods	0.18	5 12	5		Above Moderate	Vacant	Downtown (Non-Vacant Land Infill)	No	No
Vacant	4651860 4	RS-5	Residential Single Family, Medium Density	Downtown Neighborhoods	0.15	5 12			Above Moderate	Vacant	Downtown (Non-Vacant Land Infill)	No	No
Vacant	4651860	RS-5	Residential Single Family, Medium Density	Downtown Neighborhoods	0.23	5 12			Above Moderate	Vacant	Downtown (Non-Vacant Land	No	No
vacant	4651841	K2-2	Residential Single Family, Medium	ě –							Downtown (Non-Vacant Land	INO	INO
Vacant	5 4651610	RS-5	Density Residential Single Family, Medium	Downtown Neighborhoods	0.23	5 12	5		Above Moderate	Vacant	Infill) Downtown (Non-Vacant Land	No	No
Vacant	7 4651831	RS-5	Density Residential Single Family, Medium	Downtown Neighborhoods	0.17	5 12	5		Above Moderate	Vacant	Infill) Downtown (Non-Vacant Land	No	No
Vacant	2	RS-5	Density	Downtown Neighborhoods	0.13	5 12	5		Above Moderate	Vacant	Infill)	No	No
Vacant	4651810 8	RS-5	Residential Single Family, Medium Density	Downtown Neighborhoods	0.17	5 12	5		Above Moderate	Vacant	Downtown (Non-Vacant Land Infill)	No	No
Vacant	4651810	RS-5	Residential Single Family, Medium Density	Downtown Neighborhoods	0.17	5 12	5		Above Moderate	Vacant	Downtown (Non-Vacant Land Infill)	No	No
	4651811		Residential Single Family, Medium				5				Downtown (Non-Vacant Land		
Vacant	4651251	RS-5	Density Residential Single Family, Medium	Downtown Neighborhoods	0.17	5 12			Above Moderate	Vacant	Infill) Downtown (Non-Vacant Land	No	No
Vacant	6 4651251	RS-5	Density Residential Single Family, Medium	Downtown Neighborhoods	0.17	5 12	5		Above Moderate	Vacant	Infill) Downtown (Non-Vacant Land	No	No
Vacant	7 4651251	RS-5	Density Residential Single Family, Medium	Downtown Neighborhoods	0.17	5 12	5		Above Moderate	Vacant	Infill) Downtown (Non-Vacant Land	No	No
Vacant	1	RS-5	Density	Downtown Neighborhoods	0.37	5 12	5	2	Above Moderate	Vacant	Infill)	No	No
Vacant	4651251 2	RS-5	Residential Single Family, Medium Density	Downtown Neighborhoods	0.53	5 12	5	3	Above Moderate	Vacant	Downtown (Non-Vacant Land Infill)	No	No
Vacant	4651820	RS-5	Residential Single Family, Medium Density	Downtown Neighborhoods	0.17	5 12			Above Moderate	Vacant	Downtown (Non-Vacant Land Infill)	No	No
	4651810		Residential Single Family, Medium	ě –							Downtown (Non-Vacant Land		
Vacant	3 4612811	RS-5	Density Residential Single Family, Medium	Downtown Neighborhoods	0.17	5 12	5		Above Moderate	Vacant	Infill) Downtown (Non-Vacant Land	No	No
Vacant	4 4582201	RS-5	Density Residential Single Family, Medium	Downtown Neighborhoods	0.15	5 12	5		Above Moderate	Vacant	Infill) Downtown (Non-Vacant Land	No	No
Vacant	1 4582201	RS-5	Density Residential Single Family, Medium	Downtown Neighborhoods	1.38	5 12	5	-	Above Moderate	Vacant	Infill)	No	No
Vacant	2	RS-5	Density	Downtown Neighborhoods	1.38	5 12	5	-	Above Moderate	Vacant	Downtown (Non-Vacant Land Infill)	No	No
Vacant	4582202 5	RS-5	Residential Single Family, Medium Density	Downtown Neighborhoods	0.87	5 12	5	4	Above Moderate	Vacant	Downtown (Non-Vacant Land Infill)	No	No
Vacant	4582202	RS-5	Residential Single Family, Medium Density	Downtown Neighborhoods	0.43	5 12			2 Above Moderate	Vacant	Downtown (Non-Vacant Land Infill)	No	No
	4582203		Residential Single Family, Medium								Downtown (Non-Vacant Land	110	
Vacant	0 4612341	RS-5	Density Residential Single Family, Medium	Downtown Neighborhoods	0.44	5 12	5		2 Above Moderate	Vacant	Infill) Downtown (Non-Vacant Land	No	No
Vacant	3 4612330	RS-5	Density Residential Single Family, Medium	Downtown Neighborhoods	0.23	5 12	5		Above Moderate	Vacant	Infill) Downtown (Non-Vacant Land	No	No
Vacant	3	RS-5	Density	Downtown Neighborhoods	0.42	5 12	5	2	2 Above Moderate	Vacant	Infill)	No	No
Vacant	4613031 3	RS-5	Residential Single Family, Medium Density	Downtown Neighborhoods	0.19	5 12	5		Above Moderate	Vacant	Downtown (Non-Vacant Land Infill)	No	No
Vacant	4613031 4	RS-5	Residential Single Family, Medium Density	Downtown Neighborhoods	0.16	5 12			Above Moderate		Downtown (Non-Vacant Land Infill)	No	No
	4613031		Residential Single Family, Medium								Downtown (Non-Vacant Land	No	
Vacant	4613031	RS-5	Density Residential Single Family, Medium	Downtown Neighborhoods	0.23	5 12			Above Moderate		Infill) Downtown (Non-Vacant Land	No	No
Vacant	9 4613032	RS-5	Density Residential Single Family, Medium	Downtown Neighborhoods	0.21	5 12	5		Above Moderate	Vacant	Infill) Downtown (Non-Vacant Land	No	No
Vacant	0 4582121	RS-5	Density Residential Single Family, Medium	Downtown Neighborhoods	0.21	5 12	5		Above Moderate	Vacant	Infill) Downtown (Non-Vacant Land	No	No
Vacant	1	RS-5	Density	Downtown Neighborhoods	0.22	5 12	5		Above Moderate	Vacant	Infill)	No	No
Vacant	4582121 7	RS-5	Residential Single Family, Medium Density	Downtown Neighborhoods	0.30	5 12	5		2 Above Moderate		Downtown (Non-Vacant Land Infill)	No	No
	4582121		Residential Single Family, Medium			5 12					Downtown (Non-Vacant Land Infill)	No	
Vacant	8 4582122	RS-5	Density Residential Single Family, Medium	Downtown Neighborhoods					Above Moderate		Downtown (Non-Vacant Land	ONI	No
Vacant	0 4582122	RS-5	Density Residential Single Family, Medium	Downtown Neighborhoods	0.38	5 12	5	2	2 Above Moderate	Vacant	Infill) Downtown (Non-Vacant Land	No	No
Vacant	1	RS-5	Density	Downtown Neighborhoods	0.25	5 12	5		Above Moderate	Vacant	Infill)	No	No

					TABLE B-1	SITES IN	VENTORY (2013-	2023 RHNA)				
					Zonin	g Zoning						Environment	Infrastructur
Site Type	APN	Zone Code	Zoning	General Plan	Acre Min. s Densi	Max. by Density	Density Used for Capacity	Minimum Capacity	Affordability Level	Existing Use	Development Area	al Constraints	e Constraints
	4582122		Residential Single Family, Medium								Downtown (Non-Vacant Land		
Vacant	2 4582122	RS-5	Density Residential Single Family, Medium	Downtown Neighborhoods	0.49	5 12	5	2	2 Above Moderate	Vacant	Infill) Downtown (Non-Vacant Land	No	No
Vacant	5 4582122	RS-5	Density Residential Single Family, Medium	Downtown Neighborhoods	0.47	5 12	5	2	2 Above Moderate	Vacant	Infill) Downtown (Non-Vacant Land	No	No
Vacant	6 4582122	RS-5	Density	Downtown Neighborhoods	0.19	5 12	5		Above Moderate	Vacant	Infill)	No	No
Vacant	7	RS-5	Residential Single Family, Medium Density	Downtown Neighborhoods	0.42	5 12	5	2	Above Moderate	Vacant	Downtown (Non-Vacant Land Infill)	No	No
Vacant	4582122 9	RS-5	Residential Single Family, Medium Density	Downtown Neighborhoods	0.57	5 12	5	2	Above Moderate	Vacant	Downtown (Non-Vacant Land Infill)	No	No
	4582123		Residential Single Family, Medium								Downtown (Non-Vacant Land		
Vacant	4582123	RS-5	Density Residential Single Family, Medium	Downtown Neighborhoods	0.30	5 12			Above Moderate	Vacant	Infill) Downtown (Non-Vacant Land	No	No
Vacant	3 4582123	RS-5	Density Residential Single Family, Medium	Downtown Neighborhoods	1.14	5 12	5	6	Above Moderate	Vacant	Infill) Downtown (Non-Vacant Land	No	No
Vacant	8 4612241	RS-5	Density Residential Single Family, Medium	Downtown Neighborhoods	0.25	5 12	5		Above Moderate	Vacant	Infill) Downtown (Non-Vacant Land	No	No
Vacant	0	RS-5	Density	Downtown Neighborhoods	0.16	5 12	5		Above Moderate	Vacant	Infill)	No	No
Vacant	4612213 6	RS-5	Residential Single Family, Medium Density	Downtown Neighborhoods	0.19	5 12	5		Above Moderate	Vacant	Downtown (Non-Vacant Land Infill)	No	No
	4651070	RS-5	Residential Single Family, Medium Density	Downtown Neighborhoods	0.25	5 12	-		Above Moderate	Vacant	Downtown (Non-Vacant Land Infill)	No	No
Vacant	4651060		Residential Single Family, Medium			-	5				Downtown (Non-Vacant Land	INU	
Vacant	5 4651060	RS-5	Density Residential Single Family, Medium	Downtown Neighborhoods	0.34	5 12			2 Above Moderate	Vacant	Infill) Downtown (Non-Vacant Land	No	No
Vacant	7 4582115	RS-5	Density Residential Single Family, Medium	Downtown Neighborhoods	0.30	5 12	5		Above Moderate	Vacant	Infill) Downtown (Non-Vacant Land	No	No
Vacant	6	RS-5	Density	Downtown Neighborhoods	0.17	5 12	5		Above Moderate	Vacant	Infill)	No	No
Vacant	4582115 8	RS-5	Residential Single Family, Medium Density	Downtown Neighborhoods	0.14	5 12	5		Above Moderate	Vacant	Downtown (Non-Vacant Land Infill)	No	No
Vacant	4582116 8	RS-5	Residential Single Family, Medium Density	Downtown Neighborhoods	0.13	5 12			Above Moderate	Vacant	Downtown (Non-Vacant Land Infill)	No	No
	4582117		Residential Single Family, Medium								Downtown (Non-Vacant Land		
Vacant	3 4610742	RS-5	Density Residential Single Family, Medium	Downtown Neighborhoods	0.19	5 12	5		Above Moderate	Vacant	Infill) Downtown (Non-Vacant Land	No	No
Vacant	9 4602611	RS-5	Density Residential Single Family, Medium	Downtown Neighborhoods	0.17	5 12	5		Above Moderate	Vacant	Infill) Downtown (Non-Vacant Land	No	No
Vacant	6	RS-5	Density	Downtown Neighborhoods	0.14	5 12	5		Above Moderate	Vacant	Infill)	No	No
Vacant	4602820 2	RS-5	Residential Single Family, Medium Density	Downtown Neighborhoods	0.14	5 12	5		Above Moderate	Vacant	Downtown (Non-Vacant Land Infill)	No	No
Vacant	4593330	RS-5	Residential Single Family, Medium Density	Downtown Neighborhoods	0.26	5 12	5		Above Moderate	Vacant	Downtown (Non-Vacant Land Infill)	No	No
	4593332		Residential Single Family, Medium								Downtown (Non-Vacant Land		
Vacant	1T 4601841	RS-5	Density Residential Single Family, Medium	Downtown Neighborhoods	0.24	5 12	5		Above Moderate	Vacant	Infill) Downtown (Non-Vacant Land	NO	No
Vacant	9 4592840	RS-5	Density Residential Single Family, Medium	Downtown Neighborhoods	0.14	5 12	5		Above Moderate	Vacant	Infill) Downtown (Non-Vacant Land	No	No
Vacant	7 4592842	RS-5	Density Residential Single Family, Medium	Downtown Neighborhoods	0.13	5 12	5		Above Moderate	Vacant	Infill) Downtown (Non-Vacant Land	No	No
Vacant	6	RS-5	Density	Downtown Neighborhoods	0.37	5 12	5	2	Above Moderate	Vacant	Infill)	No	No
Vacant	4592842 7	RS-5	Residential Single Family, Medium Density	Downtown Neighborhoods	0.13	5 12	5		Above Moderate	Vacant	Downtown (Non-Vacant Land Infill)	No	No
Vacant	4593112	RS-5	Residential Single Family, Medium Density	Downtown Neighborhoods	0.19	5 12	5		Above Moderate	Vacant	Downtown (Non-Vacant Land Infill)	No	No
	4593031		Residential Single Family, Medium								Downtown (Non-Vacant Land		
Vacant	0 4593032	RS-5	Density Residential Single Family, Medium	Downtown Neighborhoods	0.20	5 12			Above Moderate	Vacant	Infill) Downtown (Non-Vacant Land	No	No
Vacant	8 4593032	RS-5	Density Residential Single Family, Medium	Downtown Neighborhoods	0.39	5 12	5	2	2 Above Moderate	Vacant	Infill) Downtown (Non-Vacant Land	No	No
Vacant	9	RS-5	Density	Downtown Neighborhoods	0.29	5 12	5		Above Moderate	Vacant	Infill)	No	No
Vacant	4593033 0	RS-5	Residential Single Family, Medium Density	Downtown Neighborhoods	0.24	5 12	5		Above Moderate	Vacant	Downtown (Non-Vacant Land Infill)	No	No
Vacant	4593023 6	RS-5	Residential Single Family, Medium Density	Downtown Neighborhoods	0.24	5 12	5		Above Moderate	Vacant	Downtown (Non-Vacant Land Infill)	No	No
	4593012		Residential Single Family, Medium								Downtown (Non-Vacant Land	No	
Vacant	4592921	RS-5	Density Residential Single Family, Medium	Downtown Neighborhoods	0.14	5 12			Above Moderate		Infill) Downtown (Non-Vacant Land	No	No
Vacant	9 4592820	RS-5	Density Residential Single Family, Medium	Downtown Neighborhoods	0.29	5 12	5		Above Moderate	Vacant	Infill) Downtown (Non-Vacant Land	No	No
Vacant	4 4592741	RS-5	Density Residential Single Family, Medium	Downtown Neighborhoods	0.17	5 12	5		Above Moderate	Vacant	Infill) Downtown (Non-Vacant Land	No	No
Vacant	4	RS-5	Density	Downtown Neighborhoods	0.16	5 12	5		Above Moderate	Vacant	Infill)	No	No
Vacant	4592721 4	RS-5	Residential Single Family, Medium Density	Downtown Neighborhoods	0.13	5 12	5		Above Moderate	Vacant	Downtown (Non-Vacant Land Infill)	No	No
Vacant	4592540 3	RS-5	Residential Single Family, Medium Density	Downtown Neighborhoods	0.13	5 12	F		Above Moderate		Downtown (Non-Vacant Land Infill)	No	No
	4592540		Residential Single Family, Medium								Downtown (Non-Vacant Land		
Vacant	4 4592540	RS-5	Density Residential Single Family, Medium	Downtown Neighborhoods	0.13	5 12			Above Moderate		Infill) Downtown (Non-Vacant Land	INO	No
Vacant	5 4592530	RS-5	Density Residential Single Family, Medium	Downtown Neighborhoods	0.13	5 12	5		Above Moderate	Vacant	Infill) Downtown (Non-Vacant Land	No	No
Vacant	6	RS-5	Density Residential Single Family, Medium	Downtown Neighborhoods	0.18	5 12	5		Above Moderate	Vacant	Infill) Downtown (Non-Vacant Land	No	No
Vacant	4592531 0	RS-5	Density	Downtown Neighborhoods	0.18	5 12	5		Above Moderate	Vacant	Infill)	No	No
Vacant	4592531 1	RS-5	Residential Single Family, Medium Density	Downtown Neighborhoods	0.18	5 12	5		Above Moderate		Downtown (Non-Vacant Land Infill)	No	No
	4592531		Residential Single Family, Medium								Downtown (Non-Vacant Land		
Vacant	4592531	RS-5	Density Residential Single Family, Medium	Downtown Neighborhoods	0.17	5 12			Above Moderate		Infill) Downtown (Non-Vacant Land	No	No
Vacant	8 4592521	RS-5	Density Residential Single Family, Medium	Downtown Neighborhoods	0.17	5 12	5		Above Moderate	Vacant	Infill) Downtown (Non-Vacant Land	No	No
Vacant	4 4593221	RS-5	Density Residential Single Family, Medium	Downtown Neighborhoods	0.15	5 12	5		Above Moderate	Vacant	Infill) Downtown (Non-Vacant Land	No	No
Vacant	4593221	RS-5	Density	Downtown Neighborhoods	0.18	5 12	5		Above Moderate	Vacant	Infill)	No	No

					TABLE B-1	SITES IN	VENTORY (2013-2	2023 RHNA)				
					Zoning	Zoning						Environment	Infrastructur
04- T	4.5%	Zone	7		Acre Min.	Max.	Density Used for	Minimum	Affordability	Evisting Has	Development Area	al	e
Site Type	APN 4593221	Code	Zoning Residential Single Family, Medium	General Plan	s Density	Density	Capacity	Capacity	Level	Existing Use	Development Area Downtown (Non-Vacant Land	Constraints	Constraints
Vacant	8 4593210	RS-5	Density Residential Single Family, Medium	Downtown Neighborhoods	0.20	5 12	5	1	Above Moderate	Vacant	Infill) Downtown (Non-Vacant Land	No	No
Vacant	3 4593140	RS-5	Density Residential Single Family, Medium	Downtown Neighborhoods	0.27	5 12	5	1	Above Moderate	Vacant	Infill) Downtown (Non-Vacant Land	No	No
Vacant	1	RS-5	Density	Downtown Neighborhoods	0.14	5 12	5	1	Above Moderate	Vacant	Infill)	No	No
Vacant	4593211 3	RS-5	Residential Single Family, Medium Density	Downtown Neighborhoods	0.15	5 12	5	1	Above Moderate	Vacant	Downtown (Non-Vacant Land Infill)	No	No
Vacant	4592212 2S	RS-5	Residential Single Family, Medium Density	Downtown Neighborhoods	0.16	5 12	5		Above Moderate		Downtown (Non-Vacant Land Infill)	No	No
	4581441		Residential Single Family, Medium				5				Downtown (Non-Vacant Land		
Vacant	5 4601010	RS-5	Density Residential Single Family, Medium	Downtown Neighborhoods	0.28	5 12	5		Above Moderate	Vacant	Infill) Downtown (Non-Vacant Land	No	No
Vacant	3 4601010	RS-5	Density Residential Single Family, Medium	Downtown Neighborhoods	0.18	5 12	5	1	Above Moderate	Vacant	Infill) Downtown (Non-Vacant Land	No	No
Vacant	4 4591710	RS-5	Density Residential Single Family, Medium	Downtown Neighborhoods	0.21	5 12	5	1	Above Moderate	Vacant	Infill) Downtown (Non-Vacant Land	No	No
Vacant	5	RS-5	Density	Downtown Neighborhoods	0.14	5 12	5	1	Above Moderate	Vacant	Infill)	No	No
Vacant	4591640 1U	RS-5	Residential Single Family, Medium Density	Downtown Neighborhoods	1.72	5 12	5	g	Above Moderate	Vacant	Downtown (Non-Vacant Land Infill)	No	No
	4591630		Residential Single Family, Medium			5 12	-		Above Moderate		Downtown (Non-Vacant Land	N -	
Vacant	4591620	RS-5	Density Residential Single Family, Medium	Downtown Neighborhoods	0.14		5			Vacant	Infill) Downtown (Non-Vacant Land	INO	No
Vacant	8 4581440	RS-5	Density Residential Single Family, Medium	Downtown Neighborhoods	0.13	5 12	5	1	Above Moderate	Vacant	Infill) Downtown (Non-Vacant Land	No	No
Vacant	4 4581610	RS-5	Density Residential Single Family, Medium	Downtown Neighborhoods	0.15	5 12	5	1	Above Moderate	Vacant	Infill) Downtown (Non-Vacant Land	No	No
Vacant	3	RS-5	Density	Downtown Neighborhoods	0.16	5 12	5	1	Above Moderate	Vacant	Infill)	No	No
Vacant	4581610 4	RS-5	Residential Single Family, Medium Density	Downtown Neighborhoods	0.16	5 12	5	1	Above Moderate	Vacant	Downtown (Non-Vacant Land Infill)	No	No
Vacant	4581610	RS-5	Residential Single Family, Medium Density	Downtown Neighborhoods	0.21	5 12	=		Above Moderate	Vacant	Downtown (Non-Vacant Land Infill)	No	No
	4581610		Residential Single Family, Medium				5				Downtown (Non-Vacant Land		
Vacant	7 4581611	RS-5	Density Residential Single Family, Medium	Downtown Neighborhoods	0.16	5 12	5	1	Above Moderate	Vacant	Infill) Downtown (Non-Vacant Land	No	No
Vacant	2 4581611	RS-5	Density Residential Single Family, Medium	Downtown Neighborhoods	0.19	5 12	5	1	Above Moderate	Vacant	Infill) Downtown (Non-Vacant Land	No	No
Vacant	4	RS-5	Density	Downtown Neighborhoods	0.24	5 12	5	1	Above Moderate	Vacant	Infill)	No	No
Vacant	4581611 6	RS-5	Residential Single Family, Medium Density	Downtown Neighborhoods	0.16	5 12	5	1	Above Moderate	Vacant	Downtown (Non-Vacant Land Infill)	No	No
Vacant	4581612	RS-5	Residential Single Family, Medium Density	Downtown Neighborhoods	0.20	5 12	5	-	Above Moderate	Vacant	Downtown (Non-Vacant Land Infill)	No	No
	4581612		Residential Single Family, Medium								Downtown (Non-Vacant Land		
Vacant	4581612	RS-5	Density Residential Single Family, Medium	Downtown Neighborhoods	0.15	5 12	5		Above Moderate	Vacant	Infill) Downtown (Non-Vacant Land	NO	No
Vacant	4 4581612	RS-5	Density Residential Single Family, Medium	Downtown Neighborhoods	0.16	5 12	5	1	Above Moderate	Vacant	Infill) Downtown (Non-Vacant Land	No	No
Vacant	8 4581410	RS-5	Density Residential Single Family, Medium	Downtown Neighborhoods	0.18	5 12	5	1	Above Moderate	Vacant	Infill) Downtown (Non-Vacant Land	No	No
Vacant	8	RS-5	Density	Downtown Neighborhoods	0.67	5 12	5	3	Above Moderate	Vacant	Infill)	No	No
Vacant	4581411 0	RS-5	Residential Single Family, Medium Density	Downtown Neighborhoods	0.28	5 12	5	1	Above Moderate	Vacant	Downtown (Non-Vacant Land Infill)	No	No
Vacant	4600741	RS-5	Residential Single Family, Medium Density	Downtown Neighborhoods	0.14	5 12	5	-	Above Moderate	Vacant	Downtown (Non-Vacant Land Infill)	No	No
	4591043		Residential Single Family, Medium				5				Downtown (Non-Vacant Land		
Vacant	4591410	RS-5	Density Residential Single Family, Medium	Downtown Neighborhoods	0.19	5 12	5	1	Above Moderate	Vacant	Infill) Downtown (Non-Vacant Land	NO	No
Vacant	9T 4590932	RS-5	Density Residential Single Family, Medium	Downtown Neighborhoods	0.17	5 12	5	1	Above Moderate	Vacant	Infill) Downtown (Non-Vacant Land	No	No
Vacant	2 4600530	RS-5	Density Residential Single Family, Medium	Downtown Neighborhoods	0.15	5 12	5	1	Above Moderate	Vacant	Infill) Downtown (Non-Vacant Land	No	No
Vacant	1	RS-5	Density	Downtown Neighborhoods	0.14	5 12	5	1	Above Moderate	Vacant	Infill)	No	No
Vacant	4591032 7	RS-5	Residential Single Family, Medium Density	Downtown Neighborhoods	0.25	5 12	5	1	Above Moderate	Vacant	Downtown (Non-Vacant Land Infill)	No	No
Vacant	4600524	RS-5	Residential Single Family, Medium Density	Downtown Neighborhoods	0.14	5 12	5		Above Moderate	Vacant	Downtown (Non-Vacant Land Infill)	No	No
	4581220		Residential Single Family, Medium				5				Downtown (Non-Vacant Land		
Vacant	7 4591531	RS-5	Density Residential Single Family, Medium	Downtown Neighborhoods	0.16	5 12	5		Above Moderate	Vacant	Infill) Downtown (Non-Vacant Land	No	No
Vacant	9 4590621	RS-5	Density Residential Single Family, Medium	Downtown Neighborhoods	0.13	5 12	5	1	Above Moderate	Vacant	Infill) Downtown (Non-Vacant Land	No	No
Vacant	0 4581210	RS-5	Density Residential Single Family, Medium	Downtown Neighborhoods	0.17	5 12	5	1	Above Moderate	Vacant	Infill) Downtown (Non-Vacant Land	No	No
Vacant	6	RS-5	Density	Downtown Neighborhoods	0.16	5 12	5	1	Above Moderate	Vacant	Infill)	No	No
Vacant	4591521 5	RS-5	Residential Single Family, Medium Density	Downtown Neighborhoods	0.15	5 12	5	1	Above Moderate	Vacant	Downtown (Non-Vacant Land Infill)	No	No
Vacant	4590740		Residential Single Family, Medium Density	Downtown Neighborhoods	0.13	5 12	E		Above Moderate		Downtown (Non-Vacant Land Infill)	No	No
	4581320	RS-5	Residential Single Family, Medium				5				Downtown (Non-Vacant Land		
Vacant	4 4581320	RS-5	Density Residential Single Family, Medium	Downtown Neighborhoods	0.16	5 12	5		Above Moderate		Infill) Downtown (Non-Vacant Land	No	No
Vacant	5 4590741	RS-5	Density Residential Single Family, Medium	Downtown Neighborhoods	0.16	5 12	5	1	Above Moderate	Vacant	Infill) Downtown (Non-Vacant Land	No	No
Vacant	3U	RS-5	Density	Downtown Neighborhoods	1.59	5 12	5	8	Above Moderate	Vacant	Infill)	No	No
Vacant	4543132 4	RS-5	Residential Single Family, Medium Density	Downtown Neighborhoods	0.34	5 12	5	2	Above Moderate	Vacant	Downtown (Non-Vacant Land Infill)	No	No
Vacant	4523012 5T	RS-5	Residential Single Family, Medium Density	Downtown Neighborhoods	0.15	5 12	5		Above Moderate		Downtown (Non-Vacant Land Infill)	No	No
	4523013 0T		Residential Single Family, Medium				-		Above Moderate		Downtown (Non-Vacant Land		
Vacant	4523060	RS-5	Density Residential Single Family, Medium	Downtown Neighborhoods	0.19	5 12	5				Downtown (Non-Vacant Land	No	No
Vacant	4 4543310	RS-5	Density Residential Single Family, Medium	Downtown Neighborhoods	0.17	5 12	5	1	Above Moderate	Vacant	Infill) Downtown (Non-Vacant Land	No	No
Vacant	2	RS-5	Density	Downtown Neighborhoods	0.16	5 12	5	1	Above Moderate	Vacant	Infill)	No	No

							VENTORY (2013-2						
					Zoning	Zoning						Environment	t Infrastructur
Site Type	APN	Zone Code	Zoning	General Plan	Acre Min. s Density	Max. Density	Density Used for Capacity	Minimum Capacity	Affordability Level	Existing Use	Development Area	al Constraints	e Constraints
	4523121		Residential Single Family, Medium								Downtown (Non-Vacant Land		
Vacant	4542816	RS-5	Density Residential Single Family, Medium	Downtown Neighborhoods	0.17	5 12	5	1	Above Moderate	Vacant	Infill) Downtown (Non-Vacant Land	No	No
Vacant	1 4523321	RS-5	Density Residential Single Family, Medium	Downtown Neighborhoods	0.21	5 12	5	1	Above Moderate	Vacant	Infill) Downtown (Non-Vacant Land	No	No
Vacant	1 4523110	RS-5	Density	Downtown Neighborhoods	0.15	5 12	5	1	Above Moderate	Vacant	Infill) Downtown (Non-Vacant Land	No	No
Vacant	1	RS-5	Residential Single Family, Medium Density	Downtown Neighborhoods	0.17	5 12	5	1	Above Moderate	Vacant	Infill)	No	No
Vacant	4523031 7	RS-5	Residential Single Family, Medium Density	Downtown Neighborhoods	0.63	5 12	5	2	Above Moderate	Vacant	Downtown (Non-Vacant Land	No	No
	4493420		Residential Single Family, Medium								Downtown (Non-Vacant Land		
Vacant	4493420	RS-5	Density Residential Single Family, Medium	Downtown Neighborhoods	0.27	5 12			Above Moderate	Vacant	Downtown (Non-Vacant Land	No	No
Vacant	2 4493420	RS-5	Density Residential Single Family, Medium	Downtown Neighborhoods	0.27	5 12	5	1	Above Moderate	Vacant	Infill) Downtown (Non-Vacant Land	No	No
Vacant	3 4493420	RS-5	Density Residential Single Family, Medium	Downtown Neighborhoods	0.30	5 12	5	2	Above Moderate	Vacant	Infill) Downtown (Non-Vacant Land	No	No
Vacant	4	RS-5	Density	Downtown Neighborhoods	0.47	5 12	5	2	Above Moderate	Vacant	Infill)	No	No
Vacant	4493420 5	RS-5	Residential Single Family, Medium Density	Downtown Neighborhoods	0.23	5 12	5	1	Above Moderate	Vacant	Downtown (Non-Vacant Land Infill)	No	No
	4541851	RS-5	Residential Single Family, Medium Density	Downtown Neighborhoods	0.22	5 12	E		Above Moderate	Vacant	Downtown (Non-Vacant Land Infill)	No	No
Vacant	4542613		Residential Single Family, Medium				5				Downtown (Non-Vacant Land	INU	
Vacant	1 4542614	RS-5	Density Residential Single Family, Medium	Downtown Neighborhoods	0.19	5 12	5	1	Above Moderate	Vacant	Infill) Downtown (Non-Vacant Land	No	No
Vacant	3 4542333	RS-5	Density Residential Single Family, Medium	Downtown Neighborhoods	0.17	5 12	5	1	Above Moderate	Vacant	Infill) Downtown (Non-Vacant Land	No	No
Vacant	4	RS-5	Density	Downtown Neighborhoods	0.19	5 12	5	1	Above Moderate	Vacant	Infill)	No	No
Vacant	4542232 4	RS-5	Residential Single Family, Medium Density	Downtown Neighborhoods	0.59	5 12	5		Above Moderate	Vacant	Downtown (Non-Vacant Land Infill)	No	No
	4542040	RS-5	Residential Single Family, Medium			5 12					Downtown (Non-Vacant Land Infill)	No	
Vacant	4542041		Density Residential Single Family, Medium	Downtown Neighborhoods	0.16				Above Moderate	Vacant	Downtown (Non-Vacant Land		No
Vacant	7 4522522	RS-5	Density Residential Single Family, Medium	Downtown Neighborhoods	0.16	5 12	5	1	Above Moderate	Vacant	Infill) Downtown (Non-Vacant Land	No	No
Vacant	4T 4541813	RS-5	Density Residential Single Family, Medium	Downtown Neighborhoods	0.17	5 12	5	1	Above Moderate	Vacant	Infill) Downtown (Non-Vacant Land	No	No
Vacant	0	RS-5	Density	Downtown Neighborhoods	0.13	5 12	5	1	Above Moderate	Vacant	Infill)	No	No
Vacant	4541940 5	RS-5	Residential Single Family, Medium Density	Downtown Neighborhoods	0.18	5 12	5	1	Above Moderate	Vacant	Downtown (Non-Vacant Land	No	No
	4541840		Residential Single Family, Medium								Downtown (Non-Vacant Land		
Vacant	4541842	RS-5	Density Residential Single Family, Medium	Downtown Neighborhoods	0.17	5 12			Above Moderate	Vacant	Downtown (Non-Vacant Land	No	No
Vacant	1 4542712	RS-5	Density Residential Single Family, Medium	Downtown Neighborhoods	0.17	5 12	5	1	Above Moderate	Vacant	Infill) Downtown (Non-Vacant Land	No	No
Vacant	2 4492603	RS-5	Density Residential Single Family, Medium	Downtown Neighborhoods	0.16	5 12	5	1	Above Moderate	Vacant	Infill) Downtown (Non-Vacant Land	No	No
Vacant	7	RS-5	Density	Downtown Neighborhoods	0.33	5 12	5	2	Above Moderate	Vacant	Infill)	No	No
Vacant	4490201 0	RS-5	Residential Single Family, Medium Density	Downtown Neighborhoods	8.88	5 12	5	44	Above Moderate	Vacant	Downtown (Non-Vacant Land Infill)	No	No
Vacant	4492250	RS-5	Residential Single Family, Medium Density	Downtown Neighborhoods	0.44	5 12	5		Above Moderate	Vacant	Downtown (Non-Vacant Land	No	No
	4492250		Residential Single Family, Medium								Downtown (Non-Vacant Land		
Vacant	9 4420904	RS-5	Density Residential Single Family, Medium	Downtown Neighborhoods	0.40	5 12	5	2	Above Moderate	Vacant	Infill) Downtown (Non-Vacant Land	No	No
Vacant	9 4420905	RS-5	Density Residential Single Family, Medium	Downtown Neighborhoods	0.50	5 12	5	3	Above Moderate	Vacant	Infill) Downtown (Non-Vacant Land	No	No
Vacant	0	RS-5	Density	Downtown Neighborhoods	0.61	5 12	5	3	Above Moderate	Vacant	Infill)	No	No
Vacant	3281810 1	RS-5	Residential Single Family, Medium Density	Residential Medium Density	0.31	5 12	5	2	Above Moderate	Vacant	DA-1 South (Southwest Growth Area)	No	No
Vacant	3281810	RS-5	Residential Single Family, Medium Density	Residential Medium Density	0.46	5 12	5		Above Moderate	Vacant	DA-1 South (Southwest Growth Area)	No	No
	3281811		Residential Single Family, Medium	Residential Medium							DA-1 South (Southwest		
Vacant	0 3281811	RS-5	Density Residential Single Family, Medium	Density Residential Medium	0.46	5 12	5	2	Above Moderate	Vacant	Growth Area) DA-1 South (Southwest	No	No
Vacant	1 4871240	RS-5	Density Residential Single Family, Medium	Density Residential Medium	3.19	5 12	5	16	Above Moderate	Vacant	Growth Area)	No	No
Vacant	1 4790402	RS-5	Density	Density Residential Medium	0.25	5 12	5	1	Above Moderate	Vacant	South Industrial DA-1 South (Southwest	No	No
Vacant	6	RS-5	Residential Single Family, Medium Density	Density	2.87	5 12	5	14	Above Moderate	Vacant	Growth Area)	No	No
Vacant	4792312 3	RS-5	Residential Single Family, Medium Density	Residential Medium Density	0.25	5 12	5	1	Above Moderate	Vacant	DA-1 South (Southwest Growth Area)	No	No
	4792151		Residential Single Family, Medium	Residential Medium			-				DA-1 South (Southwest		
Vacant	4 4791920	RS-5	Residential Single Family, Medium		0.74	5 12	5		Above Moderate		DA-1 South (Southwest	No	No
Vacant	4 4791920	RS-5	Density Residential Single Family, Medium	Density Residential Medium	0.19	5 12	5	1	Above Moderate	Vacant	Growth Area) DA-1 South (Southwest	No	No
Vacant	8 4791920	RS-5	Density	Density Residential Medium	0.39	5 12	5	2	Above Moderate	Vacant	Growth Area) DA-1 South (Southwest	No	No
Vacant	9	RS-5	Density	Density	0.39	5 12	5	2	Above Moderate	Vacant	Growth Area)	No	No
Vacant	4791911 9	RS-5	Density	Residential Medium Density	0.19	5 12	5	1	Above Moderate	Vacant	DA-1 South (Southwest Growth Area)	No	No
	4791641		Residential Single Family, Medium	Residential Medium	0.19	5 12					DA-1 South (Southwest Growth Area)		
Vacant	2 4791632	RS-5	Density Residential Single Family, Medium	Density Residential Medium					Above Moderate		DA-1 South (Southwest	No	No
Vacant	2 4791520	RS-5	Density Residential Single Family, Medium	Density Residential Medium	0.16	5 12	5	1	Above Moderate	Vacant	Growth Area) DA-1 South (Southwest	No	No
Vacant	4 4791521	RS-5	Density	Density Residential Medium	0.18	5 12	5	1	Above Moderate	Vacant	Growth Area)	No	No
Vacant	7	RS-5	Density	Density	0.37	5 12	5	2	Above Moderate	Vacant	DA-1 South (Southwest Growth Area)	No	No
	4791522	1	Residential Single Family, Medium	Residential Medium							DA-1 South (Southwest	1	
Vacant	1	RS-5	Density	Density	0.18	5 12	5	1	Above Moderate	Vacant	Growth Area)	No	No

				TAB	LE B-1 S		/ENTORY (2013-	2023 RHNA)					
		Zone		Acre	Zoning Min.	Zoning Max.	Density Used for	Minimum	Affordability			Environment al	Infrastructur
Site Type	APN	Code	Zoning General Plan	S	Density	Density	Capacity	Capacity	Level	Existing Use	Development Area	Constraints	Constraints
Vacant	4791510 3	RS-5	Residential Single Family, Medium Residential Medium Density Density	0.18	5	5 12	5	1	Above Moderate	Vacant	DA-1 South (Southwest Growth Area)	No	No
Vacant	4791511	RS-5	Residential Single Family, Medium Density Density	0.36	F	5 12	5		Above Moderate		DA-1 South (Southwest Growth Area)	No	No
	4791511		Residential Single Family, Medium Residential Medium					2			DA-1 South (Southwest		
Vacant	7 4790940	RS-5	Density Density Residential Single Family, Medium Residential Medium	0.18	5	5 12	5	1	Above Moderate	Vacant	Growth Area) DA-1 South (Southwest	No	No
Vacant	3 4790204	RS-5	Density Density Residential Single Family, Medium Residential Medium	0.15	5	5 12	5	1	Above Moderate	Vacant	Growth Area) DA-1 South (Southwest	No	No
Vacant	9	RS-5	Density Density	18.87	5	5 12	5	94	Above Moderate	Vacant	Growth Area)	No	No
Vacant	4814704 1	RS-5	Residential Single Family, Medium Density Density	2.56	5	5 12	5	13	Above Moderate	Vacant	Existing Neighborhoods South of Shaw	No	No
Vacant	4814704	RS-5	Residential Single Family, Medium Density Density	1.48		5 12	5	7	Above Moderate	Vacant	Existing Neighborhoods South of Shaw	No	No
	4810206		Residential Single Family, Medium Residential Medium								Existing Neighborhoods South		
Vacant	0S 4771310	RS-5	Density Density Residential Single Family, Medium Residential Medium	6.39	5	5 12	5		Above Moderate		of Shaw DA-1 South (Southwest	No	No
Vacant	5 4713020	RS-5	Density Density Residential Single Family, Medium Residential Medium	0.19	5	5 12	5	1	Above Moderate	Vacant	Growth Area) Existing Neighborhoods South	No	No
Vacant	6 4713024	RS-5	Density Residential Single Family, Medium Residential Medium	0.35	5	5 12	5	2	Above Moderate	Vacant	of Shaw Existing Neighborhoods South	No	No
Vacant	3	RS-5	Density Density	0.57	. 5	5 12	5	3	Above Moderate	Vacant	of Shaw	No	No
Vacant	4713024 5	RS-5	Residential Single Family, Medium Density Density	0.38	5	5 12	5	2	Above Moderate	Vacant	Existing Neighborhoods South of Shaw	No	No
	4712910	RS-5	Residential Single Family, Medium Residential Medium	0.31		5 12	E		Above Moderate	Vacant	Existing Neighborhoods South of Shaw	No	No
Vacant	4712911		Residential Single Family, Medium Residential Medium				5				Existing Neighborhoods South		
Vacant	1 4642001	RS-5	Density Density Residential Single Family, Medium Residential Medium	0.56	5	5 12	5		Above Moderate		of Shaw DA-1 South (Southwest	No	No
Vacant	1 4641920	RS-5	Density Density Residential Single Family, Medium Residential Medium	0.15	5	5 12	5	1	Above Moderate	Vacant	Growth Area) DA-1 South (Southwest	No	No
Vacant	7	RS-5	Density Density	0.18	5	5 12	5	1	Above Moderate	Vacant	Growth Area) DA-1 South (Southwest	No	No
Vacant	4641721 0	RS-5	Residential Single Family, Medium Density Density	0.15	5	5 12	5	1	Above Moderate	Vacant	Growth Area)	No	No
Vacant	4712204	RS-5	Residential Single Family, Medium Density Density	0.80		5 12	5		Above Moderate	Vacant	Existing Neighborhoods South of Shaw	No	No
	4710621		Residential Single Family, Medium Residential Medium								Existing Neighborhoods South		
Vacant	4701742	RS-5	Density Density Residential Single Family, Medium Residential Medium	0.29	5	5 12	5		Above Moderate		of Shaw Existing Neighborhoods South	No	No
Vacant	5 4640400	RS-5	Density Density Residential Single Family, Medium Residential Medium	0.16	5	5 12	5	1	Above Moderate	Vacant	of Shaw DA-1 South (Southwest	No	No
Vacant	7	RS-5	Density Density	8.91	5	5 12	5	45	Above Moderate	Vacant	Growth Area)	No	No
Vacant	4640401 3	RS-5	Density	1.43	5	5 12	5	7	Above Moderate	Vacant	DA-1 South (Southwest Growth Area)	No	No
Vacant	4640403 9	RS-5	Residential Single Family, Medium Density Density	0.74	F	5 12	5	4	Above Moderate	Vacant	DA-1 South (Southwest Growth Area)	No	No
Vacant	4640405	RS-5	Residential Single Family, Medium Density Density	2.58	F	5 12	5		Above Moderate		DA-1 South (Southwest Growth Area)	No	No
	4640405		Residential Single Family, Medium Residential Medium				-				DA-1 South (Southwest		
Vacant	5 4640923	RS-5	Density Density Residential Single Family, Medium Residential Medium	2.97	5	5 12			Above Moderate		Growth Area) DA-1 South (Southwest	No	No
Vacant	6 4640923	RS-5	Density Density Residential Single Family, Medium Residential Medium	0.25	5	5 12	5	1	Above Moderate	Vacant	Growth Area) DA-1 South (Southwest	No	No
Vacant	9 4622040	RS-5	Density Density Residential Single Family, Medium Residential Medium	0.20	5	5 12	5	1	Above Moderate	Vacant	Growth Area) Existing Neighborhoods South	No	No
Vacant	7	RS-5	Density Density	0.32	5	5 12	5	2	Above Moderate	Vacant	of Shaw	No	No
Vacant	3132705 1S	RS-5	Residential Single Family, Medium Density Density	24.20	F	5 12	5	121	Above Moderate	Vacant	Existing Neighborhoods South of Shaw	No	No
	4591211		Residential Single Family, Medium Residential Medium			5 12					Existing Neighborhoods South of Shaw	No	No
Vacant	4591121	RS-5	Density Density Residential Single Family, Medium Residential Medium						Above Moderate		Existing Neighborhoods South		
Vacant	1 4590330	RS-5	Density Density Residential Single Family, Medium Residential Medium	0.17	5	5 12	5	1	Above Moderate	Vacant	of Shaw Existing Neighborhoods South	No	No
Vacant	9 4522913	RS-5	Density Density Residential Single Family, Medium Residential Medium	0.17	5	5 12	5	1	Above Moderate	Vacant	of Shaw Existing Neighborhoods South	No	No
Vacant	4	RS-5	Density Density	0.43	5	5 12	5	2	Above Moderate	Vacant	of Shaw	No	No
Vacant	4522620 6	RS-5	Residéntial Single Family, Medium Residéntial Medium Density Density	0.18	5	5 12	5	1	Above Moderate	Vacant	Existing Neighborhoods South of Shaw	No	No
Vacant	4521911 3	RS-5	Residential Single Family, Medium Density Density	0.34	F	5 12	5	2	Above Moderate	Vacant	Existing Neighborhoods South of Shaw	No	No
	4522111		Residential Single Family, Medium Residential Medium	0.17		5 12	-		Above Moderate		Existing Neighborhoods South of Shaw		
Vacant	4522020	RS-5	Density Density Residential Single Family, Medium Residential Medium				5				Existing Neighborhoods South	No	No
Vacant	6 4561000	RS-5	Density Density Residential Single Family, Medium Residential Medium	0.15	5	5 12	5	1	Above Moderate	Vacant	of Shaw Existing Neighborhoods South	No	No
Vacant	7 4561000	RS-5	Density Residential Single Family, Medium Residential Medium	0.14	5	5 12	5	1	Above Moderate	Vacant	of Shaw Existing Neighborhoods South	No	No
Vacant	4301000 8 4561001	RS-5	Density Density Density Residential Single Family, Medium Residential Medium	0.17	5	5 12	5	1	Above Moderate	Vacant	of Shaw Existing Neighborhoods South	No	No
Vacant	2	RS-5	Density Density	0.14	5	5 12	5	1	Above Moderate	Vacant	of Shaw	No	No
Vacant	4561001 3	RS-5	Residential Single Family, Medium Density Density	0.21	F	5 12	5	1	Above Moderate	Vacant	Existing Neighborhoods South of Shaw	No	No
	4561001		Residential Single Family, Medium Residential Medium	0.14		5 12					Existing Neighborhoods South of Shaw		
Vacant	4 4561001	RS-5	Density Density Residential Single Family, Medium Residential Medium				5		Above Moderate		Existing Neighborhoods South	No	No
Vacant	5 4561001	RS-5	Density Density Residential Single Family, Medium Residential Medium	0.18	5	5 12	5	1	Above Moderate	Vacant	of Shaw Existing Neighborhoods South	No	No
Vacant	6 4562312	RS-5	Density Density Residential Single Family, Medium Residential Medium	0.16	5	5 12	5	1	Above Moderate	Vacant	of Shaw Existing Neighborhoods South	No	No
Vacant	3	RS-5	Density	0.14	5	5 12	5	1	Above Moderate	Vacant	of Shaw	No	No
Vacant	4502110 6T	RS-5	Residential Single Family, Medium Residential Medium Density Density	0.21	5	5 12	5	1	Above Moderate	Vacant	Existing Neighborhoods South of Shaw	No	No
	4502220		Residential Single Family, Medium Residential Medium								Existing Neighborhoods South		

				TAB	LE B-1 S	SITES IN	/ENTORY (2013-	2023 RHNA)				
					Zoning	Zoning	•					Environment	t Infrastructu
04- 7	Zone	7	Course Blog	Acre	Min.	Max.	Density Used for	Minimum	Affordability	Evisting Use	Development Area	al	e
Site Type	APN Code 4502031	Zoning Residential Single Family, Medium	General Plan Residential Medium	s	Density	Density	Capacity	Capacity	Level	Existing Use	Existing Neighborhoods South	Constraints	Constraints
Vacant	9 RS-5 4520511	Density Residential Single Family, Medium	Density Residential Medium	0.16	5	5 12	5		Above Moderate	Vacant	of Shaw Existing Neighborhoods South	No	No
Vacant	1 RS-5 4532923	Density Residential Single Family, Medium	Density	0.14	5	5 12	5		Above Moderate	Vacant	of Shaw Existing Neighborhoods South	No	No
Vacant	0 RS-5	Density	Density	0.14	5	5 12	5		Above Moderate	Vacant	of Shaw	No	No
Vacant	4532923 8 RS-5	Residential Single Family, Medium Density	Residential Medium Density	0.16	5	5 12	5		Above Moderate	Vacant	Existing Neighborhoods South of Shaw	No	No
Vacant	4532810 6 RS-5	Residential Single Family, Medium Density	Residential Medium Density	0.36		12	5		Above Moderate	Vacant	Existing Neighborhoods South of Shaw	No	No
	4532812	Residential Single Family, Medium	Residential Medium								Existing Neighborhoods South		
Vacant	4 RS-5 4532822	Density Residential Single Family, Medium	Density Residential Medium	0.70		5 12			Above Moderate	Vacant	of Shaw Existing Neighborhoods South	No	No
Vacant	3 RS-5 4532823	Density Residential Single Family, Medium	Density Residential Medium	0.64	. 5	5 12	5	6 (Above Moderate	Vacant	of Shaw Existing Neighborhoods South	No	No
Vacant	0 RS-5 4512230	Density Residential Single Family, Medium	Density Residential Medium	2.19	5	5 12	5	1	Above Moderate	Vacant	of Shaw Existing Neighborhoods South	No	No
Vacant	8 RS-5 4532010	Density	Density	0.16	5	5 12	5		Above Moderate	Vacant	of Shaw	No	No
Vacant	1 RS-5	Residential Single Family, Medium Density	Density	0.44	. 5	5 12	5		Above Moderate	Vacant	Existing Neighborhoods South of Shaw	No	No
Vacant	4512422 6 RS-5	Residential Single Family, Medium Density	Residential Medium Density	0.19	F	5 12	5		Above Moderate	Vacant	Existing Neighborhoods South of Shaw	No	No
Vacant	4531022 2 RS-5	Residential Single Family, Medium Density	Residential Medium Density	0.15		5 12	5		Above Moderate		Existing Neighborhoods South of Shaw	No	No
	4531212	Residential Single Family, Medium	Residential Medium								Existing Neighborhoods South	INC	
Vacant	2 RS-5 4530512	Density Residential Single Family, Medium	Density Residential Medium	0.30	5	5 12	5		2 Above Moderate	Vacant	of Shaw Existing Neighborhoods South	No	No
Vacant	0 RS-5 4510310	Density Residential Single Family, Medium	Density Residential Medium	0.90	5	5 12		i 4	Above Moderate	Vacant	of Shaw Existing Neighborhoods South	No	No
Vacant	7 RS-5	Density	Density	0.15	5	5 12	5		Above Moderate	Vacant	of Shaw Existing Neighborhoods South	No	No
Vacant	4510641 5 RS-5	Residential Single Family, Medium Density	Residential Medium Density	0.13	5	5 12	5		Above Moderate	Vacant	of Shaw	No	No
Vacant	4462420 3 RS-5	Residential Single Family, Medium Density	Residential Medium Density	0.17	5	5 12	5		Above Moderate	Vacant	Existing Neighborhoods South of Shaw	No	No
Vacant	3121802 5S RS-5	Residential Single Family, Medium Density	Residential Medium Density	0.15	F	5 12	6		Above Moderate	Vacant	DA-4 West (West Growth Area South of Clinton)	No	No
	4461642	Residential Single Family, Medium	Residential Medium								Existing Neighborhoods South		
Vacant	2 RS-5 4461622	Density Residential Single Family, Medium	Density Residential Medium	0.18	5	5 12	5		Above Moderate	Vacant	of Shaw Existing Neighborhoods South	No	No
Vacant	0 RS-5 4441130	Density Residential Single Family, Medium	Density Residential Medium	0.17	5	5 12	5		Above Moderate	Vacant	of Shaw Existing Neighborhoods South	No	No
Vacant	7 RS-5	Density Residential Single Family, Medium	Density	0.45	5	5 12	5		Above Moderate	Vacant	of Shaw Existing Neighborhoods South	No	No
Vacant	5 RS-5	Density	Density	0.15	5	5 12	5		Above Moderate	Vacant	of Shaw	No	No
Vacant	4440851 4 RS-5	Residential Single Family, Medium Density	Residential Medium Density	0.16	5	5 12	5		Above Moderate	Vacant	Existing Neighborhoods South of Shaw	No	No
Vacant	4440411 7T RS-5	Residential Single Family, Medium Density	Residential Medium Density	0.37		5 12	5		Above Moderate	Vacant	Existing Neighborhoods South of Shaw	No	No
	4440411	Residential Single Family, Medium	Residential Medium								Existing Neighborhoods South		
Vacant	8 RS-5 4440313	Density Residential Single Family, Medium		0.21	5	5 12	5		Above Moderate		of Shaw Existing Neighborhoods South	No	No
Vacant	3 RS-5 4440313	Density Residential Single Family, Medium	Density Residential Medium	0.19	5	5 12	5	;	Above Moderate	Vacant	of Shaw Existing Neighborhoods South	No	No
Vacant	4 RS-5 4440520	Density Residential Single Family, Medium	Density	0.16	5	i 12	5		Above Moderate	Vacant	of Shaw Existing Neighborhoods South	No	No
Vacant	1 RS-5	Density	Density	0.73	5	5 12	5	. 4	Above Moderate	Vacant	of Shaw	No	No
Vacant	4440520 2 RS-5	Residential Single Family, Medium Density	Residential Medium Density	0.17	5	5 12	5		Above Moderate	Vacant	Existing Neighborhoods South of Shaw	No	No
Vacant	4452632 7 RS-5	Residential Single Family, Medium Density	Residential Medium Density	0.15	F	i 12	5		Above Moderate	Vacant	Existing Neighborhoods South of Shaw	No	No
	3125412	Residential Single Family, Medium	Residential Medium								DA-1 North (West Growth		
Vacant	7 RS-5 3100413	Density Residential Single Family, Medium		0.41		5 12	0		2 Above Moderate		Area North of Clinton) Existing Neighborhoods South	No	No
Vacant	8 RS-5 4451921	Density Residential Single Family, Medium	Density Residential Medium	3.67	5	5 12	5	18	Above Moderate	Vacant	of Shaw Existing Neighborhoods South	No	No
Vacant	1 RS-5 4431112	Density Residential Single Family, Medium	Density Residential Medium	0.37	5	5 12	5	1	2 Above Moderate	Vacant	of Shaw Existing Neighborhoods South	No	No
Vacant	0 RS-5	Density	Density	0.15	5	i 12	5		Above Moderate	Vacant	of Shaw	No	No
Vacant	3125350 3 RS-5	Residential Single Family, Medium Density	Density	0.35	5	5 12	5		Above Moderate	Vacant	DA-1 North (West Growth Area North of Clinton)	No	No
Vacant	3125350 9 RS-5	Residential Single Family, Medium Density	Residential Medium Density	0.35	F	5 12	5		Above Moderate	Vacant	DA-1 North (West Growth Area North of Clinton)	No	No
	4450710	Residential Single Family, Medium	Residential Medium								Existing Neighborhoods South		
Vacant	41 RS-5 4431021	Residential Single Family, Medium		0.22		5 12	5		Above Moderate		Existing Neighborhoods South	No	No
Vacant	7 RS-5 3107712	Density Residential Single Family, Medium	Density Residential Medium	0.15	5	5 12	5		Above Moderate	Vacant	of Shaw Existing Neighborhoods South	No	No
Vacant	3 RS-5 3107712	Density Residential Single Family, Medium	Density	0.27	5	5 12	5		Above Moderate	Vacant	of Shaw Existing Neighborhoods South	No	No
Vacant	4T RS-5	Density	Density	0.41	5	5 12	5		Above Moderate	Vacant	of Shaw DA-1 North (West Growth	No	No
Vacant	4420400 2 RS-5	Residential Single Family, Medium Density	Density	9.70	5	5 12	5	48	Above Moderate	Vacant	Area North of Clinton)	No	No
Vacant	4420401 8 RS-5	Residential Single Family, Medium Density	Residential Medium Density	2.20		i 12	5		Above Moderate		DA-1 North (West Growth Area North of Clinton)	No	No
	4372211	Residential Single Family, Medium	Residential Medium								Existing Neighborhoods South		
Vacant	6 RS-5 3107575	Density Residential Single Family, Medium		1.38		5 12			Above Moderate		of Shaw Existing Neighborhoods South	No	No
Vacant	0T RS-5 3107541	Density Residential Single Family, Medium	Density Residential Medium	0.24	5	5 12	5		Above Moderate	Vacant	of Shaw Existing Neighborhoods South	No	No
Vacant	1T RS-5	Density Residential Single Family, Medium	Density	0.20	5	5 12	5		Above Moderate	Vacant	of Shaw Existing Neighborhoods South	No	No
Vacant	4332101 4 RS-5	Density	Density	0.37	5	5 12	5		Above Moderate	Vacant	of Shaw	No	No
Vacant	4370901 1 RS-5	Residential Single Family, Medium Density	Residential Medium Density	1.66		5 12	-		Above Moderate	Vacant	Existing Neighborhoods South of Shaw	No	No

				TAB	LE B-1 \$		/ENTORY (2013-	2023 RHNA)					
		L			Zoning	Zoning							Infrastructur
Site Type	APN	Zone Code	Zoning General Plan	Acre s	Min. Density	Max. Density	Density Used for Capacity	Minimum Capacity	Affordability Level	Existing Use	Development Area	al Constraints	e Constraints
Vacant	4370901 5T	RS-5	Residential Single Family, Medium Density Density	0.54	. 5	5 12	5	3	Above Moderate	Vacant	Existing Neighborhoods South of Shaw	No	No
Vacant	4332200	RS-5	Residential Single Family, Medium Density Density	1.00		5 12	5		Above Moderate		Existing Neighborhoods South of Shaw	No	No
	4330800		Residential Single Family, Medium Residential Medium								Existing Neighborhoods South		
Vacant	1 4330800	RS-5	Density Density Residential Single Family, Medium Residential Medium			5 12	5		Above Moderate	Vacant	of Shaw Existing Neighborhoods South	No	No
Vacant	2 4332100	RS-5	Density Density Residential Single Family, Medium Residential Medium	3.79	5	5 12	5	19	Above Moderate	Vacant	of Shaw Existing Neighborhoods South	No	No
Vacant	8 4332103	RS-5	Density Density Residential Single Family, Medium Residential Medium	0.25	5	5 12	5	1	Above Moderate	Vacant	of Shaw Existing Neighborhoods South	No	No
Vacant	3	RS-5	Density	1.21	5	5 12	5	6	Above Moderate	Vacant	of Shaw	No	No
Vacant	4332103 9	RS-5	Residential Single Family, Medium Density Density	0.27		5 12	5	1	Above Moderate	Vacant	Existing Neighborhoods South of Shaw	No	No
	4363301	RS-5	Residential Single Family, Medium Density Density	1.91		5 12	5		Above Moderate		Existing Neighborhoods South of Shaw	No	No
Vacant	5113630		Residential Single Family, Medium Residential Medium				5				DA-1 North (West Growth		
Vacant	1 5113631	RS-5	Density Density Residential Single Family, Medium Residential Medium	0.15	5 5	5 12	5	1	Above Moderate	Vacant	Area North of Clinton) DA-1 North (West Growth	No	No
Vacant	0 4330500	RS-5	Density Density Residential Single Family, Medium Residential Medium	0.16	5 5	5 12	5	1	Above Moderate	Vacant	Area North of Clinton) DA-1 North (West Growth	No	No
Vacant	6	RS-5	Density	1.07	. 5	5 12	5	5	Above Moderate	Vacant	Area North of Clinton)	No	No
Vacant	5111712 0	RS-5	Residential Single Family, Medium Density Density	4.94	5	5 12	5	25	Above Moderate	Vacant	DA-1 North (West Growth Area North of Clinton)	No	No
Vacant	4262911	RS-5	Residential Single Family, Medium Density Density	0.25		5 12	F		Above Moderate	Vacant	Existing Neighborhoods South of Shaw	No	No
	430231X		Residential Single Family, Medium Residential Medium				5				Existing Neighborhoods South		
Vacant	1 4303913	RS-5	Density Density Residential Single Family, Medium Residential Medium			5 12	5		Above Moderate	Vacant	of Shaw Existing Neighborhoods South	No	No
Vacant	5 4301612	RS-5	Density Density Residential Single Family, Medium Residential Medium	0.95	5	5 12	5	5	Above Moderate	Vacant	of Shaw Existing Neighborhoods South	No	No
Vacant	1	RS-5	Density Density	0.23	5	5 12	5	1	Above Moderate	Vacant	of Shaw	No	No
Vacant	5120700 7	RS-5	Residential Single Family, Medium Density Density	3.02	5	5 12	5	15	Above Moderate	Vacant	DA-1 North (West Growth Area North of Clinton)	No	No
	5120702		Residential Single Family, Medium Residential Medium			5 12	-		Above Moderate		DA-1 North (West Growth Area North of Clinton)		
Vacant	5120703	RS-5	Density Density Residential Single Family, Medium Residential Medium				5				DA-1 North (West Growth	No	No
Vacant	9 5120706	RS-5	Density Density Residential Single Family, Medium Residential Medium	6.54	5	5 12	5	33	Above Moderate	Vacant	Area North of Clinton) DA-1 North (West Growth	No	No
Vacant	1 5120700	RS-5	Density Density Residential Single Family, Medium Residential Medium	2.54	5	5 12	5	13	Above Moderate	Vacant	Area North of Clinton) DA-1 North (West Growth	No	No
Vacant	1	RS-5	Density Density	17.91	5	5 12	5	90	Above Moderate	Vacant	Area North of Clinton)	No	No
Vacant	5120700 7	RS-5	Residential Single Family, Medium Density Density	0.85		5 12	5	4	Above Moderate	Vacant	DA-1 North (West Growth Area North of Clinton)	No	No
Vacant	5120701 7S	RS-5	Residential Single Family, Medium Residential Medium	8.49		5 12			Above Moderate	Vacant	DA-1 North (West Growth Area North of Clinton)	No	No
	5120701		Residential Single Family, Medium Residential Medium								DA-1 North (West Growth		
Vacant	9 5120703	RS-5	Density Density Residential Single Family, Medium Residential Medium	9.64	. 5	5 12	5	48	Above Moderate	Vacant	Area North of Clinton) DA-1 North (West Growth	No	No
Vacant	9 5120704	RS-5	Density Density Residential Single Family, Medium Residential Medium	19.30) 5	5 12	5	97	Above Moderate	Vacant	Area North of Clinton) DA-1 North (West Growth	No	No
Vacant	8	RS-5	Density Density	7.84	5	5 12	5	39	Above Moderate	Vacant	Area North of Clinton)	No	No
Vacant	5120705 0	RS-5	Residential Single Family, Medium Density Density	32.35	5	5 12	5	162	Above Moderate	Vacant	DA-1 North (West Growth Area North of Clinton)	No	No
Vacant	5120706	RS-5	Residential Single Family, Medium Density Density	0.45		5 12	5		Above Moderate	Vacant	DA-1 North (West Growth Area North of Clinton)	No	No
	5120706		Residential Single Family, Medium Residential Medium								DA-1 North (West Growth		
Vacant	1 5081200	RS-5	Density Density Residential Single Family, Medium Residential Medium	3.64	. 5	5 12	5	18	Above Moderate	Vacant	Area North of Clinton) Existing Neighborhoods North	No	No
Vacant	6S 5081201	RS-5	Density Density Residential Single Family, Medium Residential Medium	0.40	5	5 12	5	2	Above Moderate	Vacant	of Shaw Existing Neighborhoods North	No	No
Vacant	0S	RS-5	Density	0.42	5	5 12	5	2	Above Moderate	Vacant	of Shaw	No	No
Vacant	5081201 3S	RS-5	Residential Single Family, Medium Density Density	0.13	5	5 12	5	1	Above Moderate	Vacant	Existing Neighborhoods North of Shaw	No	No
Vacant	5081202 6	RS-5	Residential Single Family, Medium Density Density	0.60		5 12	5	3	Above Moderate	Vacant	Existing Neighborhoods North of Shaw	No	No
	5080820		Residential Single Family, Medium Residential Medium		-						Existing Neighborhoods North		
Vacant	3S 5080820	RS-5	Density Density Residential Single Family, Medium Residential Medium	0.21	5	5 12			Above Moderate	Vacant	of Shaw Existing Neighborhoods North	No	No
Vacant	9S 5080822	RS-5	Density Density Residential Single Family, Medium Residential Medium	0.85	6 5	5 12	5	4	Above Moderate	Vacant	of Shaw Existing Neighborhoods North	No	No
Vacant	7S	RS-5	Density	0.22	5	5 12	5	1	Above Moderate	Vacant	of Shaw Existing Neighborhoods North	No	No
Vacant	5080823 0S	RS-5	Density Density	0.17	. 5	5 12	5	1	Above Moderate	Vacant	of Shaw	No	No
Vacant	5080823 3S	RS-5	Residential Single Family, Medium Density Density	0.22		5 12	5		Above Moderate		Existing Neighborhoods North of Shaw	No	No
	4171512		Residential Single Family, Medium Residential Medium								Existing Neighborhoods North		
Vacant	3 4174001	RS-5	Density Density Residential Single Family, Medium Residential Medium			5 12			Above Moderate		of Shaw Existing Neighborhoods North	No	No
Vacant	1 5080701	RS-5	Density Density Residential Single Family, Medium Residential Medium	0.43	5	5 12	5	2	Above Moderate	Vacant	of Shaw Existing Neighborhoods North	No	No
Vacant	1S	RS-5	Density Density Density Residential Medium Residential Medium	0.14	5	5 12	5	1	Above Moderate	Vacant	of Shaw Existing Neighborhoods North	No	No
Vacant	5080703 1	RS-5	Density Density	0.14	. 5	5 12	5	1	Above Moderate	Vacant	of Shaw	No	No
Vacant	5081020 1ST	RS-5	Residential Single Family, Medium Density Density	0.46		5 12	F		Above Moderate		Existing Neighborhoods North of Shaw	No	No
	5081020		Residential Single Family, Medium Residential Medium								Existing Neighborhoods North		
Vacant	2ST 5081023	RS-5	Density Density Residential Single Family, Medium Residential Medium			5 12	5		Above Moderate		of Shaw Existing Neighborhoods North	No	No
Vacant	0S 5081012	RS-5	Density Residential Single Family, Medium Residential Medium	0.15	5 5	5 12	5	1	Above Moderate	Vacant	of Shaw Existing Neighborhoods North	No	No
Vacant	1S	RS-5	Density	0.43	5	5 12	5	2	Above Moderate	Vacant	of Shaw	No	No
Vacant	4170705	RS-5	Residential Single Family, Medium Density Density	0.66		5 12	F		Above Moderate	Vacant	Existing Neighborhoods North of Shaw	No	No

				TAB	LE B-1 S	SITES IN\	/ENTORY (2013-	2023 RHNA)					
					Zoning	Zoning						Environment	t Infrastructu
Site Type	Zone APN Code	Zoning	General Plan	Acre	Min. Density	Max. Density	Density Used for Capacity	Minimum Capacity	Affordability Level	Existing Use	Development Area	al Constraints	e Constraints
	5090201	Residential Single Family, Medium	Residential Medium	3							Existing Neighborhoods North		
Vacant	5 RS-5 5090201	Density Residential Single Family, Medium	Density Residential Medium	8.14	. 5	5 12	5	41	Above Moderate	Vacant	of Shaw Existing Neighborhoods North	No	No
Vacant	6 RS-5 4090607	Density Residential Single Family, Medium	Density Residential Medium	4.27	5	5 12	5	21	Above Moderate	Vacant	of Shaw Existing Neighborhoods North	No	No
Vacant	2 RS-5 3031520	Density	Density	0.20	5	5 12	5	1	Above Moderate	Vacant	of Shaw	No	No
Vacant	1 RS-5	Residential Single Family, Medium Density	Density	0.24	. 5	5 12	5	1	Above Moderate	Vacant	Existing Neighborhoods North of Shaw	No	No
Vacant	3031441 9 RS-5	Residential Single Family, Medium Density	Residential Medium Density	0.16	5	5 12	5	1	Above Moderate	Vacant	Existing Neighborhoods North of Shaw	No	No
Vacant	3031510 5 RS-5	Residential Single Family, Medium Density	Residential Medium Density	0.14		5 12			Above Moderate		Existing Neighborhoods North of Shaw	No	No
	3031512	Residential Single Family, Medium	Residential Medium				,				Existing Neighborhoods North		
Vacant	4 RS-5 3031614	Density Residential Single Family, Medium	Density Residential Medium	0.22		5 12	5		Above Moderate		of Shaw Existing Neighborhoods North	No	No
Vacant	7 RS-5 3031614	Density Residential Single Family, Medium	Density Residential Medium	0.15	5	5 12	5	1	Above Moderate	Vacant	of Shaw Existing Neighborhoods North	No	No
Vacant	9 RS-5 3031615	Density Residential Single Family, Medium	Density Residential Medium	0.15	5	5 12	5	1	Above Moderate	Vacant	of Shaw Existing Neighborhoods North	No	No
Vacant	0 RS-5	Density	Density	0.23	5	5 12	5	1	Above Moderate	Vacant	of Shaw	No	No
Vacant	3031615 1 RS-5	Residential Single Family, Medium Density	Density	0.27	5	5 12	5	1	Above Moderate	Vacant	Existing Neighborhoods North of Shaw	No	No
Vacant	3031615 2 RS-5	Residential Single Family, Medium Density	Residential Medium Density	0.22		5 12	5	1	Above Moderate	Vacant	Existing Neighborhoods North of Shaw	No	No
	3031615	Residential Single Family, Medium	Residential Medium	0.15		5 12					Existing Neighborhoods North		
Vacant	3 RS-5 3031615	Density Residential Single Family, Medium	Density Residential Medium						Above Moderate		of Shaw Existing Neighborhoods North	No	No
Vacant	5 RS-5 3031432	Density Residential Single Family, Medium	Density Residential Medium	0.15	5	5 12	5	1	Above Moderate	Vacant	of Shaw Existing Neighborhoods North	No	No
Vacant	4S RS-5 3031410	Density Residential Single Family, Medium	Density Residential Medium	0.14	5	5 12	5	1	Above Moderate	Vacant	of Shaw Existing Neighborhoods North	No	No
Vacant	2 RS-5 3031410	Density Residential Single Family, Medium	Density	0.13	5	5 12	5	1	Above Moderate	Vacant	of Shaw Existing Neighborhoods North	No	No
Vacant	3 RS-5	Density	Density	0.14	. 5	5 12	5	1	Above Moderate	Vacant	of Shaw	No	No
Vacant	3031411 5 RS-5	Residential Single Family, Medium Density	Residential Medium Density	0.14	F	5 12	5	1	Above Moderate	Vacant	Existing Neighborhoods North of Shaw	No	No
Vacant	3031121 6 RS-5	Residential Single Family, Medium Density	Residential Medium	0.14		5 12			Above Moderate		Existing Neighborhoods North of Shaw	No	No
	3031123	Residential Single Family, Medium	Density Residential Medium								Existing Neighborhoods North		
Vacant	6 RS-5 3031123	Density Residential Single Family, Medium	Density Residential Medium	0.18	5	5 12	5	1	Above Moderate	Vacant	of Shaw Existing Neighborhoods North	No	No
Vacant	8 RS-5 5030200	Density Residential Single Family, Medium	Density Residential Medium	0.15	5	5 12	5	1	Above Moderate	Vacant	of Shaw Existing Neighborhoods North	No	No
Vacant	9S RS-5 3031210	Density Residential Single Family, Medium	Density	13.74	5	5 12	5	69	Above Moderate	Vacant	of Shaw Existing Neighborhoods North	No	No
Vacant	4 RS-5	Density	Density	0.22	5	5 12	5	1	Above Moderate	Vacant	of Shaw	No	No
Vacant	3031213 3 RS-5	Residential Single Family, Medium Density	Residential Medium Density	0.14	. 5	5 12	5	1	Above Moderate	Vacant	Existing Neighborhoods North of Shaw	No	No
Vacant	3031131 0 RS-5	Residential Single Family, Medium Density	Residential Medium Density	0.14	F	i 12	6		Above Moderate		Existing Neighborhoods North of Shaw	No	No
	3031112	Residential Single Family, Medium	Residential Medium				,				Existing Neighborhoods North		
Vacant	5 RS-5 5040500	Density Residential Single Family, Medium	Density Residential Medium	0.22	5	5 12	5	1	Above Moderate	Vacant	of Shaw Existing Neighborhoods North	No	No
Vacant	5 RS-5 5040502	Density Residential Single Family, Medium	Density Residential Medium	9.53	5	5 12	5	48	Above Moderate	Vacant	of Shaw Existing Neighborhoods North	No	No
Vacant	8 RS-5 3030924	Density Residential Single Family, Medium	Density	19.11	5	5 12	5	96	Above Moderate	Vacant	of Shaw Existing Neighborhoods North	No	No
Vacant	2 RS-5	Density	Density	0.22	5	5 12	5	1	Above Moderate	Vacant	of Shaw	No	No
Vacant	3030924 5 RS-5	Residential Single Family, Medium Density	Residential Medium Density	0.29	5	5 12	5	1	Above Moderate	Vacant	Existing Neighborhoods North of Shaw	No	No
Vacant	3030923 1 RS-5	Residential Single Family, Medium Density	Residential Medium Density	0.14		5 12			Above Moderate		Existing Neighborhoods North of Shaw	No	No
	3030823	Residential Single Family, Medium	Residential Medium								Existing Neighborhoods North		
Vacant	7 RS-5 3030812	Density Residential Single Family, Medium	Density Residential Medium	0.42	5	5 12	5	2	Above Moderate	Vacant	of Shaw Existing Neighborhoods North	No	No
Vacant	1 RS-5 3030733	Density Residential Single Family, Medium	Density Residential Medium	0.22	5	5 12	5	1	Above Moderate	Vacant	of Shaw Existing Neighborhoods North	No	No
Vacant	4 RS-5 3030917	Density Residential Single Family, Medium	Density	0.14	5	5 12	5	1	Above Moderate	Vacant	of Shaw Existing Neighborhoods North	No	No
Vacant	1 RS-5	Density	Density	0.19	5	5 12	5	1	Above Moderate	Vacant	of Shaw	No	No
Vacant	3030913 7 RS-5	Residential Single Family, Medium Density	Residential Medium Density	0.14	. 5	5 12	5	1	Above Moderate	Vacant	Existing Neighborhoods North of Shaw	No	No
	3030811	Residential Single Family, Medium Density	Residential Medium Density			12					Existing Neighborhoods North of Shaw	No	No
Vacant	5 RS-5 3030734	Residential Single Family, Medium	Residential Medium	0.13		5 12	,		Above Moderate		Existing Neighborhoods North	No	No
Vacant	3 RS-5 3030710	Density Residential Single Family, Medium	Density Residential Medium	0.13	5	5 12	5	1	Above Moderate	Vacant	of Shaw Existing Neighborhoods North	No	No
Vacant	1 RS-5 3030710	Density Residential Single Family, Medium	Density Residential Medium	0.15	5	5 12	5	1	Above Moderate	Vacant	of Shaw Existing Neighborhoods North	No	No
Vacant	2 RS-5 3030710	Density Residential Single Family, Medium	Density	0.13	5	5 12	5	1	Above Moderate	Vacant	of Shaw	No	No
Vacant	8 RS-5	Density	Density	0.13	5	5 12	5	1	Above Moderate	Vacant	Existing Neighborhoods North of Shaw	No	No
Vacant	3030342 5 RS-5	Residential Single Family, Medium Density	Residential Medium Density	0.13	F	12	5		Above Moderate		Existing Neighborhoods North of Shaw	No	No
	3030521	Residential Single Family, Medium	Residential Medium								Existing Neighborhoods North		
Vacant	1 RS-5 3030423	Density Residential Single Family, Medium	Density Residential Medium	0.13		5 12	5		Above Moderate		of Shaw Existing Neighborhoods North	No	No
Vacant	1 RS-5 3030424	Density Residential Single Family, Medium	Density Residential Medium	0.36		5 12	5	2	Above Moderate	Vacant	of Shaw Existing Neighborhoods North	No	No
Vacant	2 RS-5 3030424	Density Residential Single Family, Medium	Density Residential Medium	0.21	5	5 12	5	1	Above Moderate	Vacant	of Shaw Existing Neighborhoods North	No	No
Vacant	7 RS-5	Density	Density	0.13	5	5 12	5	1	Above Moderate	Vacant	of Shaw	No	No
Vacant	3030340 4 RS-5	Residential Single Family, Medium Density	Residential Medium Density	0.14		5 12	F	1	Above Moderate	Vacant	Existing Neighborhoods North of Shaw	No	No

					TABLE B-1 S	SITES IN	/ENTORY (2013-2	2023 RHNA)				
					Zoning	Zoning	•	´				Environment	t Infrastructur
04- T	4.5%	Zone	7		Acre Min.	Max.	Density Used for	Minimum	Affordability	Evisting U.s.	Development Area	al	e
Site Type	APN 4040830	Code	,,,,,,,,,,,,,,,,,,,,,,,		s Density	Density	Capacity	Capacity	Level	Existing Use	Development Area Existing Neighborhoods North	Constraints	Constraints
Vacant	1 3030510	RS-5	Density Residential Single Family, Medium	Density Residential Medium	0.20 5	5 12	5	1	Above Moderate	Vacant	of Shaw Existing Neighborhoods North	No	No
Vacant	4 3030311	RS-5	Density Residential Single Family, Medium	Density Residential Medium	0.15 5	5 12	5	1	Above Moderate	Vacant	of Shaw Existing Neighborhoods North	No	No
Vacant	0	RS-5	Density	Density	0.14 5	5 12	5	1	Above Moderate	Vacant	of Shaw	No	No
Vacant	3030313 3	RS-5	Residential Single Family, Medium Density	Residential Medium Density	0.16 5	5 12	5	1	Above Moderate	Vacant	Existing Neighborhoods North of Shaw	No	No
	3030413	RS-5	Residential Single Family, Medium Density	Residential Medium Density	0.15 5	5 12			Above Moderate		Existing Neighborhoods North of Shaw	No	No
Vacant	303041X		Residential Single Family, Medium	Residential Medium			5				Existing Neighborhoods North	INU	
Vacant	1 5020732	RS-5	Density Residential Single Family, Medium	Density Residential Medium	0.15 5	5 12	5	1	Above Moderate	Vacant	of Shaw Existing Neighborhoods North	No	No
Vacant	2 5020861	RS-5	Density Residential Single Family, Medium	Density Residential Medium	0.46 5	5 12	5	2	Above Moderate	Vacant	of Shaw Existing Neighborhoods North	No	No
Vacant	2	RS-5	Density Residential Single Family, Medium	Density	0.40 5	5 12	5	2	Above Moderate	Vacant	of Shaw	No	No
Vacant	5020861 3	RS-5	Density	Residential Medium Density	0.49 5	5 12	5	2	Above Moderate	Vacant	Existing Neighborhoods North of Shaw	No	No
Vacant	5020731 9	RS-5	Residential Single Family, Medium Density	Residential Medium Density	0.43 5	5 12	5		Above Moderate	Vacant	Existing Neighborhoods North of Shaw	No	No
	4055101		Residential Single Family, Medium	Residential Medium							Existing Neighborhoods North		
Vacant	1S 4055101	RS-5	Density Residential Single Family, Medium	Density Residential Medium	0.51 5	5 12	5		Above Moderate	Vacant	of Shaw Existing Neighborhoods North	No	No
Vacant	2S 4055220	RS-5	Density Residential Single Family, Medium	Density Residential Medium	0.46 5	5 12	5	2	Above Moderate	Vacant	of Shaw Existing Neighborhoods North	No	No
Vacant	8S 4026100	RS-5	Density	Density Residential Medium	0.46 5	5 12	5	2	Above Moderate	Vacant	of Shaw	No	No
Vacant	4	RS-5	Residential Single Family, Medium Density	Density	0.19 5	5 12	5	1	Above Moderate	Vacant	Existing Neighborhoods North of Shaw	No	No
Vacant	4026312 2	RS-5	Residential Single Family, Medium Density	Residential Medium Density	0.53 5	5 12	5	2	Above Moderate	Vacant	Existing Neighborhoods North of Shaw	No	No
	5780103	RS-5	Residential Single Family, Medium Density	Residential Medium	3.58 5	5 12	-		Above Moderate	Vacant	Existing Neighborhoods North of Shaw	No	No
Vacant	5790742		Residential Single Family, Medium	Density Residential Medium			0				Existing Neighborhoods North		
Vacant	8S 5790742	RS-5	Density Residential Single Family, Medium	Density Residential Medium	7.94 5	5 12	5	40	Above Moderate	Vacant	of Shaw Existing Neighborhoods North	No	No
Vacant	9S 5792922	RS-5	Density Residential Single Family, Medium	Density Residential Medium	6.48 5	5 12	5	32	Above Moderate	Vacant	of Shaw Existing Neighborhoods North	No	No
Vacant	0S	RS-5	Density	Density	0.13 5	5 12	5	1	Above Moderate	Vacant	of Shaw	No	No
Vacant	5792911 6S	RS-5	Residential Single Family, Medium Density	Residential Medium Density	0.13 5	5 12	5	1	Above Moderate	Vacant	Existing Neighborhoods North of Shaw	No	No
Vacant	5792911 7S	RS-5	Residential Single Family, Medium Density	Residential Medium Density	0.15 5	5 12	5		Above Moderate	Vacant	Existing Neighborhoods North of Shaw	No	No
	5792830		Residential Single Family, Medium	Residential Medium			5				Existing Neighborhoods North	NO	
Vacant	1S 5792830	RS-5	Density Residential Single Family, Medium	Density Residential Medium	0.14 5	5 12	5		Above Moderate	Vacant	of Shaw Existing Neighborhoods North	No	No
Vacant	2S 5792830	RS-5	Density Residential Single Family, Medium	Density Residential Medium	0.13 5	5 12	5	1	Above Moderate	Vacant	of Shaw Existing Neighborhoods North	No	No
Vacant	8S 5792830	RS-5	Density	Density	0.15 5	5 12	5	1	Above Moderate	Vacant	of Shaw	No	No
Vacant	9S 5792831	RS-5	Residential Single Family, Medium Density	Residential Medium Density	0.14 5	5 12	5	1	Above Moderate	Vacant	Existing Neighborhoods North of Shaw	No	No
Vacant	5792831 2S	RS-5	Residential Single Family, Medium Density	Residential Medium Density	0.13 5	5 12	5	1	Above Moderate	Vacant	Existing Neighborhoods North of Shaw	No	No
	5792831 3S		Residential Single Family, Medium	Residential Medium	0.13 5	5 12	u				Existing Neighborhoods North of Shaw	No	No
Vacant	5792831	RS-5	Density Residential Single Family, Medium	Density Residential Medium			5		Above Moderate		Existing Neighborhoods North		
Vacant	4S 5792831	RS-5	Density Residential Single Family, Medium	Density Residential Medium	0.14 5	5 12	5	1	Above Moderate	Vacant	of Shaw Existing Neighborhoods North	No	No
Vacant	5S 5792831	RS-5	Density Residential Single Family, Medium	Density Residential Medium	0.13 5	5 12	5	1	Above Moderate	Vacant	of Shaw Existing Neighborhoods North	No	No
Vacant	6S	RS-5	Density	Density	0.15 5	5 12	5	1	Above Moderate	Vacant	of Shaw	No	No
Vacant	5792831 7S	RS-5	Residential Single Family, Medium Density	Residential Medium Density	0.17 5	5 12	5	1	Above Moderate	Vacant	Existing Neighborhoods North of Shaw	No	No
Vacant	5792832 0S	RS-5	Residential Single Family, Medium Density	Residential Medium Density	0.14 5	5 12	5	1	Above Moderate	Vacant	Existing Neighborhoods North of Shaw	No	No
	5792832		Residential Single Family, Medium	Residential Medium							Existing Neighborhoods North		
Vacant	6S 5790748	RS-5	Density Residential Single Family, Medium	Density Residential Medium	0.14 5	5 12	5		Above Moderate	Vacant	of Shaw Existing Neighborhoods North	No	No
Vacant	3S 5792820	RS-5	Density Residential Single Family, Medium	Density Residential Medium	10.02 5	5 12	5	50	Above Moderate	Vacant	of Shaw Existing Neighborhoods North	No	No
Vacant	5S 5792822	RS-5	Density Residential Single Family, Medium	Density Residential Medium	0.15 5	5 12	5	1	Above Moderate	Vacant	of Shaw Existing Neighborhoods North	No	No
Vacant	2S	RS-5	Density	Density	0.13 5	5 12	5	1	Above Moderate	Vacant	of Shaw	No	No
Vacant	5792822 4S	RS-5	Residential Single Family, Medium Density	Residential Medium Density	0.13 5	5 12	5	1	Above Moderate	Vacant	Existing Neighborhoods North of Shaw	No	No
	5792822 6S	RS-5	Residential Single Family, Medium Density	Residential Medium	0.13 5	5 12	5		Above Moderate		Existing Neighborhoods North of Shaw	No	No
Vacant	5792822		Residential Single Family, Medium				5				Existing Neighborhoods North		
Vacant	7S 3107400	RS-5	Density Residential Single Family, Medium	Density Residential Medium	0.14 5	5 12	5		Above Moderate		of Shaw Existing Neighborhoods South	No	No
Vacant	8 3107400	RS-5	Density Residential Single Family, Medium	Density Residential Medium	5.29 5	5 12	5	26	Above Moderate	Vacant	of Shaw Existing Neighborhoods South	No	No
Vacant	9	RS-5	Density Residential Single Family, Medium	Density	8.72 5	5 12	5	44	Above Moderate	Vacant	of Shaw Downtown (Non-Vacant Land	No	No
Vacant	4491303 0	RS-5	Density	Downtown Neighborhoods	4.61 5	5 12	5	23	Above Moderate	Vacant	Infill)	No	No
Vacant	4493410 4	RS-5	Residential Single Family, Medium Density	Downtown Neighborhoods	0.25 5	5 12	F		Above Moderate		Downtown (Non-Vacant Land Infill)	No	No
	4493410		Residential Single Family, Medium								Downtown (Non-Vacant Land		
Vacant	9 4493411	RS-5	Density Residential Single Family, Medium	Downtown Neighborhoods	0.23 5	5 12	5		Above Moderate		Infill) Downtown (Non-Vacant Land	No	No
Vacant	0 4493121	RS-5	Density Residential Single Family, Medium	Downtown Neighborhoods	0.24 5	5 12	5	1	Above Moderate	Vacant	Infill) Downtown (Non-Vacant Land	No	No
Vacant	8	RS-5	Density	Downtown Neighborhoods	0.23 5	5 12	5	1	Above Moderate	Vacant	Infill)	No	No
Vacant	4493122	RS-5	Residential Single Family, Medium Density	Downtown Neighborhoods	0.44 5	5 12	5		Above Moderate	Vacant	Downtown (Non-Vacant Land Infill)	No	No

1				IAD	LE D-1 3	511 63 1111	/ENTORY (2013-	2023 RHNA)					
					Zoning	Zoning	•					Environment	Infrastructu
	Zone			Acre	Min.	Max.	Density Used for	Minimum	Affordability			al	е
Site Type	APN Code 5790743	Zoning Residential Single Family, Medium	General Plan Residential Medium	s	Density	Density	Capacity	Capacity	Level	Existing Use	Development Area Existing Neighborhoods North	Constraints	Constraint
Vacant	2S RS-5 5790745	Density Residential Single Family, Medium	Density Residential Medium	5.03	5	5 12	5	25	Above Moderate	Vacant	of Shaw Existing Neighborhoods North	No	No
/acant	4S RS-5	Density	Density	12.69	5	5 12	5	63	Above Moderate	Vacant	of Shaw	No	No
Vacant	3108110 1 RS-5	Residential Single Family, Medium Density	Residential Medium Density	0.14	5	5 12	5	1	Above Moderate	Vacant	Existing Neighborhoods South of Shaw	No	No
	3108141	Residential Single Family, Medium	Residential Medium				-				Existing Neighborhoods South		
Vacant	3 RS-5 3102805	Density Residential Single Family, Medium	Density Residential Medium	0.14	5	5 12		1	Above Moderate	Vacant	of Shaw Existing Neighborhoods South	No	No
Vacant	8 RS-5 3105721	Density Residential Single Family, Medium	Density Residential Medium	12.18	5	5 12	5	61	Above Moderate	Vacant	of Shaw Existing Neighborhoods South	No	No
Vacant	9 RS-5	Density	Density	0.22	5	5 12	5	1	Above Moderate	Vacant	of Shaw	No	No
Vacant	3107513 7T RS-5	Residential Single Family, Medium Density	Residential Medium Density	0.31	5	5 12	5	2	Above Moderate	Vacant	Existing Neighborhoods South of Shaw	No	No
	3107720	Residential Single Family, Medium	Residential Medium								Existing Neighborhoods South	NI-	
Vacant	1 RS-5 3107720	Density Residential Single Family, Medium	Density Residential Medium	0.15		5 12	5		Above Moderate		of Shaw Existing Neighborhoods South	No	No
Vacant	2 RS-5 3107720	Density Residential Single Family, Medium	Density Residential Medium	0.17	5	5 12	5	1	Above Moderate	Vacant	of Shaw Existing Neighborhoods South	No	No
Vacant	3 RS-5	Density	Density	0.20	5	5 12	5	1	Above Moderate	Vacant	of Shaw	No	No
Vacant	3120822 4 RS-5	Residential Single Family, Medium Density	Residential Medium Density	12.88	5	5 12	5	64	Above Moderate	Vacant	DA-4 West (West Growth Area South of Clinton)		No
	3120822	Residential Single Family, Medium	Residential Medium				-				South of Clinton) DA-4 West (West Growth Area		
Vacant	6 RS-5 5064704	Density Residential Single Family, Medium	Density Residential Medium	1.24	5	5 12	5	6	Above Moderate	Vacant	South of Clinton) Existing Neighborhoods North	No	No
Vacant	8S RS-5 5064303	Density Residential Single Family, Medium	Density Residential Medium	4.08	5	5 12	5	20	Above Moderate	Vacant	of Shaw Existing Neighborhoods North	No	No
Vacant	2S RS-5	Density	Density	0.18	5	5 12	5	1	Above Moderate	Vacant	of Shaw	No	No
Vacant	5064303 4S RS-5	Residential Single Family, Medium Density	Residential Medium Density	0.18	5	5 12	5	1	Above Moderate	Vacant	Existing Neighborhoods North of Shaw	No	No
	5064303	Residential Single Family, Medium	Residential Medium		, i i i i i i i i i i i i i i i i i i i		5				Existing Neighborhoods North	110	
Vacant	5S RS-5 5064303	Density Residential Single Family, Medium	Density Residential Medium	0.18	5	5 12	5	1	Above Moderate	Vacant	of Shaw Existing Neighborhoods North	No	No
Vacant	6S RS-5	Density	Density	0.18	5	5 12	5	1	Above Moderate	Vacant	of Shaw	No	No
Vacant	5064303 7S RS-5	Residential Single Family, Medium Density	Residential Medium Density	0.18	5	5 12	5	1	Above Moderate	Vacant	Existing Neighborhoods North of Shaw	No	No
Vacant	5064303 8S RS-5	Residential Single Family, Medium Density	Residential Medium	0.21	5	5 12	-		Above Moderate		Existing Neighborhoods North of Shaw	No	No
Vacani	5061303	Residential Single Family, Medium	Density Residential Medium		5		5				Existing Neighborhoods North	INU	
Vacant	1S RS-5 5060100	Density Residential Single Family, Medium	Density Residential Medium	9.28	5	5 12		46	Above Moderate	Vacant	of Shaw Existing Neighborhoods North	No	No
Vacant	6T RS-5	Density	Density	7.80	5	5 12	5	39	Above Moderate	Vacant	of Shaw	No	No
Vacant	5060100 7T RS-5	Residential Single Family, Medium Density	Residential Medium Density	1.16	5	5 12	5	6	Above Moderate	Vacant	Existing Neighborhoods North of Shaw	No	No
	5060100	Residential Single Family, Medium	Residential Medium	0.81	5	5 12					Existing Neighborhoods North	No	
Vacant	8T RS-5 5061121	Density Residential Single Family, Medium	Density Residential Medium		0		5		Above Moderate	Vacant	of Shaw Existing Neighborhoods North	NO	No
Vacant	3 RS-5 5060761	Density Residential Single Family, Medium	Density Residential Medium	0.15	5	5 12	5	1	Above Moderate	Vacant	of Shaw Existing Neighborhoods North	No	No
Vacant	0 RS-5	Density	Density	0.15	5	5 12	5	1	Above Moderate	Vacant	of Shaw	No	No
Vacant	5120940 2 RS-5	Residential Single Family, Medium Density	Residential Medium Density	0.39	5	5 12	5	2	Above Moderate	Vacant	DA-1 North (West Growth Area North of Clinton)	No	No
	5050700	Residential Single Family, Medium	Residential Medium				-				DA-1 North (West Growth		
Vacant	5S RS-5 5050700	Density Residential Single Family, Medium	Density Residential Medium	1.14		5 12	5		Above Moderate		Area North of Clinton) DA-1 North (West Growth	No	No
Vacant	6S RS-5 5050704	Density Residential Single Family, Medium	Density Residential Medium	1.37	5	5 12	5	7	Above Moderate	Vacant	Area North of Clinton) DA-1 North (West Growth	No	No
Vacant	2S RS-5	Density	Density	1.15	5	5 12	5	6	Above Moderate	Vacant	Area North of Clinton)	No	No
Vacant	4790500 1 RS-5	Residential Single Family, Medium Density	Residential Medium Density	9.53	5	5 12	5	48	Above Moderate	Vacant	DA-1 South (Southwest Growth Area)	No	No
	4790500	Residential Single Family, Medium	Residential Medium								DA-1 South (Southwest		
Vacant	6 RS-5 4790500	Density Residential Single Family, Medium	Density Residential Medium	1.57	5	5 12	5	8	Above Moderate	Vacant	Growth Area) DA-1 South (Southwest	No	No
Vacant	8 RS-5 4772001	Density Residential Single Family, Medium	Density Residential Medium	1.57	5	5 12	5	8	Above Moderate	Vacant	Growth Area) DA-1 South (Southwest	No	No
Vacant	1 RS-5	Density	Density	0.18	5	5 12	5	1	Above Moderate	Vacant	Growth Area)	No	No
Vacant	4772001 5 RS-5	Residential Single Family, Medium Density	Residential Medium Density	0.17	5	5 12	5	1	Above Moderate	Vacant	DA-1 South (Southwest Growth Area)	No	No
	4772002	Residential Single Family, Medium	Residential Medium								DA-1 South (Southwest		
Vacant	0 RS-5 4772005	Density Residential Single Family, Medium	Density Residential Medium	0.17	5	5 12	5	1	Above Moderate	Vacant	Growth Area) DA-1 South (Southwest	No	No
Vacant	1T RS-5 4772005	Density Residential Single Family, Medium	Density	0.14	5	5 12	5	1	Above Moderate	Vacant	Growth Area) DA-1 South (Southwest	No	No
Vacant	2 RS-5	Density	Density	0.21	5	5 12	5	1	Above Moderate	Vacant	Growth Area)	No	No
Vacant	4772210 3 RS-5	Residential Single Family, Medium Density	Residential Medium Density	0.23	5	5 12	5	1	Above Moderate	Vacant	DA-1 South (Southwest Growth Area)	No	No
	4772120	Residential Single Family, Medium	Residential Medium								DA-1 South (Southwest		
Vacant	4 RS-5 4772221	Density Residential Single Family, Medium		0.31		5 12	5		Above Moderate		Growth Area) DA-1 South (Southwest	No	No
Vacant	8 RS-5 4772225	Density Residential Single Family, Medium	Density Residential Medium	0.16	5	5 12	5	1	Above Moderate	Vacant	Growth Area) DA-1 South (Southwest	No	No
Vacant	4 RS-5	Density	Density	0.22	5	5 12	5	1	Above Moderate	Vacant	Growth Area)	No	No
Vacant	4772225 9 RS-5	Residential Single Family, Medium Density	Residential Medium Density	0.16		5 12	F		Above Moderate		DA-1 South (Southwest Growth Area)	No	No
	4772226	Residential Single Family, Medium	Residential Medium				5				DA-1 South (Southwest		
Vacant	0 RS-5 4772227	Density Residential Single Family, Medium	Density Residential Medium	0.13	5	5 12	5	1	Above Moderate	Vacant	Growth Area) DA-1 South (Southwest	No	No
Vacant	1 RS-5	Density	Density Residential Medium	0.28	5	5 12	5	1	Above Moderate	Vacant	Growth Area)	No	No
Vacant	4771920 5 RS-5	Residential Single Family, Medium Density	Density	0.30	5	5 12	5	2	Above Moderate	Vacant	DA-1 South (Southwest Growth Area)	No	No
	4771920 7S RS-5	Residential Single Family, Medium Density	Residential Medium	0.14		5 12			Above Moderate		DA-1 South (Southwest Growth Area)		No
Vacant	4771920	Residential Single Family, Medium	Density Residential Medium	0.14	5	12	5	1	ADDAE MODELATE	vaudill	DA-1 South (Southwest	No	UNU

				TAB	LE B-1 S	SITES IN	/ENTORY (2013-	2023 RHNA)					
		7			Zoning	Zoning	Demaile Hand for						Infrastructur
Site Type	APN	Zone Code	Zoning General Plan	Acre s	Min. Density	Max. Density	Density Used for Capacity	Minimum Capacity	Affordability Level	Existing Use	Development Area	al Constraints	e Constraints
Vacant	4771940 1	RS-5	Residential Single Family, Medium Residential Medium Density Density	0.30	5	5 12	5	2	Above Moderate	Vacant	DA-1 South (Southwest Growth Area)	No	No
Vacant	4771940	RS-5	Residential Single Family, Medium Density Density	0.31	5	5 12	5		Above Moderate		DA-1 South (Southwest Growth Area)	No	No
	4771910		Residential Single Family, Medium Residential Medium								DA-1 South (Southwest		
Vacant	2S 4771931	RS-5	Density Density Residential Single Family, Medium Residential Medium	0.37	5	5 12	5	2	Above Moderate	Vacant	Growth Area) DA-1 South (Southwest	No	No
Vacant	0 4771931	RS-5	Density Density Residential Single Family, Medium Residential Medium	0.36	5	5 12	5	2	Above Moderate	Vacant	Growth Area) DA-1 South (Southwest	No	No
Vacant	3 4772110	RS-5	Density Density Residential Single Family, Medium Residential Medium	0.18	5	5 12	5	1	Above Moderate	Vacant	Growth Area) DA-1 South (Southwest	No	No
Vacant	9	RS-5	Density Density	0.36	5	5 12	5	2	Above Moderate	Vacant	Growth Area)	No	No
Vacant	4772111 5	RS-5	Residential Single Family, Medium Density Density	0.18	5	5 12	5	1	Above Moderate	Vacant	DA-1 South (Southwest Growth Area)	No	No
Vacant	4771331	RS-5	Residential Single Family, Medium Residential Medium Density Density	0.22		i 12	5		Above Moderate		DA-1 South (Southwest Growth Area)	No	No
	4771341		Residential Single Family, Medium Residential Medium								DA-1 South (Southwest		
Vacant	8 4771341	RS-5	Density Density Residential Single Family, Medium Residential Medium	0.19	5	5 12	5	1	Above Moderate	Vacant	Growth Area) DA-1 South (Southwest	No	No
Vacant	9 4771140	RS-5	Density Density Residential Single Family, Medium Residential Medium	0.19	5	5 12	5	1	Above Moderate	Vacant	Growth Area) DA-1 South (Southwest	No	No
Vacant	5	RS-5	Density	0.19	5	5 12	5	1	Above Moderate	Vacant	Growth Area)	No	No
Vacant	4771141 1	RS-5	Residential Single Family, Medium Residential Medium Density Density	0.17	5	5 12	5	1	Above Moderate	Vacant	DA-1 South (Southwest Growth Area)	No	No
Vacant	4771120 7	RS-5	Residential Single Family, Medium Density Density	0.62	5	5 12	F		Above Moderate	Vacant	DA-1 South (Southwest Growth Area)	No	No
	4771120		Residential Single Family, Medium Residential Medium				5				DA-1 South (Southwest		
Vacant	8 4771121	RS-5	Density Density Residential Single Family, Medium Residential Medium	0.23	5	5 12			Above Moderate		Growth Area) DA-1 South (Southwest	No	No
Vacant	0 4770600	RS-5	Density Density Residential Single Family, Medium	0.14	5	5 12	5	1	Above Moderate	Vacant	Growth Area) Downtown (Non-Vacant Land	No	No
Vacant	3	RS-5	Density Downtown Neighborhoo	is 9.53	5	5 12	5	48	Above Moderate	Vacant	Infill)	No	No
Vacant	4770600 4T	RS-5	Residential Single Family, Medium Density Downtown Neighborhood	is 4.17	5	5 12	5	21	Above Moderate	Vacant	Downtown (Non-Vacant Land Infill)	No	No
Vacant	4771611	RS-5	Residential Single Family, Medium Density Downtown Neighborhoo	is 0.36	5	5 12	5		Above Moderate	Vacant	Downtown (Non-Vacant Land Infill)	No	No
	4771810		Residential Single Family, Medium		3						Downtown (Non-Vacant Land		
Vacant	4771810	RS-5	Density Downtown Neighborhood Residential Single Family, Medium	is 0.38	5	5 12	5	2	Above Moderate	Vacant	Infill) Downtown (Non-Vacant Land	No	No
Vacant	2 4771810	RS-5	Density Downtown Neighborhood Residential Single Family, Medium	ds 0.20	5	5 12	5	1	Above Moderate	Vacant	Infill) Downtown (Non-Vacant Land	No	No
Vacant	3	RS-5	Density Downtown Neighborhoo	is 0.20	5	5 12	5	1	Above Moderate	Vacant	Infill)	No	No
Vacant	4771810 4	RS-5	Residential Single Family, Medium Density Downtown Neighborhood	is 0.20	5	5 12	5	1	Above Moderate	Vacant	Downtown (Non-Vacant Land Infill)	No	No
Vacant	4771810 5S	RS-5	Residential Single Family, Medium			5 12			Above Moderate		Downtown (Non-Vacant Land	No	No
	4771810		Residential Single Family, Medium		3						Downtown (Non-Vacant Land	INU	
Vacant	6 4771810	RS-5	Density Downtown Neighborhood Residential Single Family, Medium	is 0.31	5	5 12	5	2	Above Moderate	Vacant	Infill) Downtown (Non-Vacant Land	No	No
Vacant	7 4771811	RS-5	Density Downtown Neighborhood Residential Single Family, Medium	ds 0.41	5	5 12	5	2	Above Moderate	Vacant	Infill) Downtown (Non-Vacant Land	No	No
Vacant	2	RS-5	Density Downtown Neighborhoo	ds 0.15	5	5 12	5	1	Above Moderate	Vacant	Infill)	No	No
Vacant	4771820 2	RS-5	Residential Single Family, Medium Density Downtown Neighborhoo	is 0.41	5	5 12	5	2	Above Moderate	Vacant	Downtown (Non-Vacant Land Infill)	No	No
Vacant	4771820	RS-5	Residential Single Family, Medium Density Downtown Neighborhood		5	12	5		Above Moderate	Vacant	Downtown (Non-Vacant Land Infill)	No	No
	4771820		Residential Single Family, Medium								Downtown (Non-Vacant Land		
Vacant	5 4771820	RS-5	Density Downtown Neighborhood Residential Single Family, Medium	is 0.15	5	5 12	5	1	Above Moderate	Vacant	Infill) Downtown (Non-Vacant Land	No	No
Vacant	7 4771821	RS-5	Density Downtown Neighborhood Residential Single Family, Medium	is 0.19	5	5 12	5	1	Above Moderate	Vacant	Infill) Downtown (Non-Vacant Land	No	No
Vacant	2	RS-5	Density Downtown Neighborhoo	is 0.23	5	5 12	5	1	Above Moderate	Vacant	Infill)	No	No
Vacant	4771821 7	RS-5	Residential Single Family, Medium Density Downtown Neighborhoo	is 0.47	5	5 12	5	2	Above Moderate	Vacant	Downtown (Non-Vacant Land Infill)	No	No
Vacant	4771821 9	RS-5	Residential Single Family, Medium Density Downtown Neighborhoo	is 0.30	5	5 12	5		Above Moderate	Vacant	Downtown (Non-Vacant Land Infill)	No	No
	4810902		Residential Single Family, Medium Residential Medium								Existing Neighborhoods South		
Vacant	4 4810902	RS-5	Density Density Residential Single Family, Medium Residential Medium	5.79	5	5 12			Above Moderate	Vacant	of Shaw Existing Neighborhoods South	No	No
Vacant	6 4811200	RS-5	Density Density Residential Single Family, Medium Residential Medium	3.86	5	5 12	5	19	Above Moderate	Vacant	of Shaw Existing Neighborhoods South	No	No
Vacant	4	RS-5	Density Residential Single Family, Medium Residential Medium	17.22	5	5 12	5	86	Above Moderate	Vacant	of Shaw DA-1 North (West Growth	No	No
Vacant	3128141 7	RS-5	Density Density	0.16	5	5 12	5	1	Above Moderate	Vacant	Area North of Clinton)	No	No
Vacant	3128141 8	RS-5	Residential Single Family, Medium Residential Medium Density Density	0.14		5 12	5		Above Moderate		DA-1 North (West Growth Area North of Clinton)	No	No
	3121804		Residential Single Family, Medium Residential Medium								DA-4 West (West Growth Area	1	
Vacant	8S 4801201	RS-5	Density Density Residential Single Family, Medium Residential Medium	0.27		5 12			Above Moderate		South of Clinton) Existing Neighborhoods South	No	No
Vacant	2 4801201	RS-5	Density Density Residential Single Family, Medium Residential Medium	1.20	5	5 12	5	6	Above Moderate	Vacant	of Shaw Existing Neighborhoods South	No	No
Vacant	6 4732003	RS-5	Density Density Density Residential Medium	1.52	5	5 12	5	8	Above Moderate	Vacant	of Shaw Existing Neighborhoods South	No	No
Vacant	7	RS-5	Density	0.21	5	5 12	5	1	Above Moderate	Vacant	of Shaw	No	No
Vacant	4732003 8	RS-5	Residential Single Family, Medium Density Density	0.19	5	i 12	F		Above Moderate		Existing Neighborhoods South of Shaw	No	No
	4810204		Residential Single Family, Medium Residential Medium								Existing Neighborhoods South		
Vacant	7 3137982	RS-5	Density Density Residential Single Family, Medium Residential Medium	38.05		5 12	5		Above Moderate		of Shaw Existing Neighborhoods South	No	No
Vacant	5 3130600	RS-5	Density Density Residential Single Family, Medium Residential Medium	0.32	5	5 12	5	2	Above Moderate	Vacant	of Shaw Existing Neighborhoods South	No	No
Vacant	7	RS-5	Density	0.53	5	5 12	5	3	Above Moderate	Vacant	of Shaw	No	No
Vacant	3130600 8	RS-5	Residential Single Family, Medium Residential Medium Density Density	0.67		5 12	F		Above Moderate	Vacant	Existing Neighborhoods South of Shaw	No	No

				TABL	E B-1 S		/ENTORY (2013-	2023 RHNA)					
					Zoning	Zoning	•	· · · · · · · · · · · · · · · · · · ·				Environment	t Infrastructu
o:	Zone	_ .		Acre	Min.	Max.	Density Used for	Minimum	Affordability			al	e
Site Type	APN Code 3130600	Zoning Residential Single Family, Medium	General Plan Residential Medium	s	Density	Density	Capacity	Capacity	Level	Existing Use	Existing Neighborhoods South	Constraints	Constraint
Vacant	9 RS-5 3130601	Density Residential Single Family, Medium	Density Residential Medium	1.48	5	5 12	5	7	Above Moderate	Vacant	of Shaw Existing Neighborhoods South	No	No
Vacant	0 RS-5 3130601	Density Residential Single Family, Medium	Density Residential Medium	2.95	5	5 12	5	15	Above Moderate	Vacant	of Shaw Existing Neighborhoods South	No	No
Vacant	1 RS-5	Density	Density	3.23	5	5 12	5	16	Above Moderate	Vacant	of Shaw	No	No
Vacant	3138102 8 RS-5	Residential Single Family, Medium Density	Residential Medium Density	0.18	5	5 12	5	1	Above Moderate	Vacant	Existing Neighborhoods South of Shaw	No	No
Vacant	3138011 1 RS-5	Residential Single Family, Medium Density	Residential Medium Density	0.38		5 12	5		Above Moderate		Existing Neighborhoods South of Shaw	No	No
	4351622	Residential Single Family, Medium	Residential Medium								Existing Neighborhoods South		
Vacant	5 RS-5 4353330	Density Residential Single Family, Medium	Density Residential Medium	0.16	5	5 12			Above Moderate		of Shaw Existing Neighborhoods South	No	No
Vacant	1 RS-5 4352420	Density Residential Single Family, Medium	Density Residential Medium	0.15	5	5 12	5	1	Above Moderate	Vacant	of Shaw Existing Neighborhoods South	No	No
Vacant	9 RS-5 4352421	Density Residential Single Family, Medium	Density Residential Medium	0.16	5	5 12	5	1	Above Moderate	Vacant	of Shaw Existing Neighborhoods South	No	No
Vacant	0 RS-5 4353030	Density	Density	0.15	5	5 12	5	1	Above Moderate	Vacant	of Shaw	No	No
Vacant	7 RS-5	Residential Single Family, Medium Density	Residential Medium Density	0.15	5	5 12	5	1	Above Moderate	Vacant	Existing Neighborhoods South of Shaw	No	No
Vacant	4502803 7 RS-5	Residential Single Family, Medium Density	Downtown Neighborhoods	0.35	F	5 12	5	2	Above Moderate	Vacant	Downtown (Non-Vacant Land Infill)	No	No
Vacant	4330902 1S RS-5	Residential Single Family, Medium Density	Residential Medium Density	2.21		5 12	5		Above Moderate		DA-1 North (West Growth Area North of Clinton)	No	No
	4781132	Residential Single Family, Medium									Downtown (Non-Vacant Land	INC	
Vacant	8 RS-5 4803523	Density Residential Single Family, Medium	Downtown Neighborhoods Residential Medium	0.42	5	5 12	5	2	Above Moderate	Vacant	Infill) Existing Neighborhoods South	No	No
Vacant	1 RS-5 4803531	Density Residential Single Family, Medium	Density Residential Medium	0.37	5	5 12		2	Above Moderate	Vacant	of Shaw Existing Neighborhoods South	No	No
Vacant	4 RS-5 4803211	Density Residential Single Family, Medium	Density Residential Medium	0.51	5	5 12	5	3	Above Moderate	Vacant	of Shaw Existing Neighborhoods South	No	No
Vacant	0 RS-5	Density	Density	1.16	5	5 12	5	6	Above Moderate	Vacant	of Shaw	No	No
Vacant	4800301 8 RS-5	Residential Single Family, Medium Density	Residential Medium Density	0.96	5	5 12	5	5	Above Moderate	Vacant	Existing Neighborhoods South of Shaw	No	No
Vacant	4800303 5 RS-5	Residential Single Family, Medium Density	Residential Medium Density	1.90	F	5 12	6		Above Moderate	Vacant	Existing Neighborhoods South of Shaw	No	No
	4802450	Residential Single Family, Medium	Residential Medium								Existing Neighborhoods South		
Vacant	4 RS-5 4180913	Density Residential Single Family, Medium	Density Residential Medium	0.14	5	5 12	5	1	Above Moderate	Vacant	of Shaw Existing Neighborhoods North	No	No
Vacant	1 RS-5 4180913	Density Residential Single Family, Medium	Density Residential Medium	0.16	5	5 12	5	1	Above Moderate	Vacant	of Shaw Existing Neighborhoods North	No	No
Vacant	4 RS-5 4180913	Density Residential Single Family, Medium	Density Residential Medium	0.15	5	5 12	5	1	Above Moderate	Vacant	of Shaw Existing Neighborhoods North	No	No
Vacant	5 RS-5	Density	Density	0.15	5	5 12	5	1	Above Moderate	Vacant	of Shaw	No	No
Vacant	4180913 6 RS-5	Residential Single Family, Medium Density	Residential Medium Density	0.15	5	5 12	5	1	Above Moderate	Vacant	Existing Neighborhoods North of Shaw	No	No
Vacant	4182621 2 RS-5	Residential Single Family, Medium Density	Residential Medium Density	0.17	F	5 12	6		Above Moderate		Existing Neighborhoods North of Shaw	No	No
	3291620	Residential Single Family, Medium	Residential Medium				3				DA-1 South (Southwest		
Vacant	1 RS-5 3291620	Density Residential Single Family, Medium	Density Residential Medium	0.34	5	5 12	5		Above Moderate		Growth Area) DA-1 South (Southwest	No	No
Vacant	6 RS-5 3291621	Density Residential Single Family, Medium	Density Residential Medium	0.14	5	5 12	5	1	Above Moderate	Vacant	Growth Area) DA-1 South (Southwest	No	No
Vacant	8 RS-5 3291622	Density Residential Single Family, Medium	Density Residential Medium	0.41	5	5 12	5	2	Above Moderate	Vacant	Growth Area) DA-1 South (Southwest	No	No
Vacant	0 RS-5	Density	Density	0.14	5	5 12	5	1	Above Moderate	Vacant	Growth Area)	No	No
Vacant	3291622 2 RS-5	Residential Single Family, Medium Density	Residential Medium Density	0.21	5	5 12	5	1	Above Moderate	Vacant	DA-1 South (Southwest Growth Area)	No	No
Vacant	3292003 8 RS-5	Residential Single Family, Medium Density	Residential Medium Density	0.15	F	5 12	5		Above Moderate		DA-1 South (Southwest Growth Area)	No	No
	3291610	Residential Single Family, Medium	Residential Medium								DA-1 South (Southwest		
Vacant	6 RS-5 3291611	Density Residential Single Family, Medium	Density Residential Medium	0.34	5	5 12			Above Moderate		Growth Area) DA-1 South (Southwest	No	No
Vacant	8 RS-5 3291612	Density Residential Single Family, Medium	Density Residential Medium	0.35	5	5 12	5	2	Above Moderate	Vacant	Growth Area) DA-1 South (Southwest	No	No
Vacant	1 RS-5 3291612	Density Residential Single Family, Medium	Density Residential Medium	0.40	5	5 12	5	2	Above Moderate	Vacant	Growth Area) DA-1 South (Southwest	No	No
Vacant	3 RS-5	Density	Density	0.99	5	5 12	5	5	Above Moderate	Vacant	Growth Area)	No	No
Vacant	3291612 4 RS-5	Residential Single Family, Medium Density	Residential Medium Density	0.50	5	5 12	5	2	Above Moderate	Vacant	DA-1 South (Southwest Growth Area)	No	No
Vacant	3291614 3 RS-5	Residential Single Family, Medium Density	Residential Medium Density	0.48	F	5 12	5		Above Moderate		DA-1 South (Southwest	No	No
	3291614	Residential Single Family, Medium	Residential Medium								Growth Area) DA-1 South (Southwest		
Vacant	5 RS-5 3281631	Residential Single Family, Medium	Residential Medium	0.14		5 12	5		Above Moderate		DA-1 South (Southwest	No	No
Vacant	0 RS-5 3281720	Density Residential Single Family, Medium	Density Residential Medium	0.14	5	5 12	5	1	Above Moderate	Vacant	Growth Area) DA-1 South (Southwest	No	No
Vacant	1 RS-5 3281720	Density Residential Single Family, Medium	Density	0.27	5	5 12	5	1	Above Moderate	Vacant	Growth Area) DA-1 South (Southwest	No	No
Vacant	8 RS-5	Density	Density	0.22	5	5 12	5	1	Above Moderate	Vacant	Growth Area)	No	No
Vacant	3281611 8 RS-5	Residential Single Family, Medium Density	Density	0.19	5	5 12	5	1	Above Moderate	Vacant	DA-1 South (Southwest Growth Area)	No	No
Vacant	3281502 1 RS-5	Residential Single Family, Medium Density	Residential Medium Density	0.49	F	5 12			Above Moderate		DA-1 South (Southwest Growth Area)	No	No
	3281710	Residential Single Family, Medium	Residential Medium				5				DA-1 South (Southwest		
Vacant	5 RS-5 3281712	Density Residential Single Family, Medium	Density Residential Medium	0.17		5 12	5		Above Moderate		Growth Area) DA-1 South (Southwest	No	No
Vacant	7 RS-5 3281850	Density Residential Single Family, Medium	Density	0.16	5	5 12	5	1	Above Moderate	Vacant	Growth Area) DA-1 South (Southwest	No	No
Vacant	6 RS-5	Density	Density	0.21	5	5 12	5	1	Above Moderate	Vacant	Growth Area)	No	No
Vacant	3281820 3 RS-5	Residential Single Family, Medium Density	Density	0.24	5	5 12	5	1	Above Moderate	Vacant	DA-1 South (Southwest Growth Area)	No	No
Vacant	4280500 5T RS-5	Residential Single Family, Medium Density	Residential Medium Density	1.83		5 12			Above Moderate		Existing Neighborhoods South of Shaw	No	No

					TABLE	B-1 SITES	S INV	/ENTORY (2013-2	2023 RHNA)					
					Zo	oning Zor	ning						Environment	Infrastructu
Site Type	APN	Zone Code	Zoning	General Plan		Min. Ma ensity Den	ax. Isity	Density Used for Capacity	Minimum Capacity	Affordability Level	Existing Use	Development Area	al Constraints	e Constraints
	4810803		Residential Single Family, Medium	Residential Medium		-						Existing Neighborhoods South		
Vacant	4540330	RS-5	Density Residential Single Family, Medium	Density Residential Medium	4.75	5	12	5	24	Above Moderate	Vacant	of Shaw Existing Neighborhoods South	No	No
Vacant	1T 4540422	RS-5	Density Residential Single Family, Medium	Density Residential Medium	0.26	5	12	5	1	Above Moderate	Vacant	of Shaw Existing Neighborhoods South	No	No
Vacant	8 4540542	RS-5	Density	Density	0.47	5	12	5	2	Above Moderate	Vacant	of Shaw	No	No
Vacant	8	RS-5	Residential Single Family, Medium Density	Residential Medium Density	0.50	5	12	5	2	Above Moderate	Vacant	Existing Neighborhoods South of Shaw	No	No
Vacant	4562412 2	RS-5	Residential Single Family, Medium Density	Residential Medium Density	0.66	5	12	5	3	Above Moderate	Vacant	Existing Neighborhoods South of Shaw	No	No
	4532240		Residential Single Family, Medium	Residential Medium		-		-				Existing Neighborhoods South		
Vacant	4532231	RS-5	Density Residential Single Family, Medium	Density Residential Medium	0.26	5	12	5		Above Moderate	Vacant	of Shaw Existing Neighborhoods South	No	No
Vacant	4 4532231	RS-5	Density Residential Single Family, Medium	Density Residential Medium	0.23	5	12	5	1	Above Moderate	Vacant	of Shaw Existing Neighborhoods South	No	No
Vacant	6 3132705	RS-5	Density Residential Single Family, Medium	Density Residential Medium	0.25	5	12	5	1	Above Moderate	Vacant	of Shaw Existing Neighborhoods South	No	No
Vacant	3	RS-5	Density	Density	1.61	5	12	5	8	Above Moderate	Vacant	of Shaw	No	No
Vacant	3132807 1	RS-5	Residential Single Family, Medium Density	Residential Medium Density	59.44	5	12	5	297	Above Moderate	Vacant	Existing Neighborhoods South of Shaw	No	No
	408153X	RS-5	Residential Single Family, Medium Density	Residential Medium Density	0.62	F	12	F		Above Moderate	Vacant	Existing Neighborhoods North of Shaw	No	No
Vacant	5100224		Residential Single Family, Medium	Residential Medium		5		5				DA-1 North (West Growth		
Vacant	4 5100212	RS-5	Density Residential Single Family, Medium	Density Residential Medium	0.88	5	12	5	4	Above Moderate	Vacant	Area North of Clinton) DA-1 North (West Growth	No	No
Vacant	9S 5100213	RS-5	Density Residential Single Family, Medium	Density Residential Medium	8.76	5	12	5	44	Above Moderate	Vacant	Area North of Clinton) DA-1 North (West Growth	No	No
Vacant	0	RS-5	Density	Density	8.47	5	12	5	42	Above Moderate	Vacant	Area North of Clinton)	No	No
Vacant	5103110 1	RS-5	Residential Single Family, Medium Density	Residential Medium Density	3.72	5	12	5	19	Above Moderate	Vacant	DA-1 North (West Growth Area North of Clinton)	No	No
Vacant	4631810	RS-5	Residential Single Family, Medium Density	Residential Medium Density	0.14	5	12	-		Above Moderate	Vacant	Existing Neighborhoods South of Shaw	No	No
	4631711		Residential Single Family, Medium	Residential Medium		5		5				Existing Neighborhoods South		
Vacant	1 4630231	RS-5	Density Residential Single Family, Medium	Density Residential Medium	0.21	5	12	5	1	Above Moderate	Vacant	of Shaw Existing Neighborhoods South	No	No
Vacant	3 4064521	RS-5	Density Residential Single Family, Medium	Density Residential Medium	2.88	5	12	5	14	Above Moderate	Vacant	of Shaw Existing Neighborhoods North	No	No
Vacant	9S	RS-5	Density	Density	0.26	5	12	5	1	Above Moderate	Vacant	of Shaw	No	No
Vacant	5105140 1	RS-5	Residential Single Family, Medium Density	Residential Medium Density	0.16	5	12	5	1	Above Moderate	Vacant	DA-1 North (West Growth Area North of Clinton)	No	No
	5105140		Residential Single Family, Medium Density	Residential Medium		6	12	5			Vacant	DA-1 North (West Growth Area North of Clinton)	No	
Vacant	5105140	RS-5	Residential Single Family, Medium	Density Residential Medium	0.14	5		5		Above Moderate	Vacant	DA-1 North (West Growth		No
Vacant	3 5105140	RS-5	Density Residential Single Family, Medium	Density Residential Medium	0.14	5	12	5	1	Above Moderate	Vacant	Area North of Clinton) DA-1 North (West Growth	No	No
Vacant	4 5105140	RS-5	Density Residential Single Family, Medium	Density Residential Medium	0.15	5	12	5	1	Above Moderate	Vacant	Area North of Clinton) DA-1 North (West Growth	No	No
Vacant	5	RS-5	Density	Density	0.15	5	12	5	1	Above Moderate	Vacant	Area North of Clinton)	No	No
Vacant	5105140 6	RS-5	Residential Single Family, Medium Density	Residential Medium Density	0.15	5	12	5	1	Above Moderate	Vacant	DA-1 North (West Growth Area North of Clinton)	No	No
Vacant	5105140 7	RS-5	Residential Single Family, Medium Density	Residential Medium Density	0.25	5	12	5	1	Above Moderate	Vacant	DA-1 North (West Growth Area North of Clinton)	No	No
	5105140		Residential Single Family, Medium	Residential Medium		-		5				DA-1 North (West Growth		
Vacant	8 5105140	RS-5	Density Residential Single Family, Medium	Density Residential Medium	0.21	5	12	5		Above Moderate	Vacant	Area North of Clinton) DA-1 North (West Growth	No	No
Vacant	9 5105141	RS-5	Density Residential Single Family, Medium	Density Residential Medium	0.25	5	12	5	1	Above Moderate	Vacant	Area North of Clinton) DA-1 North (West Growth	No	No
Vacant	0 5105141	RS-5	Density	Density	0.15	5	12	5	1	Above Moderate	Vacant	Area North of Clinton)	No	No
Vacant	1	RS-5	Residential Single Family, Medium Density	Residential Medium Density	0.15	5	12	5	1	Above Moderate	Vacant	DA-1 North (West Growth Area North of Clinton)	No	No
Vacant	5105141	RS-5	Residential Single Family, Medium Density	Residential Medium Density	0.15	5	12	5	1	Above Moderate	Vacant	DA-1 North (West Growth Area North of Clinton)	No	No
	5105142		Residential Single Family, Medium	Residential Medium		-						DA-1 North (West Growth		
Vacant	5105142	RS-5	Density Residential Single Family, Medium	Density Residential Medium	0.15	5	12	5		Above Moderate	Vacant	Area North of Clinton) DA-1 North (West Growth	No	No
Vacant	1 5105142	RS-5	Density Residential Single Family, Medium	Density Residential Medium	0.15	5	12	5	1	Above Moderate	Vacant	Area North of Clinton) DA-1 North (West Growth	No	No
Vacant	2 5100302	RS-5	Density	Density Residential Medium	0.16	5	12	5	1	Above Moderate	Vacant	Area North of Clinton) DA-1 North (West Growth	No	No
Vacant	3	RS-5	Residential Single Family, Medium Density	Density	2.67	5	12	5	13	Above Moderate	Vacant	Area North of Clinton)	No	No
Vacant	5105130 1	RS-5	Residential Single Family, Medium Density	Residential Medium Density	0.15	5	12	5	1	Above Moderate	Vacant	DA-1 North (West Growth Area North of Clinton)	No	No
	5105130		Residential Single Family, Medium	Residential Medium		F		-				DA-1 North (West Growth		
Vacant	2 5105130	RS-5		Density Residential Medium	0.14	5	12	5		Above Moderate		Area North of Clinton) DA-1 North (West Growth	No	No
Vacant	3 5105130	RS-5	Density Residential Single Family, Medium	Density Residential Medium	0.14	5	12	5	1	Above Moderate	Vacant	Area North of Clinton) DA-1 North (West Growth	No	No
Vacant	4 5105130	RS-5	Density Residential Single Family, Medium	Density Residential Medium	0.14	5	12	5	1	Above Moderate	Vacant	Area North of Clinton) DA-1 North (West Growth	No	No
Vacant	5	RS-5	Density	Density	0.14	5	12	5	1	Above Moderate	Vacant	Area North of Clinton)	No	No
Vacant	5105130 6	RS-5	Residential Single Family, Medium Density	Residential Medium Density	0.14	5	12	5	1	Above Moderate	Vacant	DA-1 North (West Growth Area North of Clinton)	No	No
Vacant	5105130 7	RS-5	Residential Single Family, Medium Density	Residential Medium Density	0.14	F	12	-		Above Moderate		DA-1 North (West Growth Area North of Clinton)	No	No
	7 5105130		Residential Single Family, Medium	Residential Medium		5		5				DA-1 North (West Growth		
Vacant	8 5105130	RS-5	Density Residential Single Family, Medium	Density Residential Medium	0.14	5	12	5	1	Above Moderate	Vacant	Area North of Clinton) DA-1 North (West Growth	No	No
Vacant	9 5105131	RS-5	Density Residential Single Family, Medium	Density Residential Medium	0.19	5	12	5	1	Above Moderate	Vacant	Area North of Clinton) DA-1 North (West Growth	No	No
Vacant	0	RS-5	Density	Density	0.16	5	12	5	1	Above Moderate	Vacant	Area North of Clinton)	No	No
Vacant	5105131 1	RS-5	Residential Single Family, Medium Density	Residential Medium Density	0.13	5	12	5	1	Above Moderate	Vacant	DA-1 North (West Growth Area North of Clinton)	No	No
	5105131		Residential Single Family, Medium	Residential Medium		- 1	. =	0				DA-1 North (West Growth	1	

					TABL	.E B-1 S		ENTORY (2013-	2023 RHNA)	-				<u> </u>
						Zoning	Zoning						Environment	Infrastructur
Site Type	APN	Zone Code	Zoning	General Plan	Acre	Min. Density	Max. Density	Density Used for Capacity	Minimum Capacity	Affordability Level	Existing Use	Development Area	al Constraints	e Constraints
	5105131		Residential Single Family, Medium	Residential Medium	.	Density		oupacity				DA-1 North (West Growth		
Vacant	3 5105131	RS-5	Density Residential Single Family, Medium	Density Residential Medium	0.14	5	5 12	5	1	Above Moderate	Vacant	Area North of Clinton) DA-1 North (West Growth	No	No
Vacant	4 5105110	RS-5	Density Residential Single Family, Medium	Density Residential Medium	1.64	5	5 12	5	8	Above Moderate	Vacant	Area North of Clinton) DA-1 North (West Growth	No	No
Vacant	1	RS-5	Density	Density	0.18	5	5 12	5	1	Above Moderate	Vacant	Area North of Clinton)	No	No
Vacant	5105110 2	RS-5	Residential Single Family, Medium Density	Residential Medium Density	0.13	5	5 12	5	1	Above Moderate	Vacant	DA-1 North (West Growth Area North of Clinton)	No	No
	5105110		Residential Single Family, Medium	Residential Medium	0.14	-	5 12					DA-1 North (West Growth Area North of Clinton)	N	
Vacant	5105110	RS-5	Density Residential Single Family, Medium	Density Residential Medium		5				Above Moderate		DA-1 North (West Growth	No	No
Vacant	4 5105110	RS-5	Density Residential Single Family, Medium	Density Residential Medium	0.13	5	5 12	5	1	Above Moderate	Vacant	Area North of Clinton) DA-1 North (West Growth	No	No
Vacant	5 5105110	RS-5	Density Residential Single Family, Medium	Density Residential Medium	0.14	5	5 12	5	1	Above Moderate	Vacant	Area North of Clinton) DA-1 North (West Growth	No	No
Vacant	6	RS-5	Density	Density	0.13	5	5 12	5	1	Above Moderate	Vacant	Area North of Clinton)	No	No
Vacant	5105110 7	RS-5	Residential Single Family, Medium Density	Residential Medium Density	0.14	5	5 12	5	1	Above Moderate	Vacant	DA-1 North (West Growth Area North of Clinton)	No	No
	5105110		Residential Single Family, Medium	Residential Medium		-	5 12					DA-1 North (West Growth	No	
Vacant	5105110	RS-5	Density Residential Single Family, Medium	Density Residential Medium	0.13	5	12	5	1	Above Moderate	Vacant	Area North of Clinton) DA-1 North (West Growth	NO	No
Vacant	9 5105111	RS-5	Density Residential Single Family, Medium	Density Residential Medium	0.14	5	5 12	5	1	Above Moderate	Vacant	Area North of Clinton) DA-1 North (West Growth	No	No
Vacant	0	RS-5	Density	Density	0.13	5	5 12	5	1	Above Moderate	Vacant	Area North of Clinton)	No	No
Vacant	5105111 1	RS-5	Residential Single Family, Medium Density	Residential Medium Density	0.14	5	5 12	5	1	Above Moderate	Vacant	DA-1 North (West Growth Area North of Clinton)	No	No
Vacant	5105111	RS-5	Residential Single Family, Medium Density	Residential Medium Density	0.13	-	i 12			Above Moderate		DA-1 North (West Growth Area North of Clinton)	No	No
	5105111		Residential Single Family, Medium	Residential Medium		5						DA-1 North (West Growth		
Vacant	3 5105111	RS-5	Density Residential Single Family, Medium	Density Residential Medium	0.14	5	5 12	5	1	Above Moderate	Vacant	Area North of Clinton) DA-1 North (West Growth	No	No
Vacant	4	RS-5	Density Residential Single Family, Medium	Density	0.13	5	5 12	5	1	Above Moderate	Vacant	Area North of Clinton)	No	No
Vacant	5105111 5	RS-5	Density	Residential Medium Density	0.14	5	5 12	5	1	Above Moderate	Vacant	DA-1 North (West Growth Area North of Clinton)	No	No
Vacant	5105111	RS-5	Residential Single Family, Medium Density	Residential Medium Density	0.13	5	12	5	1	Above Moderate	Vacant	DA-1 North (West Growth Area North of Clinton)	No	No
	5102401		Residential Single Family, Medium	Residential Medium		Ų		,				DA-1 North (West Growth		
Vacant	1 5102401	RS-5	Density Residential Single Family, Medium	Density Residential Medium	0.21	5	5 12	5	1	Above Moderate	Vacant	Area North of Clinton) DA-1 North (West Growth	No	No
Vacant	2 5050501	RS-5	Density Residential Single Family, Medium	Density Residential Medium	0.21	5	5 12		1	Above Moderate	Vacant	Area North of Clinton) DA-1 North (West Growth	No	No
Vacant	1	RS-5	Density	Density	18.12	5	12	5	91	Above Moderate	Vacant	Area North of Clinton)	No	No
Vacant	5110110	RS-5	Residential Single Family, Medium Density	Residential Medium Density	9.77	5	5 12			Above Moderate	Vacant	DA-1 North (West Growth Area North of Clinton)	No	No
	5113620		Residential Single Family, Medium	Residential Medium				,				DA-1 North (West Growth		
Vacant	9 5113610	RS-5	Density Residential Single Family, Medium	Density Residential Medium	0.13	5	5 12		1	Above Moderate	Vacant	Area North of Clinton) DA-1 North (West Growth	No	No
Vacant	1 5110314	RS-5	Density Residential Single Family, Medium	Density Residential Medium	0.13	5	5 12	5	1	Above Moderate	Vacant	Area North of Clinton) DA-1 North (West Growth	No	No
Vacant	2S	RS-5	Density	Density	15.38	5	5 12	5	77	Above Moderate	Vacant	Area North of Clinton)	No	No
Vacant	3124300 1	RS-5	Residential Single Family, Medium Density	Residential Medium Density	4.16	5	5 12	5	21	Above Moderate	Vacant	DA-4 West (West Growth Area South of Clinton)	No	No
Vacant	3124300	RS-5	Residential Single Family, Medium Density	Residential Medium Density	9.60	-	5 12		40	Above Moderate	Vacant	DA-4 West (West Growth Area South of Clinton)	a No	No
	4420223		Residential Single Family, Medium	Residential Medium		Ų		,				DA-4 West (West Growth Area	1	
Vacant	2 4420224	RS-5	Density Residential Single Family, Medium	Density Residential Medium	3.89	5	5 12	5	19	Above Moderate	Vacant	South of Clinton) DA-4 West (West Growth Area	No	No
Vacant	6 4790403	RS-5	Density Residential Single Family, Medium	Density Residential Medium	4.91	5	5 12		25	Above Moderate	Vacant	South of Clinton)	No	No
Vacant	2	RS-5	Density	Density	1.18	5	12	5	6	Above Moderate	Vacant	DA-1 South (Southwest Growth Area)	No	No
Vacant	4811302 6	RS-5	Residential Single Family, Medium Density	Residential Medium Density	5.02	5	5 12	5	25	Above Moderate	Vacant	Existing Neighborhoods South of Shaw	No	No
	4802203		Residential Single Family, Medium	Residential Medium		Ų		,						
Vacant	4802203	RS-5	Density Residential Single Family, Medium	Density Residential Medium	0.61	5	5 12		3	Above Moderate	Vacant	South Industrial	No	No
Vacant	8 4740801	RS-5	Density Residential Single Family, Medium	Density Residential Medium	0.15	5	5 12	5	1	Above Moderate	Vacant	South Industrial Existing Neighborhoods South	No	No
Vacant	7	RS-5	Density	Density	0.20	5	5 12	5	i 1	Above Moderate	Vacant	of Shaw	No	No
Vacant	4740801 8	RS-5	Residential Single Family, Medium Density	Residential Medium Density	1.69	5	12	5	8	Above Moderate	Vacant	Existing Neighborhoods South of Shaw	No	No
	4810700		Residential Single Family, Medium	Residential Medium								Existing Neighborhoods South		
Vacant	4810700	RS-5	Density Residential Single Family, Medium	Density Residential Medium	4.75	5	5 12		24	Above Moderate	Vacant	of Shaw Existing Neighborhoods South	No	No
Vacant	4 4810701	RS-5	Density Residential Single Family, Medium	Density Residential Medium	1.25	5	5 12	5	6	Above Moderate	Vacant	of Shaw Existing Neighborhoods South	No	No
Vacant	7	RS-5	Density	Density	0.25	5	5 12	5	i 1	Above Moderate	Vacant	of Shaw	No	No
Vacant	4810702 2	RS-5	Density	Residential Medium Density	12.57	5	5 12	5	63	Above Moderate	Vacant	Existing Neighborhoods South of Shaw	No	No
	4622803		Residential Single Family, Medium	Residential Medium	0.21	-						Existing Neighborhoods South		
Vacant	4 3126503	RS-5	Density Residential Single Family, Medium			5	5 12	5		Above Moderate		of Shaw DA-4 West (West Growth Area		No
Vacant	5S 4460821	RS-5	Density Residential Single Family, Medium	Density Residential Medium	0.17	5	5 12	5	1	Above Moderate	Vacant	South of Clinton) Existing Neighborhoods South	No	No
Vacant	3	RS-5	Density	Density	0.21	5	5 12	5	1	Above Moderate	Vacant	of Shaw	No	No
Vacant	5790746 8S	RS-5	Residential Single Family, Medium Density	Residential Medium Density	32.02	5	5 12	5	160	Above Moderate	Vacant	Existing Neighborhoods North of Shaw	No	No
	5790747 8S	RS-5	Residential Single Family, Medium	Residential Medium	27.75	-	i 12			Above Moderate		Existing Neighborhoods North of Shaw	No	
Vacant	4770600		Density Residential Single Family, Medium	Density		5		5				Downtown (Non-Vacant Land	No	No
Vacant	4T 4790205	RS-5	Density Residential Single Family, Medium	Downtown Neighborhoods Residential Medium	3.54	5	5 12	5	18	Above Moderate	Vacant	Infill) DA-1 South (Southwest	No	No
Vacant	2	RS-5	Density	Density	0.21	5	5 12	5	1	Above Moderate	Vacant	Growth Area)	No	No
Vacant	3100413	RS-5	Residential Single Family, Medium Density	Residential Medium Density	4.81	5	5 12	5	24	Above Moderate	Vacant	Existing Neighborhoods South of Shaw	No	No

					TABL	.E B-1 S		VENTORY (2013-2	2023 RHNA))				
						Zoning	Zoning		,				Environment	t Infrastructur
044 Turns	APN	Zone	7	Orange Blan	Acre	Min.	Max.	Density Used for	Minimum	Affordability	Fuisting U.s.	Development Area	al	е
Site Type	4700810	Code	Zoning	General Plan	5	Density	Density	Capacity	Capacity	Level	Existing Use	Development Area Existing Neighborhoods South	Constraints	
Vacant	3T 4700810	CMX	Corridor/Center Mixed Use	Mixed Use Corridor/Center	0.36	16	30	16	6	Very Low/Low	Vacant	of Shaw Existing Neighborhoods South	No	No
Vacant	4T 4700810	CMX	Corridor/Center Mixed Use	Mixed Use Corridor/Center	0.14	16	30	16	2	Very Low/Low	Vacant	of Shaw Existing Neighborhoods South	No	No
Vacant	5T 4700810	СМХ	Corridor/Center Mixed Use	Mixed Use Corridor/Center	0.14	16	30	16	2	Very Low/Low	Vacant	of Shaw Existing Neighborhoods South	No	No
Vacant	6T 4740306	СМХ	Corridor/Center Mixed Use	Mixed Use Corridor/Center	0.37	16	30	16	6	Very Low/Low	Vacant	of Shaw Existing Neighborhoods South	No	No
Vacant	6	СМХ	Corridor/Center Mixed Use	Mixed Use Corridor/Center	6.75	16	30	16	108	Very Low/Low	Vacant	of Shaw	No	No
Vacant	4740307 2	СМХ	Corridor/Center Mixed Use	Mixed Use Corridor/Center	9.85	16	30	16	158	Very Low/Low	Vacant	Existing Neighborhoods South of Shaw	No	No
Vacant	4740307 8	СМХ	Corridor/Center Mixed Use	Mixed Use Corridor/Center	8.46	16	30	16	135	Very Low/Low	Vacant	Existing Neighborhoods South of Shaw	No	No
Vacant	4632522 0S	СМХ	Corridor/Center Mixed Use	Mixed Use Corridor/Center	0.67	16		16		Very Low/Low	Vacant	Existing Neighborhoods South of Shaw	No	No
Vacant	4632522	СМХ	Corridor/Center Mixed Use	Mixed Use Corridor/Center	1.98	16	30	16		Very Low/Low	Vacant	Existing Neighborhoods South of Shaw	No	No
	1S 4630601	CMX										Existing Neighborhoods South		
Vacant	4270812		Corridor/Center Mixed Use	Mixed Use Corridor/Center	2.42	16		16		Very Low/Low	Vacant	of Shaw Existing Neighborhoods South	No	No
Vacant	0 4251721	CMX	Corridor/Center Mixed Use	Mixed Use Corridor/Center	0.79	16	30	16		Very Low/Low	Vacant	of Shaw Existing Neighborhoods South	No	No
Vacant	7 4251721	CMX	Corridor/Center Mixed Use	Mixed Use Corridor/Center	0.69	16	30	16	11	Very Low/Low	Vacant	of Shaw Existing Neighborhoods South	No	No
Vacant	8 4280903	СМХ	Corridor/Center Mixed Use	Mixed Use Corridor/Center	0.80	16	30	16	13	Very Low/Low	Vacant	of Shaw BRT Corridors (Non-Vacant	No	No
Vacant	0 4091910	СМХ	Corridor/Center Mixed Use	Mixed Use Corridor/Center	1.00	16	30	16	16	Very Low/Low	Vacant	Land Infill) Existing Neighborhoods North	No	No
Vacant	5	СМХ	Corridor/Center Mixed Use	Mixed Use Corridor/Center	0.19	16	30	16	3	Very Low/Low	Vacant	of Shaw	No	No
Vacant	4091910 6	СМХ	Corridor/Center Mixed Use	Mixed Use Corridor/Center	0.19	16	30	16	3	Very Low/Low	Vacant	Existing Neighborhoods North of Shaw	No	No
Vacant	4091910 7	СМХ	Corridor/Center Mixed Use	Mixed Use Corridor/Center	0.19	16	30	16	3	Very Low/Low	Vacant	Existing Neighborhoods North of Shaw	No	No
Vacant	4091910 8	СМХ	Corridor/Center Mixed Use	Mixed Use Corridor/Center	0.19	16	30	16	9	Very Low/Low	Vacant	Existing Neighborhoods North of Shaw	No	No
Vacant	4091910	СМХ	Corridor/Center Mixed Use	Mixed Use Corridor/Center	0.19	16		16		Very Low/Low	Vacant	Existing Neighborhoods North of Shaw	No	No
	3030620											Existing Neighborhoods North		
Vacant	8 3030620	CMX	Corridor/Center Mixed Use	Mixed Use Corridor/Center	0.14	16		16		Very Low/Low	Vacant	of Shaw Existing Neighborhoods North	No	No
Vacant	9 3030621	CMX	Corridor/Center Mixed Use	Mixed Use Corridor/Center	0.14	16	30	16	2	Very Low/Low	Vacant	of Shaw Existing Neighborhoods North	No	No
Vacant	0 3030541	CMX	Corridor/Center Mixed Use	Mixed Use Corridor/Center	0.14	16	30	16	2	Very Low/Low	Vacant	of Shaw Existing Neighborhoods North	No	No
Vacant	7 3030541	СМХ	Corridor/Center Mixed Use	Mixed Use Corridor/Center	0.14	16	30	16	2	Very Low/Low	Vacant	of Shaw Existing Neighborhoods North	No	No
Vacant	8 4721611	СМХ	Corridor/Center Mixed Use	Mixed Use Corridor/Center	0.28	16	30	16	4	Very Low/Low	Vacant	of Shaw	No	No
Vacant	2	СМХ	Corridor/Center Mixed Use	Mixed Use Corridor/Center	0.31	16	30	16	5	Very Low/Low	Vacant	Existing Neighborhoods South of Shaw	No	No
Vacant	4721611 3	СМХ	Corridor/Center Mixed Use	Mixed Use Corridor/Center	0.31	16	30	16	5	Very Low/Low	Vacant	Existing Neighborhoods South of Shaw	No	No
Vacant	4721611 4	СМХ	Corridor/Center Mixed Use	Mixed Use Corridor/Center	0.32	16	30	16	5	Very Low/Low	Vacant	Existing Neighborhoods South of Shaw	No	No
Vacant	4721710 1	СМХ	Corridor/Center Mixed Use	Mixed Use Corridor/Center	0.31	16		16		Very Low/Low	Vacant	Existing Neighborhoods South of Shaw	No	No
	4721710	СМХ			0.31	16		16				Existing Neighborhoods South	No	
Vacant	4720215		Corridor/Center Mixed Use	Mixed Use Corridor/Center						Very Low/Low	Vacant	of Shaw Existing Neighborhoods South	N0	No
Vacant	8T 4720216	CMX	Corridor/Center Mixed Use	Mixed Use Corridor/Center	1.98	16	30	16		Very Low/Low	Vacant	of Shaw Existing Neighborhoods South	No	No
Vacant	0T 4720216	CMX	Corridor/Center Mixed Use	Mixed Use Corridor/Center	1.56	16	30	16	25	Very Low/Low	Vacant	of Shaw Existing Neighborhoods South	No	No
Vacant	1T 4632320	CMX	Corridor/Center Mixed Use	Mixed Use Corridor/Center	1.83	16	30	16	29	Very Low/Low	Vacant	of Shaw Existing Neighborhoods South	No	No
Vacant	7 4630401	СМХ	Corridor/Center Mixed Use	Mixed Use Corridor/Center	0.56	16	30	16	g	Very Low/Low	Vacant	of Shaw Existing Neighborhoods South	No	No
Vacant	7 4630504	СМХ	Corridor/Center Mixed Use	Mixed Use Corridor/Center	0.67	16	30	16	11	Very Low/Low	Vacant	of Shaw	No	No
Vacant	3	СМХ	Corridor/Center Mixed Use	Mixed Use Corridor/Center	5.09	16	30	16	81	Very Low/Low	Vacant	Existing Neighborhoods South of Shaw	No	No
Vacant	4250910 3	СМХ	Corridor/Center Mixed Use	Mixed Use Corridor/Center	0.34	16	30	16	6	Very Low/Low	Vacant	Existing Neighborhoods South of Shaw	No	No
Vacant	4700520 1T	NMX	Neighborhood Mixed Use	Downtown Corridor General	0.29	12	16	12	3	Moderate	Vacant	Downtown (Non-Vacant Land Infill)	No	No
	4700520 2T	NMX	Neighborhood Mixed Use	Downtown Corridor General	2.85	12		12		Moderate	Vacant	Downtown (Non-Vacant Land Infill)	No	No
Vacant	4700312			Downtown Neighborhood								Downtown (Non-Vacant Land	NU	
Vacant	4431822	NMX	Neighborhood Mixed Use	Center	0.47	12		12		Moderate	Vacant	Infill) BRT Corridors (Non-Vacant	No	No
Vacant	2 4431020	NMX	Neighborhood Mixed Use	Mixed Use Neighborhood	0.25			12		Moderate	Vacant	Land Infill) Existing Neighborhoods South	No	No
Vacant	1 4431020	NMX	Neighborhood Mixed Use	Mixed Use Neighborhood	0.12	12	16	12	1	Moderate	Vacant	of Shaw Existing Neighborhoods South	No	No
Vacant	2 4431020	NMX	Neighborhood Mixed Use	Mixed Use Neighborhood	0.12	12	16	12	1	Moderate	Vacant	of Shaw Existing Neighborhoods South	No	No
Vacant	3 4431020	NMX	Neighborhood Mixed Use	Mixed Use Neighborhood	0.12	12	16	12	1	Moderate	Vacant	of Shaw Existing Neighborhoods South	No	No
Vacant	4	NMX	Neighborhood Mixed Use	Mixed Use Neighborhood	0.13	12	16	12	2	Moderate	Vacant	of Shaw	No	No
Vacant	4240220 2	RMX	Regional Mixed Use	Mixed Use Regional	7.70	30	45	30	231	Very Low/Low	Vacant	BRT Corridors (Non-Vacant Land Infill)	No	No
Vacant	4173422 3	RMX	Regional Mixed Use	Mixed Use Regional	10.65	30		30		Very Low/Low	Mostly Vacant, small comm. use or large lot	BRT Corridors (Non-Vacant Land Infill)	No	No
Vacant	4180808	RMX	Regional Mixed Use	Mixed Use Regional	2.36	30				Very Low/Low	Vacant	Existing Neighborhoods North of Shaw	No	No

					TABL	.E B-1 S	ITES IN	/ENTORY (2013-2	2023 RHNA)					
						Zoning	Zoning							t Infrastructur
Site Type	APN	Zone Code	Zoning	General Plan	Acre s	Min. Density	Max. Density	Density Used for Capacity	Minimum Capacity	Affordability Level	Existing Use	Development Area	al Constraints	e Constraints
	4180808	RMX	Regional Mixed Use	Mixed Use Regional	1.47	30	45	30		Very Low/Low	Vacant	Existing Neighborhoods North of Shaw	No	No
Vacant	4180808		×									Existing Neighborhoods North		
Vacant	5 4180808	RMX	Regional Mixed Use	Mixed Use Regional	1.81	30	45	30	54	Very Low/Low	Vacant	of Shaw Existing Neighborhoods North	No	No
Vacant	6 4180808	RMX	Regional Mixed Use	Mixed Use Regional	1.55	30	45	30	47	Very Low/Low	Vacant	of Shaw Existing Neighborhoods North	No	No
Vacant	7	RMX	Regional Mixed Use	Mixed Use Regional	1.31	30	45	30	39	Very Low/Low	Vacant	of Shaw	No	No
Vacant	4180604 4	RMX	Regional Mixed Use	Mixed Use Regional	2.51	30	45	30	75	Very Low/Low	Vacant	BRT Corridors (Non-Vacant Land Infill)	No	No
Vacant	4700520 3T	RS-5	Residential Single Family, Medium Density	Downtown Neighborhoods	0.26	5	12	5	1	Above Moderate	Vacant	Downtown (Non-Vacant Land Infill)	No	No
	4700540 9T		Residential Single Family, Medium		0.51		12	5				Downtown (Non-Vacant Land Infill)	N-	
Vacant	4700541	RS-5	Density Residential Single Family, Medium	Downtown Neighborhoods		5		5		Above Moderate	Vacant	Downtown (Non-Vacant Land	INO	No
Vacant	0T 4700541	RS-5	Density Residential Single Family, Medium	Downtown Neighborhoods	0.25	5	12	5	1	Above Moderate	Vacant	Infill) Downtown (Non-Vacant Land	No	No
Vacant	1T 4700541	RS-5	Density Residential Single Family, Medium	Downtown Neighborhoods	0.25	5	12	5	1	Above Moderate	Vacant	Infill) Downtown (Non-Vacant Land	No	No
Vacant	2T	RS-5	Density	Downtown Neighborhoods	0.33	5	12	5	2	Above Moderate	Vacant	Infill)	No	No
Vacant	4700541 3T	RS-5	Residential Single Family, Medium Density	Downtown Neighborhoods	0.33	5	12	5	2	Above Moderate	Vacant	Downtown (Non-Vacant Land Infill)	No	No
Vacant	4700320	RS-5	Residential Single Family, Medium Density	Downtown Neighborhoods	0.68	5	12	5	3	Above Moderate	Vacant	Downtown (Non-Vacant Land Infill)	No	No
	4681310		Residential Single Family, Medium			J		5				Downtown (Non-Vacant Land		
Vacant	3 4681310	RS-5	Density Residential Single Family, Medium	Downtown Neighborhoods	0.31	5	12	5		Above Moderate	Vacant	Infill) Downtown (Non-Vacant Land	No	No
Vacant	4 4681310	RS-5	Density Residential Single Family, Medium	Downtown Neighborhoods	0.16	5	12	5	1	Above Moderate	Vacant	Infill) Downtown (Non-Vacant Land	No	No
Vacant	5	RS-5	Density	Downtown Neighborhoods	0.16	5	12	5	1	Above Moderate	Vacant	Infill)	No	No
Vacant	3261006 5	СМХ	Corridor/Center Mixed Use	Mixed Use Corridor/Center	8.87	16	30	16	142	Very Low/Low	Vacant	DA-1 South (Southwest Growth Area)	No	No
Vacant	5050606 8	СМХ	Corridor/Center Mixed Use	Mixed Use Corridor/Center	5.15	16	30	16		Very Low/Low	Vacant	DA-1 North (West Growth Area North of Clinton)	No	No
	5050601											DA-1 North (West Growth		
Vacant	7 5050603	CMX	Corridor/Center Mixed Use	Mixed Use Corridor/Center	20.31	16	30	16	325	Very Low/Low	Vacant	Area North of Clinton) DA-1 North (West Growth	No	No
Vacant	9 5050604	CMX	Corridor/Center Mixed Use	Mixed Use Corridor/Center	0.85	16	30	16	14	Very Low/Low	Vacant	Area North of Clinton) DA-1 North (West Growth	No	No
Vacant	0	СМХ	Corridor/Center Mixed Use	Mixed Use Corridor/Center	14.31	16	30	16	229	Very Low/Low	Vacant	Area North of Clinton)	No	No
Vacant	5050606 7	СМХ	Corridor/Center Mixed Use	Mixed Use Corridor/Center	9.20	16	30	16	147	Very Low/Low	Vacant	DA-1 North (West Growth Area North of Clinton)	No	No
	5080301	СМХ	Corridor/Center Mixed Use	Mixed Use Corridor/Center	22.38	16	30	16		Very Low/Low	Vacant	DA-1 North (West Growth Area North of Clinton)	No	No
Vacant	3160220											Existing Neighborhoods South		
Vacant	1 3280800	NMX	Neighborhood Mixed Use Residential Multi-Family, Urban	Mixed Use Neighborhood Residential Urban	10.32	12	16	12	124	Moderate	Vacant	of Shaw DA-1 South (Southwest	No	No
Vacant	2 3280800	RM-2	Neighborhood Residential Multi-Family, Urban	Neighborhood Residential Urban	9.88	16	30	16	158	Very Low/Low	Vacant	Growth Area) DA-1 South (Southwest	No	No
Vacant	3 4770303	RM-2	Neighborhood	Neighborhood	4.74	16	30	16	76	Very Low/Low	Vacant	Growth Area) DA-1 South (Southwest	No	No
Vacant	0S	RM-2	Residential Multi-Family, Urban Neighborhood	Residential Urban Neighborhood	4.71	16	30	16	75	Very Low/Low	Vacant	Growth Area)	No	No
Vacant	4770303 0S	RM-2	Residential Multi-Family, Urban Neighborhood	Residential Urban Neighborhood	9.73	16	30	16	156	Very Low/Low	Vacant	DA-1 South (Southwest Growth Area)	No	No
	4770302		Residential Multi-Family, Urban	Residential Urban								DA-1 South (Southwest		
Vacant	3161605	RM-2	Neighborhood Residential Multi-Family, Urban	Neighborhood Residential Urban	9.68	16	30	16		Very Low/Low	Vacant	Growth Area) DA-2 South (South of	No	No
Vacant	2 3161605	RM-2	Neighborhood Residential Multi-Family, Urban	Neighborhood Residential Urban	4.73	16	30	16	76	Very Low/Low	Vacant	California, East of Fowler) DA-2 South (South of	No	No
Vacant	3	RM-2	Neighborhood	Neighborhood	2.32	16	30	16	37	Very Low/Low	Vacant	California, East of Fowler)	No	No
Vacant	3160222 1	RM-2	Residential Multi-Family, Urban Neighborhood	Residential Urban Neighborhood	14.98	16	30	16	240	Very Low/Low	Vacant	Existing Neighborhoods South of Shaw	No	No
Vacant	3102010	RM-2	Residential Multi-Family, Urban Neighborhood	Residential Urban Neighborhood	18.77	16	30	16	300	Very Low/Low	Vacant	Existing Neighborhoods South of Shaw	No	No
	5120431		Residential Multi-Family, Urban	Residential Urban								DA-1 North (West Growth		
Vacant	7S 5120431	RM-2	Neighborhood Residential Multi-Family, Urban	Neighborhood Residential Urban	22.57	16	30	16		Very Low/Low	Vacant	Area North of Clinton) DA-1 North (West Growth	No	No
Vacant	8 5120431	RM-2	Neighborhood Residential Multi-Family, Urban	Neighborhood Residential Urban	4.96	16	30	16	79	Very Low/Low	Vacant	Area North of Clinton) DA-1 North (West Growth	No	No
Vacant	9	RM-2	Neighborhood Residential Multi-Family, Urban	Neighborhood	4.95	16	30	16	79	Very Low/Low	Vacant	Area North of Clinton)	No	No
Vacant	5050802 9S	RM-2	Neighborhood	Residential Urban Neighborhood	11.92	16	30	16	191	Very Low/Low	Vacant	DA-1 North (West Growth Area North of Clinton)	No	No
Vacant	3100208 6S	RM-2	Residential Multi-Family, Urban Neighborhood	Residential Urban Neighborhood	25.35	16	30	16	406	Very Low/Low	Vacant	Existing Neighborhoods South of Shaw	No	No
	5102100		Residential Multi-Family, Urban	Residential Urban	4.72							DA-1 North (West Growth Area North of Clinton)		
Vacant	4 5050600	RM-2	Neighborhood	Neighborhood		16	30	16		Very Low/Low	Vacant	DA-1 North (West Growth	No	No
Vacant	7 5050601	RMX	Regional Mixed Use	Mixed Use Regional	30.43	30	45	30	913	Very Low/Low	Vacant	Area North of Clinton) DA-1 North (West Growth	No	No
Vacant	6S 5050601	RMX	Regional Mixed Use	Mixed Use Regional	14.57	30	45	30	437	Very Low/Low	Vacant	Area North of Clinton) DA-1 North (West Growth	No	No
Vacant	9	RMX	Regional Mixed Use	Mixed Use Regional	16.52	30	45	30	496	Very Low/Low	Vacant	Area North of Clinton)	No	No
Vacant	5050603 6	RMX	Regional Mixed Use	Mixed Use Regional	2.34	30	45	30	70	Very Low/Low	Vacant	DA-1 North (West Growth Area North of Clinton)	No	No
	5050603											DA-1 North (West Growth		
Vacant	7 5050603	RMX	Regional Mixed Use	Mixed Use Regional	3.93	30	45	30		Very Low/Low	Vacant	Area North of Clinton) DA-1 North (West Growth	No	No
Vacant	8 3132704	RMX	Regional Mixed Use Residential Single Family, Low	Mixed Use Regional	2.30	30	45	30	69	Very Low/Low	Vacant	Area North of Clinton) DA-2 North (North of 180, East	No	No
Vacant	5	RS-3	Density Residential Single Family, Medium	Residential Low Density Residential Medium Low	28.85	0.2	3.5	0.2	6	Above Moderate	Vacant	of Clovis) Existing Neighborhoods South	No	No
Vacant	3160222 1	RS-4	Low Density	Density	21.82	4	6	4	76	Above Moderate	Vacant	of Shaw	No	No
Vacant	4640601	RS-4	Residential Single Family, Medium Low Density	Residential Medium Low Density	3.69		_			Above Moderate		DA-1 South (Southwest Growth Area)	No	No

					TABLE B-1	SITES IN	VENTORY (2013-	2023 RHNA)					
					Zonina	Zoning	Ì	· · · · · · · · · · · · · · · · · · ·				Environment	t Infrastructu
		Zone			Acre Min.	Max.	Density Used for	Minimum	Affordability			al	е
Site Type	APN 3130407	Code	Zoning Residential Single Family, Medium	General Plan Residential Medium Low	s Density	Density	Capacity	Capacity	Level	Existing Use	Development Area Existing Neighborhoods South	Constraints	Constraints
Vacant	9 4640701	RS-4	Low Density Residential Single Family, Medium	Density Residential Medium Low	11.61	4 6	i 4	41	Above Moderate	Vacant	of Shaw DA-1 South (Southwest	No	No
Vacant	0	RS-4	Low Density	Density	9.05	4 6	i 4	32	Above Moderate	Vacant	Growth Area) DA-1 South (Southwest	No	No
Vacant	4640701 1	RS-4	Residential Single Family, Medium Low Density	Residential Medium Low Density	9.05	4 6	4	32	Above Moderate	Vacant	DA-1 South (Southwest Growth Area)	No	No
	4640601		Residential Single Family, Medium	Residential Medium Low							DA-1 South (Southwest		
Vacant	3 3261002	RS-4	Low Density Residential Single Family, Medium	Density Residential Medium Low	13.07	4 6	4	46	Above Moderate	Vacant	Growth Area) DA-1 South (Southwest	No	No
Vacant	2 3261002	RS-4	Low Density Residential Single Family, Medium	Density Residential Medium Low	9.57	4 6	i 4	33	Above Moderate	Vacant	Growth Area) DA-1 South (Southwest	No	No
Vacant	4	RS-4	Low Density	Density	4.90	4 6	i 4	17	Above Moderate	Vacant	Growth Area)	No	No
Vacant	3261002 7	RS-4	Residential Single Family, Medium Low Density	Residential Medium Low Density	9.51	4 6	. 4	33	Above Moderate	Vacant	DA-1 South (Southwest Growth Area)	No	No
	3261005		Residential Single Family, Medium	Residential Medium Low							DA-1 South (Southwest		
Vacant	3261006	RS-4	Low Density Residential Single Family, Medium	Density Residential Medium Low	13.22	4 6	4		Above Moderate		Growth Area) DA-1 South (Southwest	No	No
Vacant	2 3261006	RS-4	Low Density Residential Single Family, Medium	Density Residential Medium Low	4.58	4 6	i 4	16	Above Moderate	Vacant	Growth Area) DA-1 South (Southwest	No	No
Vacant	4	RS-4	Low Density	Density	8.59	4 6	i 4	30	Above Moderate	Vacant	Growth Area)	No	No
Vacant	3261006	RS-4	Residential Single Family, Medium Low Density	Residential Medium Low Density	4.98	4 6		17	Above Moderate	Vacant	DA-1 South (Southwest Growth Area)	No	No
	3261006		Residential Single Family, Medium	Residential Medium Low							DA-1 South (Southwest		
Vacant	9 3107800	RS-4	Low Density Residential Single Family, Medium	Density Residential Medium Low	32.75	4 6	4	115	Above Moderate	Vacant	Growth Area) Existing Neighborhoods South	No	No
Vacant	1 3107800	RS-4	Low Density Residential Single Family, Medium	Density Residential Medium Low	0.16	4 6	i 4	1	Above Moderate	Vacant	of Shaw Existing Neighborhoods South	No	No
Vacant	2	RS-4	Low Density	Density	0.15	4 6	4	1	Above Moderate	Vacant	of Shaw	No	No
Vacant	3107800	RS-4	Residential Single Family, Medium Low Density	Residential Medium Low Density	0.15	4 6		1	Above Moderate	Vacant	Existing Neighborhoods South of Shaw	No	No
	3107800		Residential Single Family, Medium	Residential Medium Low		4 0	4				Existing Neighborhoods South	INU	
Vacant	4 3107800	RS-4	Low Density Residential Single Family, Medium	Density Residential Medium Low	0.15	4 6	4	1	Above Moderate	Vacant	of Shaw Existing Neighborhoods South	No	No
Vacant	5	RS-4	Low Density	Density	0.15	4 6	i 4	1	Above Moderate	Vacant	of Shaw	No	No
Vacant	3107800 6	RS-4	Residential Single Family, Medium Low Density	Residential Medium Low Density	0.15	4 6	4	1	Above Moderate	Vacant	Existing Neighborhoods South of Shaw	No	No
	3107800		Residential Single Family, Medium	Residential Medium Low	0.15	4 6				Vacant	Existing Neighborhoods South of Shaw	No	No
Vacant	3107800	RS-4	Low Density Residential Single Family, Medium	Density Residential Medium Low	0.15	4 0	4		Above Moderate	vacant	Existing Neighborhoods South	NO	INO
Vacant	8 3107800	RS-4	Low Density Residential Single Family, Medium	Density Residential Medium Low	0.15	4 6	i 4	1	Above Moderate	Vacant	of Shaw Existing Neighborhoods South	No	No
Vacant	9	RS-4	Low Density	Density	0.15	4 6	i 4	1	Above Moderate	Vacant	of Shaw	No	No
Vacant	3107801	RS-4	Residential Single Family, Medium Low Density	Residential Medium Low Density	0.15	4 6	. 4	1	Above Moderate	Vacant	Existing Neighborhoods South of Shaw	No	No
	3107801		Residential Single Family, Medium	Residential Medium Low							Existing Neighborhoods South		
Vacant	3107801	RS-4	Low Density Residential Single Family, Medium	Density Residential Medium Low	0.15	4 6	4	1	Above Moderate	Vacant	of Shaw Existing Neighborhoods South	No	No
Vacant	2 3107801	RS-4	Low Density Residential Single Family, Medium	Density Residential Medium Low	0.15	4 6	i 4	1	Above Moderate	Vacant	of Shaw Existing Neighborhoods South	No	No
Vacant	3	RS-4	Low Density	Density	0.15	4 6	i 4	1	Above Moderate	Vacant	of Shaw	No	No
Vacant	3107801 4	RS-4	Residential Single Family, Medium Low Density	Residential Medium Low Density	0.15	4 6	4	1	Above Moderate	Vacant	Existing Neighborhoods South of Shaw	No	No
	3107801		Residential Single Family, Medium	Residential Medium Low							Existing Neighborhoods South		
Vacant	3107801	RS-4	Low Density Residential Single Family, Medium	Density Residential Medium Low	0.15	4 6	4	1	Above Moderate	Vacant	of Shaw Existing Neighborhoods South	No	No
Vacant	6 3107801	RS-4	Low Density Residential Single Family, Medium	Density Residential Medium Low	0.15	4 6	i 4	1	Above Moderate	Vacant	of Shaw Existing Neighborhoods South	No	No
Vacant	7	RS-4	Low Density	Density	0.15	4 6	i 4	1	Above Moderate	Vacant	of Shaw	No	No
Vacant	3107801 8	RS-4	Residential Single Family, Medium Low Density	Residential Medium Low Density	0.18	4 6	. 4	1	Above Moderate	Vacant	Existing Neighborhoods South of Shaw	No	No
	3107801		Residential Single Family, Medium	Residential Medium Low							Existing Neighborhoods South		
Vacant	9 3107802	RS-4	Low Density Residential Single Family, Medium	Density Residential Medium Low	0.37	4 6	4	1	Above Moderate	Vacant	of Shaw Existing Neighborhoods South	No	No
Vacant	0 3107802	RS-4	Low Density Residential Single Family, Medium	Density Residential Medium Low	0.19	4 6	i 4	1	Above Moderate	Vacant	of Shaw Existing Neighborhoods South	No	No
Vacant	1	RS-4	Low Density	Density	0.19	4 6	i 4	1	Above Moderate	Vacant	of Shaw	No	No
Vacant	3107802 2	RS-4	Residential Single Family, Medium Low Density	Residential Medium Low Density	0.19	4 6		1	Above Moderate	Vacant	Existing Neighborhoods South of Shaw	No	No
	3107802		Residential Single Family, Medium	Residential Medium Low			4				Existing Neighborhoods South		
Vacant	3 3107802	RS-4	Low Density Residential Single Family, Medium	Density Residential Medium Low	0.19	4 6	4	1	Above Moderate	Vacant	of Shaw Existing Neighborhoods South	No	No
Vacant	4 3107802	RS-4	Low Density Residential Single Family, Medium	Density	0.22	4 6	i 4	1	Above Moderate	Vacant	of Shaw Existing Neighborhoods South	No	No
Vacant	5	RS-4	Low Density	Density	0.29	4 6	4	1	Above Moderate	Vacant	of Shaw	No	No
	3107802		Residential Single Family, Medium			4					Existing Neighborhoods South	No	No
Vacant	3107802	RS-4	Low Density Residential Single Family, Medium	Density Residential Medium Low	0.26	- 6	4		Above Moderate		of Shaw Existing Neighborhoods South	No	No
Vacant	7 3107802	RS-4	Low Density Residential Single Family, Medium	Density Residential Medium Low	0.26	4 6	4	1	Above Moderate	Vacant	of Shaw Existing Neighborhoods South	No	No
Vacant	8	RS-4	Low Density	Density	0.17	4 6	i 4	1	Above Moderate	Vacant	of Shaw	No	No
Vacant	3107802 9	RS-4	Residential Single Family, Medium Low Density	Residential Medium Low	0.15	4 6	. 4	1	Above Moderate	Vacant	Existing Neighborhoods South of Shaw	No	No
	3107803		Low Density Residential Single Family, Medium			4					Existing Neighborhoods South		
Vacant	3107803	RS-4	Low Density Residential Single Family, Medium		0.15	- 6	4		Above Moderate		of Shaw Existing Neighborhoods South	No	No
Vacant	1 3107803	RS-4	Low Density Residential Single Family, Medium	Density Residential Medium Low	0.15	4 6	4	1	Above Moderate	Vacant	of Shaw Existing Neighborhoods South	No	No
Vacant	2	RS-4	Low Density	Density	0.17	4 6	i 4	1	Above Moderate	Vacant	of Shaw	No	No
Vacant	3107803 3	RS-4	Residential Single Family, Medium	Residential Medium Low Density	0.17	4 6		. 1	Above Moderate	Vacant	Existing Neighborhoods South of Shaw	No	No
	3107803		Low Density Residential Single Family, Medium			1					Existing Neighborhoods South		
Vacant	4 3107803	RS-4	Low Density Residential Single Family, Medium	Density Residential Medium Low	0.15	4 6	4	1	Above Moderate	vacant	of Shaw Existing Neighborhoods South	No	No
Vacant	5	RS-4	Low Density	Density	0.18	4 6	. A	1 1	Above Moderate	Vacant	of Shaw	No	No

	TABLE B-1 SITES INVENTORY (2013-2023 RHNA)													
					Zoning	Zoning							t Infrastructur	
Site Type	APN	Zone Code	Zoning	General Plan	Acre Min. s Density	Max. Density	Density Used for Capacity	Minimum Capacity	Affordability Level	Existing Use	Development Area	al Constraints	e Constraints	
	3107803		Residential Single Family, Medium	Residential Medium Low			oupuony				Existing Neighborhoods South			
Vacant	3107803	RS-4	Low Density Residential Single Family, Medium	Density Residential Medium Low	0.17	4 6	4		Above Moderate	Vacant	of Shaw Existing Neighborhoods South	No	No	
Vacant	7 3107803	RS-4	Low Density Residential Single Family, Medium	Density Residential Medium Low	0.16	4 6	4	1	Above Moderate	Vacant	of Shaw Existing Neighborhoods South	No	No	
Vacant	8	RS-4	Low Density	Density	0.24	4 6	4	1	Above Moderate	Vacant	of Shaw	No	No	
Vacant	3107803 9	RS-4	Residential Single Family, Medium Low Density	Residential Medium Low Density	0.20	4 6	4	1	Above Moderate	Vacant	Existing Neighborhoods South of Shaw	No	No	
Vacant	3107804	RS-4	Residential Single Family, Medium Low Density	Residential Medium Low Density	0.15	4 6			Above Moderate	Vacant	Existing Neighborhoods South of Shaw	No	No	
	3107804		Residential Single Family, Medium	Residential Medium Low							Existing Neighborhoods South			
Vacant	1 3107804	RS-4	Low Density Residential Single Family, Medium	Density Residential Medium Low	0.15	4 6	4	1	Above Moderate	Vacant	of Shaw Existing Neighborhoods South	No	No	
Vacant	2 3107804	RS-4	Low Density Residential Single Family, Medium	Density Residential Medium Low	0.15 4	4 6	4	1	Above Moderate	Vacant	of Shaw Existing Neighborhoods South	No	No	
Vacant	3	RS-4	Low Density	Density	0.15	4 6	4	1	Above Moderate	Vacant	of Shaw	No	No	
Vacant	3107804 4	RS-4	Residential Single Family, Medium Low Density	Residential Medium Low Density	0.15	4 6	4	1	Above Moderate	Vacant	Existing Neighborhoods South of Shaw	No	No	
Vacant	3107804	RS-4	Residential Single Family, Medium Low Density	Residential Medium Low Density	0.17	4 6	4	1	Above Moderate	Vacant	Existing Neighborhoods South of Shaw	No	No	
	3107804		Residential Single Family, Medium	Residential Medium Low		4 0					Existing Neighborhoods South			
Vacant	6 3107804	RS-4	Low Density Residential Single Family, Medium	Density Residential Medium Low	0.17	4 6	4	1	Above Moderate	Vacant	of Shaw Existing Neighborhoods South	No	No	
Vacant	7 3107804	RS-4	Low Density Residential Single Family, Medium	Density Residential Medium Low	0.15	4 6	4	1	Above Moderate	Vacant	of Shaw Existing Neighborhoods South	No	No	
Vacant	8	RS-4	Low Density	Density	0.15	4 6	4	1	Above Moderate	Vacant	of Shaw	No	No	
Vacant	3107804 9	RS-4	Residential Single Family, Medium Low Density	Residential Medium Low Density	0.15	4 6	4	1	Above Moderate	Vacant	Existing Neighborhoods South of Shaw	No	No	
Vacant	3107805	RS-4	Residential Single Family, Medium Low Density	Residential Medium Low Density	0.14	4 6	4	0	Above Moderate	Vacant	Existing Neighborhoods South of Shaw	No	No	
	3107805		Residential Single Family, Medium	Residential Medium Low		. 0	4				Existing Neighborhoods South			
Vacant	1 3107805	RS-4	Low Density Residential Single Family, Medium	Density Residential Medium Low	0.28	4 6	4	1	Above Moderate	Vacant	of Shaw Existing Neighborhoods South	No	No	
Vacant	2 3107805	RS-4	Low Density Residential Single Family, Medium	Density Residential Medium Low	0.25	4 6	4	1	Above Moderate	Vacant	of Shaw Existing Neighborhoods South	No	No	
Vacant	3	RS-4	Low Density	Density	0.28	4 6	4	1	Above Moderate	Vacant	of Shaw	No	No	
Vacant	3107805 4	RS-4	Residential Single Family, Medium Low Density	Residential Medium Low Density	0.14	4 6	4	c	Above Moderate	Vacant	Existing Neighborhoods South of Shaw	No	No	
Vacant	3107805	RS-4	Residential Single Family, Medium Low Density	Residential Medium Low Density	0.15	4 6			Above Moderate	Vacant	Existing Neighborhoods South of Shaw	No	No	
	3107805		Residential Single Family, Medium	Residential Medium Low		4 0	4				Existing Neighborhoods South			
Vacant	6 3107805	RS-4	Low Density Residential Single Family, Medium	Density Residential Medium Low	0.15	4 6	4	1	Above Moderate	Vacant	of Shaw Existing Neighborhoods South	No	No	
Vacant	7 3107805	RS-4	Low Density Residential Single Family, Medium	Density Residential Medium Low	0.15	4 6	4	1	Above Moderate	Vacant	of Shaw Existing Neighborhoods South	No	No	
Vacant	8	RS-4	Low Density	Density	0.17	4 6	4	1	Above Moderate	Vacant	of Shaw	No	No	
Vacant	3107805 9	RS-4	Residential Single Family, Medium Low Density	Residential Medium Low Density	0.17	4 6	4	1	Above Moderate	Vacant	Existing Neighborhoods South of Shaw	No	No	
Vacant	3107806	RS-4	Residential Single Family, Medium Low Density	Residential Medium Low Density	0.15	4 6			Above Moderate	Vacant	Existing Neighborhoods South of Shaw	No	No	
	3107806		Residential Single Family, Medium	Residential Medium Low			4				Existing Neighborhoods South			
Vacant	1 3107806	RS-4	Low Density Residential Single Family, Medium	Density Residential Medium Low	0.15	4 6	4	1	Above Moderate	Vacant	of Shaw Existing Neighborhoods South	No	No	
Vacant	2 3107806	RS-4	Low Density Residential Single Family, Medium	Density Residential Medium Low	0.15 4	4 6	4	1	Above Moderate	Vacant	of Shaw Existing Neighborhoods South	No	No	
Vacant	3	RS-4	Low Density	Density	0.14	4 6	4	C	Above Moderate	Vacant	of Shaw	No	No	
Vacant	3107806 4	RS-4	Residential Single Family, Medium Low Density	Residential Medium Low Density	0.28	4 6	4	1	Above Moderate	Vacant	Existing Neighborhoods South of Shaw	No	No	
Vacant	3107806	RS-4	Residential Single Family, Medium Low Density	Residential Medium Low Density	0.25	4 6	4		Above Moderate		Existing Neighborhoods South of Shaw	No	No	
	3107806		Residential Single Family, Medium	Residential Medium Low							Existing Neighborhoods South			
Vacant	6 3107806	RS-4	Low Density Residential Single Family, Medium	Density Residential Medium Low	0.28	4 6	4	1	Above Moderate	Vacant	of Shaw Existing Neighborhoods South	No	No	
Vacant	7 3107806	RS-4	Low Density Residential Single Family, Medium	Density Residential Medium Low	0.16	4 6	4	1	Above Moderate	Vacant	of Shaw Existing Neighborhoods South	No	No	
Vacant	8	RS-4	Low Density Residential Single Family, Medium	Density	0.18	4 6	4	1	Above Moderate	Vacant	of Shaw	No	No	
Vacant	3107806 9	RS-4	Low Density	Residential Medium Low Density	0.18	4 6	4	1	Above Moderate	Vacant	Existing Neighborhoods South of Shaw	No	No	
Vacant	3107807	RS-4	Residential Single Family, Medium Low Density	Residential Medium Low Density	0.13	4 6	4	0	Above Moderate	Vacant	Existing Neighborhoods South of Shaw	No	No	
	3107807		Residential Single Family, Medium	Residential Medium Low							Existing Neighborhoods South			
Vacant	3107807	RS-4	Low Density Residential Single Family, Medium	Density Residential Medium Low	0.13	4 6	4	0	Above Moderate	Vacant	of Shaw Existing Neighborhoods South	No	No	
Vacant	2 3107807	RS-4	Low Density Residential Single Family, Medium	Density Residential Medium Low	0.13	4 6	4	C	Above Moderate	Vacant	of Shaw Existing Neighborhoods South	No	No	
Vacant	3107807	RS-4	Low Density Residential Single Family, Medium	Density	0.13	4 6	4	c	Above Moderate	Vacant	of Shaw	No	No	
Vacant	4	RS-4	Low Density Residential Single Family, Medium		0.12	4 6	4	c	Above Moderate	Vacant	Existing Neighborhoods South of Shaw	No	No	
Vacant	3107807 5	RS-4	Residential Single Family, Medium Low Density	Residential Medium Low Density	0.23	4 6	A		Above Moderate		Existing Neighborhoods South of Shaw	No	No	
	3107807		Residential Single Family, Medium	Residential Medium Low							Existing Neighborhoods South			
Vacant	7T 3102500	RS-4	Low Density Residential Single Family, Medium		0.51	4 6	4		Above Moderate		of Shaw Existing Neighborhoods South	NO	No	
Vacant	8S 3102502	RS-4	Low Density Residential Single Family, Medium	Density	19.35	4 6	4	68	Above Moderate	Vacant	of Shaw Existing Neighborhoods South	No	No	
Vacant	1	RS-4	Low Density	Density	1.09	4 6	4	4	Above Moderate	Vacant	of Shaw	No	No	
Vacant	3102502 2	RS-4	Residential Single Family, Medium Low Density	Residential Medium Low Density	18.72	4 6	4	66	Above Moderate	Vacant	Existing Neighborhoods South of Shaw	No	No	
Vacant	4770210	RS-4	Residential Single Family, Medium Low Density	Residential Medium Low Density	19.55	4 6	А		Above Moderate		DA-1 South (Southwest Growth Area)	No	No	
	4770211		Residential Single Family, Medium	Residential Medium Low		. 0	4				DA-1 South (Southwest			
Vacant	1 4770211	RS-4	Low Density Residential Single Family, Medium	Density Residential Medium Low	9.32 4	4 6	4		Above Moderate		Growth Area) DA-1 South (Southwest	No	No	
Vacant	4	RS-4	Low Density	Density	20.98	4 6	4	73	Above Moderate	Vacant	Growth Area)	No	No	

TABLE B-1 SITES INVENTORY (2013-2023 RHNA)													
		Zone			Zoning Acre Min.	Zoning Max.	Density Used for	Minimum	Affordability			al	Infrastructur e
Site Type	4770211	Code	Zoning Residential Single Family, Medium	General Plan Residential Medium Low	s Density	Density	Capacity	Capacity	Level	Existing Use	Development Area DA-1 South (Southwest	Constraints	Constraints
Vacant	9 4770212	RS-4	Low Density Residential Single Family, Medium	Density Residential Medium Low	17.07	4 6	4	60	Above Moderate	Vacant	Growth Area) DA-1 South (Southwest	No	No
Vacant	0	RS-4	Low Density	Density	34.23	4 6	4	120	Above Moderate	Vacant	Growth Area)	No	No
Vacant	4770212 4T	RS-4	Residential Single Family, Medium Low Density	Residential Medium Low Density	1.07	4 6	4	4	Above Moderate	Vacant	DA-1 South (Southwest Growth Area)	No	No
Vacant	4770212	RS-4	Residential Single Family, Medium Low Density	Residential Medium Low Density	7.06	4 6	4	25	Above Moderate	Vacant	DA-1 South (Southwest Growth Area)	No	No
	4420712		Residential Single Family, Medium	Residential Medium Low							DA-1 North (West Growth		
Vacant	3100522	RS-4	Low Density Residential Single Family, Medium	Density Residential Medium Low	4.71 4	4 0	4		Above Moderate		Area North of Clinton) DA-2 North (North of 180, East	No	No
Vacant	3 3280800	RS-4	Low Density Residential Single Family, Medium	Density Residential Medium	23.61	4 6	4	83	Above Moderate	Vacant	of Clovis) DA-1 South (Southwest	No	No
Vacant	1S 3280800	RS-5	Density Residential Single Family, Medium	Density Residential Medium	18.80	5 12	5	94	Above Moderate	Vacant	Growth Area) DA-1 South (Southwest	No	No
Vacant	2 3280800	RS-5	Density Residential Single Family, Medium	Density Residential Medium	9.81 5	5 12	5	49	Above Moderate	Vacant	Growth Area) DA-1 South (Southwest	No	No
Vacant	3	RS-5	Density	Density	9.79	5 12	5	49	Above Moderate	Vacant	Growth Area)	No	No
Vacant	3280800 4S	RS-5	Residential Single Family, Medium Density	Residential Medium Density	18.79	5 12	5	94	Above Moderate	Vacant	DA-1 South (Southwest Growth Area)	No	No
Vacant	3280800	RS-5	Residential Single Family, Medium Density	Residential Medium Density	19.68	5 12	5		Above Moderate	Vacant	DA-1 South (Southwest Growth Area)	No	No
	3280800		Residential Single Family, Medium	Residential Medium			5				DA-1 South (Southwest		
Vacant	6 3280800	RS-5	Density Residential Single Family, Medium	Density Residential Medium	19.68	5 12		98	Above Moderate	Vacant	Growth Area) DA-1 South (Southwest	No	No
Vacant	7 3280800	RS-5	Density Residential Single Family, Medium	Density Residential Medium	11.10 :	5 12	5	56	Above Moderate	Vacant	Growth Area) DA-1 South (Southwest	No	No
Vacant	9 4790202	RS-5	Density Residential Single Family, Medium	Density Residential Medium	6.66	5 12	5	33	Above Moderate	Vacant	Growth Area) DA-1 South (Southwest	No	No
Vacant	9	RS-5	Density	Density	9.50	5 12	5	47	Above Moderate	Vacant	Growth Area)	No	No
Vacant	4770301 5	RS-5	Residential Single Family, Medium Density	Residential Medium Density	14.85	5 12	5	74	Above Moderate	Vacant	DA-1 South (Southwest Growth Area)	No	No
Vacant	4770301	RS-5	Residential Single Family, Medium Density	Residential Medium Density	3.77	5 12	5	10	Above Moderate		DA-1 South (Southwest Growth Area)	No	No
	4770303		Residential Single Family, Medium	Residential Medium							DA-1 South (Southwest		
Vacant	0S 4770300	RS-5	Density Residential Single Family, Medium	Density Residential Medium	28.05	5 12	5	140	Above Moderate	Vacant	Growth Area) DA-1 South (Southwest	No	No
Vacant	3 4770300	RS-5	Density Residential Single Family, Medium	Density Residential Medium	0.25	5 12	5	1	Above Moderate	Vacant	Growth Area) DA-1 South (Southwest	No	No
Vacant	4	RS-5	Density	Density Residential Medium	19.35	5 12	5	97	Above Moderate	Vacant	Growth Area)	No	No
Vacant	3160222 1	RS-5	Residential Single Family, Medium Density	Density	34.78	5 12	5	174	Above Moderate	Vacant	Existing Neighborhoods South of Shaw	No	No
Vacant	4490600 6	RS-5	Residential Single Family, Medium Density	Residential Medium Density	6.68	5 12	5	33	Above Moderate	Vacant	DA-4 West (West Growth Area South of Clinton)	No	No
Vacant	3100410	RS-5	Residential Single Family, Medium Density	Residential Medium Density	46.46	5 12	-		Above Moderate		Existing Neighborhoods South of Shaw	No	No
	3100410		Residential Single Family, Medium	Residential Medium							Existing Neighborhoods South		
Vacant	7 5120432	RS-5	Density Residential Single Family, Medium	Density Residential Medium	12.10	5 12	5	61	Above Moderate	Vacant	of Shaw DA-1 North (West Growth	No	No
Vacant	3 5120432	RS-5	Density Residential Single Family, Medium	Density Residential Medium	28.69	5 12	5	143	Above Moderate	Vacant	Area North of Clinton) DA-1 North (West Growth	No	No
Vacant	4 5120432	RS-5	Density Residential Single Family, Medium	Density Residential Medium	4.78	5 12	5	24	Above Moderate	Vacant	Area North of Clinton) DA-1 North (West Growth	No	No
Vacant	5	RS-5	Density	Density	4.78	5 12	5	24	Above Moderate	Vacant	Area North of Clinton)	No	No
Vacant	5120432 6	RS-5	Residential Single Family, Medium Density	Residential Medium Density	40.94	5 12	5	205	Above Moderate	Vacant	DA-1 North (West Growth Area North of Clinton)	No	No
Vacant	5120432	RS-5	Residential Single Family, Medium Density	Residential Medium Density	19.11	5 12	5	06	Above Moderate	Vacant	DA-1 North (West Growth Area North of Clinton)	No	No
	5120432		Residential Single Family, Medium	Residential Medium			5				DA-1 North (West Growth		
Vacant	5120431	RS-5	Density Residential Single Family, Medium	Density Residential Medium	19.11	5 12	5	96	Above Moderate	Vacant	Area North of Clinton) DA-1 North (West Growth	No	No
Vacant	2S 5120431	RS-5	Density Residential Single Family, Medium	Density Residential Medium	19.12 (5 12	5	96	Above Moderate	Vacant	Area North of Clinton) DA-1 North (West Growth	No	No
Vacant	3S 5120431	RS-5	Density Residential Single Family, Medium	Density Residential Medium	19.13	5 12	5	96	Above Moderate	Vacant	Area North of Clinton) DA-1 North (West Growth	No	No
Vacant	4	RS-5	Density	Density	19.14	5 12	5	96	Above Moderate	Vacant	Area North of Clinton)	No	No
Vacant	5120431 5	RS-5	Residential Single Family, Medium Density	Residential Medium Density	9.57	5 12	5	48	Above Moderate	Vacant	DA-1 North (West Growth Area North of Clinton)	No	No
Vacant	5120431	RS-5	Residential Single Family, Medium Density	Residential Medium Density	9.57	5 12			Above Moderate	Vacant	DA-1 North (West Growth Area North of Clinton)	No	No
	5120431		Residential Single Family, Medium	Residential Medium			5				DA-1 North (West Growth		
Vacant	7S 5120431	RS-5	Density Residential Single Family, Medium	Density Residential Medium	5.79	5 12	5	29	Above Moderate	Vacant	Area North of Clinton) DA-1 North (West Growth	No	No
Vacant	8 5120431	RS-5	Density Residential Single Family, Medium	Density Residential Medium	4.61	5 12	5	23	Above Moderate	Vacant	Area North of Clinton) DA-1 North (West Growth	No	No
Vacant	9 5120432	RS-5	Density Residential Single Family, Medium	Density Residential Medium	4.62	5 12	5	23	Above Moderate	Vacant	Area North of Clinton) DA-1 North (West Growth	No	No
Vacant	0	RS-5	Density	Density	4.63	5 12	5	23	Above Moderate	Vacant	Area North (West Growth DA-1 North of Clinton) DA-1 North (West Growth	No	No
Vacant	5120432 1	RS-5	Residential Single Family, Medium Density	Residential Medium Density	4.64	5 12	5	23	Above Moderate	Vacant	DA-1 North (West Growth Area North of Clinton)	No	No
	5120432		Residential Single Family, Medium	Residential Medium							DA-1 North (West Growth		
Vacant	5120212	RS-5	Density Residential Single Family, Medium	Density Residential Medium	4.65	5 12			Above Moderate		Area North of Clinton) DA-1 North (West Growth	No	No
Vacant	6 5780102	RS-5	Density Residential Single Family, Medium	Density Residential Medium	####	5 12	5		Above Moderate		Area North of Clinton) Existing Neighborhoods North	No	No
Vacant	4S 3100202	RS-5	Density Residential Single Family, Medium	Density Residential Medium	7.73	5 12	5	39	Above Moderate	Vacant	of Shaw Existing Neighborhoods South	No	No
Vacant	9	RS-5	Density	Density	76.63	5 12	5	383	Above Moderate	Vacant	of Shaw	No	No
Vacant	3100208 5S	RS-5	Residential Single Family, Medium Density	Residential Medium Density	25.24	5 12	5	126	Above Moderate	Vacant	Existing Neighborhoods South of Shaw	No	No
Vacant	3100208 8S	RS-5	Residential Single Family, Medium Density	Residential Medium Density	2.86	5 12			Above Moderate		Existing Neighborhoods South of Shaw	No	No
	4810902	0-01	Residential Single Family, Medium	Residential Medium	2.00	J 12	5	14	prouve would dte	* GOGIII	Existing Neighborhoods South	110	UNU CONT

	TABLE B-1 SITES INVENTORY (2013-2023 RHNA)														
Olta Tura	471	Zone	7	Coursel Diam	Acre	Zoning Min.	Zoning Max.	Density Used for	Minimum	Affordability	Fui-ting Has		al	t Infrastructur e	
Site Type	4810902	Code	Zoning Residential Single Family, Medium	General Plan Residential Medium	5	Density	Density	Capacity	Capacity	Level	Existing Use	Development Area Existing Neighborhoods South	Constraints	Constraints	
Vacant	8	RS-5	Density	Density	31.04	5	12	5	155	Above Moderate	Vacant	of Shaw	No	No	
	4811200		Residential Single Family, Medium	Residential Medium								Existing Neighborhoods South			
Vacant	3	RS-5	Density	Density	19.50	5	12	5	97	Above Moderate	Vacant	of Shaw	No	No	
	4800800		Residential Single Family, Medium	Residential Medium								Existing Neighborhoods South			
Vacant	5	RS-5	Density	Density	17.85	5	12	5	89	Above Moderate	Vacant	of Shaw	No	No	
	4420224		Residential Single Family, Medium	Residential Medium								DA-4 West (West Growth Area			
Vacant	3	RS-5	Density	Density	9.63	5	12	5	48	Above Moderate	Vacant	South of Clinton)	No	No	
	3280504		Residential Single Family, Medium	Residential Medium								DA-1 South (Southwest			
Vacant	3	RS-5	Density	Density	2.84	5	12	5	14	Above Moderate	Vacant	Growth Area)	No	No	
	4790401		Residential Single Family, Medium	Residential Medium								DA-1 South (Southwest			
Vacant	9	RS-5	Density	Density	9.85	5	12	5	49	Above Moderate	Vacant	Growth Area)	No	No	

					т		TES INVENTORY (2008-20						
Site Turne	APN	Zone Code	Zoning	General Plan Acres	Zoning Min. Density	Zoning Max. Density	Density Used for Capacity	Estimated Capacity	Affordability Level	Existing Use	Development Area	Environmental Constraints	Infrastructure Constraints
Site Type				Downtown Central					Very Low/Low				
CapTrade_HotelFresno	46621401	DTC	Downtown Core	Downtown Central		NA	Based on Project			Empty Historic Hotel	Downtown	No	No
CapTrade_HotelFresno	same	DTC	Downtown Core	Business District Downtown Central	NA	NA	Based on Project		Moderate	Empty Historic Hotel	Downtown	No	No
CapTrade_HotelFresno	same	DTC	Downtown Core Downtown	Business District Downtown South	NA	NA	Based on Project		Above Moderate	Empty Historic Hotel	Downtown	No	No
Pending Infill Project: H & Inyo (T. Frazier)	46828607	DTN	Neighborhood Downtown	Stadium District 0.17 Downtown South	NA	NA	Based on Project	70	Very Low/Low	Older warehouses	Downtown	No	No
Pending Infill Project: H & Inyo (T. Frazier)	46828608	DTN	Neighborhood Downtown	Stadium District 0.60 Downtown South	NA	NA	Based on Project			Older warehouses	Downtown	No	No
Pending Infill Project: H & Inyo (T. Frazier)	46828609	DTN	Neighborhood Downtown	Stadium District 0.17 Downtown South	NA	NA	Based on Project			Older warehouses	Downtown	No	No
Pending Infill Project: H & Inyo (T. Frazier)	46828610	DTN	Neighborhood Downtown	Stadium District 0.17 Downtown South	NA	NA	Based on Project			Older warehouses	Downtown	No	No
Pending Infill Project: H & Inyo (T. Frazier)	46828612	DTN	Neighborhood	Stadium District 0.26	NA	NA	Based on Project			Older warehouses	Downtown	No	No
Pending Infill Project: North Mall	46615312	DTC	Downtown Core	Downtown Central Business District 0.41	NA	NA	283	3 116	Very Low/Low	Offices Community Comm and parking	Downtown	No	No
Pending Infill Project: North Mall	46615315	DTC	Downtown Core	Downtown Central Business District 0.52	NA	NA	283	3 147	Very Low/Low	Offices Community Comm and parking	Downtown	No	No
Pending Infill Project: North Mall	46620650T	DTC	Downtown Core	Downtown Central Business District 1.32	NA	NA	283	374	Very Low/Low	Offices Community Comm and parking	Downtown	No	No
Pending Infill Project: North Mall	46621113T	DTC	Downtown Core	Downtown Central Business District 0.48	NA	NA	283	3 136	Very Low/Low	Offices Community Comm and parking	Downtown	No	No
Pending Infill Project: North Ma	46620656T	DTC	Downtown Core (w ground floor comm.)	Downtown Central Business District 1.40	NA	NA	0	0	Very Low/Low	Offices Community Comm and parking	Downtown	No	No
Pending Infill Project: North Ma	46615314	DTC	Downtown Core (w ground floor comm.)	Downtown Central Business District 0.55		NA	(Very Low/Low	Offices Community Comm and parking	Downtown	No	No
Pending Infill Project: North Ma	46615318	DTC	Downtown Core (w ground floor comm.)	Downtown Central		NA			Very Low/Low	Offices Community Comm and parking	Downtown	No	No
	46821220T	DTG	Downtown General	Business District 0.65 Downtown Central Business District 0.74		NA	185		Very Low/Low	Vacant	Downtown	No	No
Pending Infill Project:M & Inyo(Cityowned)				Downtown Central									No
Underutilized	46816707	DTG	Downtown General	Business District 1.78 Downtown Central		NA	185		Very Low/Low	parking lot	Downtown	No	
Underutilized	46819230	DTG	Downtown General Downtown	Business District 0.85 Downtown		NA	185		Very Low/Low	commercial - granite supplier	Downtown	No	No
Underutilized	46608121	DTN	Neighborhood Downtown	Neighborhoods 0.52 Downtown Cultural Arts		NA	113		Very Low/Low	parking and unimporved vacant lot	Downtown	No	No
Underutilized	46613403	DTN	Neighborhood Downtown	District 0.13 Downtown Chinatown	NA	NA	113	3 15	Very Low/Low	empty commercial building	Downtown	No	No
Underutilized	46706606	DTN	Neighborhood Downtown	District 0.86 Downtown South	NA	NA	113	3 98	Very Low/Low	older commercial strip witha church	Downtown	No	No
Underutilized	46708518	DTN	Neighborhood Downtown	Stadium District 0.44 Downtown Chinatown	NA	NA	113	8 49	Very Low/Low	empty industrial bldg	Downtown	No	No
Underutilized	46711114	DTN	Neighborhood		NA	NA	113	3 117	Very Low/Low	older commercial strip w empty shops	Downtown	No	No
Underutilized	46828606	DTN	Downtown Neighborhood	Stadium District 0.43	NA	NA	113	49	Very Low/Low	older commercial industrial bldg	Downtown	No	No
Underutilized	46829207	DTN	Downtown Neighborhood	Downtown South Stadium District 0.75	NA	NA	113	8 84	Very Low/Low	car storage	Downtown	No	No
Underutilized	46509436U	DTN	Downtown Neighborhood	Downtown Central Business District 2.93	NA	NA	113	331	Very Low/Low	industrial building	Downtown	No	No
			Downtown Neighborhood - Apt.	Downtown									
Underutilized	46811417	DTN-AH	House Overlay	Neighborhoods 0.51 Downtown Central	NA	NA	57	29	Very Low/Low	older comm industrial bldg	Downtown	No	No
Vacant	46620528	DTC	Downtown Core	Business District 0.46 Downtown Central	NA	NA	283	3 129	Very Low/Low	Vacant	Downtown	No	No
Vacant	46620529	DTC	Downtown Core	Business District 0.43 Downtown Central	NA	NA	283	121	Very Low/Low	Vacant	Downtown	No	No
Vacant	46825402	DTC	Downtown Core	Business District 0.43	NA	NA	283	122	Very Low/Low	Vacant	Downtown	No	No
Vacant	46621417T	DTC	Downtown Core		NA	NA	283	362	Very Low/Low	Vacant	Downtown	No	No
Vacant	46611308	DTG	Downtown General	Downtown Central Business District 0.59	NA	NA	189	111	Very Low/Low	Vacant	Downtown	No	No
Vacant	46816609	DTG	Downtown General	Downtown Central Business District 0.56	NA	NA	185	106	Very Low/Low	Vacant	Downtown	No	No
Vacant	46819222	DTG	Downtown General	Downtown Central Business District 0.14	NA	NA	189		Very Low/Low	Vacant	Downtown	No	No
Vacant	46819227	DTG	Downtown General	Downtown Central Business District 0.12		NA	189		Very Low/Low	Vacant	Downtown	No	No
Vacant	46819236	DTG	Downtown General	Downtown Central Business District 0.06		NA	185		Very Low/Low	Vacant	Downtown	No	No
	46819237	DTG		Downtown Central		NA	185					No	No
Vacant			Downtown General	Downtown Central					Very Low/Low	Vacant	Downtown		
Vacant	46826111	DTG	Downtown General	Business District 0.17 Downtown Central		NA	185		Very Low/Low	Vacant	Downtown	No	No
Vacant	46826117	DTG	Downtown General	Business District 0.17 Downtown Central		NA	189		Very Low/Low	Vacant	Downtown	No	No
Vacant	46826202	DTG	Downtown General	Business District 0.15 Downtown Central		NA	189		Very Low/Low	Vacant	Downtown	No	No
Vacant	46826203	DTG	Downtown General	Business District 0.15 Downtown Central	NA	NA	189	28	Very Low/Low	Vacant storage use	Downtown	No	No
Vacant	46826209	DTG	Downtown General	Business District 0.17 Downtown Central	NA	NA	189	31	Very Low/Low	Vacant	Downtown	No	No
Vacant	46826520	DTG	Downtown General	Business District 0.42 Downtown Central	NA	NA	189	9 79	Very Low/Low	Vacant	Downtown	No	No
Vacant	46819213T	DTG	Downtown General	Business District 0.15	NA	NA	189	28	Very Low/Low	Vacant	Downtown	No	No
Vacant	46819214T	DTG	Downtown General	Downtown Central Business District 0.30	NA	NA	189	57	Very Low/Low	Vacant	Downtown	No	No
Vacant	46819534T	DTG	Downtown General	Downtown Central Business District 2.13	NA	NA	189	403	Very Low/Low	Vacant	Downtown	No	No
Vacant	46822212T		Downtown General	Downtown Central Business District 0.30	NA	NA	189		Very Low/Low	Vacant	Downtown	No	No
Vacant	46822215T		Downtown General	Downtown Central Business District 0.26		NA	189		Very Low/Low	Vacant	Downtown	No	No
Vacant	46822216T		Downtown General	Downtown Central		NA	185		Very Low/Low	Vacant	Downtown	No	No
	46835036S			Business District 0.34 Downtown Central Business District 0.42		NA						No	No
Vacant			Downtown General Downtown	Downtown			185		Very Low/Low	Vacant	Downtown		
Vacant	46607406	DTN	Neighborhood Downtown	Neighborhoods 0.34 Downtown		NA	113		Very Low/Low	Vacant	Downtown	No	No
Vacant	46608122	DTN	Neighborhood Downtown	Neighborhoods 0.34 Downtown Cultural Arts		NA	113		Very Low/Low	Vacant	Downtown	No	No
Vacant	46613213	DTN	Neighborhood Downtown	District 0.26 Downtown Cultural Arts		NA	113		Very Low/Low	Vacant	Downtown	No	No
Vacant	46613328	DTN	Neighborhood Downtown	District 0.30 Downtown Cultural Arts	NA	NA	113	34	Very Low/Low	Vacant	Downtown	No	No
Vacant	46613333	DTN	Neighborhood	District 0.25 Downtown Cultural Arts	NA	NA	113	8 28	Very Low/Low	Vacant	Downtown	No	No
Vacant	46613402	DTN	Neighborhood	District 0.13 Downtown Cultural Arts	NA	NA	113	8 15	Very Low/Low	Vacant	Downtown	No	No
Vacant	46613418	DTN	Downtown Neighborhood	Downtown Cultural Arts District 0.17	NA	NA	113	8 19	Very Low/Low	Vacant	Downtown	No	No

TABLE B-2 SITES INVENTORY (2008-2013 RHNA)														
Site Type	APN	Zone Code	Zoning	General Plan	Acres	Zoning Min. Density	Zoning Max. Density	Density Used for Capacity	Estimated Capacity	Affordability Level	Existing Use	Development Area	Environmental Constraints	Infrastructure Constraints
			Downtown	Downtown Cultural Arts										
Vacant	46619602	DTN	Neighborhood	District Downtown Central	0.35	NA	NA	113	3 4C	Very Low/Low	Vacant	Downtown	No	No
Vacant	46706312	DTN	Downtown Neighborhood	Business District	0.26	NA	NA	113	20	Very Low/Low	Vacant	Downtown	No	No
Vacant	40700312	DIN	Downtown	Downtown Central	0.20	INA	INA	113	28	Very LOW/LOW	Vacalit	DOWINOWI	INU	NU
Vacant	46706335	DTN	Neighborhood	Business District	0.14	NA	NA	113	16	Very Low/Low	Vacant	Downtown	No	No
			Downtown	Downtown Central										
Vacant	46706344	DTN	Neighborhood	Business District	0.27	NA	NA	113	3 31	Very Low/Low	Vacant	Downtown	No	No
	10700011	0.771	Downtown	Downtown Chinatown	0.47									
Vacant	46706611	DTN	Neighborhood Downtown	District Downtown Chinatown	0.17	NA	NA	113	5 19	Very Low/Low	Vacant	Downtown	No	No
Vacant	46707202	DTN	Neighborhood	District	1.21	NA	NA	113	137	Very Low/Low	Vacant	Downtown	No	No
Vuodint	40101202	5.11	Downtown	Downtown Chinatown	1.2.1				101	Voly Low Low	Vuodint	Bonnom	No	110
Vacant	46707411	DTN	Neighborhood	District	0.17	NA	NA	113	20	Very Low/Low	Vacant	Downtown	No	No
			Downtown	Downtown Chinatown										
Vacant	46707412	DTN	Neighborhood	District	0.34	NA	NA	113	39	Very Low/Low	Vacant	Downtown	No	No
Vacant	46708110	DTN	Downtown Neighborhood	Downtown South Stadium District	0.17		NA	113		Verv Low/Low	Vacant	Downtown	No	No
vacant	46708110	DTN	Downtown	Downtown South	0.17	INA	INA	118	5 18	very Low/Low	vacant	Downtown	NO	NO
Vacant	46708111	DTN	Neighborhood	Stadium District	0.17	NA	NA	113	19	Very Low/Low	Vacant	Downtown	No	No
			Downtown	Downtown South										
Vacant	46708208	DTN	Neighborhood	Stadium District	0.13	NA	NA	113	3 15	Very Low/Low	Vacant	Downtown	No	No
			Downtown	Downtown South										
Vacant	46708212	DTN	Neighborhood	Stadium District Downtown South	0.30	NA	NA	113	3 34	Very Low/Low	Vacant	Downtown	No	No
Vacant	46708504	DTN	Downtown Neighborhood	Stadium District	0.17	NIA	NA	113	10	Very Low/Low	Vacant	Downtown	No	No
vacant	40708304	DIN	Downtown	Downtown South	0.17	INA	INM	113		Very LOW/LOW	Vacalit	DOWINOWI	INU	NU
Vacant	46708510	DTN	Neighborhood	Stadium District	0.19	NA	NA	113	21	Very Low/Low	Vacant	Downtown	No	No
			Downtown	Downtown South										
Vacant	46708515	DTN	Neighborhood	Stadium District	0.17	NA	NA	113	8 19	Very Low/Low	Vacant	Downtown	No	No
	10700510	0.771	Downtown	Downtown South	0.05			113						
Vacant	46708516	DTN	Neighborhood Downtown	Stadium District Downtown Chinatown	0.35	NA	NA	113	s 40	Very Low/Low	Vacant	Downtown	No	No
Vacant	46710202	DTN	Neighborhood	District	0.34	NA	NA	113	30	Verv Low/Low	Vacant	Downtown	No	No
Vuodint	107 10202	5.00	Downtown	Downtown Chinatown	0.01			110		Voly Low Low	Vuodint	Dominant	110	
Vacant	46710305	DTN	Neighborhood	District	0.21	NA	NA	113	3 23	Very Low/Low	Vacant	Downtown	No	No
			Downtown	Downtown Chinatown										
Vacant	46710306	DTN	Neighborhood	District Downtown South	0.22	NA	NA	113	3 25	Very Low/Low	Vacant	Downtown	No	No
Vacant	46712112	DTN	Downtown Neighborhood	Stadium District	0.15		NA	113		Verv Low/Low	Vacant	Downtown	No	No
vacant	40712112	DTN	Downtown	Downtown South	0.15	INA	INA	118	1/	very Low/Low	vacant	Downtown	NO	INO
Vacant	46712113	DTN	Neighborhood	Stadium District	0.12	NA	NA	113	13	Very Low/Low	Vacant	Downtown	No	No
			Downtown	Downtown South										
Vacant	46712115	DTN	Neighborhood	Stadium District	0.13	NA	NA	113	3 15	Very Low/Low	Vacant	Downtown	No	No
			Downtown	Downtown South								_		
Vacant	46712117	DTN	Neighborhood Downtown	Stadium District Downtown South	0.20	NA	NA	113	3 23	Very Low/Low	Vacant	Downtown	No	No
Vacant	46828601	DTN	Neighborhood	Stadium District	0.16	NA	NA	113	19	Very Low/Low	Vacant	Downtown	No	No
Veloaint	40020001	DIN	Downtown	Downtown South	0.10	19/5	1973	116		Very Low/Low	Vacarit	Downlown	NO	NO
Vacant	46829205	DTN	Neighborhood	Stadium District	0.41	NA	NA	113	3 46	Very Low/Low	Vacant	Downtown	No	No
			Downtown	Downtown South										
Vacant	46829206	DTN	Neighborhood	Stadium District	0.08	NA	NA	113	8 9	Very Low/Low	Vacant	Downtown	No	No
Vecent	46614214T	DTN	Downtown Neighborhood	Downtown Neighborhoods	0.22	NIA	NA	113	~	Von Low/Low	Vecent	Dourntourn	No	No
Vacant	466142141	DIN	Downtown	Downtown	0.22	NA	NA	113	25	Very Low/Low	Vacant	Downtown	INU	No
Vacant	46614215T	DTN	Neighborhood	Neighborhoods	0.26	NA	NA	113	20	Very Low/Low	Vacant	Downtown	No	No
	100.142101		Downtown	Downtown South	0.20			113				Journoun		
Vacant	46707316T	DTN	Neighborhood	Stadium District	0.60	NA	NA	113	68	Very Low/Low	Vacant	Downtown	No	No
			Downtown	Downtown South										
Vacant	46708226T	DTN	Neighborhood	Stadium District	0.60	NA	NA	113	68	Very Low/Low	Vacant	Downtown	No	No