

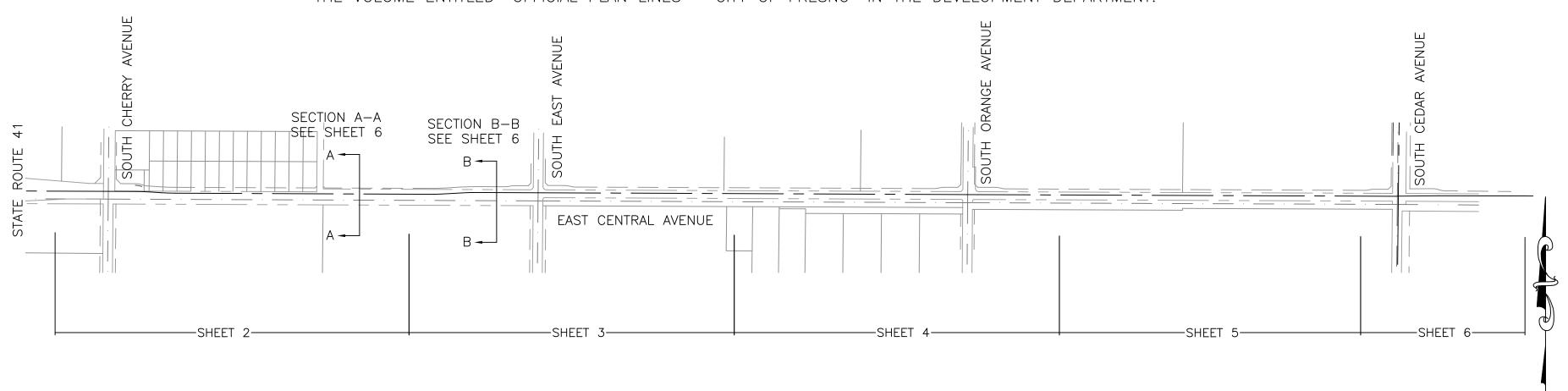
OFFICIAL PLAN LINES

EAST CENTRAL AVENUE

FROM

STATE ROUTE 41 TO SOUTH CEDAR AVENUE

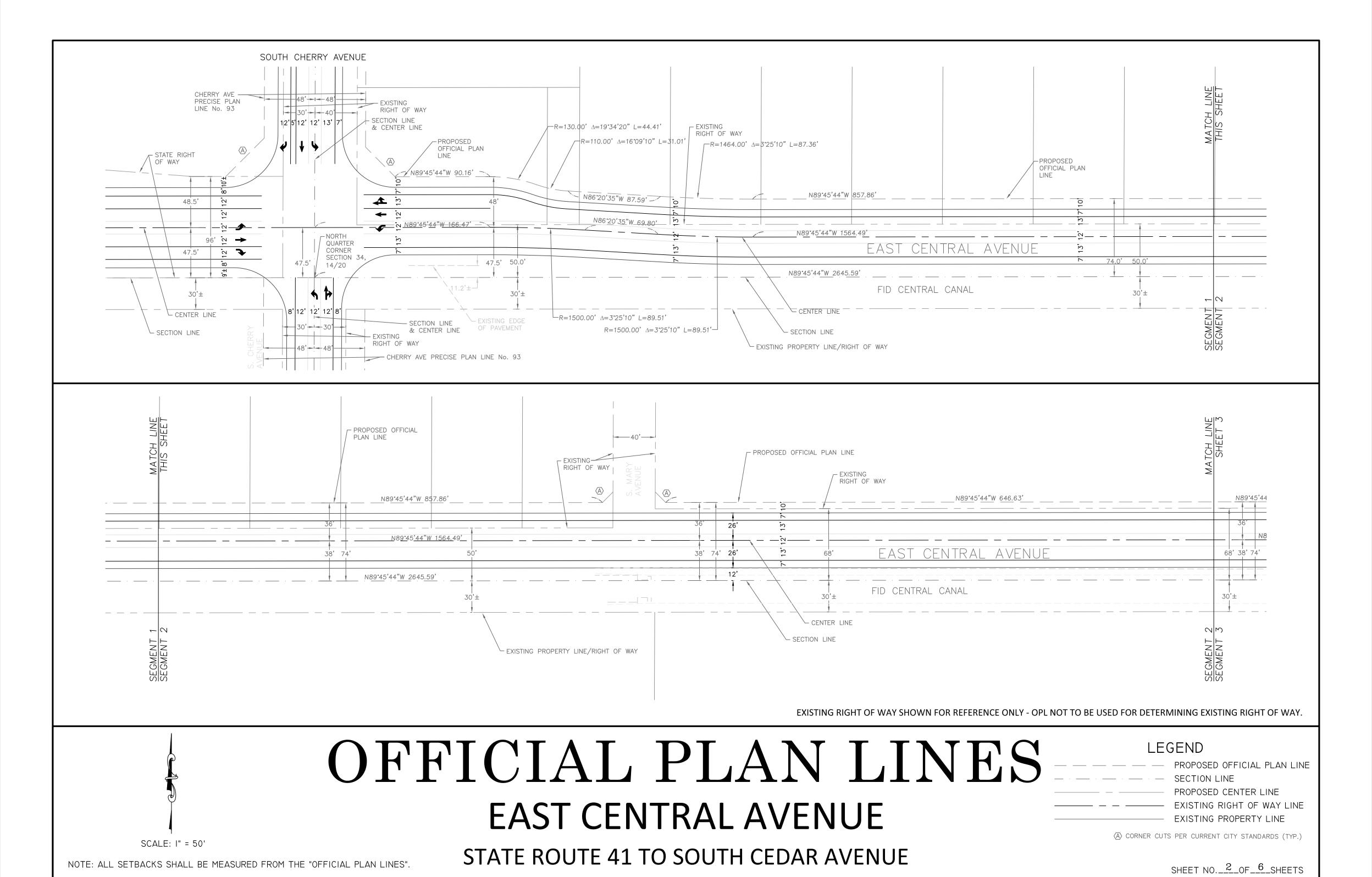
THIS MAP CONSTITUTES PART OF THE GENERAL PLAN LINES OF THE CITY OF FRESNO, CALIFORNIA AND IS FILED IN THE VOLUME ENTITLED "OFFICIAL PLAN LINES — CITY OF FRESNO" IN THE DEVELOPMENT DEPARTMENT.

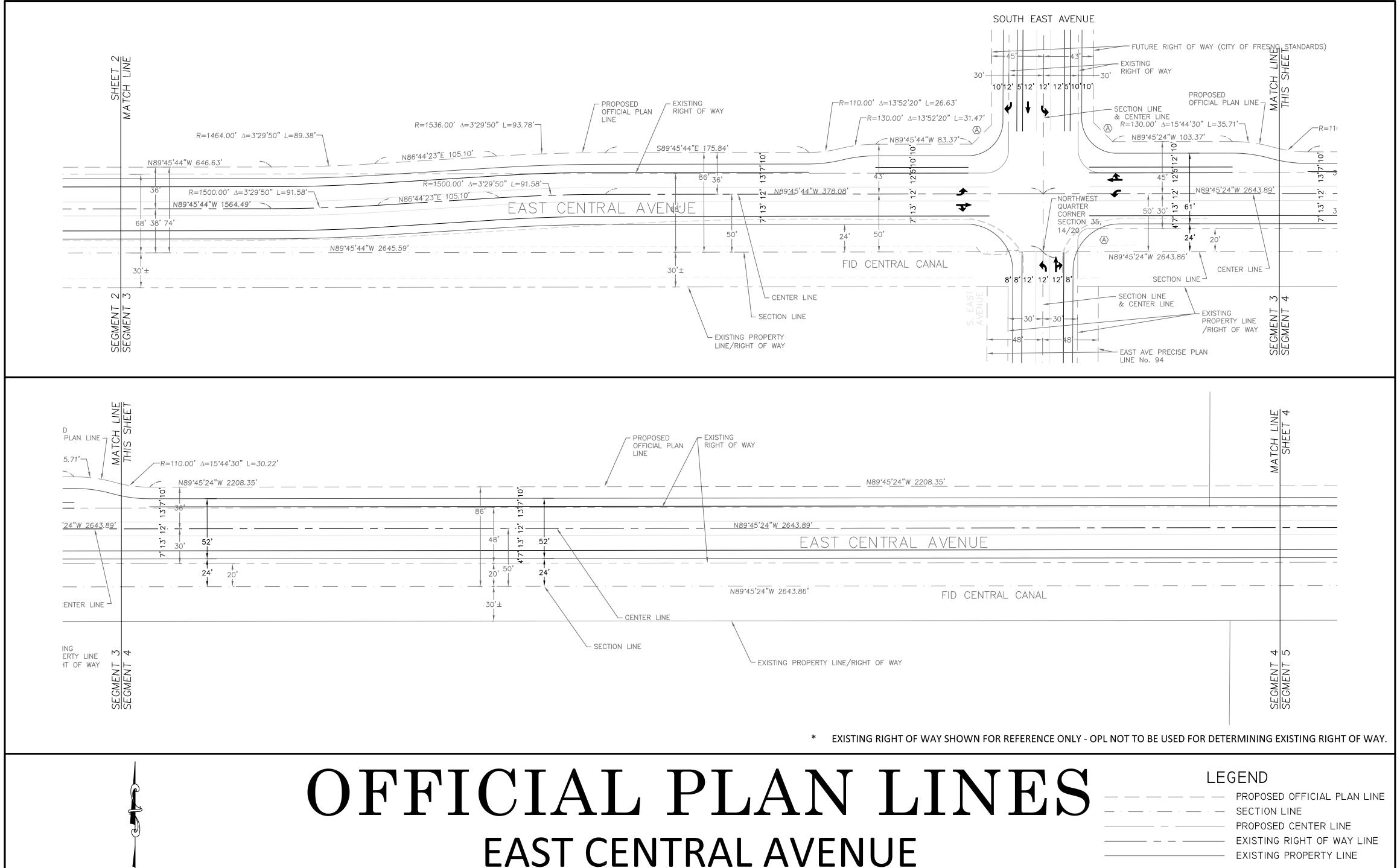


(NOT TO SCALE)

VE HEREBY CERTIFY THAT THIS MAP CONSTITUTES	WE HEREBY CERTIFY THAT THIS MAP OF OFFICIAL PLAN
A PART OF THE OFFICIAL PLAN LINE OF STREETS	LINES WAS ADOPTED BY THE CITY COUNCIL OF THE CIT
AND HIGHWAYS BEING A PART OF THE MASTER	OF FRESNO ON THEDAY OF,20
PLAN OF THE CITY OF FRESNO, CALIFORNIA,	BY ORDINANCE NOADOPTED PURSUANT TO
ADOPTED BY THE PLANNING COMMISSION OF SAID	ARTICLE 7 OF CHAPTER 12 OF THE FRESNO MUNICIPAL
CITY BY RESOLUTION NOAT A MEETING	CODE.
HELD ON THEDAY OF,20 AND	
CARRIED BY THE AFFIRMATIVE VOTE OF THE	ATTEST:
MAJORITY OF THE TOTAL MEMBERSHIP OF SAID	
COMMISSION.	YVONNE SPENCE, CMC
	CITY CLERK OF THE CITY OF FRESNO
SECRETARY	
	DEPUTY

JASON A. CAMIT, CHIEF SURVEYOR OF THE PUBLIC ORKS DEPARTMENT OF THE CITY OF FRESNO, ALIFORNIA HEREBY CERTIFY THAT I HAVE EXAMINED THE FICIAL PLAN LINES DELINEATED ON THIS MAP AND I AM ATISFIED THAT THIS MAP IS TECHNICALLY CORRECT.	
NTE:	
SON A. CAMIT, PLS 8636 (PIRES: 12-31-2017	
STRUMENT NO LED AND RECORDED AT THE REQUEST OF THE CITY OF RESNO THE DAY OF, 20 AT NUTES PASTM. AND RECORDED IN VOLUMEOF RECISE PLANS AT PAGEFRESNO COUNTY RECORDS.	
AUL DICTOS, C.P.A. DUNTY RECORDER OF THE COUNTY OF FRESNO	





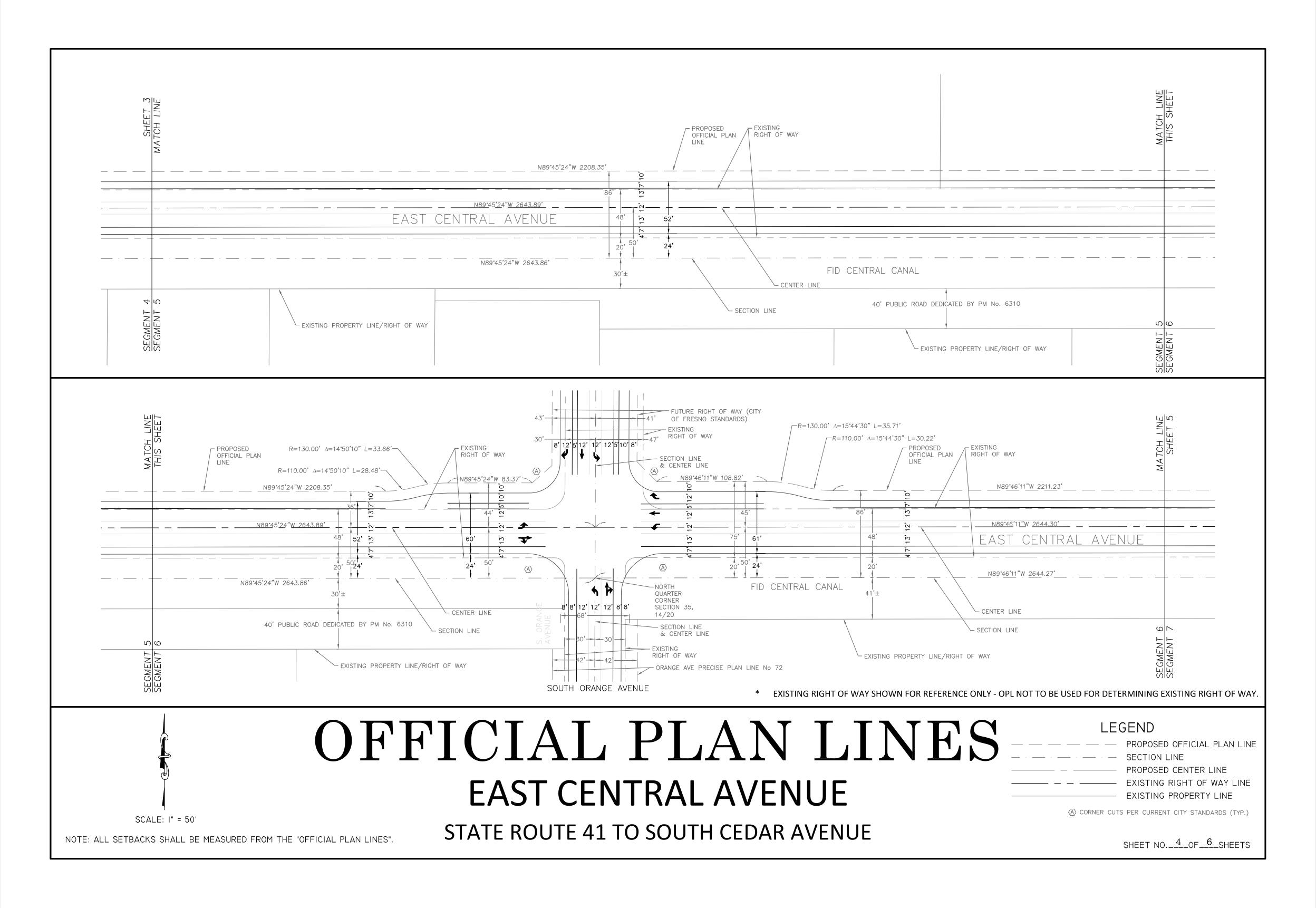
NOTE: ALL SETBACKS SHALL BE MEASURED FROM THE "OFFICIAL PLAN LINES"

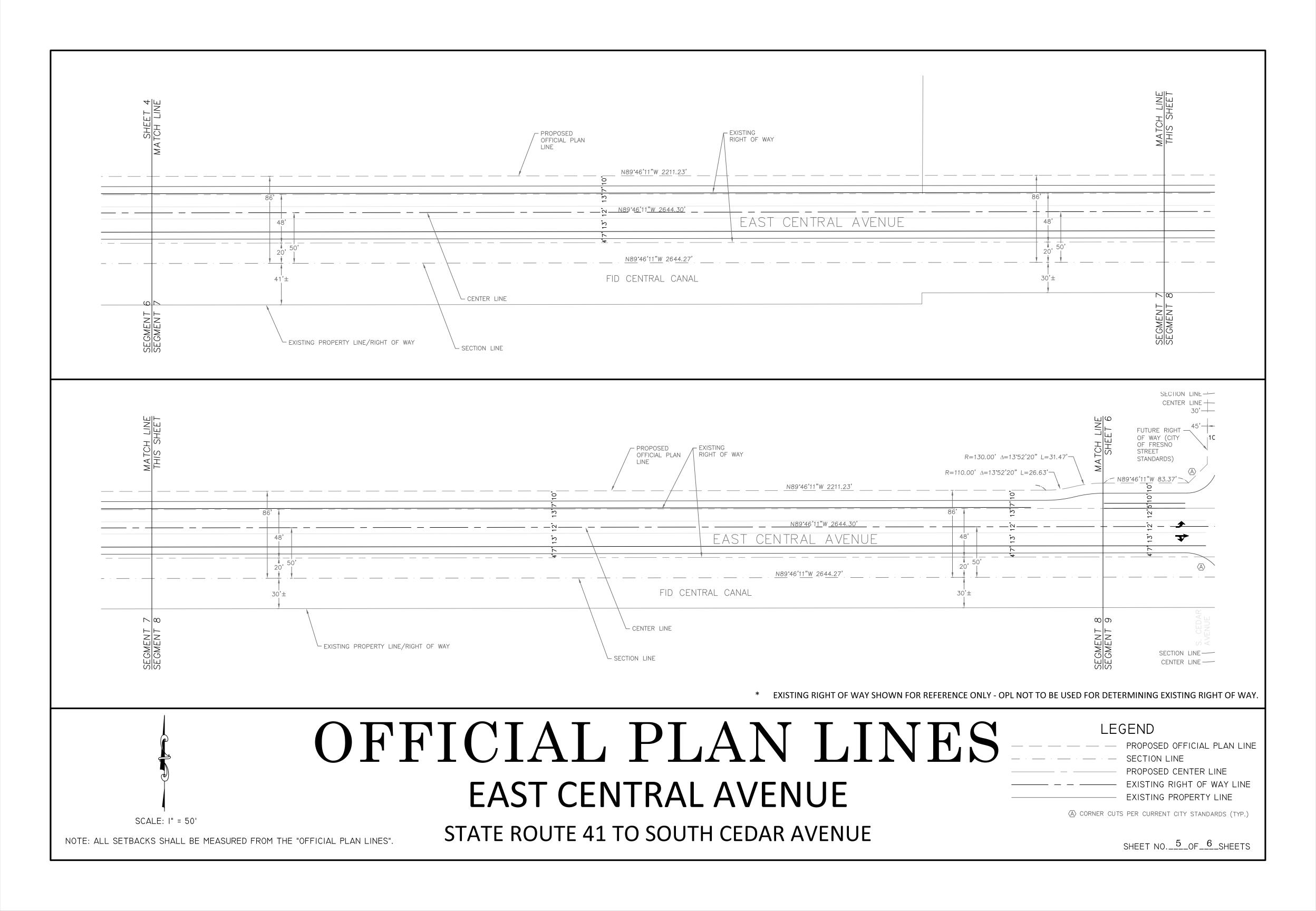
SCALE: I" = 50'

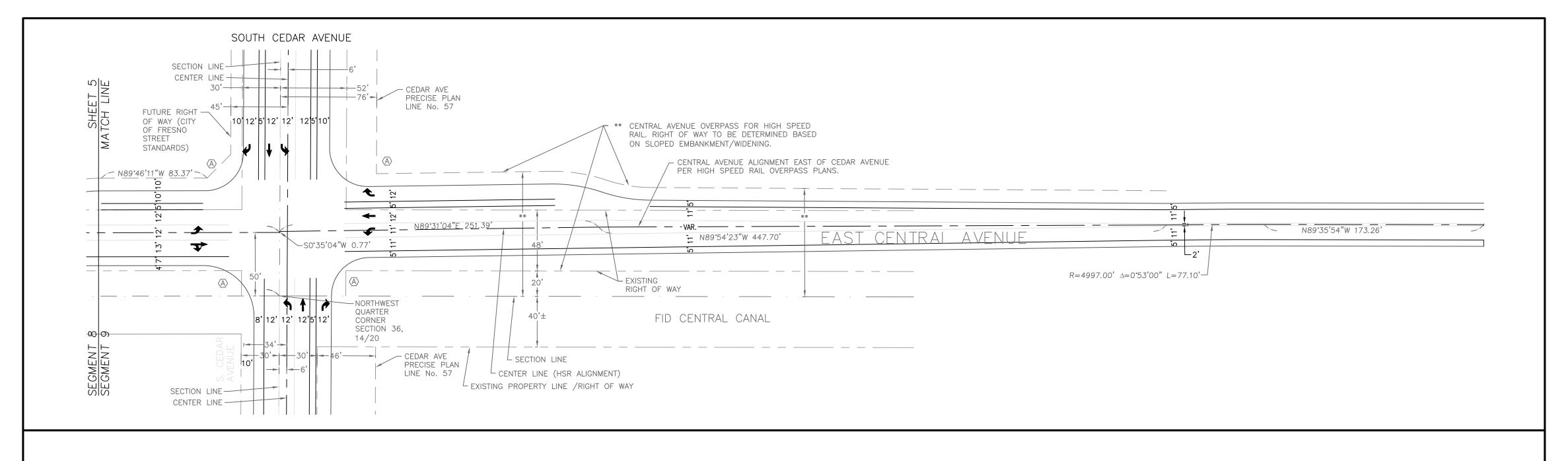
STATE ROUTE 41 TO SOUTH CEDAR AVENUE

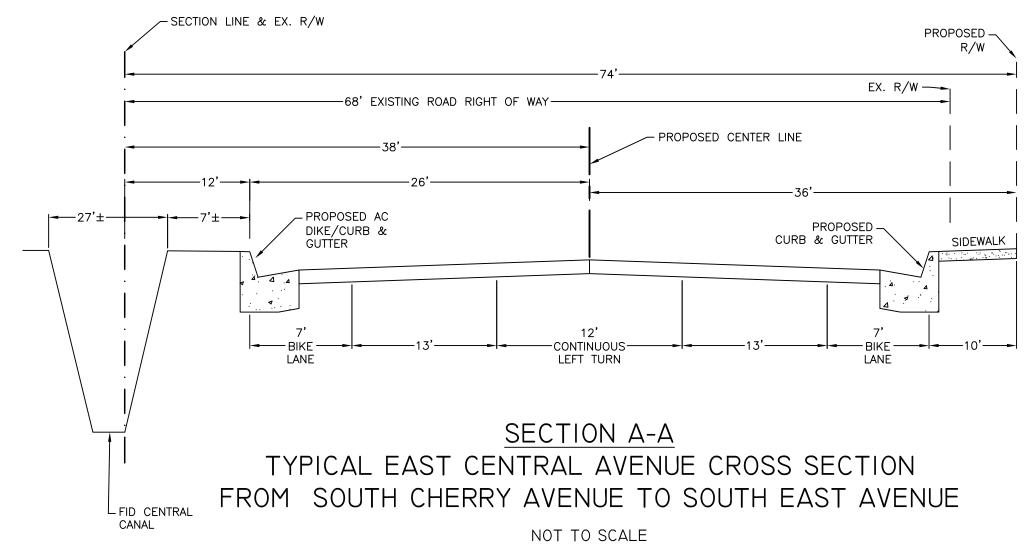
(A) CORNER CUTS PER CURRENT CITY STANDARDS (TYP.)

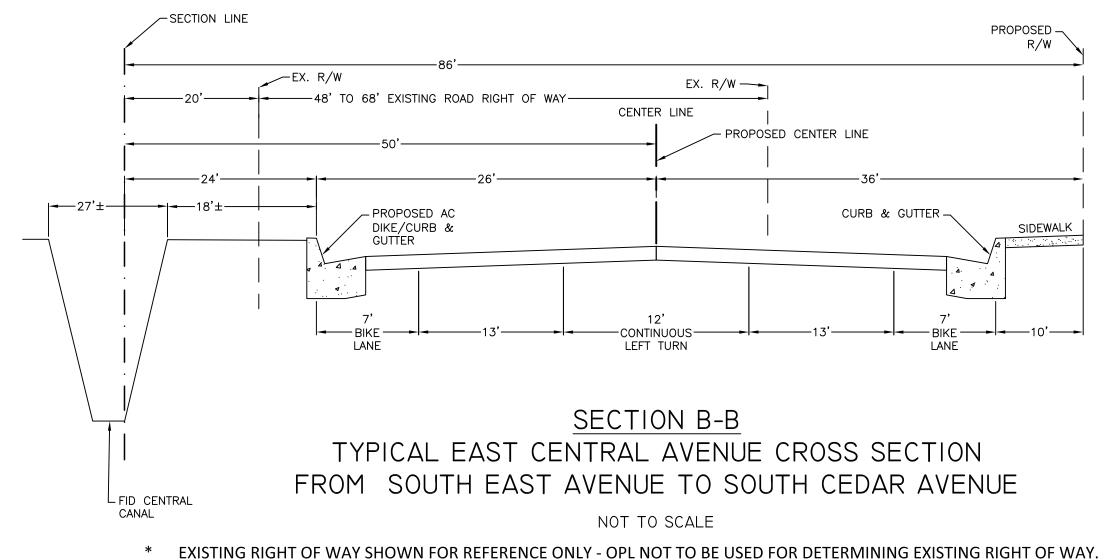
SHEET NO. 3 OF 6 SHEETS











OFFICIAL PLAN LINES

EAST CENTRAL AVENUE

STATE ROUTE 41 TO SOUTH CEDAR AVENUE

LEGEND

- PROPOSED OFFICIAL PLAN LINE

— SECTION LINE

PROPOSED CENTER LINE EXISTING RIGHT OF WAY LIN

(A) CORNER CUTS PER CURRENT CITY STANDARDS (TYP.)

SHEET NO. 6 OF 6 SHEETS



NOTE: ALL SETBACKS SHALL BE MEASURED FROM THE "OFFICIAL PLAN LINES".