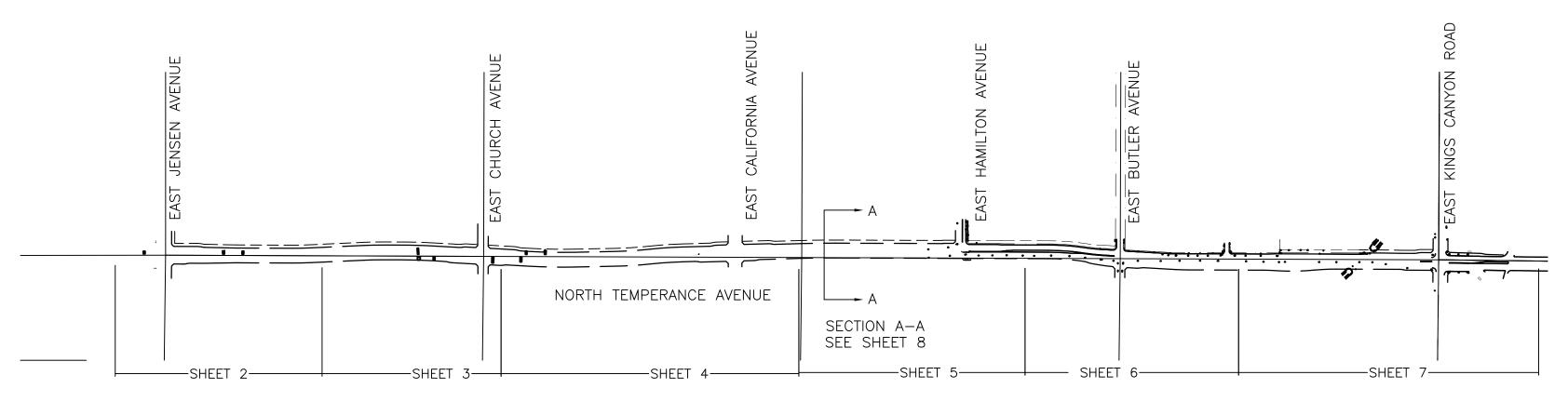


SOUTH TEMPERANCE AVENUE

FROM

JENSEN AVENUE TO STATE ROUTE 180

THIS MAP CONSTITUTES PART OF THE GENERAL PLAN LINES OF THE CITY OF FRESNO, CALIFORNIA AND IS FILED IN THE VOLUME ENTITLED "OFFICIAL PLAN LINES — CITY OF FRESNO" IN THE DEVELOPMENT DEPARTMENT.





WE HEREBY CERTIFY THAT THIS MAP CONSTITUTES A PART OF THE OFFICIAL PLAN LINE OF STREETS AND HIGHWAYS BEING A PART OF THE MASTER PLAN OF THE CITY OF FRESNO, CALIFORNIA, ADOPTED BY THE PLANNING COMMISSION OF SAID CITY BY RESOLUTION NO.______ AT A MEETING HELD ON THE _____ DAY OF ______, 20___ AND CARRIED BY THE AFFIRMATIVE VOTE OF THE MAJORITY OF THE TOTAL MEMBERSHIP OF SAID COMMISSION.

SECRETARY

WE HEREBY CERTIFY THAT THIS MAP OF OFFICIAL PLAN LINES WAS ADOPTED BY THE CITY COUNCIL OF THE CITY OF FRESNO ON THE ______ DAY OF ______, 20___ BY ORDINANCE NO. ______ ADOPTED PURSUANT TO ARTICLE 7 OF CHAPTER 12 OF THE FRESNO MUNICIPAL CODE.

ATTEST:

YVONNE SPENCE, CMC
CITY CLERK OF THE CITY OF FRESNO

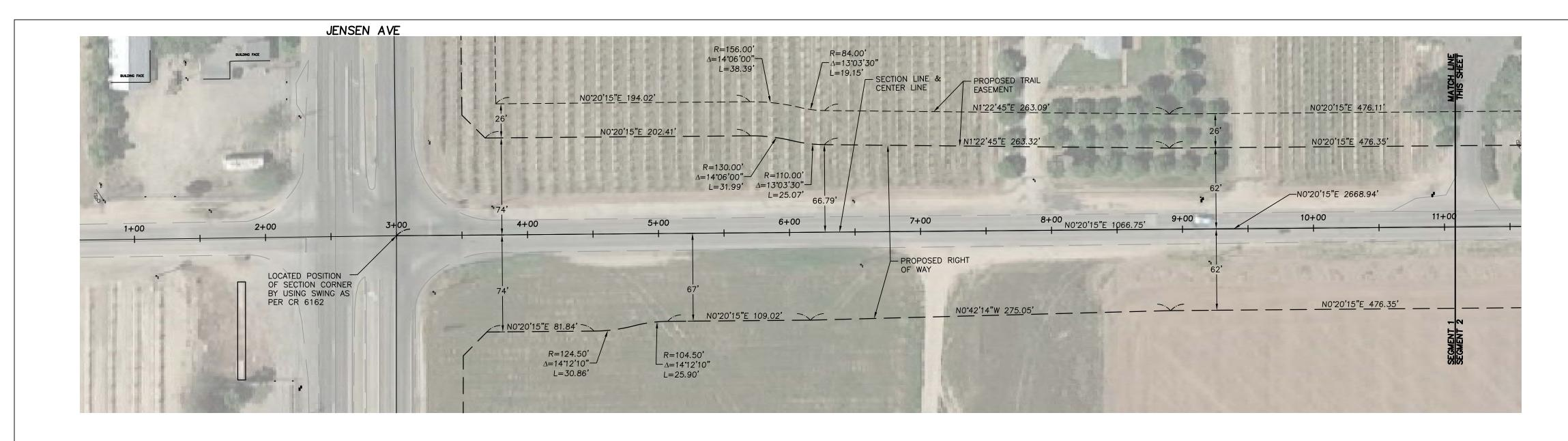
____ DEPUTY I, THE UNDERSIGNED, DEPUTY CITY ENGINEER OF THE PUBLIC WORKS DEPARTMENT OF THE CITY OF FRESNO, CALIFORNIA HEREBY CERTIFY THAT I HAVE EXAMINED THE OFFICIAL PLAN LINES DELINEATED ON THIS MAP AND I AM SATISFIED THAT THIS MAP IS TECHNICALLY CORRECT.

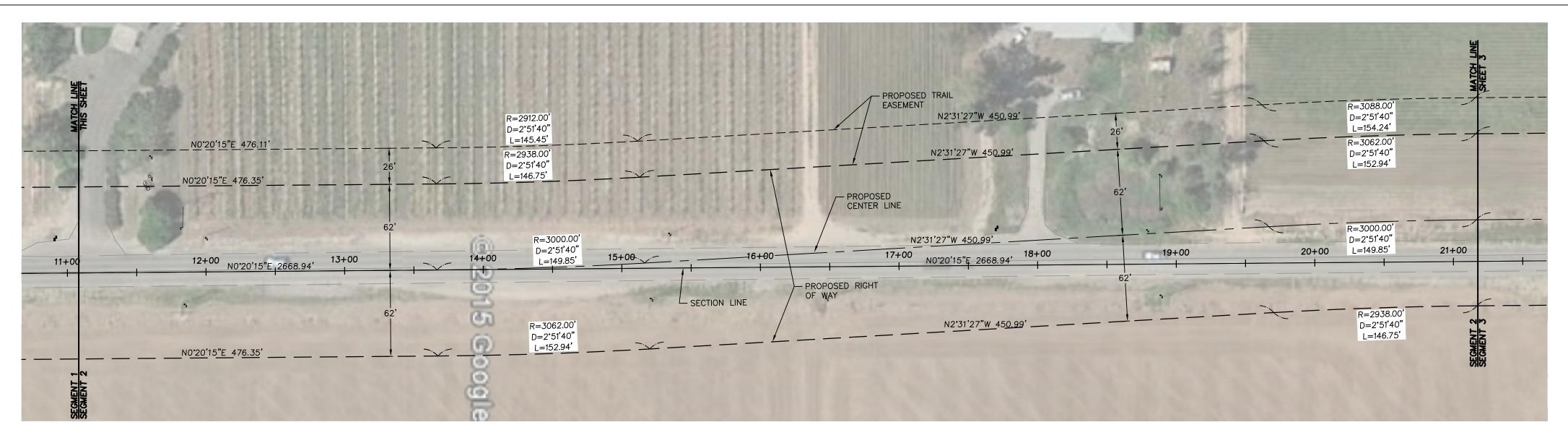
DEPUTY	CITY	ENGINEER	
_			
DATE			

INSTRUMENT NO.______FILED AND RECORDED AT THE REQUEST OF THE CITY OF FRESNO THE ______DAY OF______, 20____AT____MINUTES PAST_____.M. AND RECORDED IN VOLUME____OF PRECISE PLANS AT PAGE_____FRESNO COUNTY RECORDS.

PAUL DICTOS, C.P.A.
COUNTY RECORDER OF THE COUNTY OF FRESNO

BY:





SOUTH TEMPERANCE AVENUE

NOTE: ALL SETBACKS SHALL BE MEASURED FROM THE "OFFICIAL PLAN LINES".

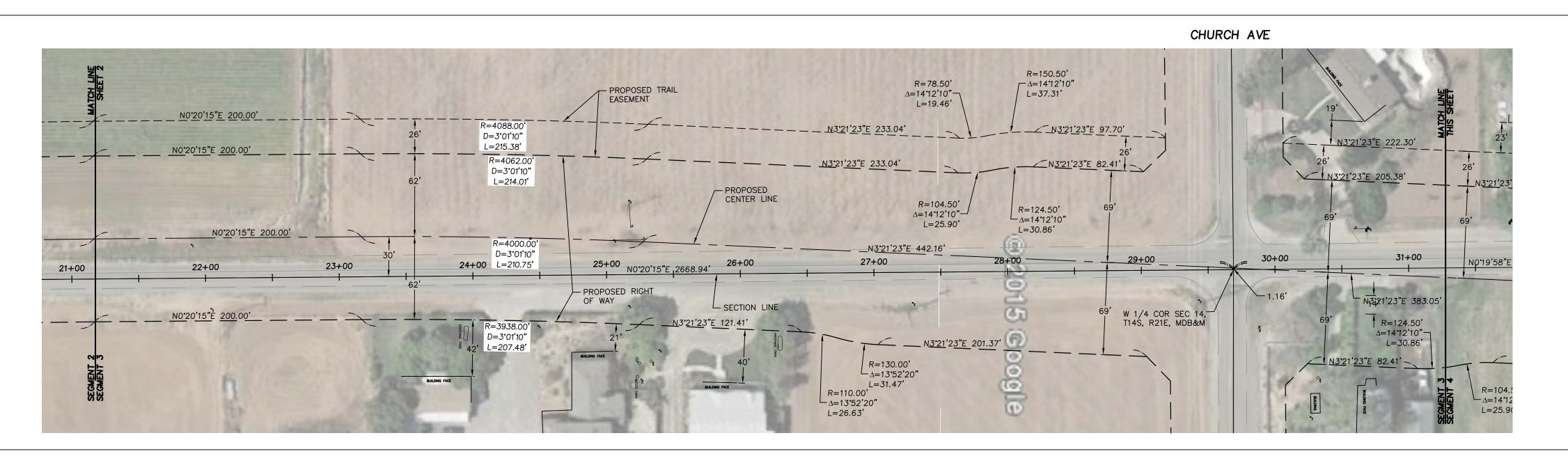
JENSEN AVENUE TO STATE ROUTE 180

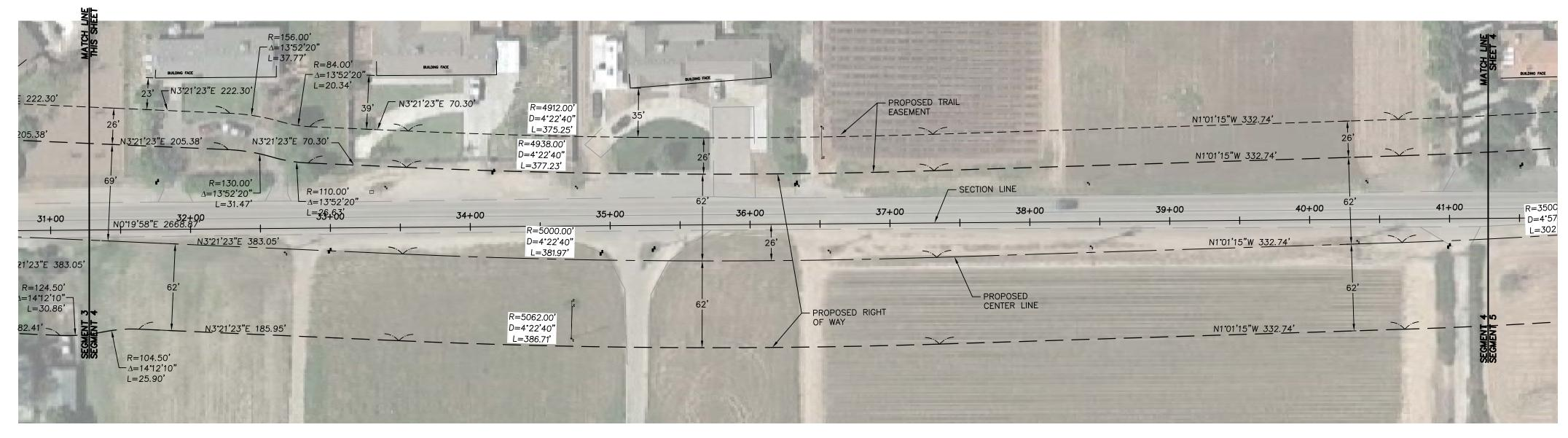
LEGEND

PROPOSED OFFICIAL PLAN LINE
SECTION LINE
PROPOSED CENTER LINE
CITY LIMITS
FUTURE RIGHT OF WAY LINE

- FUTURE RIGHT OF WAY LINE - EXISTING RIGHT OF WAY LINE - EXISTING PROPERTY LINE

SHEET NO. 2 OF 8 SHEETS





SOUTH TEMPERANCE AVENUE

SCALE: I" = 50'

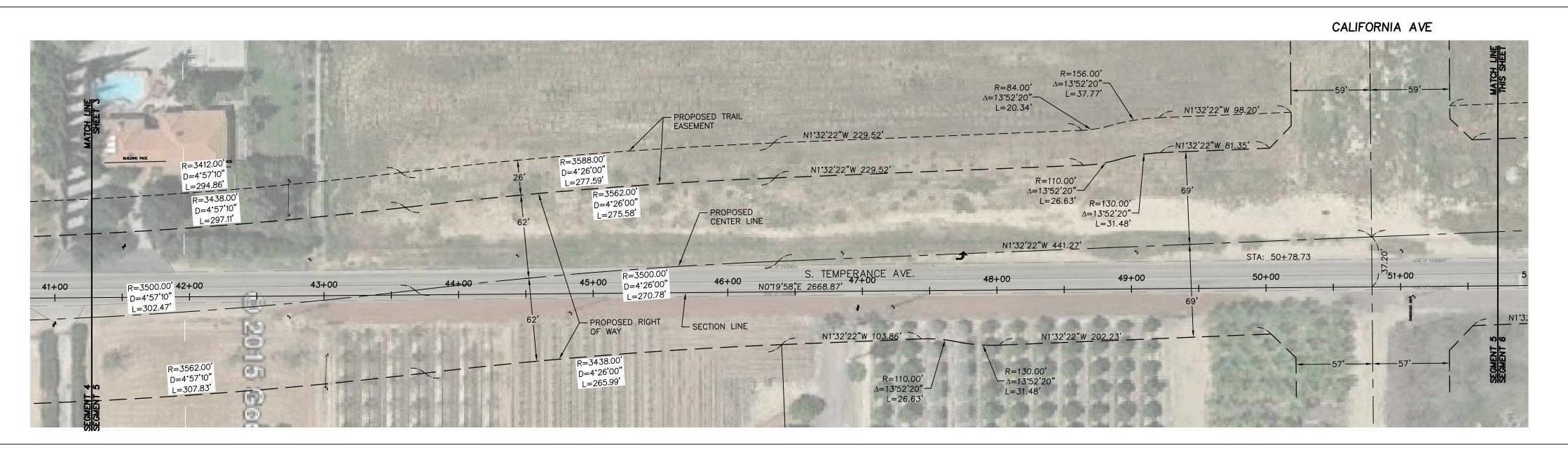
NOTE: ALL SETBACKS SHALL BE MEASURED FROM THE "OFFICIAL PLAN LINES".

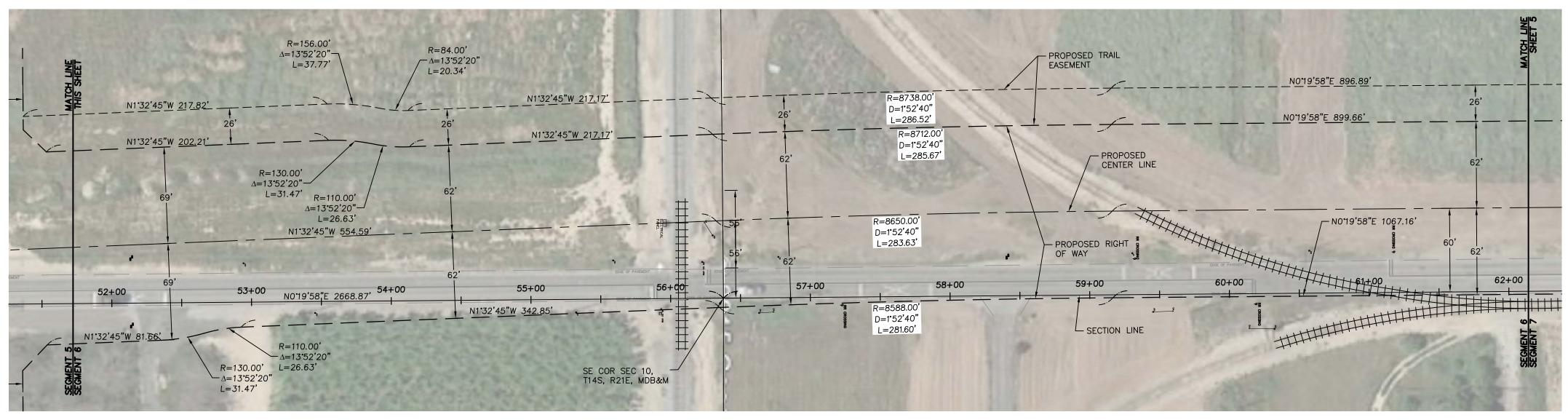
JENSEN AVENUE TO STATE ROUTE 180

LEGEND

— — — PROPOSED OFFICIAL PLAN LINE
— — · — SECTION LINE
— PROPOSED CENTER LINE
— · · · — · · CITY LIMITS

SHEET NO. 3 OF 8 SHEETS







SOUTH TEMPERANCE AVENUE

JENSEN AVENUE TO STATE ROUTE 180

LEGEND

— — — PROPOSED OFFICIAL PLAN LINE
— — · — SECTION LINE
— PROPOSED CENTER LINE
— · · · · · · · · · CITY LIMITS

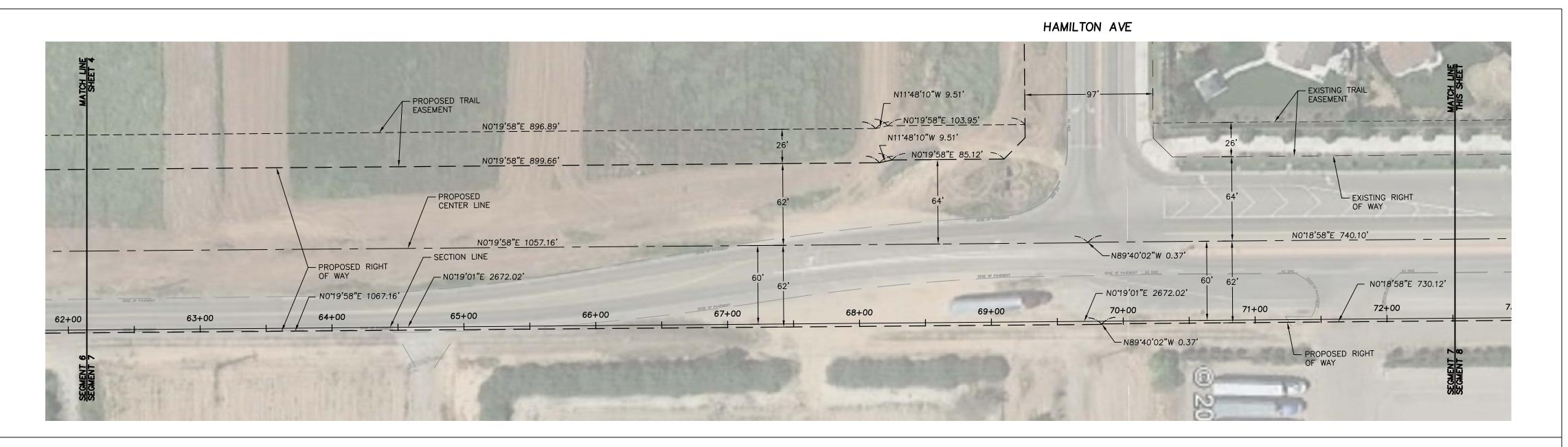
FUTURE RIGHT OF WAY LINE

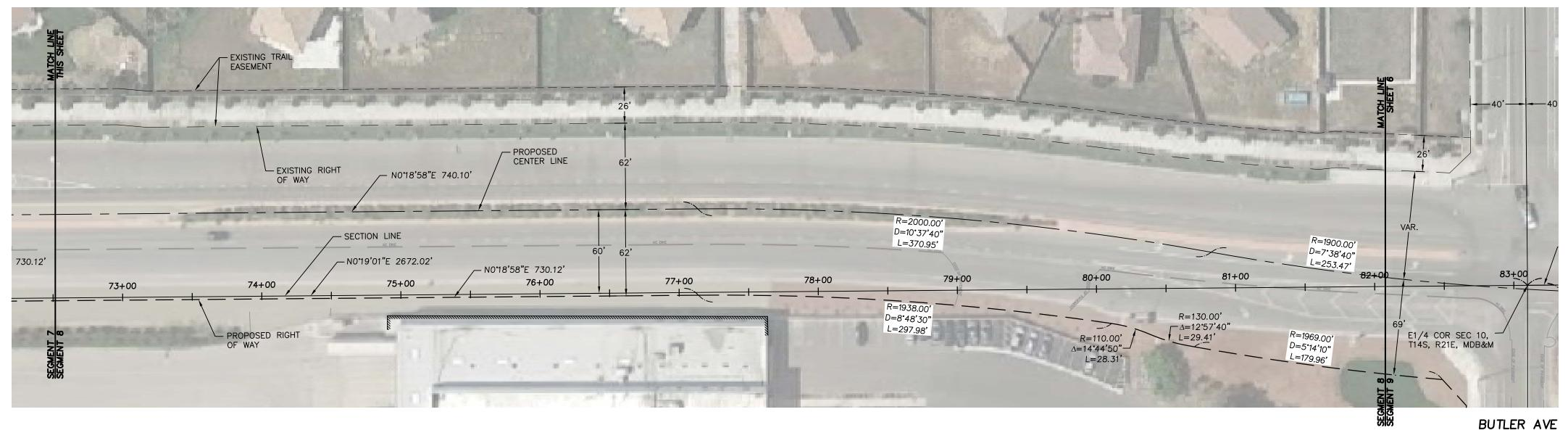
- - EXISTING RIGHT OF WAY LINE

EXISTING PROPERTY LINE

SHEET NO. 4 OF 8 SHEETS

NOTE: ALL SETBACKS SHALL BE MEASURED FROM THE "OFFICIAL PLAN LINES".





SOUTH TEMPERANCE AVENUE

NOTE: ALL SETBACKS SHALL BE MEASURED FROM THE "OFFICIAL PLAN LINES".

JENSEN AVENUE TO STATE ROUTE 180

LEGEND

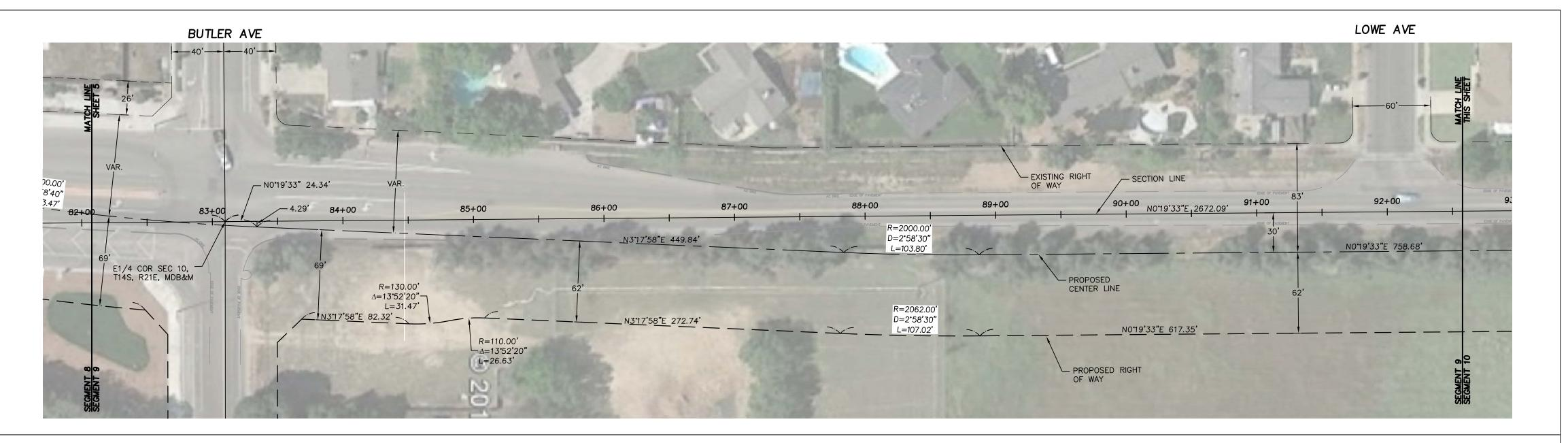
— — — PROPOSED OFFICIAL PLAN LINI
— — SECTION LINE
— PROPOSED CENTER LINE
— CITY LIMITS
— FUTURE RIGHT OF WAY LINE

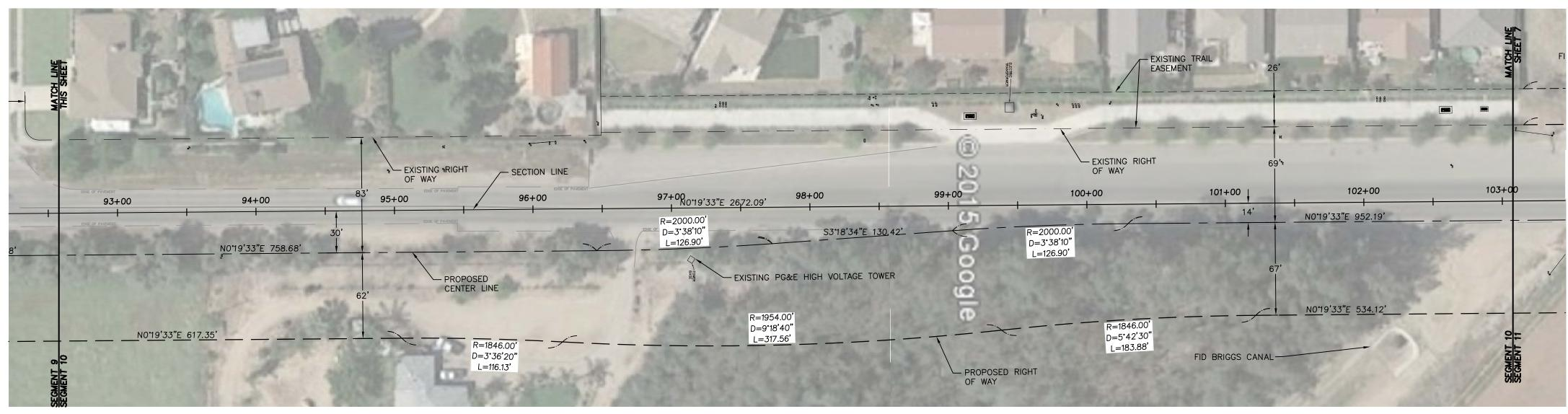
FUTURE RIGHT OF WAY LINE

- - EXISTING RIGHT OF WAY LINE

EXISTING PROPERTY LINE

SHEET NO. 5 OF 8 SHEETS





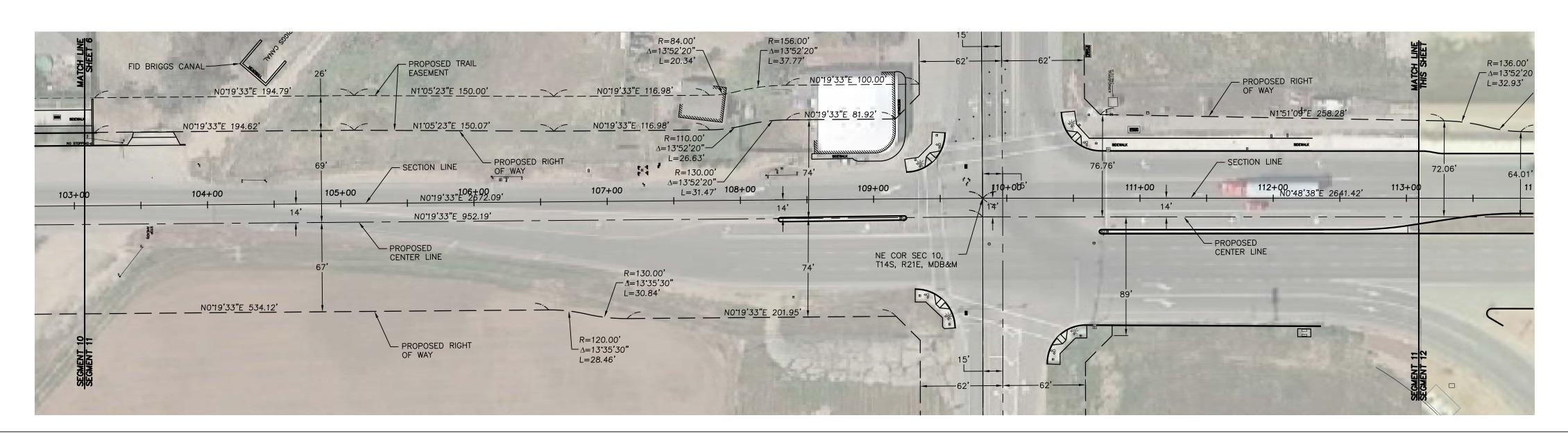
SOUTH TEMPERANCE AVENUE

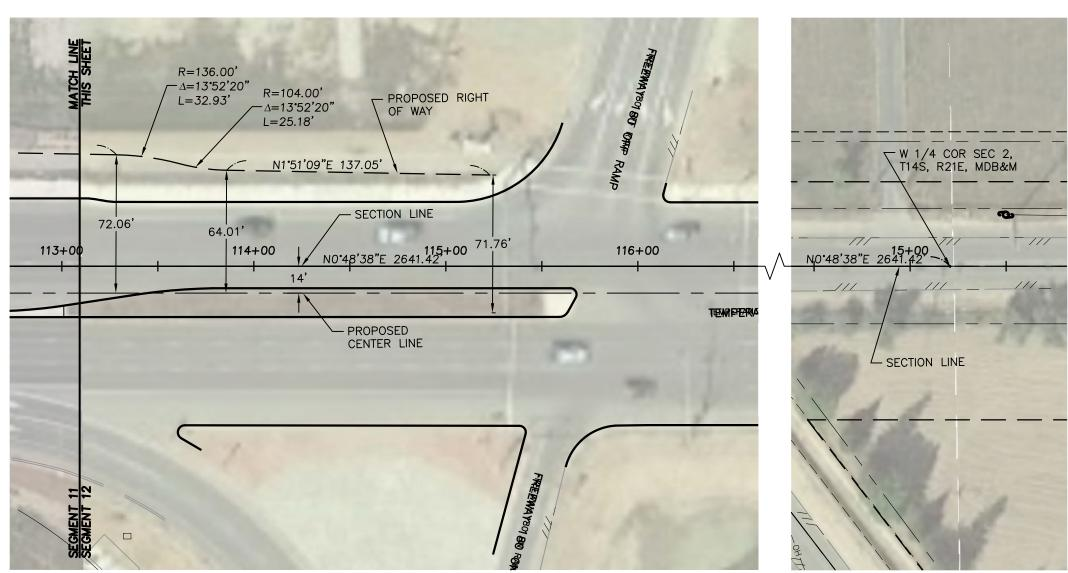
NOTE: ALL SETBACKS SHALL BE MEASURED FROM THE "OFFICIAL PLAN LINES".

JENSEN AVENUE TO STATE ROUTE 180

LEGEND — — — — PROPOSED OFFICIAL PLAN LINE — SECTION LINE PROPOSED CENTER LINE CITY LIMITS FUTURE RIGHT OF WAY LINE EXISTING PROPERTY LINE

SHEET NO. 6 OF 8 SHEETS







NOTE: ALL SETBACKS SHALL BE MEASURED FROM THE "OFFICIAL PLAN LINES".

JENSEN AVENUE TO STATE ROUTE 180

SOUTH TEMPERANCE AVENUE

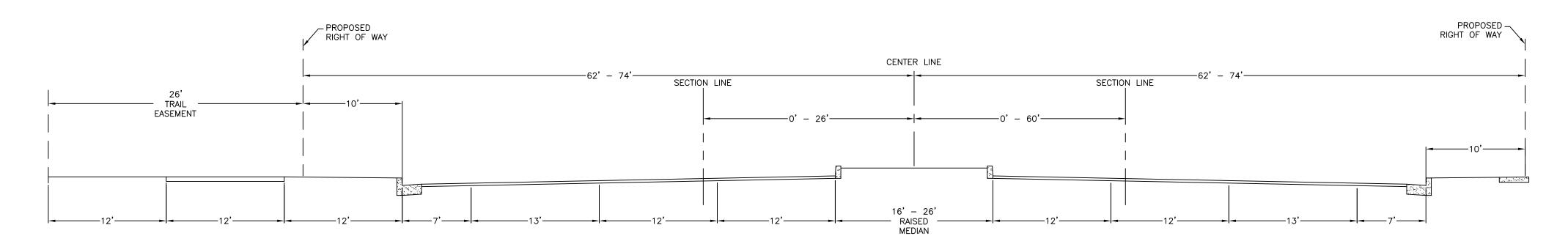
LEGEND

- CITY LIMITS

FUTURE RIGHT OF WAY LINE

- - - EXISTING RIGHT OF WAY LINE

SHEET NO._7_OF_8_SHEETS



SECTION A-A TYPICAL SOUTH TEMPERANCE AVENUE CROSS SECTION FROM JENSEN AVENUE TO KINGS CANYON BLVD.

OFFICIAL PLAN LINES



JENSEN AVENUE TO STATE ROUTE 180

LEGEND

SHEET NO. 8 OF 8 SHEETS

NOTE: ALL SETBACKS SHALL BE MEASURED FROM THE "OFFICIAL PLAN LINES".