CONSIDERATION OF

OFFICIAL PLAN LINES (OPL) FOR NORTH TEMPERANCE AVENUE BETWEEN STATE ROUTE 180 AND CLINTON AVENUE; AND

THE RELATED ENVIRONMENTAL FINDING FOR ENVIRONMENTAL ASSESSMENT NO. EA-17-018

City Council Hearing August 30, 2018



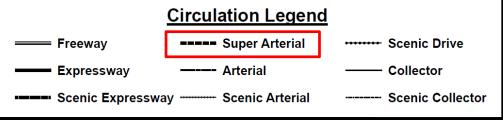
OFFICIAL PLAN LINES (OPL) FOR NORTH TEMPERANCE AVENUE BETWEEN SR180 AND CLINTON AVENUE

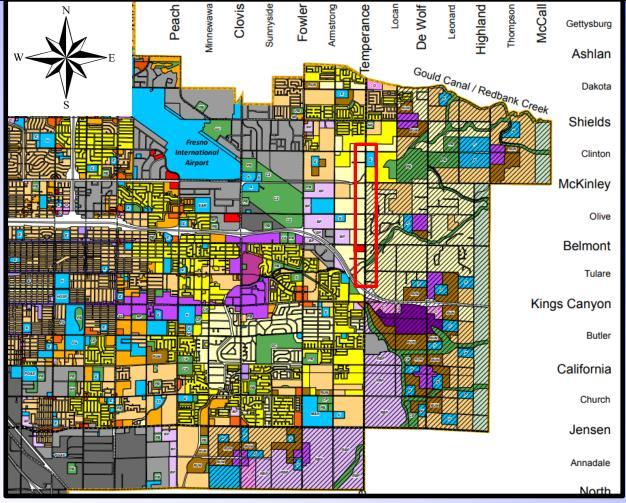
Public Participation

- Neighborhood Meetings at Boris Elementary
 - July 11, 2017
 - April 5, 2018
 - June 20, 2018
- Planning Commission
 - March 7, 2018

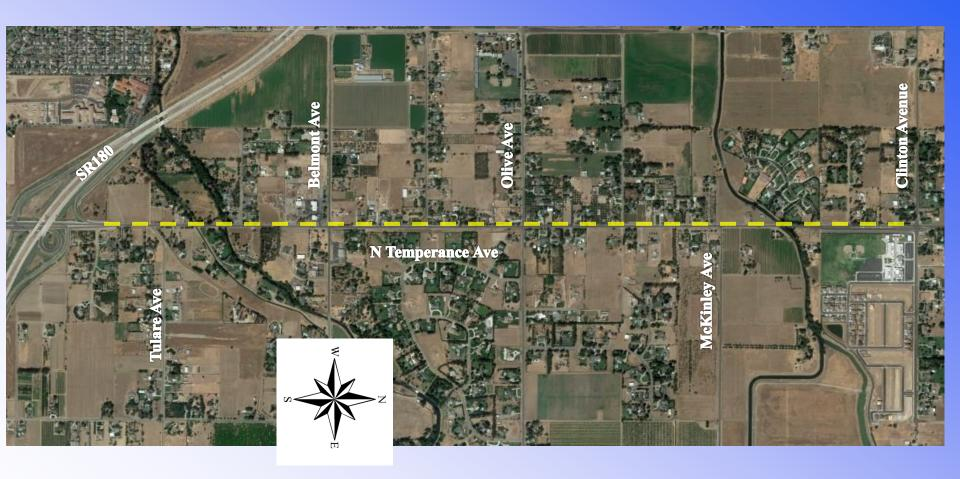


City of Fresno General Plan Land Use and Circulation Map









2017 Aerial Photograph



6-Lane Super Arterial Cross Section Public Works Standard Drawing P-51

