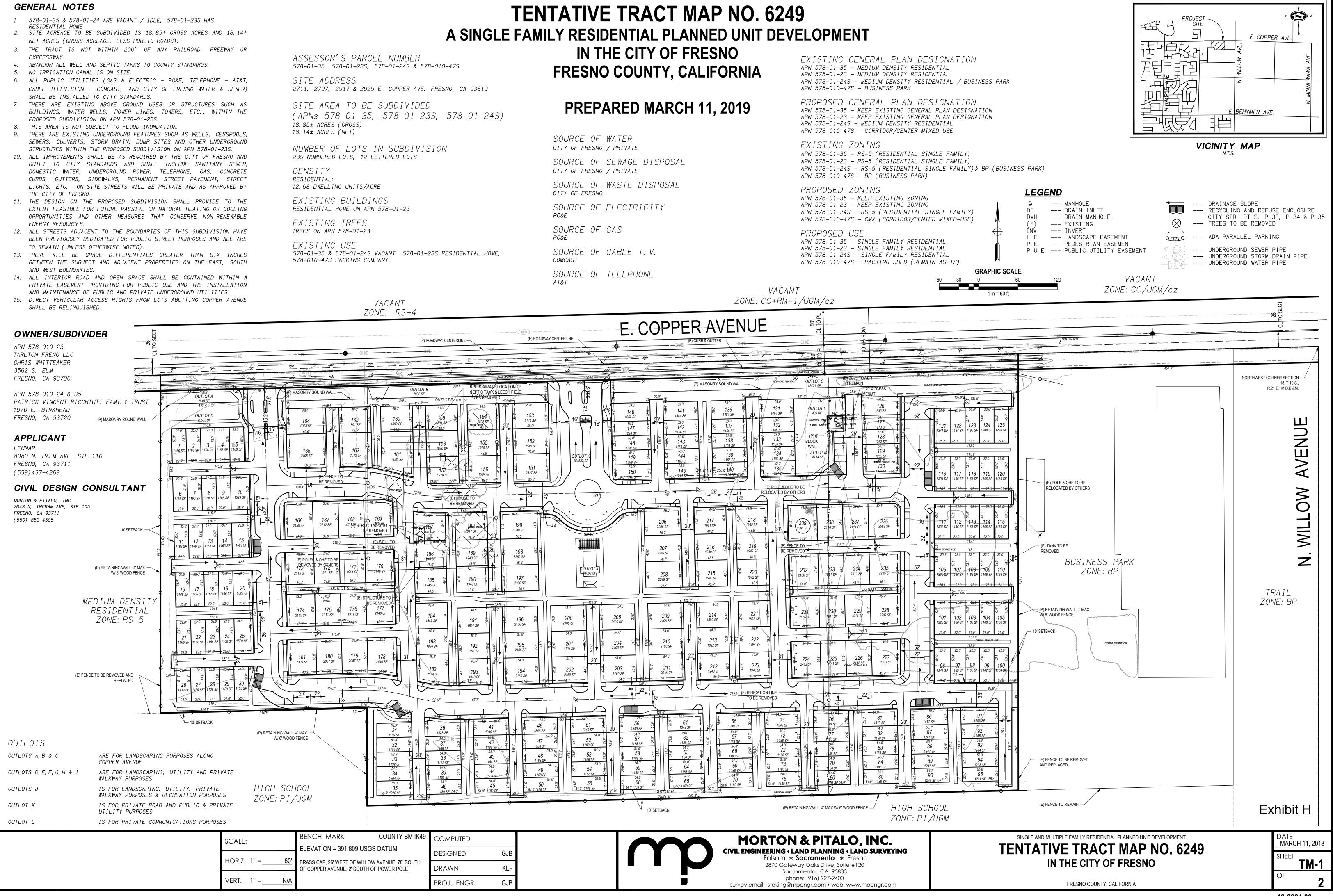
- NET ACRES (GROSS ACREAGE, LESS PUBLIC ROADS).

- CABLE TELEVISION COMCAST, AND CITY OF FRESNO WATER & SEWER) SHALL BE INSTALLED TO CITY STANDARDS.
- BUILDINGS, WATER WELLS, POWER LINES, TOWERS, ETC., WITHIN THE PROPOSED SUBDIVISION ON APN 578-01-23S.
- CURBS, GUTTERS, SIDEWALKS, PERMANENT STREET PAVEMENT, STREET THE CITY OF FRESNO.
- ENERGY RESOURCES.
- AND WEST BOUNDARIES.
- SHALL BE RELINQUISHED.

ASSESSOR'S PARCEL NUMBER



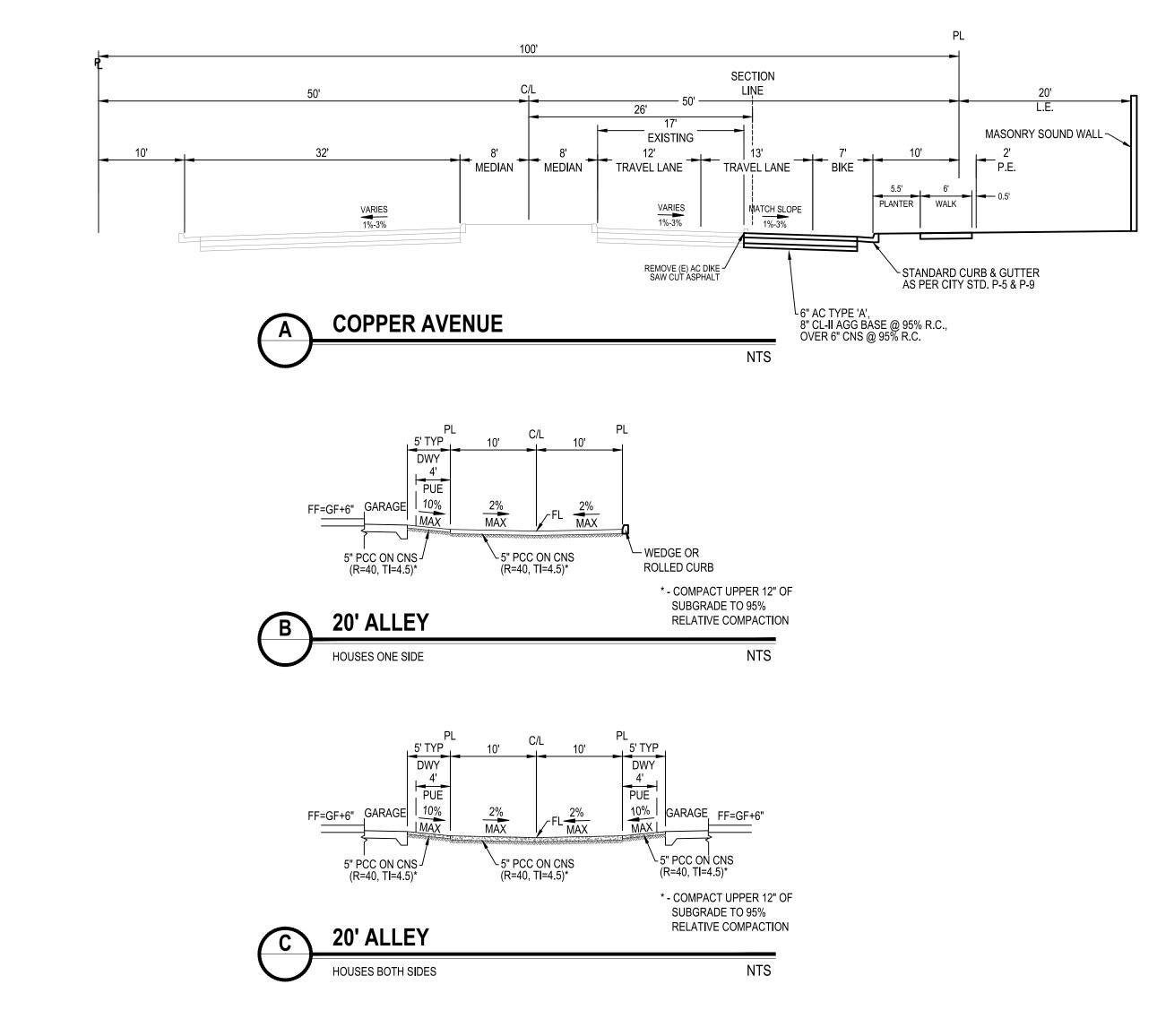


COMPUTED			<b>MORTON &amp; PITALO, INC</b>
DESIGNED	GJB	GJB	CIVIL ENGINEERING + LAND PLANNING + LAND SURV Folsom * Sacramento * Fresno
DRAWN	KLF	KLF	2870 Gateway Oaks Drive, Suite #120 Sacramento, CA 95833
PROJ. ENGR.	GJB	GJB	phone: (916) 927-2400 survey email: staking@mpengr.com • web: www.mpengr.c

18-0064-00

WILLOW),DWG,PLAN,WORK				
0 (COPPER &	SCALE:		BENCH MARK ELEVATION = 391.809 US	COUNTY BM IK49 GS DATUM
Z:/2018/18-0064-00 (COPPER	HORIZ. 1'' =	NTS	BRASS CAP, 26' WEST OF WILL OF COPPER AVENUE, 2' SOUTH	OW AVENUE, 78' SOUTH
Dwg: Z:\20	VERT. 1" =	<u>N/A</u>		


018/18-0064-00 (COPPER & WILLOW)/DWG/PLAN/WORKING/18-0064-00-CB01-TM01.DWG | Saved: 03-12-19 03:25pm KFENTERS | Plotted: 01-24-19 11:16am KFENTER:

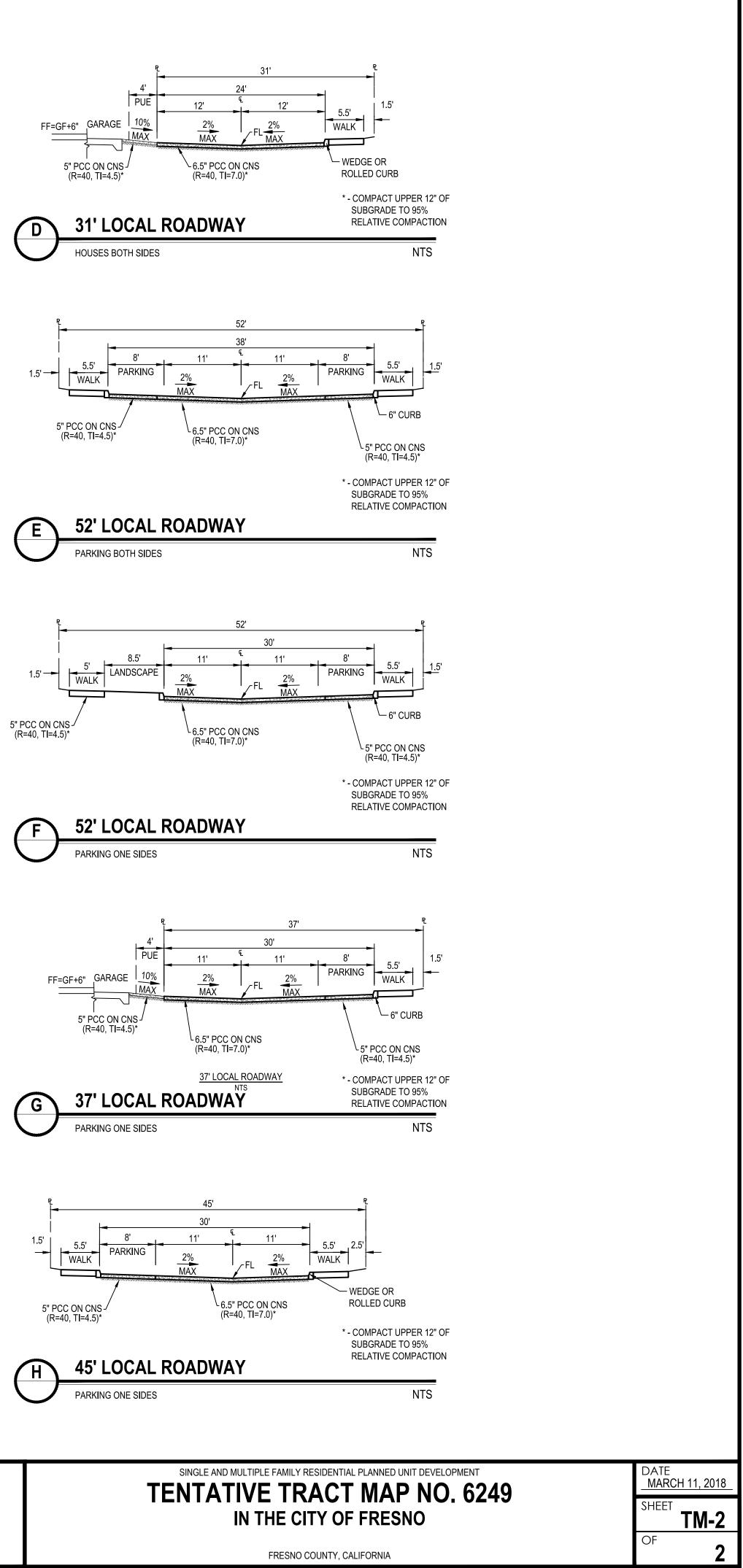


## **TENTATIVE TRACT MAP NO. 6249** A SINGLE FAMILY RESIDENTIAL PLANNED UNIT DEVELOPMENT IN THE CITY OF FRESNO FRESNO COUNTY, CALIFORNIA

PREPARED MARCH 11, 2019

ALTER	NATIVE PAV	EMENT SEC	TIONS:
T.I.	ASPHALT	CL II AB	CNS
4.5	2.5"	4.0"	12.0"
7.0	4.0"	8.0"	12.0"





### <u>NOTES</u>

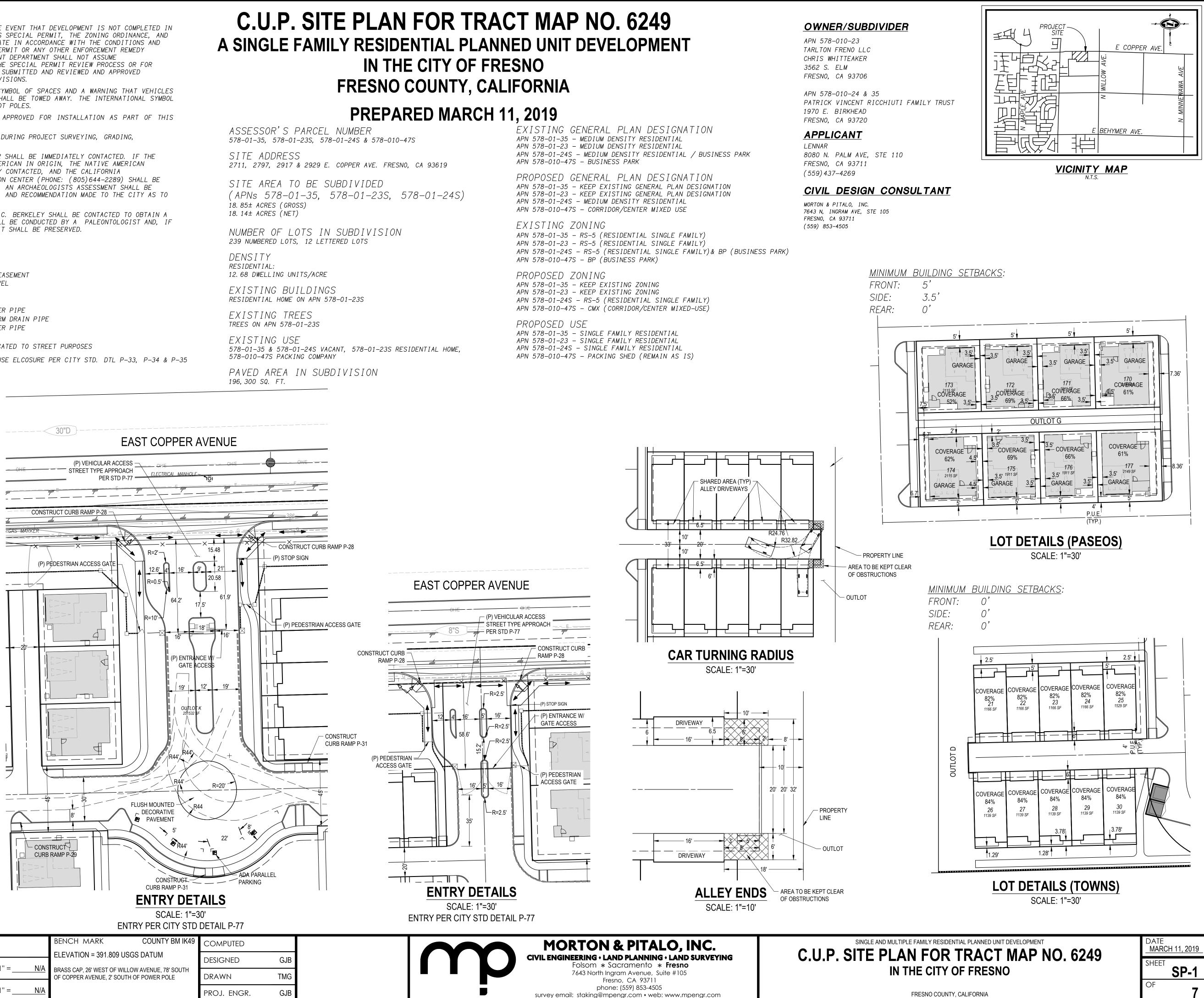
- 1. APPROVAL OF THIS SPECIAL PERMIT MAY BECOME NULL AND VOID IN THE EVENT THAT DEVELOPMENT IS NOT COMPLETED IN ACCORDANCE WITH THE CONDITIONS AND REQUIREMENTS IMPOSED ON THIS SPECIAL PERMIT, THE ZONING ORDINANCE, AND ALL PUBLIC WORKS STANDARDS AND SPECIFICATIONS. FAILURE TO OPERATE IN ACCORDANCE WITH THE CONDITIONS AND REQUIREMENTS IMPOSED MAY RESULT IN REVOCATION OF THE SPECIAL PERMIT OR ANY OTHER ENFORCEMENT REMEDY AVAILABLE UNDER THE LAW. THE DEVELOPMENT AND RESOURCE MANAGEMENT DEPARTMENT SHALL NOT ASSUME RESPONSIBILITY FOR ANY DELETIONS OR OMISSIONS RESULTING FROM THE SPECIAL PERMIT REVIEW PROCESS OR FOR ADDITIONS OR ALTERATIONS TO CONSTRUCTION PLAN NOT SPECIFICALLY SUBMITTED AND REVIEWED AND APPROVED PURSUANT TO THIS SPECIAL PERMIT OR SUBSEQUENT AMENDMENTS OR REVISIONS.
- ALL ACCESSIBLE STALLS SHALL BE MARKED WITH THE INTERNATIONAL SYMBOL OF SPACES AND A WARNING THAT VEHICLES IN VIOLATION OF SECTION 10-1017 OF THE FRESNO MUNICIPAL CODE SHALL BE TOWED AWAY. THE INTERNATIONAL SYMBOL AND TOW-AWAY WARNING SHALL BE POSTED CONSPICUOUSLY ON SEVEN-FOOT POLES.
- SIGNS, OTHER THAN DIRECTIONAL SIGNS, IF APPLICABLE, ARE NOT APPROVED FOR INSTALLATION AS PART OF THIS SPECIAL PERMIT.
- 4. IF ARCHAEOLOGICAL AND/OR ANIMAL FOSSIL MATERIAL IS ENCOUNTERED DURING PROJECT SURVEYING. GRADING. EXCAVATION. OR CONSTRUCTION. WORK SHALL STOP IMMEDIATELY.
- 5. IF THERE ARE SUSPECTED HUMAN REMAINS, THE FRESNO COUNTY CORONER SHALL BE IMMEDIATELY CONTACTED. IF THE REMAINS OR OTHER ARCHAEOLOGICAL MATERIAL IS POSSIBLY NATIVE AMERICAN IN ORIGIN, THE NATIVE AMERICAN HERITAGE COMMISSION (PHONE: (916)653-4082) SHALL BE IMMEDIATELY CONTACTED, AND THE CALIFORNIA ARCHAEOLOGICAL INVENTORY/SOUTHERN SAN JOAQUIN VALLEY INFORMATION CENTER (PHONE: (805)644-2289) SHALL BE CONTACTED TO OBTAIN REFERRAL LOST OF RECOGNIZED ARCHAEOLOGISTS. AN ARCHAEOLOGISTS ASSESSMENT SHALL BE CONDUCTED FOR THE PROJECT, THE SITE SHALL BE FORMALLY RECORDED, AND RECOMMENDATION MADE TO THE CITY AS TO ANY FURTHER SITE INVESTIGATION OR SITE AVOIDANCE/PRESERVATION.
- IF ANIMAL FOSSILS ARE UNCOVERED, THE MUSEUM OF PALEONTOLOGY, U.C. BERKELEY SHALL BE CONTACTED TO OBTAIN A REFERRAL LIST OF RECOGNIZED PALEONTOLOGISTS. AN ASSESSMENT SHALL BE CONDUCTED BY A PALEONTOLOGIST AND. IF THE PALEONTOLOGIST DETERMINES THE MATERIAL TO BE SIGNIFICANT, IT SHALL BE PRESERVED.
- 7. PAVING PER THE DEPARTMENT OF PUBLIC WORKS STANDARD P-41

### LEGEND

(Ô)	······ MANHOLE	P. U. E PUBLIC UTILITY EASEMENT
DI	DRAIN INLET	→ ······· ADA PATH OF TRAVEL
DMH	DRAIN MANHOLE	U. E USE EASEMENT
(E)	EXISTING	SMH SEWER MANHOLE
$\bigotimes$	EXISTING TREE TO BE REMOVED	-< <a>[8]"s] UNDERGROUND SEWER PIPE</a>
لاسيكا	······· FIRE LANE	<pre>-&lt; 12"D UNDERGROUND STORM DRAIN PIPE</pre>
INV	······· INVERT	-[12"W] UNDERGROUND WATER PIPE
L. E.	LANDSCAPE EASEMENT	PHASE BOUNDARY
(P)	······· PROPOSED	ZZ AREA TO BE DEDICATED TO STREET PURPOSES
P. E.	······ PEDESTRIAN EASEMENT	

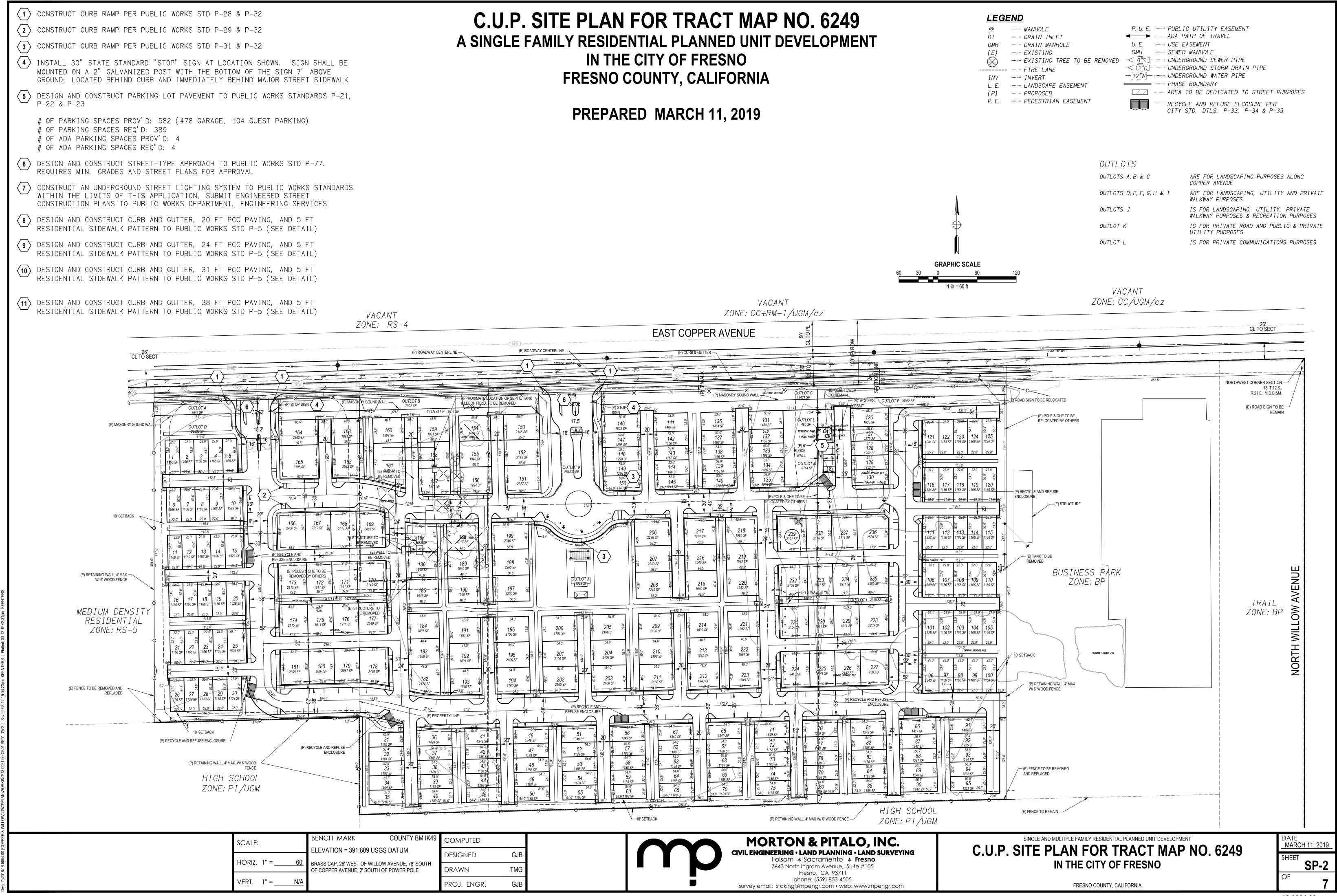
### LANDSCAPE PLANS

- 1. ALL PLANTING SHALL BE IN ACCORDANCE TO THE CITY OF FRESNO STANDARD SPECIFICATIONS, SECTION 26 AND AS DIRECTED BY THE ENGINEER.
- 2. PLANTING LEGEND WITH SYMBOL, SIZE (GALLONS), BOTANICAL, VARIETY (IF ANY), COMMON NAME, AND COMMENTS INCLUDED ON EACH SHEET. A SEPARATE PLANTING SCHEDULE FOR THE ENTIRE PROJECT SHOWING TOTAL QUANTITY OF EACH PROPOSED SPECIES AND THE TOTAL SQUARE FOOTAGE OF SHRUB, TURF AND SIDEWALK AREA SHALL BE LOCATED ON THE COVER SHEET.
- INCLUDE TYPICAL PLANTING DETAILS FOR TREES, SHRUBS AND VINES, AND GROUNDCOVERS ON DETAIL SHEET. PROVIDE REQUIRED PLANTING NOTES AS THEY APPLY FOR
- EACH PROJECT. CROSS-SECTION DETAILS OF LANDSCAPED AREA WITH DIMENSIONS AND SLOPE INDICATED FOR ALL BUFFERS.
- MEDIAN ISLANDS AND MULTI-PURPOSE TRAILS. ROOT BARRIERS ARE REQUIRED FOR TREES PLANTED TEN FEET OR LESS FROM CONCRETE HARDSCAPE. INSTALLATION SHALL BE AS DESIGNATED BY THE ENGINEER AND AS PER THE CITY OF FRESNO STANDARD SPECIFICATIONS. ROOT BARRIERS SHALL BE INSTALLED UP AGAINST AND FLUSH TO HARDSCAPE AND WITH THE TOP EVEN WITH FINISH GRADE,
- WITH A MINIMUM DEPTH OF 24 INCHES. SECTIONS OF THE MEDIAN ISLAND IN EXCESS OF SEVEN (7) FEET WIDE (BACK OF CURB (BOC) TO BACK OF CURB DIMENSION) SHALL BE LANDSCAPED WITH A FULL RANGE OF SHRUBS AND/OR GROUND COVERS AND TREES WHERE ALLOWED. FOR THE PURPOSES OF WORKER SAFETY, AND TREE MORTALITY, TREES SHALL NOT BE PLANTED IN SECTIONS OF THE MEDIAN WHICH ARE LESS THEN SEVEN (7) FEET IN WIDTH (BOC TO BOC). NARROW PORTIONS OF MEDIAN LESS THEN SEVEN (7) FEET IN WIDTH (BOC TO BOC) SHALL BE CAPPED WITH CONCRETE AS AN INTEGRAL PART OF THE OFF SITE IMPROVEMENT PROCESS, WHETHER THE MEDIAN IS LANDSCAPED OR NOT.
- MINIMUM SIZE OF PLANT CONTAINER SHALL BE AS LISTED BELOW, UNLESS OTHERWISE APPROVED BY THE PUBLIC WORKS DEPARTMENT. PLANT CONTAINERS SHALL BE OF THE FOLLOWING MINIMUM SIZE:
  - TREES: 15 GALLON MINIMUM SIZE
  - SHRUBS: 5 GALLON MINIMUM SIZE VINES: 5 GALLON MINIMUM SIZE
  - GROUND COVERS: MAY BE PLANTED VIA SEED,
- FLATS, LINERS OR ONE GALLON CONTAINERS. LANDSCAPE MATERIAL SHALL BE INSTALLED AND SPACED IN ACCORDANCE WITH CITY OF FRESNO STANDARDS, INDUSTRY STANDARDS AND AS DETERMINED BY THE ENGINEER. REQUIRED SPACING FROM UTILITIES, SIGNS, DRIVEWAYS, ALLEYS, ETC. SHALL BE IN ACCORDANCE TO THE CITY OF FRESNO STANDARD SPECIFICATIONS.

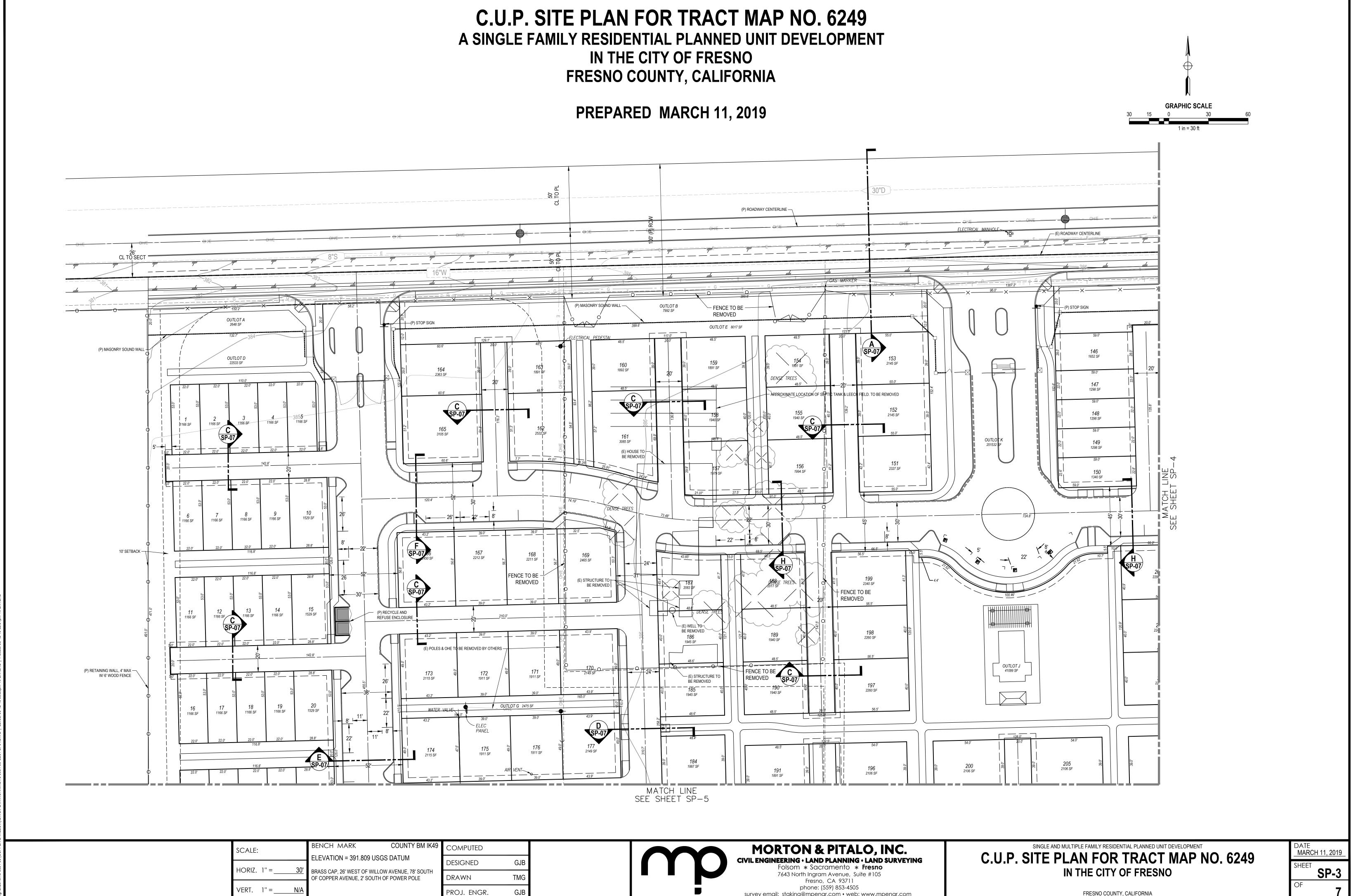


& <			
(COPPER	SCALE:	BENCH MARK	COUNTY BM IK49
-00 (CC		ELEVATION = 391.809 USGS	DATUM
Z:\2018\18-0064-00	HORIZ. 1'' = <u>N/A</u>	BRASS CAP, 26' WEST OF WILLOW OF COPPER AVENUE, 2' SOUTH OF	
Dwg: Z:\2018	VERT. 1'' = <u>N/A</u>	0. 0011 2.1.12.102, 2 00011101	

18-0064-00 JOB NO.



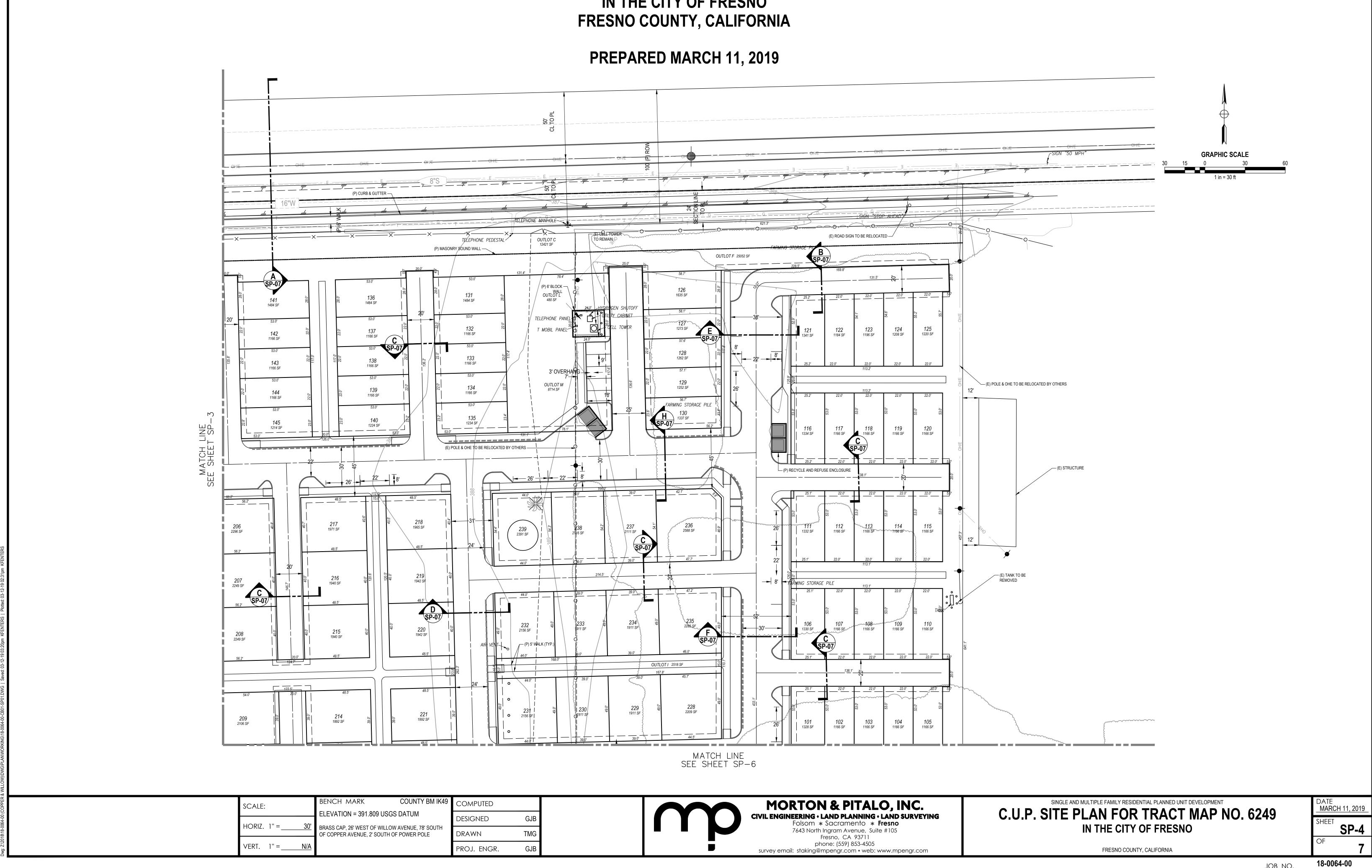
_	Fresno, CA 93711
	phone: (559) 853-4505
	survey email: staking@mpengr.com • web: www.mpengr.com



COMPUTED	
DESIGNED	GJB
DRAWN	TMG
PROJ. ENGR.	GJB

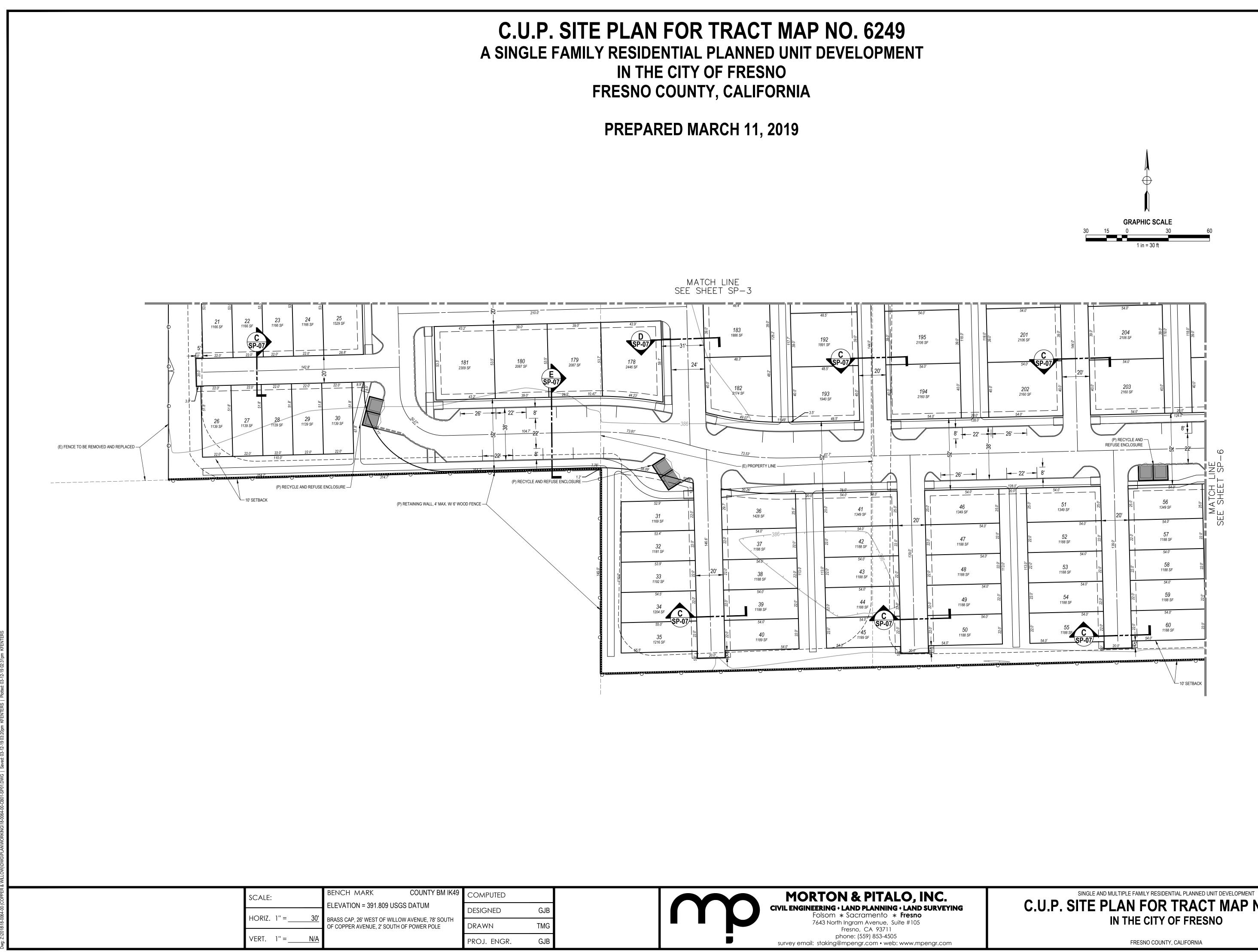
JOB NO. \_

18-0064-00



COPPER & V	SCALE:	BENCH MARK COUNTY BM IK49	COMPUTED		MORTON & PITALO, INC.
3(18-0064-00 (	HORIZ. 1'' = <u>30'</u>	ELEVATION = 391.809 USGS DATUM BRASS CAP, 26' WEST OF WILLOW AVENUE, 78' SOUTH OF COPPER AVENUE, 2' SOUTH OF POWER POLE	designed drawn	GJB TMG	<b>CIVIL ENGINEERING + LAND PLANNING + LAND SURVEYING</b> Folsom * Sacramento * <b>Fresno</b> 7643 North Ingram Avenue, Suite #105
Dwg. Z:\2018	VERT. 1'' = <u>N/A</u>		PROJ. ENGR.	GJB	Fresno, CA 93711 phone: (559) 853-4505 survey email: staking@mpengr.com • web: www.mpengr.com

# C.U.P. SITE PLAN FOR TRACT MAP NO. 6249 A SINGLE FAMILY RESIDENTIAL PLANNED UNIT DEVELOPMENT IN THE CITY OF FRESNO

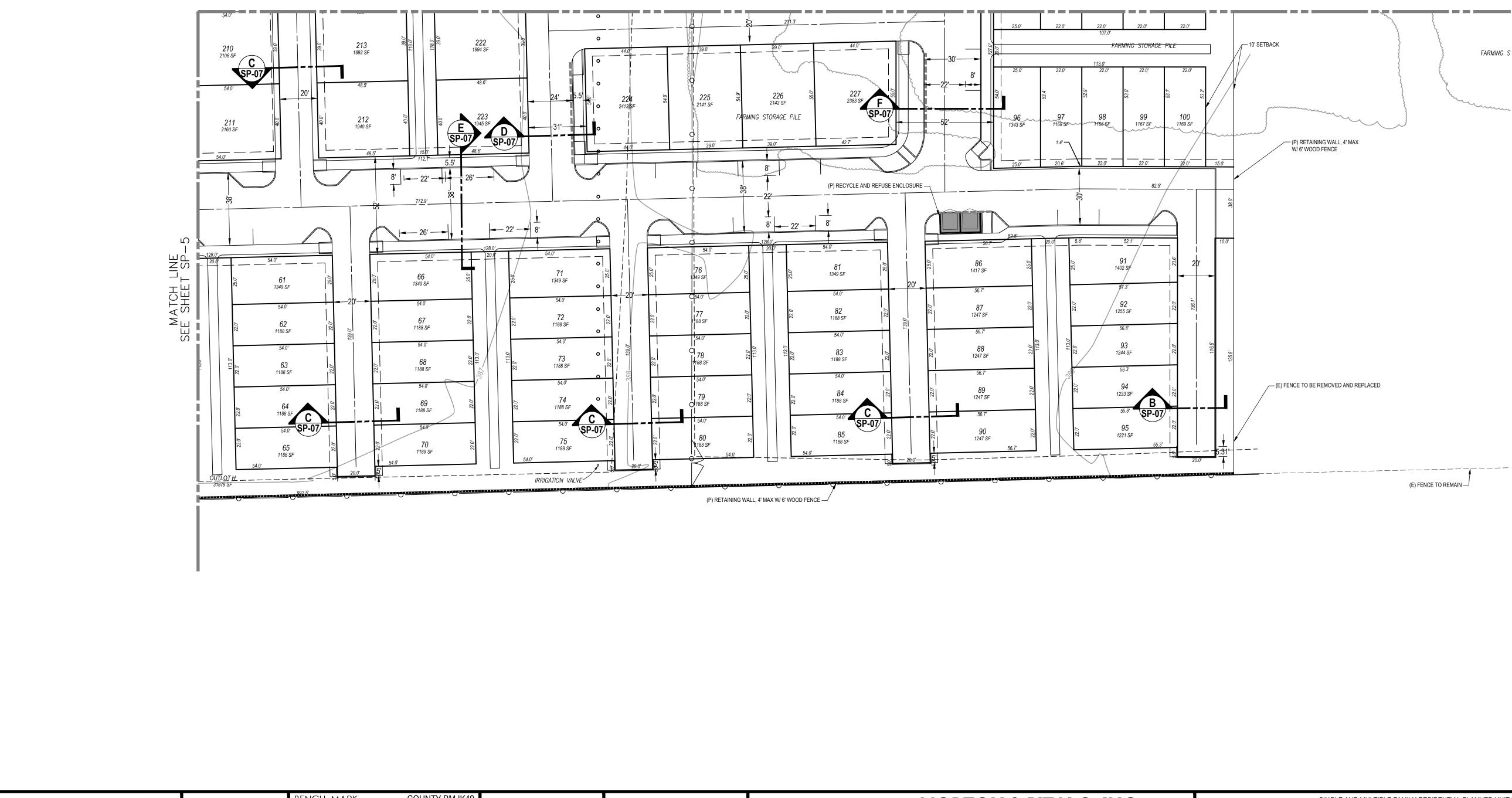


COMPUTED	
DESIGNED	GJ
DRAWN	TM
PROJ. ENGR.	GJ

# C.U.P. SITE PLAN FOR TRACT MAP NO. 6249

DATE MARCH 11, 2019 SHEET SP-5 OF

18-0064-00 JOB NO. \_



	scale:	BENCH MARK	COUNTY BM IK49
3		ELEVATION = 391.809 USGS	DATUM
	HORIZ. 1'' = <u>30'</u>	BRASS CAP, 26' WEST OF WILLOW A OF COPPER AVENUE, 2' SOUTH OF F	
	VERT. 1'' = <u>N/A</u>	OF COFFER AVENUE, 2 SOUTH OF F	OWER FOLE

## C.U.P. SITE PLAN FOR TRACT MAP NO. 6249 A SINGLE FAMILY RESIDENTIAL PLANNED UNIT DEVELOPMENT IN THE CITY OF FRESNO FRESNO COUNTY, CALIFORNIA

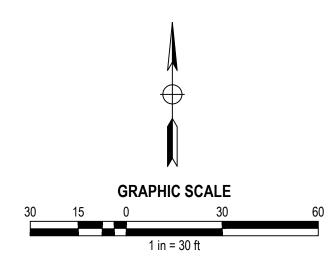
PREPARED MARCH 11, 2019

MATCH LINE SEE SHEET SP-4

COMPUTED DESIGNED GJB DRAWN TMG GJB PROJ. ENGR.

**MORTON & PITALO, INC.** CIVIL ENGINEERING + LAND PLANNING + LAND SURVEYING Folsom \* Sacramento \* Fresno 7643 North Ingram Avenue, Suite #105 Fresno, CA 93711

phone: (559) 853-4505 survey email: staking@mpengr.com • web: www.mpengr.com

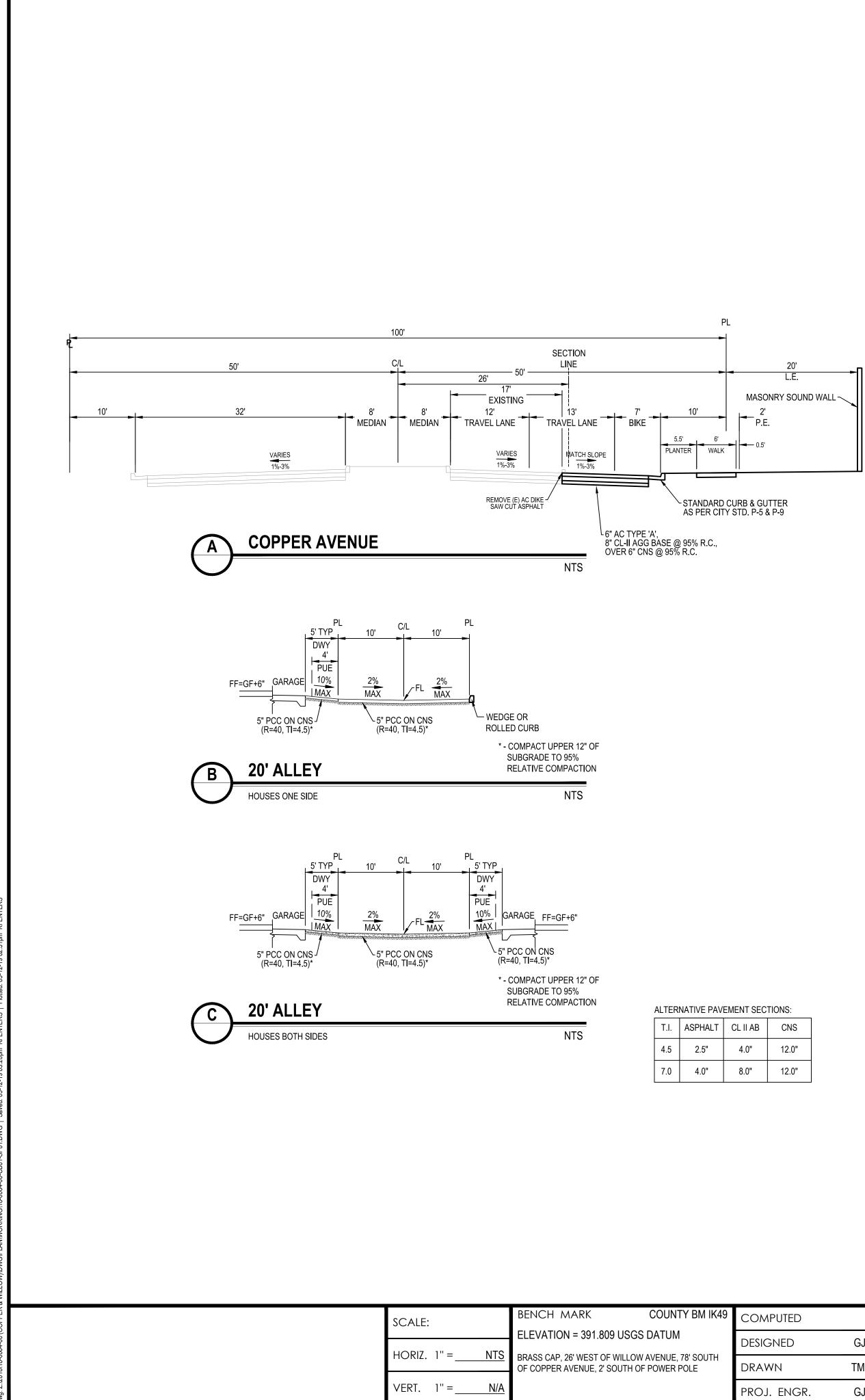


## SINGLE AND MULTIPLE FAMILY RESIDENTIAL PLANNED UNIT DEVELOPMENT C.U.P. SITE PLAN FOR TRACT MAP NO. 6249 IN THE CITY OF FRESNO

DATE MARCH 11, 2019 SHEET SP-6 OF

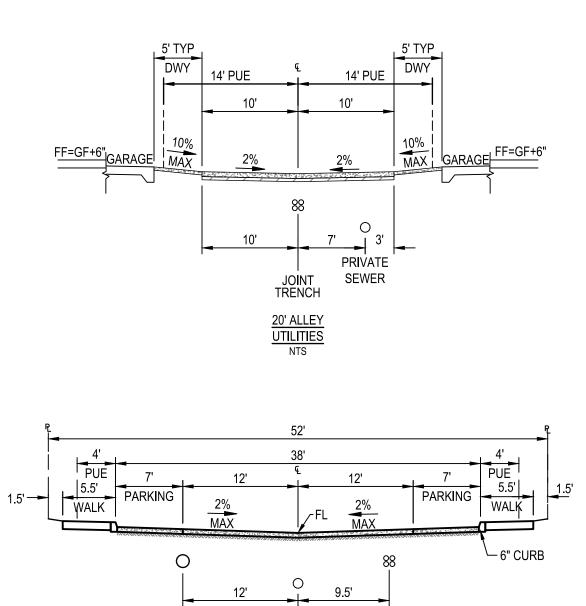
FRESNO COUNTY, CALIFORNIA

18-0064-00 JOB NO. \_



## C.U.P. SITE PLAN FOR TRACT MAP NO. 6249 A SINGLE FAMILY RESIDENTIAL PLANNED UNIT DEVELOPMENT IN THE CITY OF FRESNO FRESNO COUNTY, CALIFORNIA

PREPARED MARCH 11, 2019





JOINT TRENCH

CITY

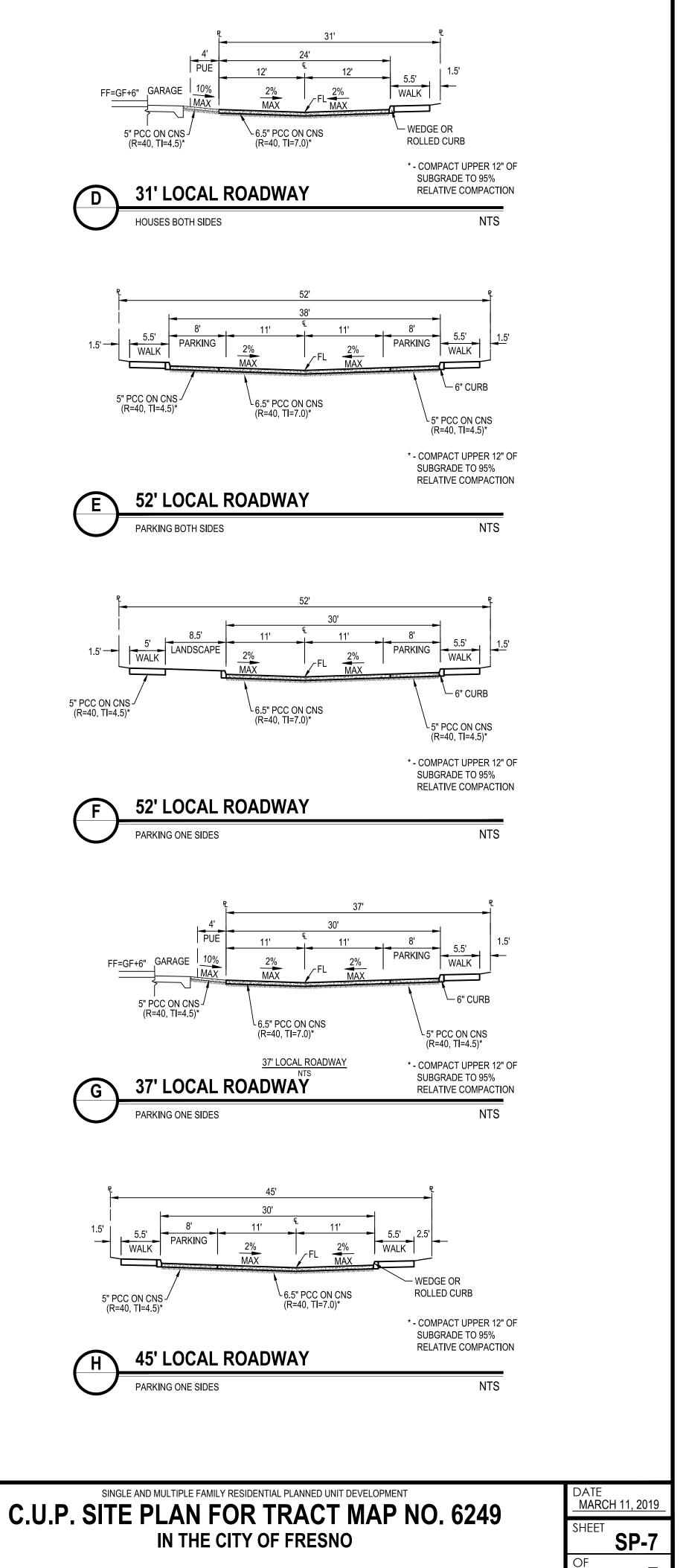
SEWER

CITY

WATER

IENT SECTIONS:		
CL II AB	CNS	
4.0"	12.0"	
8.0"	12.0"	

COMPUTED		MORTON & PITALO, I
DESIGNED	GJB	CIVIL ENGINEERING + LAND PLANNING + LAND S Folsom * Sacramento * Fresno
DRAWN	TMG	7643 North Ingram Avenue, Suite #105 Fresno, CA 93711
PROJ. ENGR.	GJB	phone: (559) 853-4505 survey email: staking@mpengr.com • web: www.mpe



FRESNO COUNTY, CALIFORNIA