

2600 Fresno Street, Room 3043 Fresno, California 93721-3604 (559) 621-8277 www.fresno.gov

September 18, 2019

Jennifer K. Clark, AICP, HDFP
Director

Please reply to:
Kelsey George
559-621-8060
Kelsey.George@fresno.gov

Mike de Alba DE ALBA ARCHITECTURE info@mikedealba.com (Sent via email only)

SUBJECT: CONDITIONAL USE PERMIT APPLICATION NO. P18-03989 FOR PROPERTY LOCATED AT 267 W BEECHWOOD AVE (APN: 30312104))

Dear Mike de Alba:

The Fresno Planning Commission, on September 18, 2019, approved Conditional Use Permit Application No. P18-03989, which was filed by Mike deAlba, DeAlba Architecture, on behalf of Star Housing Project, Inc., and pertains to 0.22 acre of property located at 267 West Beechwood Avenue in the Pinedale Neighborhood Community bounded by West Spruce, North San Pablo, West Locustl, and North Coillege Avenues. The applicant proposes the construction of a market rate 2-unit attached multiple family residential townhouse development on property zoned RS-5/UGM (Residential Single Family, Medium Density/Urban Growth Management). The proposed project was determined to be exempt from the California Environmental Quality Act by the Planning and Development Department on August 5, 2019 through a Class 32 Categorical Exemption.

The approval of this project is subject to compliance with the following Conditions of Approval:

PART A - ITEMS TO BE COMPLETED

The following items are required prior to issuance of building permits, prior to occupancy, and/or commencement of land activity:

Planner to check when completed			
	Development shall take place in accordance with Exhibits A P18-03989 CP1.pdf uploaded on 05/29/2019.		
	Transfer all comments and conditions on Exhibits to the corrected exhibit(s) and submit to planner at least 15 days prior to issuance of building permits.		
	In accordance with Goals, Objectives and Policies of the Pinedale Neighborhood Plan, new residential development shall comply with the Planning and Development Department's Design Guidelines for Infill Parcels of Land. The project applicant shall implement the following measures:		

1. Each side of a building that is visible from a street shall be designed with a complementary level of detailing and quality of materials as the primary facade. Design measures should be utilized to avoid large scale, massive, monolithic, and/or repetitive "institutional" visual appearances. Submit elevations inclusive of modifications for review and approval.

Buildings shall have an attractive appearance on all sides, not just on their front elevations. Side and rear elevations which are visible from the public rights-of-way or which are adjacent to common areas or paths of travel shall incorporate aesthetic enhancements and character defining features to reinforce the quality and character of the development. No monolithic walls shall be permitted. Design features as well as attached architectural elements and details such as, veneer siding, window trim (e.g., poly foam with stucco, shutters, or wood shall be provided and shall not be flush with the pane of the home), decorative attic vents, awnings, Juliette balconies, trellises, and lighting fixtures shall be designed to be consistent with other elements of the primary façade; and, use of texture, relief, and/or color can be utilized to add interest to otherwise blank walls.

PART B - OTHER AGENCY COMMENTS AND CONDITIONS

To b	e che	cked when completed where applicable
	1.	Building and Safety Services: The items below require a separate process with additional fees and timelines, in addition to the Conditional Use Permit process. 1. Building, Grading and Utility plans are required to be submitted to the Building and
		Safety Services Department for approval permits.
	2.	DPU Planning and Engineering: Project site is located within the jurisdiction of another provider for sanitary sewer service. The applicant should contact Pinedale County Utility District for service conditions and/or restrictions.
	3.	DPU Water Division: Project site is located within the jurisdiction of another provider for water service. The applicant should contact Pinedale Water District for water service conditions and/or restrictions.
	4.	Flood Control District: See attached FMFCD Notice of Requirements (NOR). NOR & Grading plan review fees due. Drainage fees due.
	5.	 Fresno County Environmental Health: Recommended Conditions of Approval: Construction permits for the proposed project should be subject to assurance of sewer capacity of the Regional Wastewater Treatment Facility. Concurrence should be obtained from the California Regional Water Quality Control Board (RWQCB). For more information, contact staff at (559) 445-5116. Construction permits for the proposed project should be subject to assurance that the community water system has the capacity and quality to serve this project. Concurrence should be obtained from the State Water Resources Control Board, Division of Drinking Water-Southern Branch. For more information call (559) 447-3300. The proposed construction project has the potential to expose nearby residents to
		elevated noise levels. Consideration should be given to the Citv's municipal code.

	 As a measure to protect ground water, all water wells and/or septic systems that exist or have been abandoned within the project area should be properly destroyed by an appropriately licensed contractor. Should any underground storage tank(s) be found during the project, the applicant shall apply for and secure an Underground Storage Tank Removal Permit from the Fresno County Department of Public Health, Environmental Health Division. Contact the Certified Unified Program Agency at (559) 600-3271 for more information.
6.	Public Works Traffic Planning: See Traffic Planning Conditions of Approval and red- lined Exhibit CP1 A dated May 29, 2019. For questions, please contact Andreina Aguilar at (559) 621-621-8674 or at Andreina. Aguilar @fresno.gov.
7.	Irrigation District: Please refer to FID's comment letter in documents tab, also attached.

PART - OTHER/MISCELLANEOUS REQUIREMENTS

- 1. Development shall take place in accordance with the Conditions of Approval prepared for P18-03989 dated September 18, 2019.
- 2. Approval of this special permit shall be considered null and void in the event of failure by the applicant and/or the authorized representative, architect, engineer, or designer to disclose and delineate all facts and information relating to the subject property and the proposed development including, but not limited to, the following:
- All existing and proposed improvements including but not limited to buildings and structures, signs and their uses, trees, walls, driveways, outdoor storage, and open land use areas on the subject property and all of the preceding which are located on adjoining property and may encroach on the subject property;
 - a. All public and private easements, rights-of-way and any actual or potential prescriptive easements or uses of the subject property; and,
 - b. Existing and proposed grade differentials between the subject property and adjoining property zoned or planned for residential use.
- 4. Approval of this special permit may become null and void in the event that development is not completed in accordance with all the conditions and requirements imposed on this special permit, the Zoning Ordinance, and all Public Works Standards and Specifications. The Development and Resource Management Department shall not assume responsibility for any deletions or omissions resulting from the special permit review process or for additions or alterations to construction plans not specifically submitted and reviewed and approved pursuant to this special permit or subsequent amendments or revisions.

APPEALS

A notice indicating the Notice of Public Hearing for the intended approval of this project was mailed to nearby property owners on September 6, 2019 which commenced a 10 day comment period. No comments were received and the Planning Commission approved the project on September 18, 2019. This commences a 15 day appeal period. Should an appeal be received, it shall be scheduled to be heard before the City Council.

Please be advised that this project may be subject to a variety of discretionary conditions of approval. These conditions based on adopted City plans, ordinances and policies; those determined to be required through the interdepartmental/interagency review process; and those determined through the environmental assessment process as necessary to mitigate adverse effects on the health, safety and welfare of the community. The conditions of approval may also include requirements for development and use that would, on the whole, enhance the project and its relationship to the neighborhood and environment.

All conditions of approval based on adopted plans, codes, and regulations are mandatory. Conditions based on the FMC may only be modified by variance, provided the findings required by FMC Section 15-5506 can be made. Discretionary conditions of approval may be appealed, but will ultimately be deemed mandatory unless appealed in writing to the Director within 15 days. In the event you wish to appeal the Director's decision, you may do so by filing a written appeal with the Director. The appeal shall include the appellant's interest in or relationship to the subject property, the decision or action appealed and specific reasons why the applicant believes the decision or action appealed should not be upheld.

If you wish to appeal the decision, a written request must be received at the Planning and Development Department **by October 4, 2019.** The written request should be addressed to Jennifer K. Clark, Director, and include the application number referenced above.

BACKCHECK PROCESS

<u>Please Note:</u> To complete the back-check process for building permits relative to planning and zoning issues, submit one hard copy and an electronic copy of this corrected, final site plan, in addition to the required building sets which are to include elevations, landscape, and irrigation plans, any fees and title reports for required covenants, and any required studies or analyses to Kelsey George in the Development Services Division for final review and approval, <u>at least 15 days before applying for building permits</u>.

It may be necessary to resubmit these "corrected exhibits" a second time if not all the conditions have been complied with or are not shown on the exhibits. Once the "corrected exhibits" are approved by the Development Services Division, please place these exhibits in the plan check set and contact the Development Services Division, along with Traffic Planning, to set up an appointment to signoff and stamp these exhibits. Please bring one additional copy of the site plan exhibit(s) to this appointment so that the Development Services Division has a final signed-off copy of the site plan.

Copies of the final approved site plan, elevations, landscaping, and irrigation plans stamped by the Development Services Division must be submitted for unstamped copies of the same in each of the sets of construction plans submitted for plan check prior to the issuance of building permits.

EXPIRATION DATES

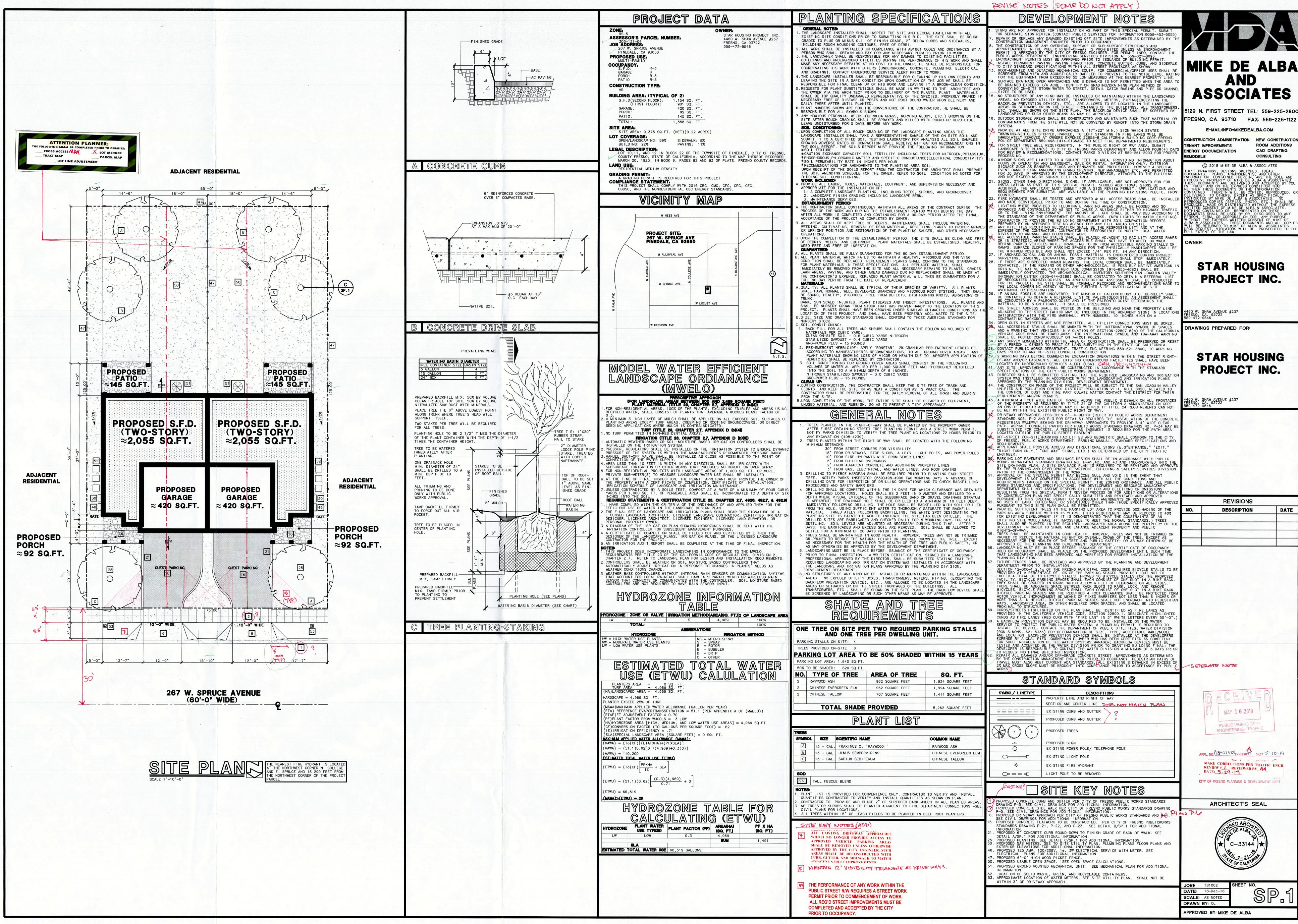
The exercise of rights granted by this special permit must be commenced by **September 18, 2022** (three years from the date of approval), pursuant to FMC Section 15-5013. An extension of up to one additional year may be granted, provided that the findings required under FMC Section 15-5013-A.1 are made by the Director. All required improvements must be installed prior to the operation of the proposed use.

Pursuant to Section 15-5308 of the FMC an expiration date of seven years from the date of approval has been established for Conditional Use Permits. Therefore, the approval for P18-03989 shall expire on **September 18**, **2026** and a new conditional use permit must be obtained prior to that expiration date for the use only (not the physical structure(s)).

Our goal is to continuously improve our customer service. Please take a moment to complete a quick survey linked <u>here</u>. If you have any questions regarding this letter, feel free to give me a call at the number listed above.

Sincerely,

Kelsey George, Planner Development Services Division





SUBJECT: Conditions of Approval for **P18-03989**

DATE: May 29, 2019

TO: Joann Zuniga

Development and Resource Management Department

FROM: Andreina Aguilar, Engineer I

Public Works Department, Traffic Planning Section

APN: 303-121-04 ADDRESS: 267 WEST SPRUCE AVENUE

ATTENTION:

The items below require a separate process with additional fees and timelines, in addition to the development permit process. Submit the following items early to avoid delaying approval of building permits. Final approval of the site plan is contingent on receipt of all items checked below

	lilding permits. Final approval of the site plan is of	Point of Contact	Department and Contact Information
x	A Lot Merger may be required. The parcel configuration depicted for the proposed development does not conform to record information. A Parcel Merger is required to establish this configuration prior to building permits or submit a revised exhibit confining the proposed development within existing parcel lines.	Joann Zuniga	Planning and Resource Management Department (559) 621-8357 Joann.Zuniga@fresno.gov

ATTENTION:

Prior to resubmitting the corrected exhibit, provide the following information on the site plan:

A. GENERAL REQUIREMENTS

1. Identify all property lines and proposed Lot/Parcel Merger.

B. OFFSITE INFORMATION:

1. Identify existing driveway approach to be removed.

PUBLIC IMPROVEMENT REQUIREMENTS

The following requirements are based on city records and the accuracy of the existing and proposed on-site and off-site conditions depicted on the exhibits submitted. Requirements not addressed due to omission or misrepresentation of information, on which this review process is dependent, will be imposed whenever such conditions are disclosed. Construct additional offsite improvements, including but not limited to, concrete curb, gutter, sidewalk, approaches, ramps, pavement, utility relocations, etc. in accordance with City of Fresno's Public Works Standards, Specifications and the approved street plans.

Repair all damaged and/or off grade off-site concrete street improvements as determined by the City of Fresno Public Works Department, Construction Management Division, (559) 621-5600. Pedestrian paths of travel must also meet current accessibility regulations. All existing sidewalks in excess of 2% maximum cross slope must be brought into compliance **prior** to acceptance by Public Works.

Underground all existing off-site overhead utilities within the limits of this site/map as per FMC Section 15-2017.

The construction of any overhead, surface or sub-surface structures and appurtenances in the public right of way is prohibited unless an encroachment permit is approved by the City of Fresno Public Works Department, Traffic and Engineering Services Division, (559) 621-8693. Encroachment permits must be approved **prior** to issuance of building permits.

Spruce Avenue: Local

- 1. Construction Requirements:
 - a. Construct driveway approaches to Public Works Standards P-1 and P-6, as approved on the site plan. Construct permanent paving as needed per Public Works Standard P-48.
 - b. Maintain a **12**' visibility triangle at all driveways, per Fresno Municipal Code (FMC) 15-2018B.
 - c. Remove abandoned (existing driveway approaches not identified for utilization) or reduce excessive width driveway approaches as noted on **Exhibit** "A", and install sidewalk, curb and gutter per City of Fresno Public Works Standard Drawing P-5 to match existing or proposed street improvement line and grade per Fresno Municipal Code (FMC) 13-211.
 - d. If not existing, construct concrete curb, gutter and sidewalk to Public Works Standard P-5. The curb shall be constructed to a 10' residential pattern. Construct a 4' residential sidewalk. Planting of street trees shall conform to the minimum spacing guidelines as stated in the Standard Specification, Section 26-2.11(C).

All improvements shall be constructed in accordance with the City of Fresno, Public Works Department Standard Drawings and Specifications. The performance of any work within the public street right of way (including pedestrian and utility easements) requires a **STREET WORK PERMIT prior** to commencement of work. When preparing Street Plans and/or Traffic Control Plans, contact Harmanjit Dhaliwal at (559) 621-8694, **10 working days** in advance, to make sure that sidewalks or an approved accessible path remain open during construction. Submit construction plans for all required work, in a single package, to the City of Fresno's, Traffic and Engineering Services Division. All work shall be reviewed, approved, completed, and accepted **prior** to obtaining a certificate of occupancy. Utility poles, street lights, signals, etc. shall be relocated as determined by the City Engineer.

Two working days before commencing excavation operations within the street right of way and/or utility easements, all existing underground facilities shall have been located by Underground Services Alert (USA) Call 811.

All survey monuments within the area of construction shall be preserved or reset by a person licensed to practice Land Surveying in the State of California.

PRIVATE IMPROVEMENT REQUIREMENTS

<u>Off-Street Parking Facilities and Geometrics</u>: The driveway is required to meet the City of Fresno's Parking Manual, Public Works Standards and Specifications.

1. Off-Street parking facilities and geometrics shall conform to the City of Fresno Public Works Department, Parking Manual and Standard Drawings **P-21**, **P-22**, **P-23**.

<u>Traffic Signal Mitigation Impact (TSMI) Fee</u>: This project shall pay all applicable TSMI Fees at the time of building permit. Contact the Public Works Department, Frank Saburit at (559)621-8797. The fees are based on the Master fee schedule.

<u>Fresno Major Street Impact (FMSI) Fees:</u> This entitlement is in the **New Growth Area**; therefore pay all applicable growth area fees and City-wide regional street impact fees. Contact the Public Works Department, Frank Saburit at (559) 621-8797.

Regional Transportation Mitigation Fee (RTMF): Pay all applicable RTMF fees to the Joint Powers Agency located at 2035 Tulare Street, Suite 201, Fresno, CA 93721; (559) 233-4148 ext. 200; www.fresnocog.org. Provide proof of payment or exemption **prior** to issuance of certificate of occupancy.

Questions relative to these conditions may be directed to Andreina Aguilar (559) 621-8674 or Andreina.Aguilar@fresno.gov in the Public Works Department, Traffic Planning Section.

No. 2018-0398

FRESNO METROPOLITAN FLOOD CONTROL DISTRICT NOTICE OF REQUIREMENTS

Page 1 of 3

PUBLIC AGENCY

JOANN ZUNIGA **DEVELOPMENT SERVICES/PLANNING** CITY OF FRESNO 2600 FRESNO STREET, THIRD FLOOR FRESNO, CA 93721

DEVELOPER

MIKE DE ALBA, DE ALBA ARCHITECTURE 5129 N. FIRST ST. FRESNO, CA 93710

PROJECT NO: 2018-03989

ADDRESS:

267 W. SPRUCE AVE.

APN:

303-121-04

6/7/19 SENT:

Drainage Area(s)	Preliminary Fee(s)	Development Review Service Charge(s)	Fee(s)	
CO2	\$1,018.00	NOR Review	\$50.00	To be paid prior to release of District comments to Public Agency and Developer.
		Grading Plan Review	\$100.00	Amount to be submitted with first grading plan submittal.
	Total Drainage Fee: \$1,018.0	Total Service Charge:	\$150.00	

The proposed development will generate storm runoff which produces potentially significant environmental impacts and which must be properly discharged and mitigated pursuant to the California Environmental Quality Act and the National Environmental Policy Act. The District in cooperation with the City and County has developed and adopted the Storm Drainage and Flood Control Master Plan. Compliance with and implementation of this Master Plan by this development project will satisfy the drainage related CEQA/NEPA impact of the project mitigation requirements.

Pursuant to the District's Development Review Fee Policy, the subject project shall pay review fees for issuance of this Notice of Requirements (NOR) and any plan submittals requiring the District's reviews. The NOR fee shall be paid to the District by Developer before the Notice of Requirement will be submitted to the City. The Grading Plan fee shall be paid upon first submittal. The Storm Drain Plan fee shall be paid prior to return/pick up of first submittal.

The proposed development shall pay drainage fees pursuant to the Drainage Fee Ordinance prior to issuance of a building permit at the rates in effect at the time of such issuance. The fee indicated above is valid through 2/29/20 based on the site plan submitted to the District on 5/28/19 Contact FMFCD for a revised fee in cases where changes are made in the proposed site plan which materially alter the proposed impervious area.

Considerations which may affect the fee obligation(s) or the timing or form of fee payment:

- Fees related to undeveloped or phased portions of the project may be deferrable. a.)
- Fees may be calculated based on the actual percentage of runoff if different than that typical for the zone district under b.) which the development is being undertaken and if permanent provisions are made to assure that the site remains in that configuration.
- Master Plan storm drainage facilities may be constructed, or required to be constructed in lieu of paying fees. c.)
- The actual cost incurred in constructing Master Plan drainage system facilities is credited against the drainage fee d.) obligation.
- When the actual costs incurred in constructing Master Plan facilities exceeds the drainage fee obligation, e.) reimbursement will be made for the excess costs from future fees collected by the District from other development.
- Any request for a drainage fee refund requires the entitlement cancellation and a written request addressed to the General Manager of the District within 60 days from payment of the fee. A non refundable \$300 Administration fee or f.) 5% of the refund whichever is less will be retained without fee credit.

FRESNO METROPOLITAN FLOOD CONTROL DISTRICT NOTICE OF REQUIREMENTS

Page 2 of 3

Approval of this development shall be conditioned upon compliance with these District Requirements.

1.	_X_ a	Drainage from the site shall BE DIRECTED TO SPRUCE AVENUE.				
	b	Grading and drainage patterns shall be as identified on Exhibit No.				
	— c	The grading and drainage patterns shown on the site plan conform to the adopted Storm Drainage and Flood Control Master Plan.				
2.		posed development shall construct and/or dedicate Storm Drainage and Flood Control Master Plan facilities within the development or necessitated by any off-site improvements required by the approving agency:				
		Developer shall construct facilities as shown on Exhibit No. 1 as				
	X	None required.				
3.		owing final improvement plans and information shall be submitted to the District for review prior to final ment approval:				
	X	Grading Plan				
	-	Street Plan				
	2,2	Storm Drain Plan				
		Water & Sewer Plan				
		Final Map				
		Drainage Report (to be submitted with tentative map)				
		Other				
		None Required				
4.	Availabi	lity of drainage facilities:				
	X a	Permanent drainage service is available provided the developer can verify to the satisfaction of the City that runoff can be safely conveyed to the Master Plan inlet(s).				
	b	. The construction of facilities required by Paragraph No. 2 hereof will provide permanent drainage service.				
	— с	Permanent drainage service will not be available. The District recommends temporary facilities until permanent service is available.				
	d	See Exhibit No. 2.				
5.	The proposed development:					
		Appears to be located within a 100 year flood prone area as designated on the latest Flood Insurance Rate Maps available to the District, necessitating appropriate floodplain management action. (See attached Floodplain Policy.)				
	X	Does not appear to be located within a flood prone area.				
5.		The subject site contains a portion of a canal or pipeline that is used to manage recharge, storm water, and/or flood flows. The existing capacity must be preserved as part of site development. Additionally, site development may not interfere with the ability to operate and maintain the canal or pipeline.				

FRESNO METROPOLITAN FLOOD CONTROL DISTRICT NOTICE OF REQUIREMENTS

Page 3 of 3

- 7. The Federal Clean Water Act and the State General Permits for Storm Water Discharges Associated with Construction and Industrial Activities (State General Permits) require developers of construction projects disturbing one or more acres, and discharges associated with industrial activity not otherwise exempt from National Pollutant Discharge Elimination System (NPDES) permitting, to implement controls to reduce pollutants, prohibit the discharge of waters other than storm water to the municipal storm drain system, and meet water quality standards. These requirements apply both to pollutants generated during construction, and to those which may be generated by operations at the development after construction.
- H

No. 2018-03989

- a. State General Permit for Storm Water Discharges Associated with Construction Activities, effective July 1, 2010, as amended. A State General Construction Permit is required for all clearing, grading, and disturbances to the ground that result in soil disturbance of at least one acre (or less than one acre) if part of a larger common plan of development or sale). Permittees are required to: submit a Notice of Intent and Permit Registration Documents to be covered and must pay a permit fee to the State Water Resources Control Board (State Board), develop and implement a storm water pollution prevention plan, eliminate non-storm water discharges, conduct routine site inspections, train employees in permit compliance, and complete an annual certification of compliance.
- b. State General Permit for Storm Water Discharges Associated with Industrial Activities, April, 2014 (available at the District Office). A State General Industrial Permit is required for specific types of industries described in the NPDES regulations or by Standard Industrial Classification (SIC) code. The following categories of industries are generally required to secure an industrial permit: manufacturing; trucking; recycling; and waste and hazardous waste management. Specific exemptions exist for manufacturing activities which occur entirely indoors. Permittees are required to: submit a Notice of Intent to be covered and must pay a permit fee to the State Water Resources Control Board, develop and implement a storm water pollution prevention plan, eliminate non-storm water discharges, conduct routine site inspections, train employees in permit compliance, sample storm water runoff and test it for pollutant indicators, and annually submit a report to the State Board.
- c. The proposed development is encouraged to select and implement storm water quality controls recommended in the Fresno-Clovis Storm Water Quality Management Construction and Post-Construction Guidelines (available at the District Office) to meet the requirements of the State General Permits, eliminate the potential for non-storm water to enter the municipal storm drain system, and where possible minimize contact with materials which may contaminate storm water runoff.
- 8. A requirement of the District may be appealed by filing a written notice of appeal with the Secretary of the District within ten days of the date of this Notice of Requirements.
- 9. The District reserves the right to modify, reduce or add to these requirements, or revise fees, as necessary to accommodate changes made in the proposed development by the developer or requirements made by other agencies.

10.	<u>X</u>	See Exhibit No.	2 for additional comments,	, recommendations and requirer	ments.
-----	----------	-----------------	----------------------------	--------------------------------	--------

Debbie Campbell

Design Engineer

Michael Maxwell


Project Engineer

OTHER REQUIREMENTS EXHIBIT NO. 2

The minimum finish floor elevation shall be 346.34 (U.S.G.S. Datum).

Lot coverage must be provided to the District prior to submittal of improvement plans. The final drainage fee will be calculated commensurate with the lot coverage provided by the developer. If the lot coverage indicates a density higher than Master Planned, mitigation may be required. The lot coverage calculated by the District includes the front yard walkway, sidewalk walkway and the rear yard patio equaling an additional 6% of impervious area in addition to the City's typical lot coverage calculation.

Development No. <u>CUP 2018-03989</u>







TELEPHONE (559) 233-7161 FAX (559) 233-8227 2907 S. MAPLE AVENUE FRESNO, CALIFORNIA 93725-2208

May 29, 2019

Alondra Wilson Department and Resource Management City of Fresno 2600 Fresno Street, Third Floor Fresno, CA 93721

RE:

Planning Application No. P18-03989 N/E Herndon and Ingram avenues

Dear Ms. Wilson:

The Fresno Irrigation District (FID) has reviewed the Planning Application No. P18-03989 for which the applicant is proposes to allow a 2 unit attached multi-family residential townhouse on property zoned RS-5 (Residential Single Family, Medium Density), APN: 303-121-04. FID has the following comments:

- 1. FID does not own, operate or maintain any facilities located on the subject property, as shown on the attached FID exhibit map.
- 2. For informational purposes, FID's Bullard No. 124 runs westerly, crosses Minarets Avenue approximately 700 feet north of the subject property, crosses Spruce Avenue approximately 200 feet west of the subject property, and crosses Locust Avenue approximately 400 feet southwest of the subject property, as shown on the attached FID exhibit map. Should this project include any street and or utility improvements along Minarets Avenue, Spruce Avenue, Fir Avenue, Locust Avenue, or in the vicinity of this pipeline, FID requires it review and approve all plans.

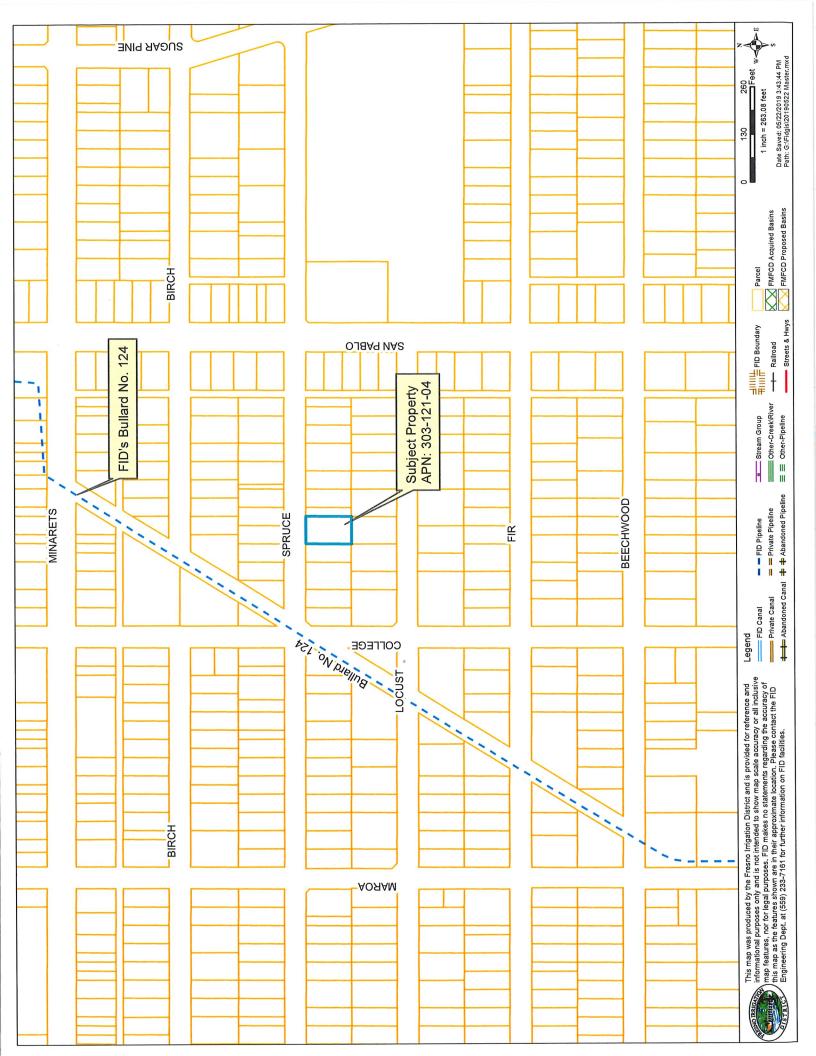
Thank you for submitting this for our review. We appreciate the opportunity to review and comment on the subject documents for the proposed project. If you have any questions please feel free to contact Jeremy Landrith at (559) 233-7161 extension 7407 or jlandrith@fresnoirrigation.com.

Sincerely,

Laurence Kimura, P.E.

Chief Engineer

Attachment



Jeremy Landrith

From: do_not_reply@fresno.gov

Sent: Sunday, May 26, 2019 4:01 AM

To: Engineering Review

Cc:Joann.Zuniga@fresno.govSubject:Review Due Soon - P18-03989

Follow Up Flag: Follow up

Flag Status: Flagged

A Review Task assigned to you and associated to Planning Application P18-03989 is due soon. Please complete your review and update your response. You can view details of the record online.

Comment:

Address: 267 W SPRUCE AVE, FRESNO, CA 936501154

Description: Conditional Use Permit Application No. P18-03989 was filed by Mike deAlba, DeAlba Architecture, on behalf of Star Housing Project, Inc., and pertains to 0.22 acre of property located at 267 West Spruce Avenue in the Pinedale Neighborhood Community, north of West Herndon Avenue between North Ingram and North Blackstone Avenues in Northwest Fresno. The applicant proposes a market rate 2-unit attached multiple family residential townhouse development on property zoned RS-5 (Residential Single Family, Medium Density).

Menu

Help

File Date: <u>12/28/2018</u>

Application Status: In Review

Application Type: Conditional Use Permit

Application Detail: Detail

Description of Work: Conditional Use Permit Application No. P18-03989 was filed by Mike deAlba, DeAlba F

Neighborhood Community, north of West Herndon Avenue between North Ingram and

on property zoned RS-5 (Residential Single Family, Medium Density).

Application Name: 267 W. Spruce Avenue 2-unit Townhouse Development

Address: 267 W SPRUCE AVE, FRESNO, CA 936501154

Owner Name: STAR HOUSING PROJECT INC

Airports

Owner Address: 6771 E CARMALEE, FRESNO, CA 93727

Parcel No: 30312104

Contact Type Organization Name Contact Info: Name

> Applicant DE ALBA ARCHITE... Mike de Alba

License Type Name **Licensed Professionals Info: Primary** License Number

> Workflow Status: Task **Assigned To Status**

> > Alondra Williams Accept **Application** Alondra Williams Assign Revie... **Plan Distribution** Ann Lillie Public Works (CFD)

Andrew S Dodderer Fire Review

Alondra Williams Public Utilities Commi...

Northwest PD No Comment Police Review **Airports**

FAX Fresno Area Express Alondra Williams County PW and Planning

Alondra Williams Caltrans CUSD

School District Hilary Kimber Public Works ROW Lands... Jill Gormley Public Works TIS Review

Louise Gilio Public Works Traffic P... Robert Diaz **DPU Water Division** Kevin Gray **DPU Planning and Engin... Kevin Gray** DPU Solid Waste Manage...

Public Health Fresno County Environm... Christian Mendez Building and Safety Se...

FID Irrigation District FMFCD Flood Control District **SJVAPCD** Air Pollution Control ... PG&E

PGandE

No Comment

No Comment

Reviewed wit...

Review Complete

