



Fresno City Council VEHICLE MILES TRAVELED THRESHOLDS

June 18, 2020



Agenda Title:

Hearing to consider adoption of Vehicle Miles Traveled Thresholds pursuant to Senate Bill 743, which requires local jurisdictions in California to adopt such thresholds by July 1, 2020:

- RESOLUTION Adopting Vehicle Miles Traveled Thresholds as described in the "CEQA Guidelines for Vehicle Miles Traveled Thresholds" document dated June 18, 2020, prepared pursuant to the requirements of California Public Resources Code Section 21099, and CEQA Guidelines Sections 15064.3(b) and 15064.7.
- Direct staff to pursue a mitigation program that includes creation of a citywide mitigation bank, exchange, or other mechanism to allow more options for VMT mitigation.



Outline

- Background
- VMT Thresholds
- Mitigation
- Public Comment
- Recommendation



Background

- Definition
- Why VMT?
- What about LOS?

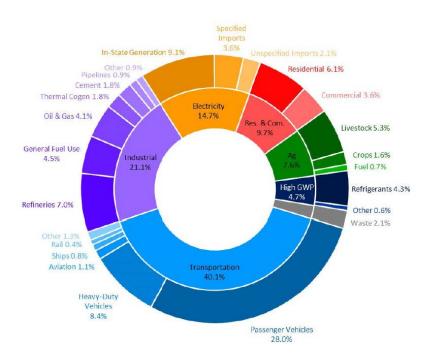


Definition

- Senate Bill 743, signed into law in 2013, requires that a new metric, vehicle miles traveled, be used to identify transportation-related impacts under CEQA starting July 1, 2020.
- VMT is the number of trips generated by a project multiplied by the distance of each trip in miles.
- VMT differs from the existing CEQA metric of Level of Service (LOS), which measures traffic congestion.



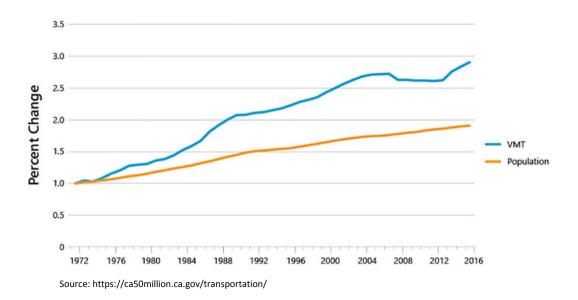
Why VMT?



Source: California Greenhouse Gas Emissions for 2000 to 2017 Trends of Emissions and Other Indicators (California Air Resources Board Report)



Why VMT?









How does LOS fit into the picture?

Level of Service	Flow Rate (pedestrian/minute/meter)	Density (pedestrian per squared meter)	
A	≤ 7	≤ 0.08	
В	7 - 23	0.08 - 0.27	
C	23 - 33	0.27 - 0.45	
D	33 - 49	0.45 - 0.69	
E	49 - 82	0.69 - 1.66	
F	≥ 82	≥ 1.66	

- No longer CEQA transportation metric
- May be used for congestion management and transportation planning.



VMT Thresholds

- Development Projects
- Transportation Projects
- Land Use Plans





- Screening Criteria
- Thresholds



Screening Criteria

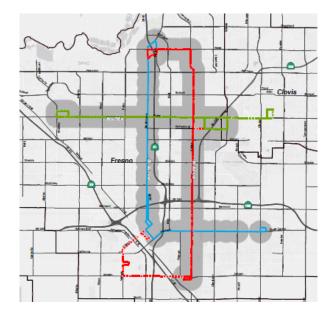
- Projects located within 0.5 mile of a Transit Priority Area/High Quality Transit Area
- Local serving retail of less than 50,000 SF
- Projects generating less than 500 ADT
- Public facilities, such as a police or fire station
- Residential and employment projects that locate in areas with low VMT



Transit Priority Areas & High-Quality Transit Corridors

In Fresno, these include areas within % mile of:

- Courthouse Park, the Amtrak Station, and the future HSR Station
- BRT Route 1 along Blackstone and Ventura/Kings Canyon;
- Route 9 along Shaw Ave
- Route 38 along Cedar Ave





Local Serving Retail







Projects Generating less than 500 Average Daily Trips

Type of Development	# of Units or Square Feet (SF)
Single Family Housing	53 units
Low/Mid-Rise Apartments	68/92 units
Retail	13,250 SF
Office	51,330 SF
Light Industrial	100,800 SF



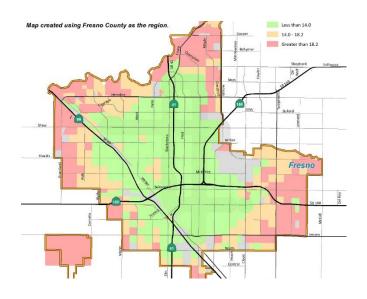
Public Facilities







Areas with Low VMT






Thresholds

OPR Statewide Goal – 15% Reduction

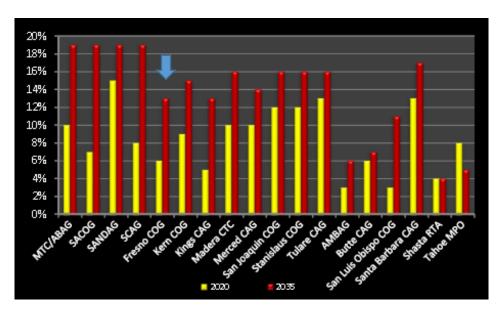
TECHNICAL ADVISORY ON EVALUATING TRANSPORTATION IMPACTS IN CEQA December 2018

Fresno County Regional Transportation Plan /Sustainable Communities Strategy 13% Reduction





Regional Greenhouse Gas Reduction Targets

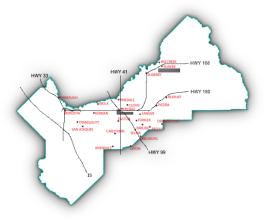


Source: https://ww2.arb.ca.gov/our-work/programs/sustainable-communities-program/regional-plantargets



VMT Region and Model

Fresno County selected as region



COG's new Activity Based Traffic Model (ABM) Used to Calculate Regional VMT





Two VMT Baselines

VMT Per Capita →residential threshold

VMT Per Employee → office threshold







Development Projects - Thresholds

Type of Project	Residential	Office/Industrial	Retail	Mixed Use	Public Facilities (e.g., police and fire stations, community centers)
Proposed Thresholds	13% below existing regional VMT per capita	13% below existing regional VMT per employee	Any net increase in total VMT	Apply thresholds that correspond to uses	Most would be screened out



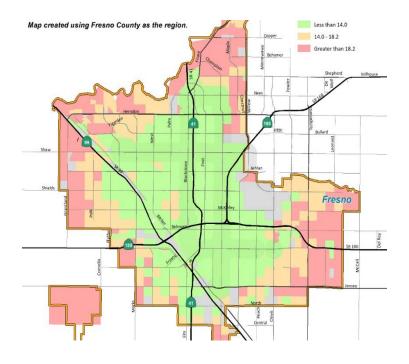
VMT/Capita Screening Map

County VMT per Capita: 16.2

13% Reduction = <u>2.1</u>

VMT per Capita Threshold 14.1

Applies to *Residential* Land Uses





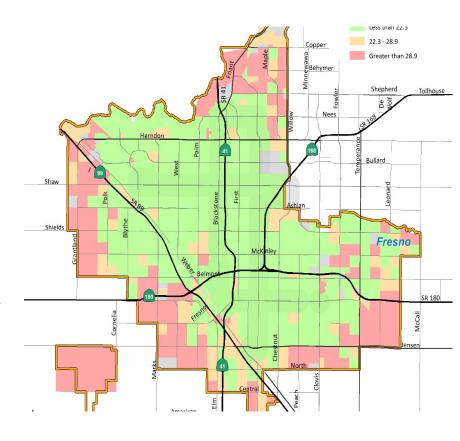
VMT/Employee Screening Map

County VMT per Employee: 25.6

13% Reduction = 3.3

VMT / Employee Threshold 22.3

Applies to *Employee-Based* Land Uses







- Screening Criteria
- Thresholds



Screening Criteria

- Projects that do not create additional trips should screen out, for example:
 - Maintenance and repair of roadways & roadway elements;
 - Addition of Traffic lanes that are not for through-traffic, such as left-, right-, and U-turn pockets or two-way left turn lanes;
 - Addition of capacity on local or collector streets, if the project substantially improves conditions for pedestrians, cyclists and, if applicable, transit;
 - Addition of a new lane that is permanently restricted to transit;
 - Traffic control devices, including transit signal priority
 - Installation of roundabouts or other traffic calming measures




Transportation Projects - Thresholds

Type of Project	Transportation Projects
Proposed Threshold	Any increase in VMT attributable to the project



Transportation Projects - Thresholds



Source: PreseCaltrans Transportation Analysis under CEQntation: A or TAC:

Significance Determinations for

Induced Travel Analysis





Thresholds



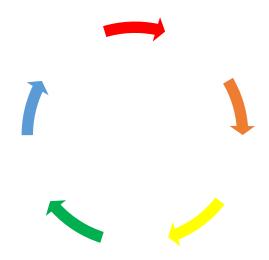
Land Use Plan Threshold

Type of Project	Land Use Plan
Proposed Threshold	Any net increase in per capita VMT when comparing horizon year to base year.



Thresholds will likely change over time

As regional VMT improves or changes, thresholds may need to be adjusted





Mitigation

- Location, Design and Urban Form
- Public Works Improvements
- Transit Upgrades
- Transportation Demand Management

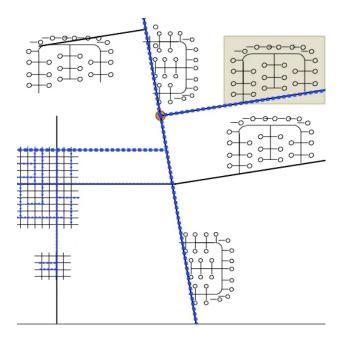


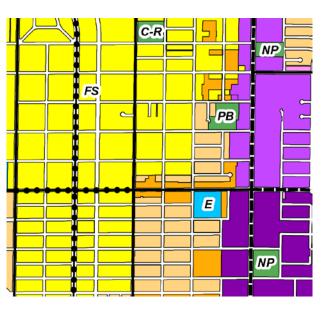
Look to General Plan for Mitigation Strategy

- Goal 4: Emphasize achieving healthy air quality and reduced greenhouse gas emissions
- Goal 8: Develop complete neighborhoods and districts with a
 diverse mix of residential densities, building types, and affordability,
 which are designed to be healthy, attractive, and centered by
 schools, parks, and public and commercial services to provide a
 sense of place, and that provide as many services as possible within
 walking distance.
- Goal 10: Emphasize increased land use intensity and mixed-use development at densities supportive of greater use of transit in Fresno;
- **Goal 11**: Emphasize and plan for **all modes of travel** on local and major streets in Fresno.



Location, Design & Urban Form







Examples:

- Increase access to common goods and services, such as groceries, schools and day care
- Orient project toward transit, pedestrian and bicycle facilities
- Increase development density
- Include affordable housing



Public Works Improvements







Examples

- Increase active transportation options to schools
- Provide higher level bike and pedestrian facilities, such as Class 1 trails or mid-block crossings with Hawk signals;
- Provide traffic calming measures
- Dedicate and construct trails that connect the project with designated bicycle commuting routes
- Upgrade Class II bike lanes to Class IV cycle tracks/protected bike lanes



Transit Upgrades







Examples

- Increase transit service frequency/speed
- Expand the transit network and access to the transit network
- Fund zero-emission transit vehicles, and the associated infrastructure
- Upgrade existing bus routes to high-capacity/high-frequency routes



Transportation Demand Management







 $\underline{\text{This Photo}} \text{ by Unknown Author is licensed under } \underline{\text{CC BY-NC-ND}}$




Examples

- Subsidize vanpools
- Implement a ride-sharing program
- Implement a parking pricing program
- Provide free transit passes
- Provide telework options
- Provide workplace amenities such as showers and secure bike parking
- Implement commute trip reduction education and marketing
- Establish a school pool program



Mitigation Challenges

- Mitigation must last in perpetuity
- Some mitigations are project specific, while others would require a more "Program" or regional approach.
- Not much data available about how much VMT reduction will result from mitigation measures.





Mitigation Reminder

If a project is unable to fully mitigate its impact, it must mitigate to the maximum extent feasible, and then adoption of an EIR with a Statement of **Overriding** Considerations would be required.





Outreach

- August 2019 Present: Participated in the Fresno COG's VMT Guideline process. Member of Technical Advisory Committee, which has met six times. TAC includes 40-50 stakeholders, including local government staff, developers, consultants and Caltrans.
- May 12,2020 VMT Webinar held Attended by 123 participants
- May 13, 2020 VMT Guidelines posted on website; 21-day comment period announced
- May 13, 2020 BIA Monthly Meeting-VMT Draft Guidelines noted
- May 22, 2020 Public Hearing Notices posted in Fresno Bee, et al.
- May 27, 2020 Spanish Public Hearing Notice posted in in Vide en el Valle
- June 2, 2020 Revisions to VMT Guidelines distributed to stakeholders
- June 3, 2020 Planning Commission Meeting held



June Revisions to VMT Guidelines

- Pg. 26, Chapter 4: Significance Thresholds for Development Projects- Added text on the Caltrans Local Development Intergovernmental Review Program for land use projects in section 4.1 to incorporate the Caltrans VMT analysis process;
- Pg. 26: Chapter 4: Significance Thresholds for Development Projects Defined "small" and "large" projects for the purposes of using the Fresno COG VMT Calculation Tool for residential and office projects based on observations from recent model runs;
- Pgs. 35-36, Chapter 5: Significance Thresholds for Transportation Projects- Added a paragraph on induced demand calculation methodologies at the end of the chapter, and also added a flowchart explaining the methodologies; and
- Pg. 43, Chapter 7: Mitigation Strategies, Section 7.2.1-Added text regarding some
 of the VMT mitigation measure reduction percentages being calculated by Fresno
 COG staff using the Fresno COG Activity Based Model (ABM) and locally available
 empirical data. A reference to the COG'S SB 743 Guidelines document was also
 included.



Comments

- Email from Jeff Reid of McCormick Barstow et al LLC, dated June 3, 2020
- Letter from Mike Prandini of the Building Industry Association dated June 3, 2020

Concern: Reference to Caltrans in Chapter 4, pg 26

Revision adopted by Planning Commission and included in June 18, 2020 version of the Guidelines:

Projects that will influence Caltrans facilities will may be subject to the Caltrans Local Development-Intergovernmental Review program. As part of that program, Caltrans will may review the VMT analysis methodology, findings, and mitigation measures, for each one of these land use projects with an eye toward statewide consistency.



Recommendation

- RESOLUTION Adopting Vehicle Miles Traveled Thresholds as described in the "CEQA Guidelines for Vehicle Miles Traveled Thresholds" document dated June 18, 2020, prepared pursuant to the requirements of California Public Resources Code Section 21099, and CEQA Guidelines Sections 15064.3(b) and 15064.7.
- Direct staff to pursue a mitigation program that includes creation of a citywide mitigation bank, exchange, or other mechanism to allow more options for VMT mitigation.

