Active Transportation Grants



City of Fresno Youth Commission - 8/5/20

Presented By: Shelby MacNab, MPA, Grants Administrator Department of Public Works



Introduction & Overview

- Introduction
- Public Works Grants Building a Better Fresno
- Active Transportation Program
- Grant Funding @ State + Region
- Community Engagement is Key
- Youth Perspective Essential
- Update + Input

City of

What is active transportation?

- Walking, biking, rolling, scooting, etc.
- Motorized vs. Non-motorized travel

Why does it matter?

- Equity / access to low-cost mobility
- Air quality
- Safe routes to school, parks & community resources
- Physical activity & health outcomes





Infrastructure & Active Transportation






- Reducing Structural Barriers lack of sidewalk
- High intensity activated crosswalks (HAWKS)
- Curb ramps accessibility
- Installing traffic signals
- Trails
- Bike lane
- Protected bike lanes




Infrastructure & Active Transportation McKinley Avenue Example






Infrastructure & Active Transportation Tulare Street Example





Infrastructure & Active Transportation Dakota & Pleasant





Proposed Projects

ATP 2020 Proposed Project List			
Districts	Location	School Area	Scope Summary / Project Type
Class IV Quick Build Project - Under \$2 million			
1,3	Palm - north of Dakota to H Street and Belmont, Palm to Blackstone	Hamilton Elementary, Fresno High School, Dailey Elementary, Yokomi	"Quick Build" project, Class IV protected bikeway and pedestrian signal modification at Belmont/San Pablo
Kids Crossing: Safe Routes to School in South Fresno - Under \$2 million			
5	Church and Waldby	Storey Elementary	Traffic Signal
3	Amador and Trinity	Columbia Elementary	Traffic Signal
	Project will also include walk to school	safety education at both school site	es.
Cross, Walk & Roll! Safe Routes to School in Central Fresno - Under \$ 7 Million			
7	First and Home	Mayfair Elementary	High-intensity activated crosswalk (HAWK) Signal
7, County	Clinton: First to Cedar	Wishon Elementary	Class IV/road diet/RRFB at Millbrook crossing at Midtown Trail
4	Chestnut and Weldon	Ericson Elementary	Traffic Signal
1	Princeton and West	Homan Elementary	Traffic Signal
4	Barstow and Bond	Hoover High School, Wolters Elementary	Traffic Signal
1	Dakota - Hughes to Marks	Roeding Elem, Cooper and Fort Miller MS, Dewolf HS	Sidewalk gap fill
	Project will also include walk to school safety education at school sites as well as a citywide educational campaign on how to use a HAWK.		



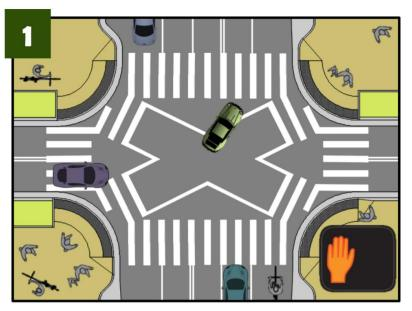
Education & Active Transportation



- Safety Education "Go Safely" California
- Walking & Biking: flyers, posters
- Parent information
- Coloring/Activity Books
- Social Media & Safety Videos



Other Ideas



Presione el botón de llamada para cruzar, y espere hasta que el letrero "caminar" esté activado. Asegúrese de mirar a ambos lados antes de cruzar.





- Walk to school day
- Poster contests
- Student Ambassadors
- Bicycle & pedestrian safety week with daily tips and handouts

Youth Advisory Questions



- If you've walked or biked to school, what's your experience like?
- Education Strategies best way to get bicycle/pedestrian safety messages to youth?

