



INITIAL STUDY

Parc West Development Project

PREPARED FOR:

City of Fresno Development and Resource Management Dept. 2600 Fresno Street Fresno, CA 93721

PREPARED BY:



Crawford & Bowen Planning, Inc. 113 N. Church Street, Suite 302 Visalia, CA 93291

March 2020

Initial Study

Parc West Development Project

Prepared for:

City of Fresno
Development and Resource Management Department
2600 Fresno Street
Fresno, CA 93721
(559) 621-8023

Contact: Chris Lang, Planner III

Prepared by:



Crawford & Bowen Planning, Inc. 113 N. Church Street, Suite 302 Visalia, CA 93291 (559) 840-4414

Contact: Travis Crawford, AICP

TABLE OF CONTENTS

CHAPTER ONE - INTRODUCTION	
1.1 Project Summary	1-1
1.2 Project Background	1-1
1.3 Purpose of Initial Study	1-2
1.4 Document Format	1-2
CHAPTER TWO – PROJECT DESCRIPTION	
2.1 Project Location and Setting	2-1
2.2 Project Description	2-2
2.3 Project Objectives	2-3
2.4 Other Required Approvals	2-9
CHAPTER THREE – INITIAL STUDY CHECKLIST	
3.1 Environmental Checklist Form	3-1
3.2 Environmental Factors Potentially Affected	3-4
3.3 Determination	3-4
I. Aesthetics	3-6
II. Agricultural and Forest Resources	3-9
III. Air Quality	3-12
IV. Biological Resources	3-16
V. Cultural Resources	3-22
VI. Energy	3-25
VII. Geology and Soils	3-27
VIII. Greenhouse Gas Emissions	3-33
IX. Hazards and Hazardous Materials	3-35
X. Hydrology	3-42
XI. Land Use and Planning	3-44
XII. Mineral Resources	3-48
XIII. Noise	3-49
XIV. Population and Housing	3-50
XV. Public Services	3-53
XVI. Recreation	3-54
XVII. Transportation / Traffic	3-56
XVIII. Tribal Cultural Resources	3-57
XIX. Utilities and Service Systems	3-59
XX. Wildfire	3-61
CHAPTER FOUR – MITIGATION MONITORING PROGRAM Project-Specific Mitigation Program Fresno General Plan MEIR Mitigation Checklist	4-1
CHAPTER FIVE - LIST OF PREPARERS	5-1

(Contd.)

LIST OF FIGURES	
1 – Regional Map	2-4
2 – Site Aerial Vicinity Map	2-5
3 – Project Site Plan	2-6
4 – Parc West in Relation to Previous Westlake Project Site	2-7
5 – Existing Zoning	2-8
LIST OF TABLES	
1 – Standards and Attainment Status	3-13
2 – 2016 CA Energy Consumption	3-26

Chapter 1 INTRODUCTION

INTRODUCTION

1.1 Project Summary

This document is the Initial Study (IS) on the potential environmental effects of the proposed Parc West Development Project (Project). The Project Applicant is proposing to develop up to 844 single-family residential units, a neighborhood park and trails on approximately 160 acres at the northwest corner of Ashlan Avenue and Grantland Avenue in the City of Fresno. The proposed Project is more fully described in Chapter Two – Project Description.

The City of Fresno will act as the Lead Agency for this Project pursuant to the *California Environmental Quality Act (CEQA)* and the *CEQA Guidelines*.

1.2 Project Background

The subject site was part of the previously approved Westlake Development Project and was analyzed in the Westlake EIR (State Clearinghouse #2007121033). The Westlake Project analyzed approximately 2,600 residential units, 295,000 sq. ft. of commercial space, and a 55-acre manmade lake on 430 acres. Following certification of the Westlake EIR, the Project Applicant (Granville Homes) put the Project on hold. Since that time, the Applicant has scaled down the Project to include only 844 units on 160 acres. As of Fall 2019, the site is planted in almonds.

While the environmental impacts of buildout of the subject site was included in the Westlake EIR, this Initial Study is being prepared independently to assess the environmental impacts associated with the updated Project. Where applicable, this Initial Study refers to some information from the certified Westlake EIR (SCH No. 2007121033). However, due to the lapse in time and because of changes in development intensity in the area, only limited areas of the previous environmental analysis remain applicable. These instances are noted within the document. The Westlake EIR and associated documents may be examined at the City of Fresno Development and Resource Management Department, City Hall, 2600 Fresno Street, Room 3043, Fresno, California 93721-3604.

In addition, this Initial Study also uses information from the City's Master Environmental Impact Report (MEIR) State Clearing House (SCH) No. 2012111015 that was prepared and adopted for the Fresno General Plan. Where mitigation measures or other information from the MEIR are applicable, it has been noted in this Initial Study. Although this document is not tiering off of the MEIR, there is some information in the MEIR that is applicable to the Parc West analysis. These instances are noted within the document. The General Plan MEIR and associated documents may

be examined at the City of Fresno Development and Resource Management Department, City Hall, 2600 Fresno Street, Room 3043, Fresno, California 93721-3604.

1.3 Purpose of Initial Study

An Initial Study is a preliminary analysis which is prepared to determine the relative environmental impacts associated with a proposed project. It is designed as a measuring mechanism to determine if a project will have a significant adverse effect on the environment, thereby triggering the need to prepare an Environmental Impact Report (EIR). This Initial Study has been prepared consistent with CEQA Guidelines Section 15063, to determine if the proposed Parc West Development Project may have a significant effect upon the environment. A Notice of Preparation (NOP) of an EIR has been prepared along with this IS.

1.4 Document Format

This IS/MND contains five chapters, and appendices. Chapter 1, Introduction, provides an overview of the Project and the CEQA environmental documentation process. Chapter 2, Project Description, provides a detailed description of Project objectives and components. Chapter 3, Initial Study Checklist, presents the CEQA checklist and environmental analysis for all impact areas, mandatory findings of significance, and feasible mitigation measures. If the proposed Project does not have the potential to significantly impact a given issue area, the relevant section provides a brief discussion of the reasons why no impacts are expected. If the Project could have a potentially significant impact on a resource, the issue area discussion provides a description of potential impacts, and appropriate mitigation measures and/or permit requirements that would reduce those impacts to a less than significant level. Chapter 4, Mitigation and Monitoring Program provides the list of applicable mitigation measures that must be complied with. There are two mitigation lists: a Project-specific mitigation program and the City's General Plan Master EIR mitigation checklist. Both are applicable to the Project. Chapter 5, List of Preparers, provides a list of key personnel involved in the preparation of the IS/MND.

Environmental impacts are separated into the following categories:

Potentially Significant Impact. This category is applicable if there is substantial evidence that an effect may be significant, and no feasible mitigation measures can be identified to reduce impacts to a less than significant level. If there are one or more "Potentially Significant Impact" entries when the determination is made, an EIR is required.

Less Than Significant After Mitigation Incorporated. This category applies where the incorporation of mitigation measures would reduce an effect from a "Potentially Significant

Impact" to a "Less Than Significant Impact." The lead agency must describe the mitigation measure(s), and briefly explain how they would reduce the effect to a less than significant level (mitigation measures from earlier analyses may be cross-referenced).

Less Than Significant Impact. This category is identified when the project would result in impacts below the threshold of significance, and no mitigation measures are required.

No Impact. This category applies when a project would not create an impact in the specific environmental issue area. "No Impact" answers do not require a detailed explanation if they are adequately supported by the information sources cited by the lead agency, which show that the impact does not apply to the specific project (e.g., the project falls outside a fault rupture zone). A "No Impact" answer should be explained where it is based on project-specific factors as well as general standards (e.g., the project will not expose sensitive receptors to pollutants, based on a project-specific screening analysis.)

Regardless of the type of CEQA document that must be prepared, the basic purpose of the CEQA process as set forth in the CEQA Guidelines Section 15002(a) is to:

- (1) Inform governmental decision makers and the public about the potential, significant environmental effects of proposed activities.
- (2) Identify ways that environmental damage can be avoided or significantly reduced.
- (3) Prevent significant, avoidable damage to the environment by requiring changes in projects through the use of alternatives or mitigation measures when the governmental agency finds the changes to be feasible.
- (4) Disclose to the public the reasons why a governmental agency approved the project in the manner the agency chose if significant environmental effects are involved.

The Initial Study contained in Section Three of this document has determined that there are potentially significant impacts associated with the Project and an EIR will be prepared.

Chapter 2

PROJECT DESCRIPTION

Project Description

2.1 Project Location and Setting

The proposed Parc West Project is located on approximately 160 acres north of the W. Ashlan alignment and west of N. Grantland Avenue within the city limits of Fresno, CA (See Figures 1 through 4).

The site is within the City limits of Fresno (annexed in 2015) and occupies Assessor's Parcel Numbers 512-02-126 and 512-02-150S. The site is currently planted with relatively young almond trees but was previously vacant for several years. Surrounding land uses are as follows:

Surrounding Land Use and Zoning

Location	Existing Land Use	Roadway
North	Rural residential (outside City limits)	None existing. Planned for W. Gettysburg Ave.
South	Agricultural (almonds) – site of original Westlake project	None existing. Planned for W. Ashlan Ave.
West	Agricultural (outside City limits)	None existing. Planned for N. Garfield Ave.
East	Central Unified School District Complex (football stadium,	N. Grantland Ave.

Most of the Project site is designated by the City of Fresno General Plan as Medium Density Residential (5.0 - 12 D.U./acre). There is an 10-acre portion of the site at the southeast corner of the lot that is zoned and designated Community Commercial, however, the Applicant is proposing to change this land use from commercial to residential (RS-5) to match the land use designation of the remainder of the 160 acres. See Figure 5 – Existing Zoning.

Much of the land surrounding the Project site is in agricultural production or occupied by rural residential homes and ancillary structures. The CUSD Deran Koligian Education Center is located east of Grantland Avenue and south of Ashlan Avenue proximate to the proposed Project site. Large lot single family homes are located along West Rialto Avenue adjacent to, and north of, the Project site.

2.2 Project Description

Parc West will include construction of up to 844 single-family residential units, a 1.819-acre park and installation of a trail system that will connect to the City's existing/future trail network in the area. The Project will be built out in phases, with Phase 1 generating 84 units. The general layout of the Project is shown in Figure 3.

Site Circulation

The Project will require the extension of W. Ashlan Avenue and N. Garfield Avenue to intersect and the streets will be required to be improved to City standards. Site access will occur from N. Grantland Avenue and from the proposed W. Ashlan Avenue and N. Garfield Avenue extensions. Preliminary internal road circulation and layout are shown in Figure 3. The Project Applicant will be responsible for construction and/or fair share contributions for the roadway improvements. See Section 3.17 – Transportation / Traffic for more information.

Infrastructure

The Project will be required to tie into existing infrastructure in the area for sewer, water and storm drain. The existing pipelines for these services are located within the adjacent streets. The Project developer will be required to pay for all improvements related to obtaining these facilities to serve the Project. This includes constructing appropriately sized water mains that will provide adequate water pressure for fire flow and Project water use. The Project will require installation of sewer mains to serve the Project including any sewer easements that will be required by the City.

The Project is proposed to be supported by the City of Fresno's municipal water supply system (see discussion pertaining to water supply in Section 3.10 – Hydrology and the Water Supply Assessment Update that was provided for the Project) and its wastewater collection system (including the Grantland trunk sewer) and wastewater / treatment disposal facilities. The major service public utility is Pacific Gas and Electric. Refer to Section 3.19 – Utilities for further discussion.

The Project has been reviewed by City of Fresno Public Works and specifications pertaining to Project financial responsibilities for accessing City-provided services have been made conditions of Project approval.

Project Schedule

The Project developer intends to begin construction activities in late 2020.

2.3 Project Objectives

In accordance with CEQA Guidelines Section 15124(b), the following are the City of Fresno's Project objectives:

- To provide a variety of housing opportunities with a range of densities, styles, sizes
 and values that will be designed to satisfy existing and future demand for quality
 housing in the area.
- To provide a sense of community and walkability within the development through the use of street patterns, parks/open space areas, landscaping and other Project amenities.
- To create a successful and financially feasible Project by meeting the housing needs of the area.
- To provide a residential development that assists the City in meeting its General Plan and Housing Element requirements and objectives.



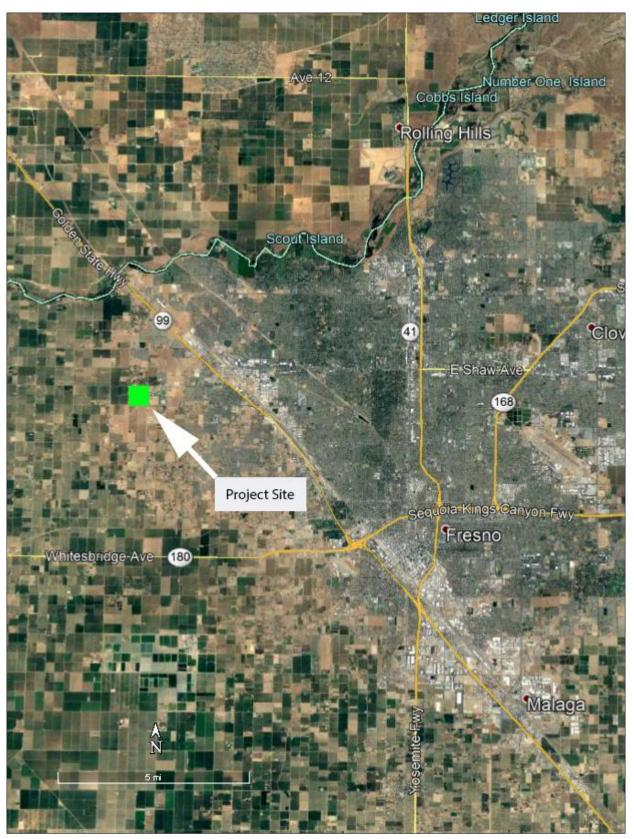




Figure 2 Site Aerial Vicinity Map



Figure 3 Project Site Plan

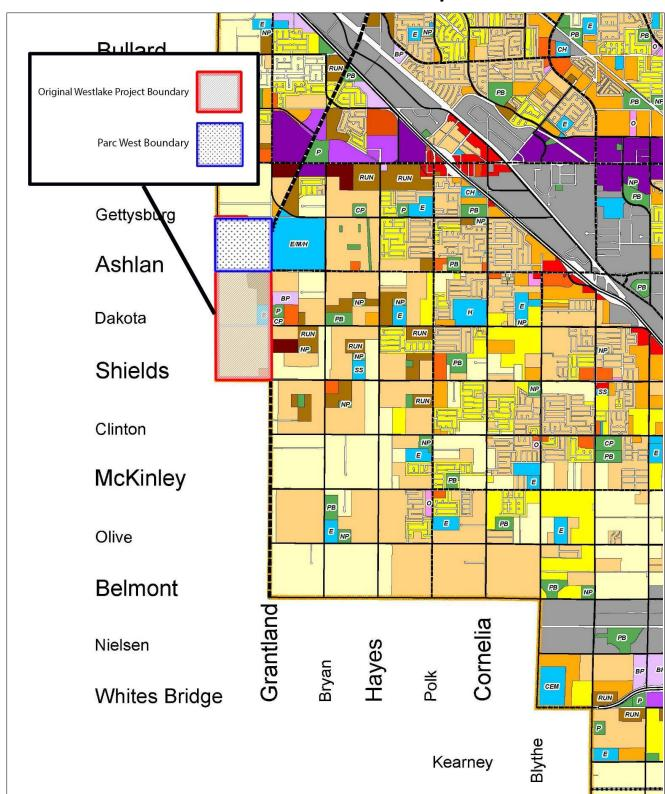


Figure 4
Parc West in Relation to Previous Westlake Project Site

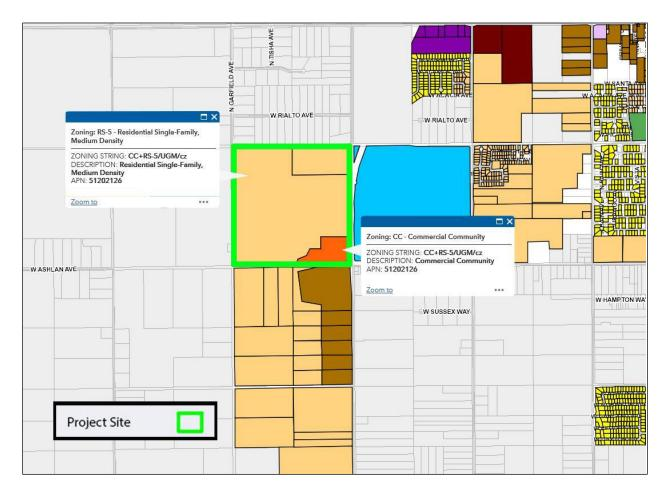


Figure 5
Existing Zoning

Entitlements

In support of the Parc West Project, the Applicant is seeking the following entitlements from the City of Fresno:

- General Plan Amendment: Medium Density Residential land use designation (5.0 12.0 DU/acre), Traffic Circulation Plan, Parks, Open Space and Trail Network.
- Rezoning: A 10-acre section originally intended for commercial development will be re-zoned RS-5 and will include removal of the previous Westlake Development Project conditions to be replaced with new conditions appropriate for the Parc West Development. The remaining acreage will remain RS-5 and will not require land use designation or zoning changes.
- Tentative Tract Map to create "super-pads" for future subdivisions.
- Community Facilities District for maintenance of the public green spaces.
- Grading and building permits.

2.4 Other Required Approvals

The Project will require various regulatory approvals, permits, entitlements and/or coordination with agencies as follows:

- Certification of the forthcoming EIR by the City of Fresno.
- Compliance with other federal, state and local requirements such as the San Joaquin Valley Air Pollution Control District for a dust control plan and the Regional Water Quality Control Board for a Stormwater Pollution Prevention Plan.
- City of Fresno Department of Public Utilities Solid Waste
- Fresno Irrigation District
- Fresno Metropolitan Flood Control District
- City of Fresno Fire Department
- City of Fresno Public Works Department
- Central Unified School
- Fresno County Environmental Health

Chapter 3

IMPACT ANALYSIS

Initial Study Checklist

3.1 Environmental Checklist Form

Project title: Parc West Development Project

Lead agency name and address:

City of Fresno Development and Resource Management Department 2600 Fresno Street, Room 3065 Fresno, CA 93721

Contact person and phone number:

Chris Lang City of Fresno (559) 621-8023

Project location:

The proposed Parc West Project is located on approximately 160 acres north of the W. Ashlan alignment and west of N. Grantland Avenue within the city limits of Fresno, CA (See Figures 1 through 4). The site is within the City limits of Fresno (annexed in 2015) and occupies Assessor's Parcel Numbers 512-02-126 and 512-02-150S.

Project sponsor's name/address:

City of Fresno 2600 Fresno Street Fresno, CA 93721

General plan designation:

The project site is designated by the City of Fresno General Plan as Medium Density Residential (5.0 - 12 D.U./acre) and Community Commercial.

Zoning:

RS-5 (Medium Density Residential) and CC (Community Commercial)

Description of project:

Parc West will include construction of up to 844 single-family residential units, a 1.819-acre park and installation of a trail system that will connect to the City's existing/future trail network in the area. The Project will be built out in phases, with Phase 1 generating 84 units. The general layout of the Project is shown in Figure 3.

Surrounding land uses/setting:

The site is currently planted with relatively young almond trees but was previously vacant for several years. Much of the land surrounding the Project site is in agricultural production or occupied by rural residential homes and ancillary structures. The CUSD Deran Koligian Education Center is located east of Grantland Avenue and south of Ashlan Avenue proximate to the proposed Project site. Large lot single family homes are located along West Rialto Avenue adjacent to, and north of, the Project site.

California Native American Tribal Consultation:

Have California Native American tribes traditionally and culturally affiliated with the project area requested consultation pursuant to Public Resources Code section 21080.3.1? If so, has consultation begun or is there a plan for consultation that includes, for example, the determination of significance of impacts to tribal cultural resources, procedures regarding confidentiality, etc.?

In accordance with Assembly Bill (AB) 52 and Senate Bill (SB) 18, potentially affected Tribes were formally notified of this Project on February 2, 2020 and were given the opportunity to request consultation on the Project. The City contacted the Native American Heritage Commission, requesting a contact list of applicable Native American Tribes, which was provided to the City. The City provided letters to the listed Tribes, notifying them of the Project and requesting consultation, if desired. The City did not receive any responses from the tribes

contacted. Refer to Section XVIII – Tribal Cultural Resources for more information.

Other public agencies whose approval or consultation is required (e.g., permits, financing approval, participation agreements):

The Project will require various regulatory approvals, permits, entitlements and/or coordination with agencies as follows:

- Certification of the forthcoming EIR by the City of Fresno.
- Compliance with other federal, state and local requirements such as the San Joaquin Valley Air Pollution Control District for a dust control plan and the Regional Water Quality Control Board for a Stormwater Pollution Prevention Plan.
- City of Fresno Department of Public Utilities Solid Waste
- Fresno Irrigation District
- Fresno Metropolitan Flood Control District
- City of Fresno Fire Department
- City of Fresno Public Works Department
- Central Unified School
- Fresno County Environmental Health

3.2 Environmental Factors Potentially Affected

Aesthetics		Agriculture Resources and Forest Resources		Air Quality	
Biological Resources		Cultural Resources		Energy	
Geology / Soils		Greenhouse Gas Emissions		Hazards & Hazardous Materials	
Hydrology / Water Quality		Land Use / Planning		Mineral Resources	
Noise		Population / Housing		Public Services	
Recreation		Transportation		Tribal Cultural Resources	
Utilities / Service Systems		Wildfire		resources	
etermination					
I find that the proposed project COULD NOT have a significant effect on the environment, and a NEGATIVE DECLARATION will be prepared.					
I find that although the proposed project could have a significant effect on the environment, there will not be a significant effect in this case because revisions in the project have been made by or agreed to by the project proponent. A MITIGATED NEGATIVE DECLARATION will be prepared.					
I find that the proposed project MAY have a significant effect on the environment, and an ENVIRONMENTAL IMPACT REPORT is required.					
I find that the proposed project MAY have a "potentially significant impact" or "potentially significant unless mitigated" impact on the environment, but at least one effect 1) has been adequately analyzed in an earlier document pursuant to applicable legal standards, and 2) has been addressed by mitigation measures based on the earlier analysis as described on attached sheets. An ENVIRONMENTAL IMPACT REPORT is required, but it must analyze					

The environmental factors checked below would be potentially affected by this Project, involving at least one impact that is a "Potentially Significant Impact" as indicated by the checklist on the following pages.

	only the effects that remain to be addressed.	
	I find that although the proposed project could because all potentially significant effects (a) have or NEGATIVE DECLARATION pursuant to apport or mitigated pursuant to that earlier EIR or NEGO or mitigation measures that are imposed upon required.	e been analyzed adequately in an earlier EIR licable standards, and (b) have been avoided ATIVE DECLARATION, including revisions
Chris Lang,	Planner III	Date
City of Fresi	no	

I. AESTHETICS Except as provided in Public Resources Code Section 21099, would the project:	Potentially Significant Impact	Less than Significant With Mitigation Incorporation	Less than Significant Impact	No Impact
a. Have a substantial adverse effect on a scenic vista?			\boxtimes	
b. Substantially damage scenic resources, including, but not limited to, trees, rock outcroppings, and historic buildings within a state scenic highway?			\boxtimes	
c. In non-urbanized areas, substantially degrade the existing visual character or quality of public views of the site and its surroundings? (Public views are those that are experienced from publicly accessible vantage point). If the project is in an urbanized area, would the project conflict with applicable zoning and regulations governing scenic quality?				
d. Create a new source of substantial light or glare which would adversely affect day or nighttime views in the area?				

AFFECTED ENVIRONMENT

The Project site is planted in almonds and is generally flat with unobstructed views of the surrounding agricultural lands, educational facilities, rural residential and light industrial land uses. Neither the Project site nor any of the surrounding land uses contains features typically associated with scenic vistas (e.g. ridgelines, peaks, overlooks). Therefore, little opportunity exists for Project development to obscure views of scenic vistas that may be located within the immediate area of the Project site.

RESPONSES

- a. Have a substantial adverse effect on a scenic vista?
- b. Substantially damage scenic resources, including, but not limited to, trees, rock outcroppings,

and historic buildings within a state scenic highway?

Less Than Significant Impact. A scenic vista is defined as a viewpoint that provides expansive views of highly valued landscape for the benefit of the general public. The Sierra Nevada Mountains are the only natural and visual resource in the Project area. Views of these distant mountains are afforded only during clear conditions due to poor air quality in the valley. Distant views of the Sierra Nevada Mountains would largely be unaffected by the development of the Project because of the nature of the Project, distance and limited visibility of these features. The City of Fresno does not identify views of these features as required to be "protected."

The Project site is within a developing area of Fresno. There are no scenic vistas or other protected scenic resources on or near the site. Visual character of the site is addressed further in Response C. below. In addition, there are no designated scenic highways near the proposed site.

Therefore, the Project has a *less than significant impact* on scenic vistas or designated scenic resources or highways.

Mitigation Measures: None are required.

c. In non-urbanized areas, substantially degrade the existing visual character or quality of public views of the site and its surroundings? (Public views are those that are experienced from publicly accessible vantage point). If the project is in an urbanized area, would the project conflict with applicable zoning and regulations governing scenic quality?

Less Than Significant Impact. Implementation of the proposed Project will alter the visual character of the Project site from an almond orchard to residential development. Although this land use conversion could be perceived by some as a negative aesthetic impact in comparison with the Project site's current pastoral appearance, based upon the subjective nature of aesthetics, the City does not anticipate that the development of the proposed Project with residences will create a visually degraded character or quality to the Project site or to the properties near and around the Project site.

The Project design is subject to the City's Design Guidelines adopted for the City's General Plan which apply to site layout, building design, landscaping, interior street design, lighting, parking and signage. Detailed architectural plans, color palettes and building materials as well as landscaping plans will be submitted by the Project developer to the City of Fresno Development and Resource Management Department. The plans shall be required prior to issuance of any building permits.

Landscaping easements will run along the frontage of the development and additional landscaping design will accompany the aforementioned park space and bicycle/ pedestrian use trail.

The improvements such as those proposed by the Project are typical of large City urban areas and are generally expected from residents of the City. These improvements would not substantially degrade the visual character of the area and would not diminish the visual quality of the area, as they would be consistent with the existing visual setting and development patterns in the area. The Project itself is not visually imposing against the scale of the existing development and nature of the surrounding area.

Therefore, the Project would have *less than significant impacts* on the visual character of the area.

Mitigation Measures: None are required.

d. <u>Create a new source of substantial light or glare which would adversely affect day or nighttime views in the area?</u>

Less Than Significant Impact With Mitigation.

The subject site currently has no on-site sources of lighting. The Project will introduce new lighting that will be typical of residential developments, such as streetlights, residential lights and vehicle lights. Additional night lighting sources on the Project site, especially any unshielded light, could result in spillover light that could impact surrounding adjacent residential uses. This would create new sources of light that could potentially have a significant impact on nighttime light levels in the area. During the entitlement process, staff will ensure that lights are located in areas that will minimize light sources to the neighboring properties. Further, Mitigation Measures AES-1 through AES-3 from the General Plan MEIR require lighting systems to be shielded to direct light to ground surfaces and orient light away from adjacent properties. In addition, AES – 5 requires use of non-reflective building materials to reduce glare impacts.

In addition, a condition of approval will require that lighting, where provided for public streets, shall be hooded and so arranged and controlled so as not to cause a nuisance either to traffic or to the living environment. The amount of light shall be provided according to the standards of the Department of Public Works. As a result, the Project will implement the necessary mitigation measures and will have a *less than significant impact* on aesthetics.

Mitigation Measures: General Plan MEIR Mitigation Measures AES – 1, AES – 2, AES – 3 and AES – 5. See attached MEIR Mitigation Measure Monitoring Checklist.

Less than II. AGRICULTURE AND Significant FOREST RESOURCES Potentially With Less than Significant Mitigation Significant No Would the project: Impact Incorporation Impact **Impact** Convert Prime Farmland, Unique a. Farmland, or Farmland of Statewide Importance (Farmland), as shown on the \times maps prepared pursuant to the Farmland Mapping and Monitoring Program of the California Resources Agency, to nonagricultural use? b. Conflict with existing zoning for \times agricultural use, or a Williamson Act contract? Conflict with existing zoning for, or cause c. rezoning of, forest land (as defined in Public Resources Code section 12220(g)), timberland (as defined by Public \times Resources Code section 4526), or timberland zoned Timberland Production (as defined by Government Code section 51104(g))? d. Result in the loss of forest land or \times conversion of forest land to non-forest use? e. Involve other changes in the existing environment which, due to their location or nature, could result in conversion of \times Farmland, to non-agricultural use or conversion of forest land to non-forest use?

AFFECTED ENVIRONMENT

Fresno is located in Fresno County, which is a nationally-leading agricultural producer. The City's General Plan contains several policies intended to protect agricultural resources. The 160-acre Project site is planted in almond trees.

RESPONSES

- a. <u>Convert Prime Farmland</u>, <u>Unique Farmland</u>, or <u>Farmland of Statewide Importance (Farmland)</u>, as shown on the maps prepared pursuant to the Farmland Mapping and Monitoring Program of the California Resources Agency, to non-agricultural use?
- b. Conflict with existing zoning for agricultural use, or a Williamson Act contract?
- c. Conflict with existing zoning for, or cause rezoning of, forest land (as defined in Public Resources Code section 12220(g)), timberland (as defined by Public Resources Code section 4526), or timberland zoned Timberland Production (as defined by Government Code section 51104(g))?
- d. Result in the loss of forest land or conversion of forest land to non-forest use?
- e. <u>Involve other changes in the existing environment which, due to their location or nature, could result in conversion of Farmland, to non-agricultural use or conversion of forest land to non-forest use?</u>

No Impact. The Project will result in the loss of approximately 160 acres of almond orchard that will be converted to residential housing. However, the site has been zoned for residential use by the City of Fresno and the City's General Plan has designated the site for urban development. There are no Williamson Act parcels on the site. According to the California Department of Conservation, Division of Land Resource Protection's Farmland Mapping and Monitoring Program, Farmland of Statewide Importance and Unique Farmland occupy the proposed Project site.

The EIR for the City of Fresno General Plan found the conversion of applicable agricultural land, including the Project site, to urban uses to be a significant and unavoidable impact. As part of adopting the City General Plan, the Fresno City Council adopted findings of fact and a statement of overriding considerations that indicated urban development was of greater benefit to the community than preserving agricultural land within city limits. Although conversion of the Project area to urban uses would reflect the land use assumptions contained in the City of Fresno General Plan, farmland is an important resource to the region. As such, Mitigation Measure AG – 1 is included to reduce potential conflicts between urban and agricultural uses (See Project Specific Mitigation Measure Monitoring Checklist). This measure

includes a Right-to-Farm Covenant and will help ensure that agricultural operations in the area can be maintained.

In addition, the Project site was evaluated for loss of agricultural lands under the Westlake Development Project EIR. That EIR also found the conversion of the applicable agricultural land to be significant and unavoidable and a Statement of Overriding Considerations was adopted. Since the proposed Project-related lands have previously been evaluated for loss of agricultural lands, and because the Project site has been annexed into the City (and the land use designations support residential and commercial uses), the proposed Project does not result in any impacts beyond what has already been analyzed in previous documents pertaining to loss of agricultural lands associated with the proposed Project. Therefore, the Project has *no additional impact* on agricultural resources. However, Mitigation measure AG-1 is required to reduce conflicts between urban and agricultural uses.

The proposed Project does not conflict with any forest land or Timberland Production or result in any loss of forest land. The proposed Project does not include any changes which will affect any forest lands. Therefore, the Project has *no impact* on forest resources.

Mitigation Measures: AG – 1 (reduce conflicts between urban and agricultural uses). See attached Project Specific Mitigation Measure Monitoring Checklist.

	III. AIR QUALITY uld the project:	Potentially Significant Impact	Significant With Mitigation Incorporation	Less than Significant Impact	No Impact
a.	Conflict with or obstruct implementation of the applicable air quality plan?	\boxtimes			
b.	Result in a cumulatively considerable net increase of any criteria pollutant for which the project region is non-attainment under an applicable federal or state ambient air quality standard?				
c.	Expose sensitive receptors to substantial pollutant concentrations?	\boxtimes			
d.	Result in other emissions (such as those leading to odors or adversely affecting a substantial number of people)?				

AFFECTED ENVIRONMENT

The climate of the City of Fresno and the San Joaquin Valley is characterized by long, hot summers and stagnant, foggy winters. Precipitation is low and temperature inversions are common. These characteristics are conducive to the formation and retention of air pollutants and are in part influenced by the surrounding mountains which intercept precipitation and act as a barrier to the passage of cold air and air pollutants.

The proposed Project lies within the San Joaquin Valley Air Basin, which is managed by the San Joaquin Valley Air Pollution Control District (SJVAPCD or Air District). National Ambient Air Quality Standards (NAAQS) and California Ambient Air Quality Standards (CAAQS) have been established for the following criteria pollutants: carbon monoxide (CO), ozone (O3), sulfur dioxide (SO2), nitrogen dioxide (NO2), particulate matter (PM10 and PM2.5), and lead (Pb). The CAAQS also set standards for sulfates, hydrogen sulfide, and visibility.

Air quality plans or attainment plans are used to bring the applicable air basin into attainment with all state and federal ambient air quality standards designed to protect the health and safety of residents within that air basin. Areas are classified under the Federal Clean Air Act as either "attainment", "non-

attainment", or "extreme non-attainment" areas for each criteria pollutant based on whether the NAAQS have been achieved or not. Attainment relative to the State standards is determined by the California Air Resources Board (CARB). The San Joaquin Valley is designated as a State and Federal extreme non-attainment area for O3, a State and Federal non-attainment area for PM2.5, a State non-attainment area for PM10, and Federal and State attainment area for CO, SO2, NO2, and Pb.

Standards and attainment status for listed pollutants in the Air District can be found in Table 1. Note that both state and federal standards are presented.

Table 1

Standards and Attainment Status for Listed Pollutants in the Air District				
	Federal Standard	California Standard		
Ozone	0.075 ppm (8-hr avg)	0.07 ppm (8-hr avg) 0.09 ppm (1-hr avg)		
Carbon Monoxide	9.0 ppm (8-hr avg) 35.0 ppm (1-hr avg)	9.0 ppm (8-hr avg) 20.0 ppm (1-hr avg)		
Nitrogen Dioxide	0.053 ppm (annual avg)	0.30 ppm (annual avg) 0.18 ppm (1-hr avg)		
Sulfur Dioxide	0.03 ppm (annual avg) 0.14 ppm (24-hr avg) 0.5 ppm (3-hr avg)	0.04 ppm (24-hr avg) 0.25 ppm (1hr avg)		
Lead .	1.5 µg/m3 (calendar quarter) 0.15 µg/m3 (rolling 3-month avg)	1.5 µg/m3 (30-day avg)		
Particulate Matter (PM10)	150 µg/m3 (24-hr avg)	20 μg/m3 (annual avg) 50 μg/m3 (24-hr avg)		
Particulate Matter (PM2.5)	15 μg/m3 (annual avg)	35 µg/m3 (24-hr avg) 12 µg/m3 (annual avg)		

μg/m3 = micrograms per cubic meter

<u>Additional State regulations include:</u>

CARB Portable Equipment Registration Program – This program was designed to allow owners and operators of portable engines and other common construction or farming equipment to register their equipment under a statewide program so they may operate it statewide without the need to obtain a permit from the local air district.

U.S. EPA/CARB Off-Road Mobile Sources Emission Reduction Program – The California Clean Air Act (CCAA) requires CARB to achieve a maximum degree of emissions reductions from off-road mobile sources to attain State Ambient Air Quality Standards (SAAQS); off- road mobile sources include most construction equipment. Tier 1 standards for large compression-ignition engines used in off-road mobile sources went into effect in California in 1996. These standards, along with ongoing rulemaking, address emissions of nitrogen oxides (NOX) and toxic particulate matter from diesel engines. CARB is currently developing a control measure to reduce diesel PM and NOX emissions from existing off-road diesel equipment throughout the state.

California Global Warming Solutions Act – Established in 2006, Assembly Bill 32 (AB 32) requires that California's GHG emissions be reduced to 1990 levels by the year 2020. This will be implemented through a statewide cap on GHG emissions, which will be phased in beginning in 2012. AB 32 requires CARB to develop regulations and a mandatory reporting system to monitor global warming emissions levels.

The Master Environmental Impact Report (MEIR) prepared for the Fresno General Plan and Policy RC-4-c of the Fresno General Plan require that computer models used by the SJVAPCD be used to analyze development projects and estimate future air pollutant emissions that can be expected to be generated from operational emissions (vehicular traffic associated with the Project), area-wide emissions (sources such as ongoing maintenance activities and use of appliances), and construction activities.

CalEEMod is a statewide land use emissions computer model designed to provide a uniform platform for government agencies, land use planners, and environmental professionals to quantify potential criteria pollutant and greenhouse gas emissions associated with both construction and operations from a variety of land use projects. The model quantifies direct emissions from construction and operations (including vehicle and off-road equipment use), as well as indirect emissions, such as GHG emissions from energy use, solid waste disposal, vegetation planting and/or removal, and water use. Further, the model identifies mitigation measures to reduce criteria pollutant and GHG emissions along with calculating the benefits achieved from measures chosen by the user. The GHG mitigation measures were developed and adopted by the California Air Pollution Control Officers Association (CAPCOA).

In addition to the above-mentioned factors, the CalEEMod computer model evaluates the following emissions: ozone precursors (Reactive Organic Gases (ROG)) and NOX; CO, SOX, both regulated categories of particulate matter, and the greenhouse gas carbon dioxide (CO2). The model incorporates geographically-customized data on local vehicles, weather, and SJVAPCD Rules.

RESPONSES

- a. Conflict with or obstruct implementation of the applicable air quality plan?
- b. Result in a cumulatively considerable net increase of any criteria pollutant for which the project region is non-attainment under an applicable federal or state ambient air quality standard?
- c. Expose sensitive receptors to substantial pollutant concentrations?
- d. Result in other emissions (such as those leading to odors or adversely affecting a substantial number of people?

Potentially Significant Impact. The Project may result in exceedance of established thresholds. Therefore, this impact is *potentially significant* and this topic will be addressed in the Project's forthcoming EIR. The EIR will include an Air Quality / Greenhouse Gas evaluation to assist in the environmental analysis.

Less than

Significant No

Less than

Significant With

Mitigation

Potentially

Significant

IV. BIOLOGICAL RESOURCES

Would the project:

Wo	ould the project:	Impact	Incorporation	Impact	Impact
a.	Have a substantial adverse effect, either directly or through habitat modifications, on any species identified as a candidate, sensitive, or special status species in local or regional plans, policies, or regulations, or by the California Department of Fish and Game or U.S. Fish and Wildlife Service?				
b.	Have a substantial adverse effect on any riparian habitat or other sensitive natural community identified in local or regional plans, policies, regulations, or by the California Department of Fish and Game or U.S. Fish and Wildlife Service?				\boxtimes
c.	Have a substantial adverse effect on state or federally protected wetlands (including, but not limited to, marsh, vernal pool, coastal, etc.) through direct removal, filling, hydrological interruption, or other means?				
d.	Interfere substantially with the movement of any native resident or migratory fish or wildlife species or with established native resident or migratory wildlife corridors, or impede the use of native wildlife				

nursery sites?

IV. BIOLOGICAL RESOURCES

Would the project:

- e. Conflict with any local policies or ordinances protecting biological resources, such as a tree preservation policy or ordinance?
- f. Conflict with the provisions of an adopted Habitat Conservation Plan, Natural Community Conservation Plan, or other approved local, regional, or state habitat conservation plan?

Potentially Significant Impact	Less than Significant With Mitigation Incorporation	Less than Significant Impact	No Impact
			\boxtimes

AFFECTED ENVIRONMENT

The Project site is planted in young almond trees and is subject to ongoing disturbance by intensive agricultural activities. The immediate vicinity consists of land developed with residences, educational facilities and agriculture.

The proposed Project site is located in a portion of the central San Joaquin Valley that has, for decades, experienced intensive agricultural and urban disturbances. Like most of California, Fresno and the Central San Joaquin Valley experiences a Mediterranean climate. Warm dry summers are followed by cool moist winters. Summer temperatures usually exceed 90 degrees Fahrenheit, and the relative humidity is generally very low. Winter temperatures rarely raise much above 70 degrees Fahrenheit, with daytime highs often below 60 degrees Fahrenheit. Annual precipitation within the proposed Project site is about 10 inches, almost 85% of which falls between the months of October and March. Nearly all precipitation falls in the form of rain and storm-water readily infiltrates the soils of the surrounding the sites.

The Project site is located on the western edge of the City of Fresno, within Sections 17 and 20, Township 13 S, Range 19 E, Mount Diablo Base and Meridian. Historically, vegetation communities in the vicinity of the proposed Project site likely consisted of a mosaic of Oak Woodland or Oak Savannah, Great Valley Mixed Riparian, Freshwater Marsh or Alkali Sink, and Valley Grassland. Lands in the vicinity of the proposed Project site are currently dominated by residential, commercial and rural agriculture uses.

Native plant and animal species once abundant in the region have become locally extirpated or have experienced large reductions in their populations due to conversion of upland, riparian, and aquatic habitats to agricultural and urban uses. Remaining native habitats are particularly valuable to native wildlife species including special status species that still persist in the region.

Over the years, the Fresno area has been substantially disturbed by agricultural and residential activities, with lands within the City itself having primarily been converted to urban development.

RESPONSES

a. Have a substantial adverse effect, either directly or through habitat modifications, on any species identified as a candidate, sensitive, or special status species in local or regional plans, policies, or regulations, or by the California Department of Fish and Game or U.S. Fish and Wildlife Service?

Less Than Significant Impact With Mitigation. The site was subject to a previous biological evaluation under the Westlake Development Project EIR (SCH#2007121033), the results or which are summarized herein. During that evaluation, wildlife (or diagnostic signs of wildlife) that were observed on or near

the site included red-tailed hawk (*Buteo jamaicensis*), northern harrier (*Circus cyaneus*), killdeer (*Charadrius vociferus*), American crow (*Corvus brachyrhynchos*), northern mockingbird (*Mimus polyglottos*), and California ground squirrel (*Spermophilus beecheyi*). Since that time however, the site has been graded and planted in almond trees and is subject to ongoing agricultural activities, thereby further reducing the likelihood of protected species occurrence.

The Project site may provide seasonal foraging and nesting habitat for a variety of migratory birds. Small mammal burrows were scattered along the edges of the access roads. Pocket gophers (*Thomomys bottae*) were observed at some of these burrows, but the house mouse (*Mus musculus*) and deer mouse (*Peromyscus maniculatus*) likely utilize them as well. California ground squirrel (*Spermophilus beecheyi*) burrows were also observed. Although no special status plant or animal species were observed, there are certain species that could potentially use or occupy the Project site. Six wildlife species have a possibility of occurring on or near the Project site—burrowing owl, Swainson's hawk, California horned lark, northern harrier, San Joaquin kit fox and American Badger. Several mitigation measures are required to ensure that impacts remain less than significant. These include the provision for preconstruction surveys and additional protection measures.

Impacts to burrowing owl, Swainson's hawk, California horned lark, northern harrier, San Joaquin kit fox and American Badger are *potentially significant*. As such, several mitigation measures (BIO – 1 through BIO – 3) are applicable which will reduce the impact to a *less than significant level*.

Mitigation Measures: BIO – 1 (Protection of burrowing owls); BIO – 2 (Protection of Swainson's hawk); and BIO – 3 (Protection of kit fox). See attached Project Specific Mitigation Measure Monitoring Checklist.

The Project site may also provide some foraging opportunities for a number of additional sensitive avian species including various species of raptors and migratory birds that are protected by the Migratory Bird Treaty Act. Although the loss of foraging habitat is not considered significant, measures will be required to protect species attracted to the foraging habitat. Both raptors and migratory birds and their nests are protected under the Migratory Bird Treaty Act 16 U.S.C. §§ 703–712 (MBTA). Species with some likelihood to occur (at least for foraging) at the Project site include, but are not limited to, the following: red-tailed hawk (*Buteo jamaicensis*), sharp-shinned hawk (*Accipiter striatus*), Cooper's hawk (*Accipter cooperii*), and American kestrel (*Falco sparverius*). While the life histories of these species vary, overlapping nesting and foraging similarities allow for their concurrent discussion. Impacts to nesting birds is potentially significant; however, implementation of Mitigation Measure BIO-4 from the General Plan MEIR would reduce this impact to a *less-than-significant* level. This mitigation measure consists of preconstruction surveys and timing of construction in relation to potential nesting birds in the Project area.

Mitigation Measures: General Plan MEIR Mitigation Measure BIO – 4. See attached MEIR Mitigation Measure Monitoring Checklist.

b. Have a substantial adverse effect on any riparian habitat or other sensitive natural community identified in local or regional plans, policies, regulations, or by the California Department of Fish and Game or U.S. Fish and Wildlife Service?

No Impact. The Proposed Project site is located in a highly disturbed agricultural area that is primarily surrounded by residential land, educational facilities and agriculture. The site is not located within an established fish or wildlife migratory corridor. Therefore, *no impacts* to the movement of any native resident or migratory fish or wildlife species or with established native resident or migratory wildlife corridors, or impede the use of native wildlife nursery sites would occur as a result of this Project.

Mitigation Measures: None are required.

c. <u>Have a substantial adverse effect on state or federally protected wetlands (including, but not limited to, marsh, vernal pool, coastal, etc.) through direct removal, filling, hydrological interruption, or other means?</u>

Less Than Significant Impact. The United States Army Corps of Engineers (USACE) regulates the dredge and fill of "Waters of the U.S." through Section 404 of the Clean Water Act (CWA). This proposed Project site is planted in almonds and there are no jurisdictional waters or wetlands on the site that would be impacted by the proposed Project. Although there are two irrigation canals on the Project site (Silvia Ditch and Minor Thornton Ditch), they are fed by a series of larger canal systems, do not connect to and are far removed from navigable waters that would be considered jurisdictional under Section 404 of the Clean Water Act. Fresno Irrigation District (FID) recommends that these canals be piped underground, with an easement preferably centered over each pipeline so that irrigation water can continue to be delivered to downstream users. The Project Developer will be required to work with FID to pipe these canals. These two canals terminate less than one mile downstream of the Project site in agricultural lands. No wetlands occur along or at the terminus of either canal, either on site or downstream of the Project site.

Therefore, no impacts would occur on federally protected wetlands as defined by Section 404 of the Clean Water Act (including, but not limited to, marsh, vernal pool, coastal, etc.) through direct removal, filling, hydrological interruption, or other means as a result of this Proposed Project. As such, there would be *less than significant impacts* associated with the proposed improvements.

d. <u>Interfere substantially with the movement of any native resident or migratory fish or wildlife</u> species or with established native resident or migratory wildlife corridors, or impede the use of <u>native wildlife nursery sites?</u>

No Impact. The Proposed Project site is located in a highly disturbed agricultural area that is primarily surrounded by residential land, educational facilities and agriculture. The site is not located within an established fish or wildlife migratory corridor. Therefore, *no impacts* to the movement of any native resident or migratory fish or wildlife species or with established native resident or migratory wildlife corridors, or impede the use of native wildlife nursery sites would occur as a result of this Project.

Mitigation Measures: None are required.

e. <u>Conflict with any local policies or ordinances protecting biological resources, such as a tree preservation policy or ordinance?</u>

Less Than Significant. The City's General Plan Parks, Open Space and Schools Element contains several objectives and policies pertaining to the protection of biological resources. Most of the policies pertain to general long-term protection and preservation of biological resources including providing buffers for natural areas, implementing habitat restoration where applicable, protection/enhancement of the San Joaquin River area, and other similar policies. Since the Project is located in a highly disturbed area with minimal biological resources and does not include significant impacts to protected plant or animal species, the Project does not conflict with any adopted policies pertaining to biological resources. Therefore, there is a *less than significant impact*.

Mitigation Measures: None are required.

f. Conflict with the provisions of an adopted Habitat Conservation Plan, Natural Community Conservation Plan, or other approved local, regional, or state habitat conservation plan?

No Impact. The Project site is not subject to any adopted habitat conservation plan, natural community conservation plan or other conservation plan, as there are no adopted plans. Therefore, there is *no impact*.

V. CULTURAL	Less than Significant			
RESOURCES Would the project:	Potentially Significant Impact	With Mitigation Incorporation	Less than Significant Impact	No Impact
a. Cause a substantial adverse change in the significance of a historical resource pursuant to §15064.5?				
b. Cause a substantial adverse change in the significance of an archaeological resource pursuant to §15064.5?				
c. Disturb any human remains, including those interred outside of formal cemeteries?		\boxtimes		

AFFECTED ENVIRONMENT

The Project site is planted in young almond trees and is subject to ongoing disturbance by intensive agricultural activities. The immediate vicinity consists of land developed with residences, educational facilities and agriculture.

Archaeological resources are places where human activity has measurably altered the earth or left deposits of physical remains. Archaeological resources may be either prehistoric (before the introduction of writing in a particular area) or historic (after the introduction of writing). The majority of such places in this region are associated with either Native American or Euroamerican occupation of the area. The most frequently encountered prehistoric and early historic Native American archaeological sites are village settlements with residential areas and sometimes cemeteries; temporary camps where food and raw materials were collected; smaller, briefly occupied sites where tools were manufactured or repaired; and special-use areas like caves, rock shelters, and sites of rock art. Historic archaeological sites may include foundations or features such as privies, corrals, and trash dumps.

The proposed Project site is located in the San Joaquin Valley, which has been occupied by Native American groups for thousands of years. There is evidence of human habitation in the San Joaquin Valley dating to 11,000 years ago, although only a few archaeological sites of this antiquity have been identified at the present time. Native American groups that inhabited the San Joaquin Valley during ethnographic times were known as the Yokuts, a group of 40-50 recognizable tribes of the Pennution

linguistic family. The City of Fresno lies at the intersection of where ethnographers generally recognize three cultural- geographical divisions of Yokuts: Foothills, Northern Valley, and Southern Valley. The Foothill Yokuts included about 15 named tribes, representing the eastern third of the 40 to 50 recorded Yokuts tribes. The immediate Project vicinity consists of intense urban uses.

Upon contact with the Europeans, which first occurred in the late 1700s, the numbers of Yokuts rapidly diminished. Their home of the valley floor was readily accessible to encroachment by settlers. The early pioneers were followed in rapid succession by the farmers with the plow and by fences, roads, railroads, and flourishing cities. By the 1910 census, a total of 533 Yokuts were counted in the state.

RESPONSES

As previously indicated, the Project site was included in the evaluation of the Westlake Development Project EIR. As part of the Westlake evaluation, a cultural resources survey and technical report were prepared, the results of which are summarized herein.

According to the Phase 1 Environmental Site Assessment, and aerial photos dating back to 1937, the Project site has historically been in agricultural production with orchards and row crops. Aerial photographs in 2002 show remnants of former orchards at the proposed Project site.

The Cultural Resources Records search and technical report indicated that there are no historic or cultural resources within the proposed Project site.

a. <u>Cause a substantial adverse change in the significance of a historical resource pursuant to §15064.5?</u>

No Impact. According to the previous cultural resources survey and technical report conducted on the site, there are no structures or historical resources on the Project site. Therefore, there are no impacts to historical resources.

Mitigation Measures: None are required.

- b. <u>Cause a substantial adverse change in the significance of an archaeological resource pursuant to \$15064.5?</u>
- c. <u>Disturb any human remains, including those interred outside of formal cemeteries?</u>

Less Than Significant Impact With Mitigation. According to the previous cultural resources records search, field survey and technical report conducted on the site, there are no significant archaeological resources identified on the site or in the area. The Project site is highly disturbed, consisting of an

almond orchard. There are no known or visible cultural or archaeological resources, paleontological resources, or human remains that exist on the surface of the Project area. Therefore, it is determined that the Project has low potential to impact any sensitive resources and no further cultural resources work is required unless Project plans change to include work not currently identified in the Project description.

Although no cultural or archaeological resources, paleontological resources or human remains have been identified in the Project area, the possibility exists that such resources or remains may be discovered during Project site preparation, excavation and/or grading activities. The General Plan MEIR contains mitigation measures CUL – 1 and CUL – 2 pertaining to protection of cultural resources if they are discovered during construction and will be implemented to ensure that Project will result in *less than significant impacts with mitigation*.

Mitigation Measures: General Plan MEIR Mitigation Measures CUL – 1 and CUL - 2. See attached MEIR Mitigation Measure Monitoring Checklist.

			Less than			
			Significant			
	VI. ENERGY uld the project:	Potentially Significant Impact	With Mitigation Incorporation	Less than Significant Impact	No Impact	
a.	Result in potentially significant environmental impact due to wasteful, inefficient, or unnecessary consumption of energy resources, during project construction or operation?					
b.	Conflict with or obstruct a state or local plan for renewable energy or energy efficiency?					

RESPONSES

- a. Result in potentially significant environmental impact due to wasteful, inefficient, or unnecessary consumption of energy resources, during project construction or operation?
- b. Conflict with or obstruct a state or local plan for renewable energy or energy efficiency?

Potentially Significant Impact. California's total energy consumption is second-highest in the nation, but, in 2016, the state's per capita energy consumption ranked 48th, due in part to its mild climate and its energy efficiency programs. In 2017, California ranked second in the nation in conventional hydroelectric generation and first as a producer of electricity from solar, geothermal, and biomass resources while also in 2017, solar PV and solar thermal installations provided about 16% of California's net electricity generation.¹

Energy usage is typically quantified using the British thermal unit (BTU). As a point of reference, the approximately amounts of energy contained in common energy sources are as follows:

¹ U.S. Energy Information Administration. Independent Statistics and Analysis. California Profile Overview. https://www.eia.gov/state/?sid=CA#tabs-1. Accessed January 2019.

Energy Source	<u>Us²</u>
<u>Gasoline</u>	<u>),429 per gallon</u>
Natural Gas	37 per cubic foot
<u>rvavarar dab</u>	<u> </u>
Electricity	12 per kilowatt-hour
<u> Brootrierty</u>	TE per knowate nour

California electrical consumption in 2016 was 7,830.8 trillion BTU³, as provided in Table 2.

Table 2 2016 California Energy Consumption⁴

End User	BTU of energy consumed (in trillions)	Percentage of total consumption
Residential	1,384.4	17.7
Commercial	1,477.2	18.9
Industrial	1,854.3	23.7
Transportation	3,114.9	39.8
Total	7,830.8	

The California Department of Transportation (Caltrans) reports that approximately 25.1 million automobiles, 5.7 million trucks, and 889,024 motorcycles were registered in the state in 2017, resulting in a total estimated 339.8 billion vehicles miles traveled (VMT).⁵

The impact is considered *potentially significant*. Therefore, this topic will be addressed in the Project's forthcoming EIR. Project-related energy impacts will be quantified to the extent feasible and it will be based in part on information from the Project traffic study and air quality reports.

² U.S. Energy Information Administration. Energy Units and Calculators Explained.

 $[\]underline{https://www.eia.gov/energyexplained/index.php?page=about_energy_units}.\ Accessed\ January\ 2019.$

³ U.S. Energy Information Administration. Independent Statistics and Analysis. California Profile Overview. https://www.eia.gov/state/?sid=CA#tabs-1. Accessed January 2019.

⁴ U.S. Energy Information Administration. Independent Statistics and Analysis. California Profile Overview. https://www.eia.gov/state/?sid=CA#tabs-1. Accessed January 2019.

⁵ Caltrans. 2017. California Transportation Quick Facts. http://www.dot.ca.gov/drisi/library/qf/qf2017.pdf. Accessed January 2019

,	VII. GEOLOGY AND SOILS ould the project:	Potentially Significant Impact	Less than Significant With Mitigation Incorporation	Less than Significant Impact	No Impact
a.	Directly or indirectly cause potential substantial adverse effects, including the risk of loss, injury, or death involving:				
	i. Rupture of a known earthquake fault, as delineated on the most recent Alquist-Priolo Earthquake Fault Zoning Map issued by the State Geologist for the area or based on other substantial evidence of a known fault? Refer to Division of Mines and Geology Special Publication 42.				
	ii. Strong seismic ground shaking?			\boxtimes	
	iii. Seismic-related ground failure, including liquefaction?			\boxtimes	
	iv. Landslides?				
b.	Result in substantial soil erosion or the loss of topsoil?				
C.	Be located on a geologic unit or soil that is unstable, or that would become unstable as a result of the project, and potentially result in on- or off-site landslide, lateral spreading, subsidence, liquefaction or collapse?				
d.	Be located on expansive soil, as defined in Table 18-1-B of the most recently adopted Uniform Building Code creating substantial direct or indirect			\boxtimes	

(VII. GEOLOGY AND SOILS ould the project: risks to life or property?	Potentially Significant Impact	Significant With Mitigation Incorporation	Less than Significant Impact	No Impact
e.	Have soils incapable of adequately supporting the use of septic tanks or alternative waste water disposal systems where sewers are not available for the disposal of waste water?				
f.	Directly or indirectly destroy a unique paleontological resource or site or unique geologic feature?			\boxtimes	

AFFECTED ENVIRONMENT

The 160-acre Project site is depicted on United States Geological Survey Topographic Herndon California Quadrangle and is shown to be underlain by recent alluvial deposits of sandy loam probably of the Modesto Formation. These sediments are characterized by their concentrations of sand, silty, and clay. Sandy loam is relatively equal in proportion with respect to all three of these fractions. The Project site contains mostly Exeter sandy loam (Es) (87 percent) with minor amounts of San Joaquin sandy loam.

The nearest known active regional fault is the Great Valley Fault Zone, approximately 35 miles southwest of the project site. The San Andreas Fault is approximately 75 miles southwest of the project site. The Clovis Fault is the closest potentially active fault to the project site and is located 10 miles east of the site.

The City of Fresno is located in the south central portion of the Great Valley geomorphic province of California. The Great Valley, also known as the Central Valley, is an elongated, northwest-trending, nearly flat lowland located between the Sierra Nevada Mountains on the east and the Coast Ranges on the west. The Sacramento River drains the northern portion of the Great Valley, and the San Joaquin River drains the southern portion. The southern part of the Great Valley, where the project site is located, is also known as the San Joaquin Valley.

The Great Valley consists of the alluvial flood and delta plains of the Sacramento River, the San Joaquin River, and their tributaries. The region has persisted as a shallow marine embayment, and later as lowland, for the entire Cenozoic and the latest Mesozoic eras (from about 100 million years ago to present). The valley originated below sea level as an offshore area that was later enclosed by uplift of the Coast Ranges. Over the millennia the valley was filled by the sediments eroded from the Coast Ranges and the Sierra Nevada Mountains. In the late Cenozoic much of the Great Valley was occupied by shallow brackish and freshwater lakes.

RESPONSES

a. <u>Directly or indirectly cause potential substantial adverse effects, including the risk of loss, injury, or death involving rupture of a known earthquake fault, seismic ground shaking, liquefaction, or landslides?</u>

Less Than Significant Impact With Mitigation. This impact analysis evaluates the proposed project's potential to expose persons or structures to seismic hazards (fault rupture, ground shaking, ground failure, and landsliding). Each of these hazards and their potential environmental impacts are discussed below.

Fault Rupture

The project site is not located within a currently designated Alquist-Priolo Earthquake Fault Zone. There are no known major or active faults crossing the site or in close proximity to the site. The nearest known active regional fault is the Great Valley Fault Zone, approximately 35 miles southwest of the project site. The San Andreas Fault is approximately 75 miles southwest of the project site. The Clovis Fault is the closest potentially active fault to the project site and is located 10 miles east of the site. Since no known surface expression of active faults is believed to cross the site, fault rupture through the site is not anticipated. Less than significant impacts would occur.

Strong Ground Shaking

The California Geological Survey maintains a web-based computer model that estimates probabilistic seismic ground motions for any location with California. The computer model estimates the "Design Basis Earthquake" ground motion, which is defined as the peak horizontal ground acceleration with a 10-percent chance of exceedance in 50 years (475-year return period). For an alluvium soil type, the project site's estimated peak ground acceleration is approximately 0.175g or 0.175 times the acceleration of gravity.

The project site is located in the City of Fresno, which utilizes Seismic Design Categories C and D. The

proposed project would consist of occupancy groups in Category II - most buildings and structures of ordinary occupancy (e.g., residential, commercial, and industrial buildings), thus requiring design in accord with Category C.

Although the City of Fresno is located in an area of low seismic activity, the faults and fault systems that lie along the eastern and western boundaries of Fresno County, as well as other regional faults, have the potential to produce high-magnitude earthquakes throughout the County. The City of Fresno is located on alluvial deposits, which tend to experience greater ground shaking intensities than areas located on hard rock. However, the distance to the faults that are the expected sources of the shaking would be sufficiently great that the effects should be minimal.

Mitigation Measure GEO-1 requires the applicant to prepare and submit a design-level geotechnical study that complies with all applicable seismic design standards of the California Building Standards Code. Seismic design standards account for peak ground acceleration, soil profile, and other site conditions and they establish corresponding design standards intended to protect public safety and minimize property damage. This measure would reduce potential ground shaking impacts to a level of less than significant.

Seismic Related Ground Failure (including Liquefaction)

The potential for seismic related ground failure (liquefaction, lateral spreading, and lurching) occurring on the project site is minimal because of the absence of high groundwater levels and saturated loose granular soil on the project site. In addition, the intensity of ground shaking from a large, distant earthquake is expected to be relatively low on the project site and, therefore, would not be severe enough to induce liquefaction onsite. These characteristics indicate that the project site has a low susceptibility to liquefaction and liquefaction-related phenomena. Regardless, Mitigation Measure GEO-1 requires the applicant to prepare and submit a design-level geotechnical study that complies with all seismic design standards of the California Building Standards Code. This measure provides certainty that the proposed project would not be at risk of ground failure hazard. This measure would reduce any risk of significant impact from seismic related ground failure to less than significant.

Landsliding

There are no substantial slopes on or near the project site. Therefore, the opportunity for slope failure in response to the long-term geologic cycle of uplift, mass wasting, and difference of slopes is unlikely. Mitigation Measure GEO-1 requires the applicant to prepare and submit a design-level geotechnical study that complies with all applicable seismic design standards of the California Building Standards Code; this would ensure that design features would not present a geological hazard. With implementation of this measure, impacts would be reduced to a *less than significant level*.

Mitigation Measures: GEO – 1 (Geotechnical investigation). See attached Project Specific Mitigation Measure Monitoring Checklist.

b. Result in substantial soil erosion or the loss of topsoil?

Less Than Significant Impact With Mitigation. The project site contains mostly Exeter sandy loam (Es) (87 percent) with minor amounts of San Joaquin sandy loam (ScA) (9 percent), San Joaquin sandy loam shallow (SdA) (2 percent), San Joaquin loam (SeA) (1 percent), and Hanford sandy loam (Hd) and Exeter sandy loam shallow (Et) (1 percent combined). The Fresno County General Plan Background Report characterizes the soils in the project vicinity as excessively drained to moderately well drained soils of young alluvial fans.

Exeter sandy loam, San Joaquin sandy loam, and San Joaquin loam are Class IIIs soil (irrigated) and Class IVs (non-irrigated). Exeter sandy loam shallow is a Class IIs soil (irrigated) and Class 4s (non-irrigated). Hanford sandy loam is a Class 2e (irrigated) and Class 4e (non-irrigated).

Construction activities associated with the Project involves ground preparation work for the new housing development and associated improvements. These activities could expose barren soils to sources of wind or water, resulting in the potential for erosion and sedimentation on and off the Project site. During construction, nuisance flow caused by minor rain could flow off-site. The City and/or contractor would be required to employ appropriate sediment and erosion control BMPs as part of a Stormwater Pollution Prevention Plan (SWPPP) that would be required in the California National Pollution Discharge Elimination System (NPDES). In addition, soil erosion and loss of topsoil would be minimized through implementation of the SVJAPCD fugitive dust control measures (See Section III). Once construction is complete, the Project would not result in soil erosion or loss of topsoil. Mitigation Measure GEO – 2 (requirement to prepare a SWPPP) will ensure that impacts remain *less than significant*.

Mitigation Measures: Project-specific Mitigation Measures GEO – 2. See attached Project-specific Mitigation Measure Monitoring Checklist.

- c. <u>Be located on a geologic unit or soil that is unstable, or that would become unstable as a result of</u> the project, and potentially result in on- or off-site landslide, lateral spreading, subsidence, <u>liquefaction or collapse?</u>
- d. <u>Be located on expansive soil</u>, as defined in Table 18-1-B of the most recently adopted Uniform <u>Building Code creating substantial risks to life or property?</u>

Less Than Significant Impact With Mitigation. See Section VIa. above. The site is not at significant risk from earthquakes, ground shaking, liquefaction, or landslide and is otherwise considered geologically CITY OF FRESNO | Crawford & Bowen Planning, Inc. 3-31

stable. Subsidence is typically related to over-extraction of groundwater from certain types of geologic formations where the water is partly responsible for supporting the ground surface. However, the site may be subject to soil hazards including existing fills and settlement potential that could adversely impact proposed structures. Mitigation Measure GEO – 1 (requirement for a design level geotechnical analysis) will reduce impacts to a *less than significant* level.

Mitigation Measures: Project-specific Mitigation Measures GEO – 1. See attached Project-specific Mitigation Measure Monitoring Checklist.

e. <u>Have soils incapable of adequately supporting the use of septic tanks or alternative wastewater</u> disposal systems where sewers are not available for the disposal of wastewater?

No Impact. The Project does not include the construction, replacement, or disturbance of septic tanks or alternative wastewater disposal systems. The Project will be required to tie into existing sewer services (See Utilities section for more details). Therefore, there is *no impact*.

Mitigation Measures: None are required.

f. <u>Directly or indirectly destroy a unique paleontological resource or site or unique geologic</u> feature?

Less Than Significant Impact. As identified in the previous cultural studies performed for the Project site, there are no known paleontological resources on or near the site. (See Section V. for more details). Mitigation measures have been added that will protect unknown (buried) resources during construction, including paleontological resources. In addition, the site is substantially developed with the remainder a dirt lot that has been graded. There are no unique geological features on site or in the area. Therefore, there is a *less than significant impact*.

VIII. GREENHOUSE GAS	Less than Significant			
EMISSIONS Would the project:	Potentially Significant Impact	With Mitigation Incorporation	Less than Significant Impact	No Impact
a. Generate greenhouse gas emissions, either directly or indirectly, that may have a significant impact on the environment?				
b. Conflict with an applicable plan, policy or regulation adopted for the purpose of reducing the emissions of greenhouse gases?	\boxtimes			

RESPONSES

Potentially Significant Impact. Various gases in the earth's atmosphere play an important role in moderating the earth's surface temperature. Solar radiation enters earth's atmosphere from space and a portion of the radiation is absorbed by the earth's surface. The earth emits this radiation back toward space, but the properties of the radiation change from high-frequency solar radiation to lowerfrequency infrared radiation. GHGs are transparent to solar radiation, but are effective in absorbing infrared radiation. Consequently, radiation that would otherwise escape back into space is retained, resulting in a warming of the earth's atmosphere. This phenomenon is known as the greenhouse effect. Scientific research to date indicates that some of the observed climate change is a result of increased GHG emissions associated with human activity. Among the GHGs contributing to the greenhouse effect are water vapor, carbon dioxide (CO₂), methane (CH₄), ozone, Nitrous Oxide (NO_x), and chlorofluorocarbons. Human-caused emissions of these GHGs in excess of natural ambient concentrations are considered responsible for enhancing the greenhouse effect. GHG emissions contributing to global climate change are attributable, in large part, to human activities associated with the industrial/manufacturing, utility, transportation, residential, and agricultural sectors. In California, the transportation sector is the largest emitter of GHGs, followed by electricity generation. Global climate change is, indeed, a global issue. GHGs are global pollutants, unlike criteria pollutants and TACs (which are pollutants of regional and/or local concern). Global climate change, if it occurs, could potentially affect water resources in California. Rising temperatures could be anticipated to result in sea-level rise (as polar ice caps melt) and possibly change the timing and amount of precipitation, which could alter water quality. According to some, climate change could result in more extreme weather patterns; both heavier precipitation that could lead to flooding, as well as more extended drought periods. There is uncertainty regarding the timing, magnitude, and nature of the potential changes to water resources as a result of climate change; however, several trends are evident.

Snowpack and snowmelt may also be affected by climate change. Much of California's precipitation falls as snow in the Sierra Nevada and southern Cascades, and snowpack represents approximately 35 percent of the state's useable annual water supply. The snowmelt typically occurs from April through July; it provides natural water flow to streams and reservoirs after the annual rainy season has ended. As air temperatures increase due to climate change, the water stored in California's snowpack could be affected by increasing temperatures resulting in: (1) decreased snowfall, and (2) earlier snowmelt.

The Project may result in exceedance of established thresholds and/or contribute to increased GHGs and global climate change. Therefore, this impact is *potentially significant* and this topic will be addressed in the Project's forthcoming EIR. The EIR will include an Air Quality Impact Analysis and a Greenhouse Gas Analysis.

Less than IX. HAZARDS AND Significant HAZARDOUS MATERIALS With Potentially Less than Significant Significant No Mitigation Would the project: Impact Impact **Impact** Incorporation Create a significant hazard to the public or a. the environment through the routine \times transport, use, or disposal of hazardous materials? b. Create a significant hazard to the public or the environment through reasonably \times foreseeable upset and accident conditions involving the release of hazardous materials into the environment? Emit hazardous emissions or handle c. hazardous or acutely hazardous materials, \times substances, or waste within one-quarter mile of an existing or proposed school? d. Be located on a site which is included on a list of hazardous materials sites compiled pursuant to Government Code Section \times 65962.5 and, as a result, would it create a significant hazard to the public or the environment? For a project located within an airport land use plan or, where such a plan has not been adopted, within two miles of a \times public airport or public use airport, would the project result in a safety hazard or excessive noise for people residing or working in the project area? f. Impair implementation of or physically \times interfere with an adopted emergency

IX	. HAZARDS AND	Less than				
HAZARDOUS MATERIALS Would the project:		Potentially Significant Impact	Significant With Mitigation Incorporation	Less than Significant Impact	No Impact	
	response plan or emergency evacuation plan?					
g.	Expose people or structures either directly or indirectly to a significant risk of loss, injury or death involving wildland fires?					

AFFECTED ENVIRONMENT

The Project site is planted in young almond trees and is subject to ongoing disturbance by intensive agricultural activities. The immediate vicinity consists of land developed with residences, educational facilities and agriculture. The currently agricultural operations involve some potentially hazardous materials such as those typically used as pesticides or other agricultural related chemicals. Hazardous materials refer generally to hazardous substances that exhibit corrosive, poisonous, flammable, and/or reactive properties and have the potential to harm human health and/or the environment.

The project site is served by the Central Unified School District. The nearest schools to the project site are Glacier Point Middle School and Harvest Elementary School, each located approximately 1,500 feet east of the Project's eastern boundary. The Project is not located within any airport land use plans.

RESPONSES

As previously indicated, the Project site was included in the evaluation of the Westlake Development Project EIR. As part of the Westlake evaluation, a Phase I Environmental Site Assessment (ESA) was prepared to determine the presence or absence of hazardous materials on the Project site, the results of which are summarized herein.

- a. <u>Create a significant hazard to the public or the environment through the routine transport, use, or disposal of hazardous materials?</u>
- b. <u>Create a significant hazard to the public or the environment through reasonably foreseeable upset and accident conditions involving the release of hazardous materials into the environment?</u>

Less Than Significant Impact. Construction of the Project would require the use and transport of hazardous materials, including fuels, oils, and other chemicals (e.g., paints, lead, adhesives, etc.) typically used during construction. It is likely that these hazardous materials and vehicles would be stored by the contractor(s) on-site during construction activities. Improper use and transportation of hazardous materials could result in accidental releases or spills, potentially posing health risks to workers, the public, and the environment. However, all materials used during construction would be contained, stored, and handled in compliance with applicable standards and regulations established by the Department of Toxic Substances Control (DTSC), the U.S. Environmental Protection Agency (EPA) and the Occupational Safety and Health Administration (OSHA). In addition, a Storm Water Pollution Prevention Plan (SWPPP) is required for the Project (see Mitigation Measure GEO – 2) and shall include emergency procedures for incidental hazardous materials releases. The SWPPP also includes Best Management Practices which includes requirements for hazardous materials storage.

The use of hazardous materials would be confined to the Project construction period. The Project itself, once constructed, will not contain, use or produce any hazardous materials. Any impacts are *less than significant*.

Mitigation Measures: None are required.

c. <u>Emit hazardous emissions or handle hazardous or acutely hazardous materials, substances, or waste within one-quarter mile of an existing or proposed school?</u>

Less Than Significant Impact. The project site is served by the Central Unified School District. The nearest schools to the project site are Glacier Point Middle School and Harvest Elementary School, each located approximately 1,500 feet east of the Project's eastern boundary.

Based on the current project description of a residential development, it is not reasonably foreseeable that the proposed project will cause a significant impact by emitting hazardous waste or bringing hazardous materials within one-quarter mile of an existing or proposed school. Residential land uses do not generate, store, or dispose of significant quantities of hazardous materials. Such uses also do not normally involve dangerous activities that could expose persons onsite or in the surrounding areas to large quantities of hazardous materials. Therefore, the impact is *less than significant*.

Mitigation Measures: None are required.

d. Be located on a site which is included on a list of hazardous materials sites compiled pursuant to Government Code Section 65962.5 and, as a result, would it create a significant hazard to the public or the environment?

Less Than Significant Impact With Mitigation. The Phase I ESA identified several issues associated with past and present uses of the project site that could potentially result in the exposure of persons and environment to hazardous materials: pesticides, abandoned wells, and ASTs. Each is discussed below:

Pesticides

The project site was formerly used for agricultural production. There was a liquid fertilizer above ground storage tank and two empty liquid fertilizer above ground storage tanks were observed within the farm equipment storage yard located within the central portion of the project site. While agricultural chemicals were not directly observed on the project site during the site reconnaissance, their uses are assumed due to past agricultural practices. It is unknown how recently such chemicals were used onsite and in what quantities. Therefore, mitigation is proposed requiring the project applicant to undertake Phase II soil testing of the project site to determine whether residual concentrations of agricultural chemicals are present and, if so, whether these concentrations are within acceptable limits for residential and commercial developments. If the concentrations exceed acceptable limits, the mitigation measure requires the applicant to perform soil remediation activities prior to grading to ensure that human health and the environment are not exposed to harmful concentrations of agricultural chemicals. With the implementation of this mitigation measure, impacts would be reduced to a level of less than significant.

Abandoned Wells

There were no wells or septic systems directly observed on the property. As such, it is assumed that, due to the presence of past agriculture on the project site, there are agricultural wells onsite as well as domestic wells and possible septic systems for the rural residence that existed on-site, but were removed in 1976. As these wells and septic systems would not be used at a future date with the proposed project, they should be abandoned in accordance with applicable local, state, and federal regulations. In particular, the closure of all onsite wells and septic systems should be required as a condition of approval for the proposed project. This condition has been included as mitigation measure. The abandonment of the existing wells and septic systems in accordance with applicable laws would not pose a health risk. Therefore, with the implementation of mitigation, impacts would be less than significant for all well closure associated activities.

Aboveground Storage Tanks

In the 2007 reconnaissance by the consultant, two 10,000-gallon diesel fuel Aboveground Storage Tanks (ASTs) were noted at the site along the east central boundary and the north central portion of the site. At the time, de minimus surface staining was observed under one diesel tank. In the 2011, reconnaissance, only one 10,000 diesel AST was identified on the site. At that time, no evidence of surface staining or petroleum hydrocarbon odors was observed in association with the diesel fuel AST. The consultant

found that the Diesel AST appears to have been located in the location for approximately four years. It was Kleinfelder's opinion at the time of the site reconnaissance that the diesel soil impacted conditions were considered a de minimis condition. However, given the proposed development of residential uses, a Phase II soil sampling is recommended. Mitigation is requiring additional soil sampling to determine if the diesel impacts exceed regulatory guidance and if so, to delineate the horizontal and vertical extent of the diesel impacts in order to implement a soil remediation program. Remediation will be conducted in accordance with Department of Toxic Substances Control guidelines. The implementation of this mitigation measure would reduce impacts to a level of less than significant.

Southern Pacific Railroad Tracks

A wide variety of herbicides may have been applied to the soils at areas within the former railroad track alignment. The condition of soils at areas of the site adjacent to the railroad alignment did not exhibit obvious evidence of contamination and had seasonal vegetative growth. It was Kleinfelder's opinion that further assessment of site soils in close proximity to the former railroad track alignment is unlikely to reveal concentrations above regulatory agency levels requiring further assessment or remedial action. However, given the proposed development of residential uses, a Phase II soil sampling is recommended. Mitigation is requiring soil sampling adjacent to the former rail alignment to ensure that concentrations do not exceed regulatory agency levels. Should the concentrations exceed regulatory agency levels, a remediation program will be conducted in accordance with Department of Toxic Substances Control guidelines. The implementation of this mitigation measure would reduce impacts to a level of less than significant.

Electric Power Lines and Natural Gas Transmission Lines

PG&E owns and operates an electric transmission pole and a high pressure gas transmission line within the project's boundaries. Project construction may require the relocation of existing facilities and has the potential to damage underground natural gas transmission lines. This would be a potentially significant impact.

The California Public Utilities Commission (CPUC) has mandated clearance requirements between utility facilities and surrounding objects or construction activities. PG&E provided recommendations to ensure that the proposed project does not adversely impact their facilities. These recommendations have been incorporated as mitigation and require that the locations of each wooden transmission pole be delineated on grading/development plans, provides PG&E the opportunity to review and approve plans, provides a minimum cover over the top of gas lines at final grade, and ensures future access to facilities. With the implementation of these mitigation measures, the impacts are reduced a less than significant level.

Government Code 65962.2

As mentioned previously, there are no known hazardous materials sites within the proposed project site or vicinity. The databases, lists and or reports delineated previously were consulted in preparation of the Phase I Environmental Site Assessment in order to identify any recorded hazardous material and waste sites within the proposed project area. No recorded sites were identified.

Surrounding Land Uses

There are several sites within 0.5 mile of the project site that are recorded on hazardous materials databases. However, the Phase I ESA indicate that hazardous materials usage or contamination at the nearby sites does not pose a significant environmental concern to the project site since three of the four sites are active UST sites with no records of violations or contamination. The third site is a cleanup vacant field that had a UST removed and was granted closure status by the Fresno County Department of Community Health. None of these sites would be considered to pose a significant environment risk to the project site.

However, because of the risk of hazardous materials, this is a *potentially significant impact* and mitigation measures have been applied to reduce the impact to a less than significant level.

Mitigation Measures: HAZ-1 (Additional soils testing); HAZ – 2 (Abandonment of any agricultural wells that may be uncovered); and HAZ-3 (Consultation with PG&E for power/gas lines). See attached Project-specific Mitigation Measure Monitoring Checklist.

e. <u>For a project located within an airport land use plan or, where such a plan has not been</u>
adopted, within two miles of a public airport or public use airport, would the project result in a safety hazard or excessive noise for people residing or working in the project area?

No Impact. According to the Fresno County *Airport Land Use Compatibility Plan*¹² (adopted December 2018), the proposed Project site is outside any airport land use plan. *No impact* would occur.

Mitigation Measures: None are required.

f. <u>Impair implementation of or physically interfere with an adopted emergency response plan or emergency evacuation plan?</u>

Less Than Significant Impact. The City has consulted with its police, fire and ambulance service providers to determine that the proposed Project provides adequate emergency access to the Project site and surrounding areas. The City will also provide specific construction schedules and pertinent Project information so that adequate access is maintained at all times. Therefore, the Project will have *a less than*

significant impact.

Mitigation Measures: None are required.

g. <u>Expose people or structures either directly or indirectly to a significant risk of loss, injury or death involving wildland fires?</u>

No Impact. Implementation of the Project would not change the degree of exposure to wildfires because there are no wildlands in the Project vicinity, thus precluding the possibility of wildfires. Therefore, there is *no impact.*

 $^{^{12}} Fresno \ County \ Land \ Use \ Compatibility \ Plan. \ \underline{https://www.fresnocog.org/wp-content/uploads/2019/01/fresno-final-alucp-113018-}\ \underline{r\ part2.pdf}.$ Accessed March 2019.

X. HYDROLOGY AND WATER QUALITY

Would the project:

- a. Violate any water quality standards or waste discharge requirements or otherwise substantially degrade surface or ground water quality?
- b. Substantially decrease groundwater supplies or interfere substantially with groundwater recharge such that the project may impede sustainable groundwater management of the basin?
- c. Substantially alter the existing drainage pattern of the site or area, including through the alteration of the course of a stream or river or through the addition of impervious surfaces, in a manner which would:
 - Result in substantial erosion or siltation on- or off- site;

ii. substantially increase the rate or amount of surface runoff in a manner which would result in flooding on- or offsite;

iii. create or contribute runoff water which would exceed the capacity of existing or planned stormwater drainage systems or provide substantial additional sources of polluted runoff; or

iv. impede or redirect flood flows?

Potentially Significant Impact	Significant With Mitigation Incorporation	Less than Significant Impact	No Impact

Less than

\boxtimes		

X. HYDROLOGY AND WATER QUALITY

Would the project:

- d. In flood hazard, tsunami, or seiche zones, risk release of pollutants due to project inundation?
- e. Conflict with or obstruct implementation of a water quality control plan or sustainable groundwater management plan?

Potentially Significant Impact	Less than Significant With Mitigation Incorporation	Less than Significant Impact	No Impact
\boxtimes			

Potentially Significant Impact. The proposed Project is located on a relatively flat, undeveloped site and includes construction of up to 844 residential units on 160 acres. Water in the area is provided by the City's potable water system. The Project will require potable water and will modify the existing natural drainage on site. It has been determined that these impacts are *potentially significant* and therefore these topics will be addressed in the Project's forthcoming EIR. A Water Supply Assessment (WSA) for the Project has been prepared in accordance with Senate Bill 610. The WSA will include a description of Project-related water use, applicable water use reduction strategies, a description of existing local and regional water supply conditions and an analysis of long-term water availability for the Project. In addition, water quality impacts from the Project will be assessed.

XI. LAND USE AND PLANNING Would the project:		Less than Significant				
		Potentially Significant Impact	With Mitigation Incorporation	Less than Significant Impact	No Impact	
a.	Physically divide an established community?			\boxtimes		
b.	Cause a significant environmental impact due to a conflict with any land use plan, policy, or regulation adopted for the purpose of avoiding or mitigating an environmental effect?			\boxtimes		

AFFECTED ENVIRONMENT

The Project is located within an area characterized by rural residential and agricultural land uses in the northwest portion of Fresno. The 160-acre site is within the City limits of Fresno (annexed in 2015) and occupies Assessor's Parcel Numbers 512-02-126 and 512-02-150S. The site is currently planted with relatively young almond trees but was previously vacant for several years. Surrounding land uses are as follows:

Surrounding Land Use and Zoning

Location	Existing Land Use	Roadway
North	Rural residential (outside City limits)	None existing. Planned for W. Gettysburg Ave.
South	Agricultural (almonds) – site of original Westlake project	None existing. Planned for W. Ashlan Ave.
West	Agricultural (outside City limits)	None existing. Planned for N. Garfield Ave.
East	Central Unified School District Complex (football stadium,	N. Grantland Ave.

Most of the project site is designated by the City of Fresno General Plan as Medium Density Residential (5.0 – 12 D.U./acre). There is an 10-acre portion of the site at the southeast corner of the lot that is zoned and designated Community Commercial, however, the Applicant is proposing to change this land use from commercial to residential (RS-5) to match the land use designation of the remainder of the 160 acres. See Figure 5.

RESPONSES

- a. Physically divide an established community?
- b. Cause a significant environmental impact due to a conflict with any land use plan, policy, or regulation adopted for the purpose of avoiding or mitigating an environmental effect?

Less Than Significant Impact. Much of the land surrounding the project site is in agricultural production or occupied by rural residential homes and ancillary structures. The CUSD Deran Koligian Education Center is located east of Grantland Avenue and south of Ashlan Avenue proximate to the proposed project site. Large lot single family homes are located along West Rialto Avenue adjacent to, and north of, the project site.

The western boundary of the Project site is the City limits of Fresno and there are no established communities in the area that would be divided as a result of the Project. Most of the surrounding areas of the site are vacant/agricultural lands that preclude the possibility of dividing an established community. Pedestrian, bicycle and vehicle access will be provided, creating continuous thoroughfares in between the neighborhoods.

Based upon compliance with the goals, objectives and policies referenced herein below, the proposed project is determined to be consistent with the Fresno General Plan goals and objectives related to land use and the urban form as follows:

Goal No. 1 of the Fresno General Plan: Increase opportunity, economic development, business and job creation.

Consistent: The project will provide temporary construction jobs and will provide housing for the growing local work force.

Goal No. 7 of the Fresno General Plan: Provide for a diversity of districts, neighborhoods, housing types (including affordable housing), residential densities, job opportunities, recreation, open space, and educational venues that appeal to a broad range of people throughout the City.

Consistent: This Goal contributes to the establishment of a comprehensive city-wide land use planning strategy to meet economic development objectives, achieve efficient and equitable use of resources and infrastructure, and create an attractive living environment in accordance with Objective LU-1 of the Fresno General Plan.

Goal No. 8 of the Fresno General Plan: Develop Complete Neighborhoods and districts with an

efficient and diverse mix of residential densities, building types, and affordability which are designed to be healthy, attractive, and centered by schools, parks, and public and commercial services to provide a sense of place and that provide as many services as possible within walking distance.

Consistent: The project includes a Class I trail, is near public schools, and is in an area planned for additional residential development.

Goal No. 12 of the Fresno General Plan: Resolve existing public infrastructure and service deficiencies, make full use of existing infrastructure, and invest in improvements to increase competitiveness and promote economic growth.

Consistent: The project will tie into existing infrastructure (water, sewer and storm water) located in the project vicinity.

Implementing Policies LU-1-a and LU-2-a of the Fresno General Plan promote development of vacant, underdeveloped, and re-developable land within the within the Existing City Limits as of December 31, 2012 where urban services are available.

Consistent: The proposed project will be constructed in an area planned for residential development where existing infrastructure is available.

Implementing Policy LU-5-c of the Fresno General Plan promotes medium density residential uses to maximize efficient use of residential property through a wide range of densities.

Consistent: The proposed project is located in an area that is planned for residential development.

The project will not conflict with any conservation plans since it is not located within any conservation plan areas.

Therefore, it is determined that the proposed project is consistent with respective general plan objectives and policies and will not significantly conflict with applicable land use plans, policies or regulations of the City of Fresno. Furthermore, the proposed project, including the design and improvement of the subject property, is found; (1) To be consistent with the goals, objectives and policies of the applicable Fresno General Plan; (2) To be suitable for the type and density of development; (3) To be safe from potential cause or introduction of serious public health problems; and, (4) To not conflict with any public interests in the subject property or adjacent lands.

Fresno County Airport Land Use Compatibility Plan

On December 3, 2018, the Airport Land Use Commission (ALUC) adopted the Fresno County Airport Land Use Compatibility Plan. The proposed Project is not within the Airport Influence Area of the nearest airport, Sierra Sky Park Airport, thus review by the ALUC is not necessary.

The project would have a *less than significant impact*.

XII. MINERAL RESOURCES Would the project:		Potentially Significant Impact	Less than Significant With Mitigation Incorporation	Less than Significant Impact	No Impact
a.	Result in the loss of availability of a known mineral resource that would be of value to the region and the residents of the state?				
b.	Result in the loss of availability of a locally important mineral resource recovery site delineated on a local general plan, specific plan or other land use plan?				

RESPONSES

- a. Result in the loss of availability of a known mineral resource that would be of value to the region and the residents of the state?
- b. Result in the loss of availability of a locally important mineral resource recovery site delineated on a local general plan, specific plan or other land use plan?

No Impact. There are no known mineral resources in the Project area and none are identified in the City's General Plan near the Project site. Therefore, there is *no impact*.

XII. NOISE Would the project:		Potentially Significant Impact	Significant With Mitigation Incorporation	Less than Significant Impact	No Impact	
a.	Generation of a substantial temporary or permanent increase in ambient noise levels in the vicinity of the project in excess of standards established in the local general plan or noise ordinance, or applicable standards of other agencies?					
b.	Generation of excessive groundborne vibration or groundborne noise levels?	\boxtimes				
C.	For a project located within the vicinity of a private airstrip or an airport land use plan or, where such a plan has not been adopted, within two miles of a public airport or public use airport, would the project expose people residing or working in the project area to excessive noise levels?					

RESPONSES

Potentially Significant Impact. The proposed Project may result in significant increases in both temporary as well as permanent noise and/or vibration, particularly from vehicles associated with the Project. Therefore, this impact is *potentially significant* and this topic will be addressed in the Project's forthcoming EIR. The EIR will include an assessment of Project-related noise impacts and will consider traffic patterns in and around the Project.

Χľ	V. POPULATION AND		Less than Significant		
HOUSING Would the project:		Potentially	With	Less than	
		Significant Impact	Mitigation Incorporation	Significant Impact	No Impact
a.	Induce substantial unplanned population growth in an area, either directly (for example, by proposing new homes and businesses) or indirectly (for example, through extension of roads or other infrastructure)?				
b.	Displace substantial numbers of existing people or housing, necessitating the construction of replacement housing elsewhere?			\boxtimes	

AFFECTED ENVIRONMENT

The 160-acre Project site is currently planted in almonds at the western edge of the City of Fresno City limits. The site is zoned and designated by the City's General Plan for residential and commercial uses and the Project will include up to 844 single-family homes. The median household size according to the City's Housing Element¹³ is 3.07 persons per unit. Using this ratio, the Project will accommodate approximately 2,591 people (844 units X 3.07 per unit).

RESPONSES

- a. <u>Induce substantial unplanned population growth in an area, either directly (for example, by proposing new homes and businesses) or indirectly (for example, through extension of roads or other infrastructure)?</u>
- b. <u>Displace substantial numbers of existing people or housing, necessitating the construction of replacement housing elsewhere?</u>

Less Than Significant Impact. CEQA Guidelines Section 15126.2(d) requires that an EIR discuss the ways in which the proposed project could foster economic or population growth, or the construction of additional housing, either directly or indirectly, in the surrounding environment. The CEQA Guidelines provide the example of a major expansion of a wastewater treatment plant that may allow for more construction within the service area. The CEQA Guidelines also note that the evaluation of growth

inducement should consider the characteristics of a project that may encourage or facilitate other activities that could significantly affect the environment.

This impact will first discuss the potential for direct and indirect growth inducement and then address consistency with regional population and growth projections.

Direct and Indirect Growth Inducement

Direct growth consists of activities that directly facilitate population growth. The construction of new dwelling units is considered an activity that directly results in population growth. Indirect growth inducements consist of activities that in themselves do not facilitate population growth, but instead indirectly cause growth. Examples include the creation of new jobs in a sparsely populated area that results in workers moving into the area or the removal of a physical barrier to growth, such as the extension of sewer service to an unserved area.

A key consideration in evaluating growth inducement is whether the activity in question constitutes "planned growth". A residential project that is consistent with the underlying General Plan and zoning designations would generally be considered planned growth because it was previously contemplated by these long-range documents, and, thus, would not be deemed to have a significant growth-inducing effect. Likewise, a project that requires a General Plan Amendment and re-zone to develop more intense uses than are currently allowed may be considered to have a substantial growth-inducing effect because such intensity was not contemplated by the applicable long-range documents. It should be noted that these are hypothetical examples, and conclusions about the potential for growth inducement will vary on a case-by-case basis.

The primary concern with significant change in population and housing is whether the change will result in a significant impact associated with unplanned growth. In addition to environmental impacts, unplanned growth can have other deleterious effects, by thwarting the implementation of General Plan and other applicable policies designed to ensure orderly development, or by occurring at a rate that would outpace the availability of essential public services. The project includes policies and guidelines to control and direct growth in a well-planned manner, thus ensuring that such growth would be compatible with existing and future uses and with the General Plan policies related to growth. Because the proposed project's population growth figures are within the growth projections provided by the Fresno COG, and the project site has been planned for development, it can be concluded that the proposed project would be considered planned growth and, therefore, not "growth inducing".

The proposed project would result in the extension of urban infrastructure to an area that is currently not serviced. In particular, potable water and sewer service would be extended to the project site from existing infrastructure in the area. However, this would not be considered removal of a barrier to growth,

because the project site is within the City limits and is designated for urban development by the General Plan. It is expected that the infrastructure extended to the project site would be sized to serve the project, and will not be "over-sized" to serve any additional development in the area. As such, the extension of this urban infrastructure is "growth accommodating" because it is intended to facilitate planned growth.

This relatively small population will not affect any regional population, housing or employment projections anticipated by City policy documents. In addition, the site contains no housing units and people are not living on the site and thus the proposed project would not displace existing housing or people. There is a *less than significant impact*.

Less than

			Significant		
X'	V. PUBLIC SERVICES	Potentially	With	Less than	
Wo	ould the project:	Significant Impact	Mitigation Incorporation	Significant Impact	No Impact
a.	Would the project result in substantial adverse physical impacts associated with the provision of new or physically altered governmental facilities, need for new or physically altered governmental facilities, the construction of which could cause significant environmental impacts, in order to maintain acceptable service ratios, response times or other performance objectives for any of the				
	public services: Fire protection?				
	Police protection?				
	Schools?				
	Parks?				

RESPONSES

Other public facilities?

Potentially Significant Impact. The Project will increase the demand for fire and police protection services and could cause potentially significant increased demand on schools, parks and other facilities. Therefore, this impact is *potentially significant* and this topic will be addressed in the Project's forthcoming EIR. The EIR analysis will include information pertaining to existing staffing levels, ability to serve the Project, and any potential measures required to reduce Project impacts to public services.

Less than

	VI. RECREATION ould the project:	Potentially Significant Impact	Significant With Mitigation Incorporation	Less than Significant Impact	No Impact	
a.	Would the project increase the use of existing neighborhood and regional parks or other recreational facilities such that substantial physical deterioration of the facility would occur or be accelerated?					
b.	Does the project include recreational facilities or require the construction or expansion of recreational facilities which might have an adverse physical effect on the environment?					

AFFECTED ENVIRONMENT

There are no recreational facilities currently located on the project site. The Deran Koligian Education Center, which includes a stadium and track facility is located adjacent to the project sites northeastern boundary. Stallion Park is the closest neighborhood park to the project site and is located 6.6 miles northeast of the project site. The closest regional park is Woodward Park, which is located 12.5 miles northeast of the project site.

RESPONSES

- a. Would the project increase the use of existing neighborhood and regional parks or other recreational facilities such that substantial physical deterioration of the facility would occur or be accelerated?
- b. <u>Does the project include recreational facilities or require the construction or expansion of recreational facilities which might have an adverse physical effect on the environment?</u>

Less Than Significant Impact With Mitigation. Policy F-1-f of the City's General Plan states that the City of Fresno will continue to pursue implementation of an open space standard of 3.0 acres of public park land for every 1,000 persons residing in the City's Planning Area. The proposed project could have a total population of 2,591 persons at build-out (based on the City's Housing Element estimate of 3.07 persons per household estimate, multiplied by 844 units). This would equate to a need for approximately 7.78 acres of parkland based on the City's standard. Per policy F-2-a, the proposed project will construct parkland and/or pay development impact fees for the acquisition and

development of parks and recreation facilities to meet the project's needs. The proposed project would create a 1.819 acre park as well as additional land for connection to the City's trail system in the area. The acreage associated with the trail will also count toward the required 7.78 acres of parkland.

The City has established Park Facilities Fees. In order to implement the goals and objectives of the City's general plan, and to mitigate the impacts caused by future development in the City, park facilities must be constructed. The City Council has determined that a Park Facilities Fee is needed in order to finance these public facilities and to pay for each development's fair share of the construction and acquisition costs.

The impact would be *potentially significant*. To reduce the impact to a less than significant level, Mitigation Measure REC-1 requires the Project Applicant to create onsite (or participate in the creation of offsite) equivalent of 3 acres of park space per 1,000 persons, totaling approximately 7.78 acres. This acreage will include the lands associated with the proposed trail on site.

Mitigation Measures: REC-1 (creation of park space). See attached Project-specific Mitigation Measure Monitoring Checklist.

ΧV	/II. IRANSPORTATION/		Less than		
	AFFIC	Potentially Significant Impact	Significant With Mitigation	Less than Significant Impact	No Impact
Wo	uld the project:		Incorporation		
a.	Conflict with a program plan, ordinance or policy addressing the circulation system, including transit, roadway, bicycle and pedestrian facilities?				
b.	Would the project conflict or be inconsistent with CEQA Guidelines section 15064.3, subdivision (b)?				
c.	Substantially increase hazards due to a geometric design feature (e.g., sharp curves or dangerous intersections) or incompatible uses (e.g., farm equipment)?				
d.	Result in inadequate emergency access?				

RESPONSES

The proposed Project includes up to 844 residential units which may result in substantial increases in traffic in and around the Project area. Therefore, this impact is *potentially significant* and this topic will be addressed in the Project's forthcoming EIR. The EIR will include a Traffic Impact Study to assist in evaluation of this environmental topic.

XVIII. TRIBAL CULTURAL RESOURCES

Would the project:

- a. Would the project cause a substantial adverse change in the significance of a tribal cultural resource, defined in Public Resources Code section 21074 as either a site, feature, place, cultural landscape that is geographically defined in terms of the size and scope of the landscape, sacred place, or object with cultural value to a California Native American tribe, and that is:
- Listed or eligible for listing in the California Register of Historical Resources, or in a local register of historical resources as defined in Public Resources Code section 5020.1(k), or
- ii) A resource determined by the lead agency, in its discretion and supported by substantial evidence, to be significant pursuant to criteria set forth in subdivision (c) of Public Resources Code Section 5024.1. In applying the criteria set forth in subdivision (c) of Public Resource Code Section 5024.1, the lead agency shall consider the significance of the resource to a California Native American tribe.

	Significant		
Potentially	With	Less than	
Significant	Mitigation	Significant	No
Impact	Incorporation	Impact	Impact

Less than

RESPONSES

- a). Would the project cause a substantial adverse change in the significance of a tribal cultural resource, defined in Public Resources Code section 21074 as either a site, feature, place, cultural landscape that is geographically defined in terms of the size and scope of the landscape, sacred place, or object with cultural value to a California Native American tribe, and that is:
 - i) <u>Listed or eligible for listing in the California Register of Historical Resources</u>, or in a local register of historical resources as defined in Public Resources Code section 5020.1(k), or
 - ii) A resource determined by the lead agency, in its discretion and supported by substantial evidence, to be significant pursuant to criteria set forth in subdivision (c) of Public Resource Code Section 5024.1. In applying the criteria set forth in subdivision (c) of Public Resource Code Section 5024.1, the lead agency shall consider the significance of the resource to a California Native American tribe.

Less Than Significant Impact. In accordance with Assembly Bill (AB) 52 and Senate Bill (SB) 18, potentially affected Tribes were formally notified of this Project on February 2, 2020 and were given the opportunity to request consultation on the Project. The City contacted the Native American Heritage Commission, requesting a contact list of applicable Native American Tribes, which was provided to the City. The City provided letters to the listed Tribes notifying them of the Project and requesting consultation, if desired. As of March 2020, the City did not receive any responses from the tribes contacted. However, if tribal consultation is requested, the City will conduct the consultation prior to taking formal action on the Project CEQA documents. Therefore, there is a *less than significant impact*.

Mitigation Measures: None are required.

Less than

XIX. UTILITIES AND Significant With SERVICE SYSTEMS Potentially Less than Significant Mitigation Significant No Would the project: **Impact** Incorporation **Impact Impact** a. Require or result in the relocation or construction of new or expanded water, wastewater treatment or storm water drainage, electric power, natural gas, or Xtelecommunications facilities, the construction or relocation of which could cause significant environmental effects? b. Have sufficient water supplies available to serve the project and reasonably Xforeseeable future development during normal, dry and multiple dry years? Result in a determination by the c. wastewater treatment provider which serves or may serve the project that it has Xadequate capacity to serve the project's projected demand in addition to the provider's existing commitments? d. Generate solid waste in excess of State or local standards, or in excess of the capacity of local infrastructure, or \times otherwise impair the attainment of solid waste reduction goals? Comply with federal, state, and local e. management and reduction statutes and \boxtimes regulations related to solid waste?

Potentially Significant Impact. The proposed Project is located on a relatively flat site planted in almonds. There are no natural streams or manmade waterways on or adjacent to the site. Water in the area is provided by the City's potable water system and the Project will be required to connect to the City's

existing water system. The Project will also produce wastewater from bathroom and kitchen facilities and will be required to connect to the City's existing sewer system.

It has been determined that these impacts are *potentially significant* and therefore these topics will be addressed in the Project's forthcoming EIR. The analysis will include quantification of Project-related water, wastewater and solid waste impacts.

If lo	cated in or near state responsibility areas or lands classified as very high fire hazard severity zones, would the	Potentially Significant Impact	Less than Significant With Mitigation	Less than Significant Impact	No Impact
	project:		Incorporation		
a.	Substantially impair an adopted emergency response plan or emergency evacuation plan?				
b.	Due to slope, prevailing winds, and other factors, exacerbate wildfire risks, and thereby expose project occupants to, pollutant concentrations from a wildfire or the uncontrolled spread of a wildfire?				
C.	Require the installation or maintenance of associated infrastructure (such as roads, fuel breaks, emergency water sources, power lines or other utilities) that may exacerbate fire risk or that may result in temporary or ongoing impacts to the environment?				
d.	Expose people or structures to significant risks, including downslope or downstream flooding or landslides, as a result of runoff, post-fire slope instability, or drainage changes?			\boxtimes	

AFFECTED ENVIRONMENT

Although the City of Fresno is proximate to high and very high fire hazard designated areas, the City itself is largely categorized as little or no threat or moderate fire hazard, which is largely attributed to

paved areas.¹⁴ Some small areas along the San Joaquin River Bluff in the northern portion of the City of Fresno are prone to wildfire due to the relatively steep terrain and vegetation and are classified as having a high fire hazard. The City does have an adopted Emergency Operations Plan (EOP); however, the EOP does not designate evacuation routes, which may not be necessary since Fresno does not face any expected natural hazards from likely sources or locations.¹⁵

The proposed Project site's elevation is approximately 290 feet above sea level in an area of intense agricultural and urban development. The Project site is located on irrigated land adjacent to educational facilities, rural residential housing and scattered commercial properties.

RESPONSES

a. Substantially impair an adopted emergency response plan or emergency evacuation plan?

Less Than Significant Impact. To receive building permits, the proposed Project would be required to be in compliance with the adopted emergency response plan. As such, any wildfire risk to the Project structures or people would be *less than significant*.

Mitigation Measures: None are required.

- b. <u>Due to slope, prevailing winds, and other factors, exacerbate wildfire risks, and thereby expose project occupants to, pollutant concentrations from a wildfire or the uncontrolled spread of a wildfire?</u>
- c. Require the installation or maintenance of associated infrastructure (such as roads, fuel breaks, emergency water sources, power lines or other utilities) that may exacerbate fire risk or that may result in temporary or ongoing impacts to the environment?
- d. Expose people or structures to significant risks, including downslope or downstream flooding or landslides, as a result of runoff, post-fire slope instability, or drainage changes?

Less Than Significant Impact. The Project site is located on irrigated land that is adjacent to roadways, agricultural lands, educational facilities, rural residential housing and scattered commercial properties. The area is highly developed nature of the area, the lack of slopes and lack of conditions increase wildfire risk, the impact is determined to be *less than significant*.

¹⁴City of Fresno. General Plan and Development Code Update. Master Environmental Impact Report. Page 5.13-4. https://www.fresno.gov/darm/wp-content/uploads/sites/10/2016/11/Sec-05-13-Public-Services-Fresno-MEIR.pdf. Accessed March 2019.

¹⁵ City of Fresno General Plan. December 2014. Page 9-36. https://www.fresno.gov/darm/wp-content/uploads/sites/10/2016/11/GP9NoiseandSafety.pdf. Accessed March 2019

Chapter Four

Project Specific Mitigation Measures

MEIR Mitigation Measures

Project Specific Mitigation Measure Monitoring Checklist

This Project Specific Mitigation Monitoring Checklist has been formulated based upon the findings of the Initial Study for the Parc West Development Project. These Project Specific Mitigation Measures are in addition to the applicable mitigation measures from the City of Fresno MEIR.

Mitigation Measure	Party responsible for Implementing Mitigation	Timing	Party responsibl e for Monitoring	Verification (name/ date)
Agriculture				
 Mitigation Measure AG - 1 In order to reduce potential conflicts between urban and agricultural uses, the following measures shall be implemented: Potential residents shall be notified about possible exposure to agricultural chemicals at the time of purchase / lease of property within the development. A Right-to-Farm Covenant shall be recorded on each tract map or be made a condition of each tract map to protect continued agricultural practices in the area. Potential residents shall be informed of the Right-to-Farm Covenant at the time of purchase / lease of property within the 	Project Applicant	Prior to occupancy	City of Fresno	
development. Biology				
 Mitigation Measure BIO-1: Protection of burrowing owls. Pre-construction surveys should be conducted to determine the presence of nesting birds if ground clearing or construction activities will be initiated during the breeding season (February 15 through September 15). The portion of the project site on which construction is to take place and potential nesting areas within 500 feet of the proposed construction area should be surveyed 14 to 30 days prior to the initiation of construction. Surveys should be performed by a qualified biologist or ornithologist to verify the presence or absence of nesting birds. Construction should not occur within a 500 foot buffer surrounding active nests of raptors or a 250 foot buffer surrounding active nests of migratory birds. If construction within these buffer areas is required or if nests must be removed to allow continuation of construction, then approval and specific removal 	Project Applicant	Prior to ground disturbing activities	City of Fresno	

	Mitigation Measure	Party responsible for Implementing Mitigation	Timing	Party responsibl e for Monitoring	Verification (name/ date)
	methodologies should be obtained from CDFW.				
2.	If during pre-construction nest surveys, burrowing owls are found to be present, the following measures will be implemented:				
	a. Compensation for the loss of burrowing owl habitat will be negotiated with the responsible wildlife agencies. Appropriate mitigation may include participation in an approved mitigation bank, establishing a conservation easement, or other means acceptable to the responsible agency.				
	b. Exclusion areas will be established around occupied burrows in which no construction activities would occur. During the non-breeding season (September 1 through January 31), the exclusion area would extend 160 feet around any occupied burrows. During the breeding season of burrowing owls (February 1 through August 31), exclusion areas of 250 feet surrounding occupied burrows would be installed.				
	c. If construction must occur within these buffer areas, passive relocation of burrowing owls may be implemented as an alternative, but only during the non-breeding season and only with the concurrence of the CDFW. Passive relocation of burrowing owls would be implemented by a qualified biologist using accepted techniques. Burrows from which owls had been relocated would be excavated using hand tools and under direct supervision of a qualified biologist.				
	d. Compensation for the loss of burrowing owl burrows removed during construction will be negotiated with the responsible wildlife agency. This may require that replacement burrows be constructed on compensation lands.				
Mi	igation Measure BIO-2: Protection of Swainson's hawks and other				

	Mitiga	ition Measure		Party responsible for Implementing Mitigation	Timing	Party responsibl e for Monitoring	Verification (name/ date)
raptors (inc California ho	•	arrier) and migratory b	oirds (including				
presence be inition Septemble potential to 30 do performe nesting be surround active no is require construct	e of nesting birds if groated during the broper 15). Potential rall nesting areas within ays prior to the initiated by a qualified biological. Construction shing active nests of rests of migratory birds ed or if nests mustation, then approval	uld be conducted to bund clearing or construct reeding season (Februarinesting areas on the passing areas of the p	tion activities will ary 15 through project site and displayed 14 received 14 received 14 received 15 received 15				
	et of construction act	r Swainson's hawk nesting ivities should be inspecte					
surveys s		ests are found during the dat the following intens struction:					
truction start	Survey period	Number of surveys	Timing				
uary to 20 h	1 January to 20 March	1	All day				
arch to 24 h	1 January to 20 March	1	All day				

	Mitigatio	on Measure		Party responsible for Implementing Mitigation	Timing	Party responsibl e for Monitoring	Verification (name/ date)
	21 March to 24	Up to 3	Sunrise to 10 a	m			
	March		and 4 pm to su	unset			
24 March to 5 April	1 January to 20 March	1	All day				
	21 March to 5 April	3	Sunrise to 10 a	m			
	•		and 4 pm to su				
6 April to 9 April	21 March to 5 April	3	Sunrise to 10 a	m			
			and 4 pm to su				
	6 April to 9 April	Up to 3	Sunrise to 10 a	m			
	•	·	and 4 pm to su	unset			
	1 January to 20 March	1 (if all 3 surveys are performed between 6 and 9 April, then this survey need not be conducted)	All day				
10 April to 30 July	21 March to 5 April	3	Sunrise to 10 a and 4 pm to su				
	6 April to 20 April	3	Sunrise to 12 p and 4:30 pm to sunset				
31 July to 15	6 to 20 April	3	Sunrise to 12 p and 4:30 pm to				

	Mitigation	Measure		Party responsible for Implementing Mitigation	Timing	Party responsibl e for Monitoring	Verification (name/ date)
eptemb	per		sunset				
	10 to 30 July	3	Sunrise to 12 p	m			
			and 4 pm to su	ınset			
4.	If Swainson's hawks are detected 2,640 feet of the construction a within this zone until after young Susually occurs by early June). The qualified biologist to determine flee Report Regarding Mitigation for International Central Valley of California (CDFG is not mandatory for this site beconcurrences within 10 miles of the hawks are found within the project considered foraging habitat and would be required by CDFW at a 1.0 acre adversely affected). If the the site, then compensation for for 1:1.	rea, construction wainson's hawks he nest should be diging date. Acompacts to Swain 1994), mitigation cause there are project site. However, area, the project of 0.75 to 1 area active nest the project area active nest the project of the project of the project of the project of the project area, the project area active nest the project of the project	n should not occur is have fledged (this be monitored by a scording to the Staff ison's Hawks in the for foraging habitat no known CNDDB wever, if Swainson's oject site could be for foraging habitat (0.75 acre for every sts within one mile of				
5.	If northern harriers or other rapto 250 feet of the construction area, until after young have fledged. determined by a qualified biol delayed within this zone, the alternative protection measures followed.	construction sho The date of f ogist. If constr CDFW should b	ould be postponed fledging should be ruction cannot be be consulted and				
6.	If other nesting birds (particularl MBTA) are found actively nesting area, construction should be p	within 250 feet	of the construction				

Mitigation Measure	Party responsible for Implementing Mitigation	Timing	Party responsibl e for Monitoring	Verification (name/ date)
fledged. The date of fledging should be determined by a qualified biologist. If construction cannot be delayed within this zone, the CDFW and/or the USFWS should be consulted and alternative protection measures required by the CDFW and/or the USFWS should be followed.	Ī			
Mitigation Measure BIO-3: To protect San Joaquin kit foxes and American badgers, the developer shall follow the Standardized Recommendations for Protection of the San Joaquin Kit Fox Prior to or During Ground Disturbance (USFWS 1999). The measures that are listed below have been excerpted from those guidelines and would protect San Joaquin kit foxes and American badgers from direct mortality and from destruction of active dens and natal or pupping dens.				
1. Pre-construction surveys should be conducted no less than 14 days and no more than 30 days prior to the beginning of ground disturbance and/or construction activities, or any project activity likely to impact the San Joaquin kit fox or American badger. Exclusion zones should be placed around dens in accordance with USFWS Recommendations using the following:				
50 foot radius				
Den (Occupied and Contact U.S. Fish and Wildlife Service for guidance 50 foot radius				
If dens must be removed, they should be appropriately monitored and excavated by a trained wildlife biologist. Replacement dens would be required. Destruction of natal dens and other "known" kit fox dens should not occur until authorized by USFWS.				
2. Project-related vehicles should observe a 20-mph speed limit in all				

	Mitigation Measure	Party responsible for Implementing Mitigation	Timing	Party responsibl e for Monitoring	Verification (name/ date)
	project areas, except on county roads and State and Federal highways; this is particularly important at night when kit foxes and American badgers are most active. Nighttime construction should be avoided, unless the construction area is appropriately fenced to exclude kit foxes and American badgers. The area within any such fence should be determined to be uninhabited by San Joaquin Kit foxes and American badgers prior to initiation of construction. Offroad traffic outside of designated project areas should be prohibited.				
3.	To prevent inadvertent entrapment of kit foxes, American badgers, or other animals during the construction phase of the project, all excavated, steep-walled holes or trenches more than 2 feet deep should be covered at the close of each working day by plywood or similar materials, or provided with one or more escape ramps constructed of earth fill or wooden planks. Before such holes or trenches are filled, they should be thoroughly inspected for trapped animals.				
4.	Kit foxes are attracted to den-like structures such as pipes and may enter stored pipe, becoming trapped or injured. All construction pipes, culverts, or similar structures with a diameter of 4-inches or greater that are stored at a construction site for one or more overnight periods should be thoroughly inspected for kit foxes before the pipe is subsequently buried, capped, or otherwise used or moved in anyway. If a kit fox is discovered inside a pipe, that section of pipe should not be moved until the USFWS has been consulted. If necessary, and under the direct supervision of the biologist, the pipe may be moved once to remove it from the path of construction activity, until the fox has escaped.				
5.	All food-related trash items such as wrappers, cans, bottles, and food scraps should be disposed of in closed containers and				

	Mitigation Measure	Party responsible for Implementing Mitigation	Timing	Party responsibl e for Monitoring	Verification (name/ date)
	removed at least once a week from a construction or Project Site.				
6.	No firearms should be allowed on the Project Site during the construction phase.				
7.	To prevent harassment, mortality of kit foxes or destruction of dens by dogs or cats, no pets should be permitted on the Project Site.				
8.	Use of rodenticides and herbicides in project areas should be restricted. This is necessary to prevent primary or secondary poisoning of kit foxes and the depletion of prey populations on which they depend. All uses of such compounds should observe label and other restrictions mandated by the U.S. Environmental Protection Agency, California Department of Food and Agriculture, and other State and Federal legislation, as well as additional project-related restriction deemed necessary by the Service. If rodent control must be conducted, zinc phosphide should be used because of a proven lower risk to kit fox.				
9.	A representative shall be appointed by the project proponent who will be the contact source for any employee or contractor who might inadvertently kill or injure a kit fox or who finds a dead, injured, or entrapped kit fox. The representative will be identified during the employee education program and their name and telephone number shall be provided to the Service.				
10.	An employee education program should be conducted for any project that has anticipated impacts to kit fox or other endangered species. The program should consist of a brief presentation by persons knowledgeable in kit fox biology and legislative protection to explain endangered species concerns to contractors, their employees, and military and/or agency personnel involved in the project. The program should include the following: A description of				

	Mitigation Measure	Party responsible for Implementing Mitigation	Timing	Party responsibl e for Monitoring	Verification (name/ date)
	the San Joaquin kit fox and its habitat needs; a report of the occurrence of kit fox in the project area; an explanation of the status of the species and its protection under the Endangered Species Act; and a list of measures being taken to reduce impacts to the species during project construction and implementation. A fact sheet conveying this information should be prepared for distribution to the previously referenced people and anyone else who may enter the project site.				
11.	Upon completion of the project, all areas subject to temporary ground disturbances, including storage and staging areas, temporary roads, pipeline corridors, etc. should be re-contoured if necessary, and revegetated to promote restoration of the area to pre-project conditions. An area subject to "temporary" disturbance means any area that is disturbed during the project, but after project completion will not be subject to further disturbance and has the potential to be revegetated. Appropriate methods and plant species used to revegetate such areas should be determined on a site-specific basis in consultation with the Service, California Department of Fish and Wildlife (CDFW), and revegetation experts.				
12.	In the case of trapped animals, escape ramps or structures should be installed immediately to allow the animal(s) to escape, or the Service should be contacted for guidance.				
13.	Any contractor, employee, or military or agency personnel who are responsible for inadvertently killing or injuring a San Joaquin kit fox shall immediately report the incident to their representative. This representative shall contact the CDFW immediately in the case of a dead, injured, or entrapped kit fox. The CDFW contact for immediate assistance is State Dispatch at (916) 445-0045. They will contact the local warden or Mr. Paul Hoffman, the wildlife biologist,				

Mitigation Measure	Party responsible for Implementing Mitigation	Timing	Party responsibl e for Monitoring	Verification (name/ date)
at (530) 934-9309. The Service should be contacted at the numbers below.				
14. The Sacramento Fish and Wildlife Office and CDFW shall be notified in writing within three working days of the accidental death or injury to a San Joaquin kit fox during project related activities. Notification must include the date, time, and location of the incident or of the finding of a dead or injured animal and any other pertinent information. The Service contact is the Chief of the Division of Endangered Species, at the addresses and telephone numbers below. The CDFW contact is Mr. Paul Hoffman at 1701 Nimbus Road, Suite A, Rancho Cordova, California 95670, (530) 934-9309.				
15. New sightings of kit foxes shall be reported to the California Natural Diversity Database (CNDDB). A copy of the reporting form and a topographic map clearly marked with the location of where the kit fox was observed should also be provided to the Service at the address below.				
Any project-related information required by the Service or questions concerning the above conditions or their implementation may be directed in writing to the U.S. Fish and Wildlife Service at:				
Endangered Species Division 2800 Cottage Way, Suite W2605 Sacramento, California 95825-1846 (916) 414-66200 or (916) 414-6600				
Geology / Soils				
Mitigation Measure GEO – 1 The project proponent shall retain a	Project	Prior to	City of	

Mitigation Measure	Party responsible for Implementing Mitigation	Timing	Party responsibl e for Monitoring	Verification (name/ date)
registered geotechnical engineer to prepare a design level geotechnical analysis prior to the issuance of any grading and/or puilding permit. The design-level analysis shall address site preparation measures and foundation design requirements of the project. The design-level analysis shall be prepared to the satisfaction of the City of Fresno. Final design-level project plans shall be designed in accordance with the approved geotechnical analysis, this shall include certification of engineered fills and subgrade preparation through monitoring of earthwork and compaction testing by a geotechnical engineer during construction.	Applicant	issuance of grading permits	Fresno	
Altigation Measure GEO – 2 In order to reduce on-site erosion due to project construction and operation, an erosion control plan and Storm Water Pollution Prevention Plan (SWPPP) shall be prepared or the site preparation, construction, and post-construction periods by a registered civil engineer or certified professional. The erosion control plan shall incorporate best management practices consistent with the requirements of the National Pollution Discharge Elimination ystem (NPDES). The erosion component of the plan must at least neet the requirements of the SWPPP required by the California State Vater Resources Control Board. If earth disturbing activities are proposed between October 15 and April 15, these activities shall be mitted to the extent feasible to minimize potential erosion related in consultation with the City of Fresno. Prior to the issuance of any permit, the project proponent shall submit detailed plans to the atisfaction of the City of Fresno. The components of the erosion control plan and SWPPP shall be monitored for effectiveness by City of Fresno. Erosion control measures may include, but not be limited to, the following:	Project Applicant	Prior to issuance of grading or building permit	City of Fresno	

Mitigation Measure	Party responsible for Implementing Mitigation	Timing	Party responsibl e for Monitoring	Verification (name/ date)
construction; b. Confine all vehicular traffic associated with construction to the right-of-way of designated access roads; c. Adhere to construction schedules designed to avoid periods of heavy precipitation or high winds; d. Ensure that all exposed soil is provided with temporary drainage and soil protection when construction activity is shut down during the winter periods; and e. Inform construction personnel prior to construction and periodically during construction activities of environmental concerns, pertinent laws and regulations, and elements of the proposed erosion control measures.				
Hazards / Hazardous Materials				
Mitigation Measure HAZ-1: Prior to issuance of grading permits, the project applicant shall retain a qualified consultant to perform testing of the project site soils, in particular those soils on the site that were subject to pesticide use, soils in the vicinity of the diesel fuel storage tank and soils adjacent to the former railroad alignment, in accordance with the California Department of Toxic Substances (DTSC) "Interim Guidance for Sampling Agricultural Properties". The Guidance document provides recommendations for the number of soil samples and methodology based on project size in acres. Soils shall be laboratory tested for organochlorine pesticides and arsenic in accordance with DTSC guidelines. If the testing yields concentrations in excess of acceptable limits for residential and commercial development, the project applicant shall retain a qualified contractor to perform soil remediation in accordance with DTSC guidelines. The soil remediation activities shall be completed prior to grading activities. The applicant shall submit documentation to the City of Fresno demonstrating that soil testing was performed and any necessary remediation was completed as part of the grading permit application.	Project Applicant	Prior to issuance of building permit	City of Fresno	

Mitigation Measure HAZ-2: Irrigation wells that may be dispersed throughout the project site, and any potential onsite domestic wells and septic systems shall be properly abandoned or destroyed in compliance with applicable regulations of the Fresno County Department of Public Health governing water wells and septic systems. Consultation shall occur with the Department of Public Health regarding well and septic system abandonment and inspections. Documentation of wells and septic systems being abandoned or destroyed shall be submitted to the City of Fresno Planning Department prior to construction of proposed uses. If irrigation wells and septic systems are found during construction activities; those activities shall cease until consultation with the County Department of Public Health has occurred to review proper abandonment of those systems. Mitigation Measure HAZ-3: The applicant shall consult with PG&E to determine the location of electric power lines and high-pressure gas transmission lines within the project boundaries. The locations/depths shall be delineated on all grading/development plans. Development plans shall provide for unrestricted utility access and prevent easement encroachments that might impair the safe and reliable maintenance and operation of PG&E facilities. Grading/development plans shall indicate which types of equipment and wheel load limits will be acceptable for work over the gas line. P6&E shall be afforded the opportunity to consult with the developer on project plans.	Mitigation Measure	Party responsible for Implementing Mitigation	Timing	Party responsibl e for Monitoring	Verification (name/ date)
determine the location of electric power lines and high-pressure gas transmission lines within the project boundaries. The locations/depths shall be delineated on all grading/development plans. Development plans shall provide for unrestricted utility access and prevent easement encroachments that might impair the safe and reliable maintenance and operation of PG&E facilities. Grading/development plans shall indicate which types of equipment and wheel load limits will be acceptable for work over the gas line. PG&E shall be afforded the	throughout the project site, and any potential onsite domestic wells and septic systems shall be properly abandoned or destroyed in compliance with applicable regulations of the Fresno County Department of Public Health governing water wells and septic systems. Consultation shall occur with the Department of Public Health regarding well and septic system abandonment and inspections. Documentation of wells and septic systems being abandoned or destroyed shall be submitted to the City of Fresno Planning Department prior to construction of proposed uses. If irrigation wells and septic systems are found during construction activities; those activities shall cease until consultation with the County Department of Public Health has occurred to review proper	,	issuance of building	,	
	determine the location of electric power lines and high-pressure gas transmission lines within the project boundaries. The locations/depths shall be delineated on all grading/development plans. Development plans shall provide for unrestricted utility access and prevent easement encroachments that might impair the safe and reliable maintenance and operation of PG&E facilities. Grading/development plans shall indicate which types of equipment and wheel load limits will be acceptable for work over the gas line. PG&E shall be afforded the		issuance of building	· '	

MEIR Mitigation Measure Monitoring Checklist for the Parc West Development Project November 2019

INCORPORATING MEASURES FROM THE MASTER ENVIRONMENTAL IMPACT REPORT (MEIR) CERTIFIED FOR THE CITY OF FRESNO GENERAL PLAN UPDATE (SCH No. 2012111015)

This mitigation measure monitoring and reporting checklist was prepared pursuant to California Environmental Quality Act (CEQA) Guidelines Section 15097 and Section 21081.6 of the Public Resources Code (PRC). It was certified as part of the Fresno City Council's approval of the MEIR for the Fresno General Plan update (Fresno City Council Resolution 2014-225, adopted December 18, 2014).

Letter designations to the right of each MEIR mitigation measure listed in this Exhibit note how the mitigation measure relates to the environmental assessment of the above-listed project, according to the key found at right and at the bottoms of the following pages:

- A Incorporated into Project
- **B** Mitigated
- **C** Mitigation in Progress
- D Responsible Agency Contacted
- E Part of City-wide Program
- F Not Applicable

The timing of implementing each mitigation measure is identified in in the checklist, as well as identifies the entity responsible for verifying that the mitigation measures applied to a project are performed. Project applicants are responsible for providing evidence that mitigation measures are implemented. As lead agency, the City of Fresno is responsible for verifying that mitigation is performed/completed.

MITIGATION MEASURE	WHEN IMPLEMENTED	COMPLIANCE VERIFIED BY	Α	В	С	D	Е	F
Aesthetics:								
AES-1. Lighting systems for street and parking areas shall include shields to direct light to the roadway surfaces and parking areas. Vertical shields on the light fixtures shall also be used to direct light away from adjacent light sensitive land uses such as residences. Verification comments:	Prior to issuance of building permits	Public Works Department (PW) and Development & Resource Management Dept. (DARM)	X				X	

Aesthetics (continued):

MITIGATION MEASURE	WHEN IMPLEMENTED	COMPLIANCE VERIFIED BY	Α	В	С	D	E	F
AES-2: Lighting systems for public facilities such as active play areas shall provide adequate illumination for the activity; however, low intensity light fixtures and shields shall be used to minimize spillover light onto adjacent properties. Verification comments:	Prior to issuance of building permits	DARM	X					X
AES-3: Lighting systems for non-residential uses, not including public facilities, shall provide shields on the light fixtures and orient the lighting system away from adjacent properties. Low intensity light fixtures shall also be used if excessive spillover light onto adjacent properties will occur. Verification comments:	Prior to issuance of building permits	DARM	X					X
AES-4: Lighting systems for freestanding signs shall not exceed 100 foot Lamberts (FT-L) when adjacent to streets which have an average light intensity of less than 2.0 horizontal footcandles and shall not exceed 500 FT-L when adjacent to streets which have an average light intensity of 2.0 horizontal footcandles or greater. Verification comments:	Prior to issuance of building permits	DARM						X

B - Mitigated

C - Mitigation in Process

D - Responsible Agency Contacted

E - Part of City-Wide Program

MITIGATION MEASURE	WHEN IMPLEMENTED	COMPLIANCE VERIFIED BY	Α	В	С	D	Ε	F
Aesthetics (continued):								
AES-5: Materials used on building facades shall be non-reflective. Verification comments:	Prior to development project approval	DARM	X					X
Air Quality:								
AIR-1: Projects that include five or more heavy-duty truck deliveries per day with sensitive receptors located within 300 feet of the truck loading area shall provide a screening analysis to determine if the project has the potential to exceed criteria pollutant concentration based standards and thresholds for NO2 and PM2.5. If projects exceed screening criteria, refined dispersion modeling and health risk assessment shall be accomplished and if needed, mitigation measures to reduce impacts shall be included in the project to reduce the impacts to the extent feasible. Mitigation measures include but are not limited to:	Prior to development project approval	DARM						X
 Locate loading docks and truck access routes as far from sensitive receptors as reasonably possible considering site design limitations to comply with other City design standards. 								
 Post signs requiring drivers to limit idling to 5 minutes or less. Verification comments: 								

B - Mitigated

C - Mitigation in Process

D - Responsible Agency Contacted

E - Part of City-Wide Program

MITIGATION MEASURE	WHEN IMPLEMENTED	COMPLIANCE VERIFIED BY	Α	В	С	D	Е	F
Air Quality (continued):								
AIR-2: Projects that result in an increased cancer risk of 10 in a million or exceed criteria pollutant ambient air quality standards shall implement site-specific measures that reduce toxic air contaminant (TAC) exposure to reduce excess cancer risk to less than 10 in a million. Possible control measures include but are not limited to:	Prior to development project approval	DARM						X
 Locate loading docks and truck access routes as far from sensitive receptors as reasonably possible considering site design limitations to comply with other City design standards. 								
Post signs requiring drivers to limit idling to 5 minutes or less								
Construct block walls to reduce the flow of emissions toward sensitive receptors								
Install a vegetative barrier downwind from the TAC source that can absorb a portion of the diesel PM emissions								
 For projects proposing to locate a new building containing sensitive receptors near existing sources of TAC emissions, install HEPA filters in HVAC systems to reduce TAC emission levels exceeding risk thresholds. 								
 Install heating and cooling services at truck stops to eliminate the need for idling during overnight stops to run onboard systems. 								
(continued on next page)								

B - Mitigated

C - Mitigation in Process

D - Responsible Agency Contacted

E - Part of City-Wide Program

MITIGATION MEASURE	WHEN IMPLEMENTED	COMPLIANCE VERIFIED BY	Α	В	С	D	E	F
Air Quality (continued):								
 AIR-2 (continued from previous page) For large distribution centers where the owner controls the vehicle fleet, provide facilities to support alternative fueled trucks powered by fuels such as natural gas or bio-diesel Utilize electric powered material handling equipment where feasible for the weight and volume of material to be moved. Verification comments: 	[see previous page]	[see previous page]						
AIR-3: Require developers proposing projects on ARB's list of projects in its Air Quality and Land Use Handbook (Handbook) warranting special consideration to prepare a cumulative health risk assessment when sensitive receptors are located within the distance screening criteria of the facility as listed in the ARB Handbook. Verification comments:	Prior to development project approval	DARM						X

MITIGATION MEASURE	WHEN IMPLEMENTED	COMPLIANCE VERIFIED BY	Α	В	С	D	Е	F
Air Quality (continued):								
AIR-4: Require developers of projects containing sensitive receptors to provide a cumulative health risk assessment at project locations exceeding ARB Land Use Handbook distance screening criteria or newer criteria that may be developed by the San Joaquin Valley Air Pollution Control District (SJVAPCD). Verification comments:	Prior to development project approval	DARM						X
AIR-5: Require developers of projects with the potential to generate significant odor impacts as determined through review of SJVAPCD odor complaint history for similar facilities and consultation with the SJVAPCD to prepare an odor impact assessment and to implement odor control measures recommended by the SJVAPCD or the City to the extent needed to reduce the impact to less than significant. Verification comments:	Prior to development project approval	DARM						X

C - Mitigation in ProcessD - Responsible Agency Contacted

E - Part of City-Wide Program

F - Not Applicable

MITIGATION MEASURE	WHEN IMPLEMENTED	COMPLIANCE VERIFIED BY	Α	В	С	D	Ε	F
Biological Resources:								
BIO-1: Construction of a proposed project should avoid, where possible, vegetation communities that provide suitable habitat for a special-status species known to occur within the Planning Area. If construction within potentially suitable habitat must occur, the presence/absence of any special-status plant or wildlife species must be determined prior to construction, to determine if the habitat supports any special-status species. If special-status species are determined to occupy any portion of a project site, avoidance and minimization measures shall be incorporated into the construction phase of a project to avoid direct or incidental take of a listed species to the greatest extent feasible. Verification comments:	Prior to development project approval	DARM					X	
BIO-2: Direct or incidental take of any state or federally listed species should be avoided to the greatest extent feasible. If construction of a proposed project will result in the direct or incidental take of a listed species, consultation with the resources agencies and/or additional permitting may be required. Agency consultation through the California Department of Fish and Wildlife (CDFW) 2081 and U.S. Fish and Wildlife Service (USFWS) Section 7 or Section 10 permitting processes must take place prior to any action that (continued on next page)	Prior to development project approval	DARM					X	

B - Mitigated

C - Mitigation in Process

D - Responsible Agency Contacted

E - Part of City-Wide Program

MITIGATION MEASURE	WHEN IMPLEMENTED	COMPLIANCE VERIFIED BY	Α	В	С	D	Ε	F
Biological Resources (continued):								
BIO-2 (continued from previous page) may result in the direct or incidental take of a listed species. Specific mitigation measures for direct or incidental impacts to a listed species will be determined on a case-by-case basis through agency consultation.	[see previous page]	[see previous page]						
Verification comments:								
BIO-3: Development within the Planning Area should avoid, where possible, special-status natural communities and vegetation communities that provide suitable habitat for special-status species. If a proposed project will result in the loss of a special-status natural community or suitable habitat for special-status species, compensatory habitat-based mitigation is required under CEQA and the California Endangered Species Act (CESA). Mitigation will consist of preserving on-site habitat, restoring similar habitat or purchasing off-site credits from an approved mitigation bank. Compensatory mitigation will be determined through consultation with the City and/or resource agencies. An appropriate mitigation strategy and ratio will be agreed upon by the developer and lead agency to reduce project impacts to special-status natural communities to a less than significant (continued on next page)	Prior to development project approval	DARM					X	

B - Mitigated

C - Mitigation in ProcessD - Responsible Agency Contacted

E - Part of City-Wide Program

MITIGATION MEASURE	WHEN IMPLEMENTED	COMPLIANCE VERIFIED BY	Α	В	С	D	Ε	F
Biological Resources (continued):								
BIO-3 (continued from previous page): level. Agreed-upon mitigation ratios will depend on the quality of the habitat and presence/absence of a special-status species. The specific mitigation for project level impacts will be determined on a case-by-case basis. Verification comments:	[see previous page]	[see previous page]						
BIO-4: Proposed projects within the Planning Area should avoid, if possible, construction within the general nesting season of February through August for avian species protected under Fish and Game Code 3500 and the Migratory Bird Treaty Act (MBTA), if it is determined that suitable nesting habitat occurs on a project site. If construction cannot avoid the nesting season, a pre-construction clearance survey must be conducted to determine if any nesting birds or nesting activity is observed on or within 500-feet of a project site. If an active nest is observed during the survey, a biological monitor must be on site to ensure that no proposed project activities would impact the active nest. A suitable buffer will be established around the active nest until the nestlings have fledged and the nest is no longer active. Project activities (continued on next page)	Prior to development project approval and during construction activities	DARM	X				x	

B - Mitigated

C - Mitigation in ProcessD - Responsible Agency Contacted

E - Part of City-Wide Program **F** - Not Applicable

MITIGATION MEASURE	WHEN IMPLEMENTED	COMPLIANCE VERIFIED BY	Α	В	С	D	E	F
Biological Resources (continued):								
BIO-4 (continued from previous page): may continue in the vicinity of the nest only at the discretion of the biological monitor. Verification comments:	[see previous page]	[see previous page]						
BIO-5: If a proposed project will result in the removal or impact to any riparian habitat and/or a special-status natural community with potential to occur in the Planning Area, compensatory habitat-based mitigation shall be required to reduce project impacts. Compensatory mitigation must involve the preservation or restoration or the purchase of off-site mitigation credits for impacts to riparian habitat and/or a special-status natural community. Mitigation must be conducted in-kind or within an approved mitigation bank in the region. The specific mitigation ratio for habitat-based mitigation will be determined through consultation with the appropriate agency (<i>i.e.</i> , CDFW or USFWS) on a case-bycase basis. Verification comments:	Prior to development project approval	DARM						X

B - Mitigated

C - Mitigation in ProcessD - Responsible Agency Contacted

E - Part of City-Wide Program

MITIGATION MEASURE	WHEN IMPLEMENTED	COMPLIANCE VERIFIED BY	Α	В	С	D	Е	H
Biological Resources (continued):								
BIO-6: Project impacts that occur to riparian habitat may also result in significant impacts to streambeds or waterways protected under Section 1600 of Fish and Wildlife Code and Section 404 of the CWA. CDFW and/or USACE consultation, determination of mitigation strategy, and regulatory permitting to reduce impacts, as required for projects that remove riparian habitat and/or alter a streambed or waterway, shall be implemented. Verification comments:	Prior to development project approval	DARM						X
BIO-7: Project-related impacts to riparian habitat or a special-status natural community may result in direct or incidental impacts to special-status species associated with riparian or wetland habitats. Project impacts to special-status species associated with riparian habitat shall be mitigated through agency consultation, development of a mitigation strategy, and/or issuing incidental take permits for the specific special-status species, as determined by the CDFW and/or USFWS. Verification comments:	Prior to development project approval	DARM						X

B - Mitigated

C - Mitigation in Process

D - Responsible Agency Contacted

E - Part of City-Wide Program

MITIGATION MEASURE	WHEN IMPLEMENTED	COMPLIANCE VERIFIED BY	Α	В	С	D	E	F
Biological Resources (continued):								
BIO-8: If a proposed project will result in the significant alteration or fill of a federally protected wetland, a formal wetland delineation conducted according to U.S. Army Corps of Engineers (USACE) accepted methodology is required for each project to determine the extent of wetlands on a project site. The delineation shall be used to determine if federal permitting and mitigation strategy are required to reduce project impacts. Acquisition of permits from USACE for the fill of wetlands and USACE approval of a wetland mitigation plan would ensure a "no net loss" of wetland habitat within the Planning Area. Appropriate wetland mitigation/creation shall be implemented in a ratio according to the size of the impacted wetland. Verification comments:	Prior to development project approval	DARM						X
Vermoution dominionts.								
BIO-9: In addition to regulatory agency permitting, Best Management Practices (BMPs) identified from a list provided by the USACE shall be incorporated into the design and construction phase of the project to ensure that no pollutants or siltation drain into a federally protected wetland. Project design features such as fencing, appropriate drainage and (continued on next page)	Prior to development project approval; but for long-term operational BMPs, prior to issuance of occupancy	DARM						X

B - Mitigated

C - Mitigation in ProcessD - Responsible Agency Contacted

E - Part of City-Wide Program

MITIGATION MEASURE	WHEN IMPLEMENTED	COMPLIANCE VERIFIED BY	Α	В	С	D	Е	F
Biological Resources (continued):								
BIO-9 (continued from previous page):	[see previous	[see previous						
incorporating detention basins shall assist in ensuring project- related impacts to wetland habitat are minimized to the greatest extent feasible.	page]	page]						
Verification comments:								
Cultural Resources:								
CUL-1: If previously unknown resources are encountered before or during grading activities, construction shall stop in the immediate vicinity of the find and a qualified historical resources specialist shall be consulted to determine whether the resource requires further study. The qualified historical resources specialist shall make recommendations to the City on the measures that shall be implemented to protect the discovered resources, including but not limited to excavation of the finds and evaluation of the finds in accordance with Section 15064.5 of the CEQA Guidelines and the City's Historic Preservation Ordinance.	Prior to commencement of, and during, construction activities	DARM	X				X	
If the resources are determined to be unique historical resources as defined under Section 15064.5 of the CEQA Guidelines, measures shall be identified by the monitor and								
(continued on next page)								

B - Mitigated

C - Mitigation in Process

D - Responsible Agency Contacted

E - Part of City-Wide Program

MITIGATION MEASURE	WHEN IMPLEMENTED	COMPLIANCE VERIFIED BY	Α	В	С	D	Е	Ŧ
Cultural Resources (continued):								
CUL-1 (continued from previous page)	[see previous	[see previous						
recommended to the Lead Agency. Appropriate measures for significant resources could include avoidance or capping, incorporation of the site in green space, parks, or open space, or data recovery excavations of the finds.	page]	page]						
No further grading shall occur in the area of the discovery until the Lead Agency approves the measures to protect these. Any historical artifacts recovered as a result of mitigation shall be provided to a City-approved institution or person who is capable of providing long-germ preservation to allow future scientific study.								
Verification comments:								
CUL-2: Subsequent to a preliminary City review of the project grading plans, if there is evidence that a project will include excavation or construction activities within previously undisturbed soils, a field survey and literature search for prehistoric archaeological resources shall be conducted. The following procedures shall be followed.	Prior to commencement of, and during, construction activities	DARM	X				X	
If prehistoric resources are not found during either the field survey or literature search, excavation and/or construction activities can commence. In the event that buried prehistoric								
(continued on next page)								

B - Mitigated

C - Mitigation in Process

D - Responsible Agency Contacted

E - Part of City-Wide Program

MITIGATION MEASURE	WHEN IMPLEMENTED	COMPLIANCE VERIFIED BY	Α	В	С	D	Е	F
Cultural Resources (continued):								
archaeological resources are discovered during excavation and/or construction activities, construction shall stop in the immediate vicinity of the find and a qualified archaeologist shall be consulted to determine whether the resource requires further study. The qualified archaeologist shall make recommendations to the City on the measures that shall be implemented to protect the discovered resources, including but not limited to excavation of the finds and evaluation of the finds in accordance with CEQA Guidelines Section 15064.5.	[see previous page]	[see previous page]						
If the resources are determined to be unique prehistoric archaeological resources as defined under Section 15064.5 of the CEQA Guidelines, mitigation measures shall be identified by the monitor and recommended to the Lead Agency. Appropriate measures for significant resources could include avoidance or capping, incorporation of the site in green space, parks, or open space, or data recovery excavations of the finds. No further grading shall occur in the area of the discovery until the Lead Agency approves the measures to protect these resources. Any prehistoric archaeological artifacts recovered as a result of mitigation shall be provided (continued on next page)								

B - Mitigated

C - Mitigation in Process

D - Responsible Agency Contacted

E - Part of City-Wide Program

F - Not Applicable

MITIGATION MEASURE	WHEN IMPLEMENTED	COMPLIANCE VERIFIED BY	Α	В	С	D	Ε	F
Cultural Resources (continued):								
CUL-2 (further continued from previous two pages)	[see Page 14]	[see Page 14]						
to a City-approved institution or person who is capable of providing long-term preservation to allow future scientific study.								
If prehistoric resources are found during the field survey or literature review, the resources shall be inventoried using appropriate State record forms and submit the forms to the Southern San Joaquin Valley Information Center. The resources shall be evaluated for significance. If the resources are found to be significant, measures shall be identified by the qualified archaeologist. Similar to above, appropriate mitigation measures for significant resources could include avoidance or capping, incorporation of the site in green space, parks, or open space, or data recovery excavations of the finds.								
In addition, appropriate mitigation for excavation and construction activities in the vicinity of the resources found during the field survey or literature review shall include an archaeological monitor. The monitoring period shall be determined by the qualified archaeologist. If additional prehistoric archaeological resources are found during								
(continued on next page)								

Cultural Resources (continued):

A - Incorporated into Project

B - Mitigated

C - Mitigation in ProcessD - Responsible Agency Contacted

E - Part of City-Wide Program

MITIGATION MEASURE	WHEN IMPLEMENTED	COMPLIANCE VERIFIED BY	Α	В	С	D	E	F
CUL-2 (further continued from previous three pages) excavation and/or construction activities, the procedure identified above for the discovery of unknown resources shall be followed. Verification comments:	[see Page 14]	[see Page 14]						
CUL-3: Subsequent to a preliminary City review of the project grading plans, if there is evidence that a project will include excavation or construction activities within previously undisturbed soils, a field survey and literature search for unique paleontological/geological resources shall be conducted. The following procedures shall be followed:	Prior to commencement of, and during, construction activities	DARM	X				X	
If unique paleontological/geological resources are not found during either the field survey or literature search, excavation and/or construction activities can commence. In the event that unique paleontological/geological resources are discovered during excavation and/or construction activities, construction shall stop in the immediate vicinity of the find and a qualified paleontologist shall be consulted to determine whether the resource requires further study. The qualified paleontologist shall make recommendations to the City on the measures that shall be implemented to protect the discovered (continued on next page)								

B - Mitigated

C - Mitigation in Process

D - Responsible Agency Contacted

E - Part of City-Wide Program

MITIGATION MEASURE	WHEN IMPLEMENTED	COMPLIANCE VERIFIED BY	Α	В	С	D	E	F
resources, including but not limited to, excavation of the finds and evaluation of the finds. If the resources are determined to be significant, mitigation measures shall be identified by the monitor and recommended to the Lead Agency. Appropriate mitigation measures for significant resources could include avoidance or capping, incorporation of the site in green space, parks, or open space, or data recovery excavations of the finds. No further grading shall occur in the area of the discovery until the Lead Agency approves the measures to protect these resources. Any paleontological/geological resources recovered as a result of mitigation shall be provided to a City-approved institution or person who is capable of providing long-term preservation to allow future scientific study. If unique paleontological/geological resources are found	[see previous page]	[see previous page]						
during the field survey or literature review, the resources shall be inventoried and evaluated for significance. If the resources are found to be significant, mitigation measures shall be identified by the qualified paleontologist. Similar to above, appropriate mitigation measures for significant resources could include avoidance or capping, incorporation of the site in green space, parks, or open space, or data recovery excavations of the finds. In addition, appropriate mitigation for excavation and construction activities in the vicinity of the (continued on next page)								

B - Mitigated

C - Mitigation in Process

D - Responsible Agency Contacted

E - Part of City-Wide Program

MITIGATION MEASURE	WHEN IMPLEMENTED	COMPLIANCE VERIFIED BY	Α	В	С	D	Ε	F
Cultural Resources (continued):								
CUL-3 (further continued from previous two pages)	[see Page 17]	[see Page 17]						
resources found during the field survey or literature review shall include a paleontological monitor. The monitoring period shall be determined by the qualified paleontologist. If additional paleontological/geological resources are found during excavation and/or construction activities, the procedure identified above for the discovery of unknown resources shall be followed.								
Verification comments:								
CUL-4: In the event that human remains are unearthed during excavation and grading activities of any future development project, all activity shall cease immediately. Pursuant to Health and Safety Code (HSC) Section 7050.5, no further disturbance shall occur until the County Coroner has made the necessary findings as to origin and disposition pursuant to PRC Section 5097.98(a). If the remains are determined to be of Native American descent, the coroner shall within 24 hours notify the Native American Heritage Commission (NAHC). The NAHC shall then contact the most (continued on next page)	Prior to commencement of, and during, construction activities	DARM	X				X	

B - Mitigated

C - Mitigation in ProcessD - Responsible Agency Contacted

E - Part of City-Wide Program **F** - Not Applicable

MITIGATION MEASURE	WHEN IMPLEMENTED	COMPLIANCE VERIFIED BY	Α	В	С	D	Ε	F
Cultural Resources (continued):								
CUL-4 (continued from previous page) likely descendent of the deceased Native American, who shall then serve as the consultant on how to proceed with the remains. Pursuant to PRC Section 5097.98(b), upon the discovery of	[see previous page]	[see previous page]						
Native American remains, the landowner shall ensure that the immediate vicinity, according to generally accepted cultural or archaeological standards or practices, where the Native American human remains are located is not damaged or disturbed by further development activity until the landowner has discussed and conferred with the most likely descendants regarding their recommendations, if applicable, taking into account the possibility of multiple human remains. The landowner shall discuss and confer with the descendants all reasonable options regarding the descendants' preferences for treatment.								
Verification comments:								

C - Mitigation in ProcessD - Responsible Agency Contacted

E - Part of City-Wide Program

F - Not Applicable

MITIGATION MEASURE	WHEN IMPLEMENTED	COMPLIANCE VERIFIED BY	Α	В	С	D	E	F
Hazards and Hazardous Materials								
HAZ-1: Re-designate the existing vacant land proposed for low density residential located northwest of the intersection of East Garland Avenue and North Dearing Avenue and located within Fresno Yosemite International Airport Zone 1-RPZ, to Open Space.	Prior to development approvals	DARM						X
Verification comments:								
HAZ-2: Limit the proposed low density residential (1 to 3 dwelling units per acre) located northwest of the airport, and located within Fresno Yosemite International Airport Zone 3-Inner Turning Area, to 2 dwelling units per acre or less.	Prior to development approvals	DARM						X
Verification comments:								
HAZ-3: Re-designate the current area within Fresno Yosemite International Airport Zone 5-Sideline located northeast of the airport to Public Facilities-Airport or Open Space. Verification comments:	Prior to development approvals	DARM						X

B - Mitigated

C - Mitigation in ProcessD - Responsible Agency Contacted

E - Part of City-Wide Program

MITIGATION MEASURE	WHEN IMPLEMENTED	COMPLIANCE VERIFIED BY	Α	В	С	D	Ε	F
Hazards and Hazardous Materials (continued):								
HAZ-4: Re-designate the current vacant lots at the northeast corner of Kearney Boulevard and South Thorne Avenue to Public Facilities-Airport or Open Space. Verification comments:	Prior to development approvals	DARM						X
HAZ-5: Prohibit residential uses within Safety Zone 1 northwest of the Hawes Avenue and South Thorne Avenue intersection. Verification comments:	Prior to development approvals	DARM						X
HAZ-6: Establish an alternative Emergency Operations Center in the event the current Emergency Operations Center is under redevelopment or blocked. Verification comments:	Prior to redevelopment of the current Emergency Operations Center	Fresno Fire Department and Mayor/ City Manager's Office						X

C - Mitigation in ProcessD - Responsible Agency Contacted

E - Part of City-Wide Program

F - Not Applicable

MITIGATION MEASURE	WHEN IMPLEMENTED	COMPLIANCE VERIFIED BY	Α	В	С	D	Е	F
Hydrology and Water Quality								
HYD-1: The City shall develop and implement water conservation measures to reduce the per capita water use to 215 gallons per capita per day. Verification comments:	Prior to water demand exceeding water supply	Department of Public Utilities (DPU)						X
HYD-2: The City shall continue to be an active participant in the Kings Water Authority and the implementation of the Kings Basin IRWMP. Verification comments:	Ongoing	DPU						X
 HYD-5.1: The City and partnering agencies shall implement the following measures to reduce the impacts on the capacity of existing or planned storm drainage Master Plan collection systems to less than significant. Implement the existing Storm Drainage Master Plan (SDMP) for collection systems in drainage areas where the amount of imperviousness is unaffected by the change in land uses. (continued on next page) 	Prior to exceedance of capacity of existing stormwater drainage facilities	Fresno Metropolitan Flood Control District (FMFCD), DARM, and PW						x

B - Mitigated

C - Mitigation in ProcessD - Responsible Agency Contacted

E - Part of City-Wide ProgramF - Not Applicable

MITIGATION MEASURE	WHEN IMPLEMENTED	COMPLIANCE VERIFIED BY	Α	В	С	D	Е	F
Hydrology and Water Quality (continued):								
 HYD-5.1 (continued from previous page) Update the SDMP in those drainage areas where the amount of imperviousness increased due to the change in land uses to determine the changes in the collection systems that would need to occur to provide adequate capacity for the stormwater runoff from the increased imperviousness. Implement the updated SDMP to provide stormwater collection systems that have sufficient capacity to convey the peak runoff rates from the areas of increased imperviousness. 	[see previous page]	[see previous page]						
Require developments that increase site imperviousness to install, operate, and maintain FMFCD approved on-site detention systems to reduce the peak runoff rates resulting from the increased imperviousness to the peak runoff rates that will not exceed the capacity of the existing stormwater collection systems. Verification comments:								

C - Mitigation in ProcessD - Responsible Agency Contacted

E - Part of City-Wide Program

F - Not Applicable

MITIGATION MEASURE	WHEN IMPLEMENTED	COMPLIANCE VERIFIED BY	Α	В	С	D	E	F
Hydrology and Water Quality (continued):								
HYD-5.2: The City and partnering agencies shall implement the following measures to reduce the impacts on the capacity of existing or planned storm drainage Master Plan retention basins to less than significant: Consult the SDMP to analyze the impacts to existing and planned retention basins to determine remedial measures required to reduce the impact on retention basin capacity to less than significant. Remedial measures would include:	Prior to exceedance of capacity of existing retention basin facilities	FMFCD, DARM, and PW						X
 Increase the size of the retention basin through the purchase of more land or deepening the basin or a combination for planned retention basins. 								
 Increase the size of the emergency relief pump capacity required to pump excess runoff volume out of the basin and into adjacent canal that convey the stormwater to a disposal facility for existing retention basins. 								
 Require developments that increase runoff volume to install, operate, and maintain, Low Impact Development (LID) measures to reduce runoff volume to the runoff volume that will not exceed the capacity of the existing retention basins. 								
Verification comments:								

B - Mitigated

C - Mitigation in Process

D - Responsible Agency Contacted

E - Part of City-Wide Program

MITIGATION MEASURE	WHEN IMPLEMENTED	COMPLIANCE VERIFIED BY	Α	В	С	D	Е	F
Hydrology and Water Quality (continued):								
HYD-5.3: The City and partnering agencies shall implement the following measures to reduce the impacts on the capacity of existing or planned storm drainage Master Plan urban detention (stormwater quality) basins to less than significant.	Prior to exceedance of capacity of existing urban	FMFCD, DARM, and PW						X
Consult the SDMP to determine the impacts to the urban detention basin weir overflow rates and determine remedial measures required to reduce the impact on the detention basin capacity to less than significant. Remedial measures would include:	detention basin (stormwater quality) facilities							
Modify overflow weir to maintain the suspended solids removal rates adopted by the FMFCD Board of Directors.								
 Increase the size of the urban detention basin to increase residence time by purchasing more land. The existing detention basins are already at the adopted design depth. 								
 Require developments that increase runoff volume to install, operate, and maintain, Low Impact Development (LID) measures to reduce peak runoff rates and runoff volume to the runoff rates and volumes that will not exceed the weir overflow rates of the existing urban detention basins. 								
Verification comments:								

B - Mitigated

C - Mitigation in Process

D - Responsible Agency Contacted

E - Part of City-Wide Program

MITIGATION MEASURE	WHEN IMPLEMENTED	COMPLIANCE VERIFIED BY	Α	В	С	D	Е	F
--------------------	------------------	---------------------------	---	---	---	---	---	---

Hydrology and Water Quality (continued):

 HYD-5.4: The City shall implement the following measures to reduce the impacts on the capacity of existing or planned storm drainage Master Plan pump disposal systems to less than significant. Consult the SDMP to determine the extent and degree to which the capacity of the existing pump system will be exceeded. 	Prior to exceedance of capacity of existing pump disposal systems	FMFCD, DARM, and PW			X
 Require new developments to install, operate, and maintain FMFCD design standard on-site detention facilities to reduce peak stormwater runoff rates to existing planned peak runoff rates. 					
 Provide additional pump system capacity to maximum allowed by existing permitting to increase the capacity to match or exceed the peak runoff rates determined by the SDMP. 					
Verification comments:					

A - Incorporated into Project

B - Mitigated

C - Mitigation in Process

D - Responsible Agency Contacted

E - Part of City-Wide Program

MITIGATION MEASURE	WHEN IMPLEMENTED	COMPLIANCE VERIFIED BY	Α	В	С	D	E	F
Hydrology and Water Quality (continued):								
HYD-5.5: The City shall work with FMFCD to develop and adopt an update to the SDMP for the Southeast Development Area that would be adequately designed to collect, convey and dispose of runoff at the rates and volumes which would be generated by the planned land uses in that area.	Prior to development approvals in the Southeast Development Area	FMFCD, DARM, and PW						x
Verification comments: Public Services:								
 PS-1: As future fire facilities are planned, the fire department shall evaluate if specific environmental effects would occur. Typical impacts from fire facilities include noise, traffic, and lighting. Typical mitigation to reduce these impacts includes: Noise: Barriers and setbacks on the fire department sites. 	During the planning process for future fire department facilities	DARM					X	
Traffic: Traffic devices for circulation and a "keep clear zone" during emergency responses.								
Lighting: Provision of hoods and deflectors on lighting fixtures on the fire department sites.								
Verification comments:								

B - Mitigated

C - Mitigation in Process

D - Responsible Agency Contacted

E - Part of City-Wide Program

MITIGATION MEASURE	WHEN IMPLEMENTED	COMPLIANCE VERIFIED BY	Α	В	С	D	E	F
Public Services (continued):								
PS-2: As future police facilities are planned, the police department shall evaluate if specific environmental effects would occur. Typical impacts from police facilities include noise, traffic, and lighting. Typical mitigation to reduce potential impacts from police department facilities includes: • <i>Noise:</i> Barriers and setbacks on the police department	During the planning process for future Police Department facilities	DARM					X	
sites.								
Traffic: Traffic devices for circulation.								
 Lighting: Provision of hoods and deflectors on lighting fixtures on the police department sites. 								
Verification comments:								
PS-3: As future public and private school facilities are planned, school districts shall evaluate if specific environmental effects would occur with regard to public schools, and DARM shall evaluate other school facilities. Typical impacts from school facilities include noise, traffic, and lighting. Typical mitigation to reduce potential impacts from school facilities includes:	During the planning process for future school facilities	DARM, local school districts, and the Division of the State Architect					X	
(continued on next page)								

B - Mitigated

C - Mitigation in Process

D - Responsible Agency Contacted

E - Part of City-Wide Program

MITIGATION MEASURE	WHEN IMPLEMENTED	COMPLIANCE VERIFIED BY	Α	В	С	D	E	F
Public Services (continued):								
 PS-3 (continued from previous page) Noise: Barriers and setbacks placed on school sites. Traffic: Traffic devices for circulation. Lighting: Provision of hoods and deflectors on lighting fixtures for stadium lights. Verification comments: 	[see previous page]	[see previous page]						
 PS-4: As future parks and recreational facilities are planned, the City shall evaluate if specific environmental effects would occur. Typical impacts from school facilities include noise, traffic, and lighting. Typical mitigation to reduce potential impacts from park and recreational facilities includes: Noise: Barriers and setbacks placed on school sites. Traffic: Traffic devices for circulation. Lighting: Provision of hoods and deflectors on lighting fixtures for outdoor play area/field lights. Verification comments: 	During the planning process for future park and recreation facilities	DARM					X	

B - Mitigated

C - Mitigation in ProcessD - Responsible Agency Contacted

E - Part of City-Wide Program

MITIGATION MEASURE	WHEN IMPLEMENTED	COMPLIANCE VERIFIED BY	Α	В	С	D	Е	F
Public Services (continued):								
 PS-5: As future detention, court, library, and hospital facilities are planned, the appropriate agencies shall evaluate if specific environmental effects would occur. Typical impacts from court, library, and hospital facilities include noise, traffic, and lighting. Typical mitigation to reduce potential impacts includes: Noise: Barriers and setbacks placed on school sites. Traffic: Traffic devices for circulation. Lighting: Provision of hoods and deflectors on outdoor lighting fixtures. Verification comments: 	During the planning process for future detention, court, library, and hospital facilities	DARM, to the extent that agencies constructing these facilities are subject to City of Fresno regulation					X	
Utilities and Service Systems								
USS-1: The City shall develop and implement a wastewater master plan update. Verification comments:	Prior to wastewater conveyance and treatment demand exceeding capacity	DPU						X

B - Mitigated

C - Mitigation in Process

D - Responsible Agency Contacted

E - Part of City-Wide Program

MITIGATION MEASURE	WHEN IMPLEMENTED	COMPLIANCE VERIFIED BY	Α	В	С	D	E	F
Utilities and Service Systems (continued):								
USS-2: Prior to exceeding existing wastewater treatment capacity, the City shall evaluate the wastewater system and shall not approve additional development that contributes wastewater to the wastewater treatment facility that could exceed capacity until additional capacity is provided. By approximately the year 2025, the City shall construct the following improvements:	Prior to exceeding existing wastewater treatment capacity	DPU						X
 Construct an approximately 70 MGD expansion of the Regional Wastewater Treatment and Reclamation Facility and obtain revised waste discharge permits as the generation of wastewater is increased. 								
 Construct an approximately 0.49 MGD expansion of the North Facility and obtain revised waste discharge permits as the generation of wastewater is increased. 								
Verification comments:								
USS-3: Prior to exceeding existing wastewater treatment capacity, the City shall evaluate the wastewater system and shall not approve additional development that contributes wastewater to the wastewater treatment facility that could exceed capacity until additional capacity is provided. After (continued on next page)	Prior to exceeding existing wastewater treatment capacity	DPU						х

B - Mitigated

C - Mitigation in ProcessD - Responsible Agency Contacted

E - Part of City-Wide Program

F - Not Applicable

E - Part of City-Wide Program

F - Not Applicable

MITIGATION MEASURE	WHEN IMPLEMENTED	COMPLIANCE VERIFIED BY	Α	В	С	D	Е	F
Utilities and Service Systems (continued):								
USS-3 (continued from previous page)	[see previous	[see previous						
approximately the year 2025, the City shall construct the following improvements:	page]	page]						
 Construct an approximately 24 MGD wastewater treatment facility within the Southeast Development Area and obtain revised waste discharge requirements as the generation of wastewater is increased. 								
 Construct an approximately 9.6 MGD expansion of the Regional Wastewater Treatment and Reclamation Facility and obtain revised waste discharge permits as the generation of wastewater is increased. 								
Verification comments:								
USS-4: A Traffic Control/Traffic Management Plan to address traffic impacts during construction of water and sewer facilities shall be prepared and implemented, subject to approval by the City (and Fresno County, when work is being done in unincorporated area roadways). The plan shall identify access and parking restrictions, pavement markings and signage, and hours of construction and for deliveries. It shall include haul routes, the notification plan, and coordination with emergency service providers and schools.	Prior to construction of water and sewer facilities	PW for work in the City; PW and Fresno County Public Works and Planning when unincorporated area roadways are involved					X	
Verification comments:								

D - Responsible Agency Contacted

C - Mitigation in Process

A - Incorporated into Project

B - Mitigated

MITIGATION MEASURE	WHEN IMPLEMENTED	COMPLIANCE VERIFIED BY	Α	В	С	D	Е	F
Utilities and Service Systems (continued):								
USS-5 : Prior to exceeding capacity within the existing wastewater collection system facilities, the City shall evaluate the wastewater collection system and shall not approve additional development that would generate additional wastewater and exceed the capacity of a facility until additional capacity is provided. By approximately the year 2025, the following capacity improvements shall be provided.	Prior to exceeding capacity within the existing wastewater collection system facilities	DPU						X
 Orange Avenue Trunk Sewer: This facility shall be improved between Dakota and Jensen Avenues. Approximately 37,240 feet of new sewer main shall be installed and approximately 5,760 feet of existing sewer main shall be rehabilitated. The size of the new sewer main shall range from 27 inches to 42 inches in diameter. The associated project designations in the 2006 Wastewater Master Plan are RS03A, RL02, C01-REP, C02-REP, C03-REP, C04-REP, C05-REP, C06-REL and C07-REP. 								
 Marks Avenue Trunk Sewer: This facility shall be improved between Clinton Avenue and Kearney Boulevard. Approximately 12,150 feet of new sewer main shall be installed. The size of the new sewer main shall range from 33 inches to 60 inches in diameter. The associated project designations in the 2006 Wastewater Master Plan are CM1-REP and CM2-REP. 								
(continued on next page)								

B - Mitigated

C - Mitigation in Process

D - Responsible Agency Contacted

E - Part of City-Wide Program

MITIGATION MEASURE	WHEN IMPLEMENTED	COMPLIANCE VERIFIED BY	Α	В	С	D	Е	F
Utilities and Service Systems (continued):								
 North Avenue Trunk Sewer: This facility shall be improved between Polk and Fruit Avenues and also between Orange and Maple Avenues. Approximately 25,700 feet of new sewer main shall be installed. The size of the new sewer main shall range from 48 inches to 66 inches in diameter. The associated project designations in the 2006 Wastewater Master Plan are CN1-REL1 and CN3-REL1. Ashlan Avenue Trunk Sewer: This facility shall be improved between Hughes and West Avenues and also between 	[see previous page]	[see previous page]						
Fruit and Blackstone Avenues. Approximately 9,260 feet of new sewer main shall be installed. The size of the new sewer main shall range from 24 inches to 36 inches in diameter. The associated project designations in the 2006 Wastewater Master Plan are CA1-REL and CA2-REP. Verification comments:								

D - Responsible Agency Contacted

E - Part of City-Wide Program

MITIGATION MEASURE	WHEN IMPLEMENTED	COMPLIANCE VERIFIED BY	Α	В	С	D	Е	F
Utilities and Service Systems (continued):								
USS-6: Prior to exceeding capacity within the existing 28 pipeline segments shown in Figures 1 and 2 in Appendix J-1, the City shall evaluate the wastewater collection system and shall not approve additional development that would generate additional wastewater and exceed the capacity of one of the 28 pipeline segments until additional capacity is provided. Verification comments:	Prior to exceeding capacity within the existing 28 pipeline seg- ments shown in Figures 1 and 2 in Appendix J-1 of the MEIR	DPU						X
USS-7: Prior to exceeding existing water supply capacity, the City shall evaluate the water supply system and shall not approve additional development that demand additional water until additional capacity is provided. By approximately the year 2025, the following capacity improvements shall be provided.	Prior to exceeding existing water supply capacity	DPU						X
 Construct an approximately 80 million gallon per day (MGD) surface water treatment facility near the intersection of Armstrong and Olive Avenues, in accordance with Chapter 9 and Figure 9-1 of the City of Fresno Metropolitan Water Resources Management Plan Update (2014 Metro Plan Update) Phase 2 Report, dated January 2012. 								
(continued on next page)								

B - Mitigated

C - Mitigation in ProcessD - Responsible Agency Contacted

E - Part of City-Wide Program

MITIGATION MEASURE	WHEN IMPLEMENTED	COMPLIANCE VERIFIED BY	Α	В	С	D	E	F
Utilities and Service Systems (continued):								
USS-7 (continued from previous page)	[see previous	[see previous						
 Construct an approximately 30 MGD expansion of the existing northeast surface water treatment facility for a total capacity of 60 MGD, in accordance with Chapter 9 and Figure 9-1 of the 2014 Metro Plan Update. 	page]	page]						
 Construct an approximately 20 MGD surface water treatment facility in the southwest portion of the City, in accordance with Chapter 9 and Figure 9-1 of the 2014 Metro Plan Update. 								
Verification comments:								
USS-8: Prior to exceeding capacity within the existing water conveyance facilities, the City shall evaluate the water conveyance system and shall not approve additional development that would demand additional water and exceed the capacity of a facility until additional capacity is provided. The following capacity improvements shall be provided by approximately 2025.	Prior to exceeding capacity within the existing water conveyance facilities	DPU						X
Construct 65 new groundwater wells, in accordance with Chapter 9 and Figure 9-1 of the 2014 Metro Plan Update.								
(continued on next page)								

B - Mitigated

C - Mitigation in Process

D - Responsible Agency Contacted

E - Part of City-Wide Program

MITIGATION MEASURE	WHEN IMPLEMENTED	COMPLIANCE VERIFIED BY	Α	В	С	D	Е	F
Utilities and Service Systems (continued):								
USS-8 (continued from previous page)	[see previous	[see previous						
 Construct a 2.0 million gallon potable water reservoir (Reservoir T2) near the intersection of Clovis and California Avenues, in accordance with Chapter 9 and Figure 9-1 of the 2014 Metro Plan Update. 	page]	page]						
 Construct a 3.0 million gallon potable water reservoir (Reservoir T3) near the intersection of Temperance and Dakota Avenues, in accordance with Chapter 9 and Figure 9-1 of the 2014 Metro Plan Update. 								
 Construct a 3.0 million gallon potable water reservoir (Reservoir T4) in the Downtown Planning Area, in accordance with Chapter 9 and Figure 9-1 of the 2014 Metro Plan Update. 								
 Construct a 4.0 million gallon potable water reservoir (Reservoir T5) near the intersection of Ashlan and Chestnut Avenues, in accordance with Chapter 9 and Figure 9-1 of the 2014 Metro Plan Update. 								
 Construct a 4.0 million gallon potable water reservoir (Reservoir T6) near the intersection of Ashlan Avenue and Highway 99, in accordance with Chapter 9 and Figure 9-1 of the 2014 Metro Plan Update. 								
(continued on next page)								

B - Mitigated

C - Mitigation in Process

D - Responsible Agency Contacted

E - Part of City-Wide Program

MITIGATION MEASURE	WHEN IMPLEMENTED	COMPLIANCE VERIFIED BY	Α	В	С	D	Е	F
Utilities and Service Systems (continued):								
USS-8 (continued from previous two pages)	[see Page 37]	[see Page 37]						
 Construct 50.3 miles of regional water transmission mains ranging in size from 24-inch to 48-inch diameter, in accordance with Chapter 9 and Figure 9-1 of the 2014 Metro Plan Update. 								
 Construct 95.9 miles of 16-inch diameter transmission grid mains, in accordance with Chapter 9 and Figure 9-1 of the 2014 Metro Plan Update. 								
Verification comments:								
USS-9: Prior to exceeding capacity within the existing water conveyance facilities, the City shall evaluate the water conveyance system and shall not approve additional development that would demand additional water and exceed the capacity of a facility until additional capacity is provided. The following capacity improvements shall be provided after approximately the year 2025 and additional water conveyance facilities shall be provided prior to exceedance of capacity within the water conveyance facilities to accommodate full buildout of the General Plan Update. (continued on next page)	Prior to exceeding capacity within the existing water conveyance facilities	DPU						x

D - Responsible Agency Contacted

E - Part of City-Wide Program

F - Not Applicable

MITIGATION MEASURE	WHEN IMPLEMENTED	COMPLIANCE VERIFIED BY	Α	В	С	D	Е	F
Utilities and Service Systems (continued):								
USS-9 (continued from previous page)	[see previous	[see previous						
Construct a 4.0 million gallon potable water reservoir (SEDA Reservoir 1) within the northern part of the Southeast Development Area.	page]	page]						
Construct a 4.0 million gallon potable water reservoir (SEDA Reservoir 2) within the southern part of the Southeast Development Area.								
Additional water conveyance facilities shall be provided prior to exceedance of capacity within the water conveyance facilities to accommodate full buildout of the General Plan Update.								
Verification comments:								
Utilities and Service Systems - Hydrology and Water Quality								
USS-10: In order to maintain Fresno Irrigation District canal operability, FMFCD shall maintain operational intermittent flows during the dry season, within defined channel capacity and downstream capture capabilities, for recharge.	During the dry season	Fresno Irrigation District (FID)						X
Verification comments:								

B - Mitigated

C - Mitigation in Process

D - Responsible Agency Contacted

E - Part of City-Wide Program

MITIGATION MEASURE	WHEN IMPLEMENTED	COMPLIANCE VERIFIED BY	Α	В	С	D	Е	F
Utilities and Service Systems - <i>Biological Resources:</i>								
 USS-11: When FMFCD proposes to provide drainage service outside of urbanized areas: (a) FMFCD shall conduct preliminary investigations on undeveloped lands outside of highly urbanized areas. These investigations shall examine wetland hydrology, vegetation and soil types. These preliminary investigations shall be the basis for making a determination on whether or not more in-depth wetland studies shall be necessary. If the proposed project site does not exhibit wetland hydrology, support a prevalence of wetland vegetation and wetland soil types then no further action is required. 	Prior to development approvals outside of highly urbanized areas	California Regional Water Quality Control Board (RWQCB), and USACE						X
(b) Where proposed activities could have an impact on areas verified by the Corps as jurisdictional wetlands or waters of the U.S. (urban and rural streams, seasonal wetlands, and vernal pools), FMFCD shall obtain the necessary Clean Water Act, Section 404 permits for activities where fill material shall be placed in a wetland, obstruct the flow or circulation of waters of the United States, impair or reduce the reach of such waters. As part of FMFCD's Memorandum of Understanding with CDFG, Section 404 and 401 permits would be obtained from the U.S. Army Corps of Engineers and from the (continued on next page)								

B - Mitigated

C - Mitigation in Process

D - Responsible Agency Contacted

E - Part of City-Wide Program

F - Not Applicable

		MITIGATION MEASURE	WHEN IMPLEMENTED	COMPLIANCE VERIFIED BY	Α	В	С	D	Е	F
Utilit	ies aı	nd Service Systems - Biological Resources (continue	ed):							
USS	S-11	(continued from previous page)	[see previous	[see previous						
	invo	pional Water Quality Control Board for any activity olving filling of jurisdictional waters). At a minimum, neet "no net loss policy," the permits shall require acement of wetland habitat at a 1:1 ratio.	page]	page]						
(c)	area wate imp wet Eng prep	ere proposed activities could have an impact on as verified by the Corps as jurisdictional wetlands or ers of the U.S. (urban and rural streams, seasonal ands, and vernal pools), FMFCD shall submit and lement a wetland mitigation plan based on the and acreage verified by the U.S. Army Corps of ineers. The wetland mitigation plan shall be pared by a qualified biologist or wetland scientist berienced in wetland creation, and shall include the owing or equally effective elements:								
	i.	Specific location, size, and existing hydrology and soils within the wetland creation area.								
	ii.	Wetland mitigation techniques, seed source, planting specifications, and required buffer setbacks. In addition, the mitigation plan shall ensure adequate water supply is provided to the created wetlands in order to maintain the proper								
		(continued on next page)								

B - Mitigated

C - Mitigation in Process

D - Responsible Agency Contacted

E - Part of City-Wide Program

	MITIGATION MEASURE	WHEN IMPLEMENTED	COMPLIANCE VERIFIED BY	Α	В	С	D	Е	F
Utilities	and Service Systems - Biological Resources (continue	ed):							
USS-1	1 (continued from previous two pages)	[see Page 41]	[see Page 41]						
	hydrologic regimes required by the different types of wetlands created. Provisions to ensure the wetland water supply is maintained in perpetuity shall be included in the plan.								
iii.	. A monitoring program for restored, enhanced, created, and preserved wetlands on the project site. A monitoring program is required to meet three objectives; 1) establish a wetland creation success criteria to be met; 2) to specify monitoring methodology; 3) to identify as far as is possible, specific remedial actions that will be required in order to achieve the success criteria; and 4) to document the degree of success achieved in establishing wetland vegetation.								
b w m fr	A monitoring plan shall be developed and implemented by a qualified biologist to monitor results of any on-site vetland restoration and creation for five years. The nonitoring plan shall include specific success criteria, requency and timing of monitoring, and assessment of whether or not maintenance activities are being carried but and how these shall be adjusted if necessary.								
	(continued on next page)								

B - Mitigated

C - Mitigation in Process

D - Responsible Agency Contacted

E - Part of City-Wide Program

E - Part of City-Wide Program

F - Not Applicable

MITIGATION MEASURE	WHEN IMPLEMENTED	COMPLIANCE VERIFIED BY	Α	В	С	D	Е	F
Utilities and Service Systems - Biological Resources (continue	ed):							
USS-11 (continued from previous three pages) If monitoring reveals that success criteria are not being met, remedial habitat creation or restoration should be designed and implemented by a qualified biologist and subject to five years of monitoring as described above. Or (e) In lieu of developing a mitigation plan that outlines the avoidance, purchase, or creation of wetlands, FMFCD could purchase mitigation credits through a Corps approved Mitigation Bank. Verification comments:	[see Page 41]	[see Page 41]						
 USS-12: When FMFCD proposes to provide drainage service outside in areas that support seasonal wetlands or vernal pools: (a) During facility design and prior to initiation of ground disturbing activities in areas that support seasonal wetlands or vernal pools, FMFCD shall conduct a preliminary rare plant assessment. The assessment will determine the likelihood on whether or not the project site could support rare plants. If it is determined that the project site would not support rare plants, then no further (continued on next page) 	During facility design and prior to initiation of ground disturbing activities in areas that support seasonal wetlands or vernal pools	California Department of Fish & Wildlife (CDFW) and U.S. Fish and Wildlife Service (USFWS)						X

D - Responsible Agency Contacted

C - Mitigation in Process

A - Incorporated into Project

B - Mitigated

	MITIGATION MEASURE	WHEN IMPLEMENTED	COMPLIANCE VERIFIED BY	Α	В	С	D	E	F
Utilit	ies and Service Systems - Biological Resources (continue	ed):							
USS	6-12 (continued from previous page)	[see previous	[see previous						
	action is required. However, if the project site has the potential to support rare plants; then a rare plant survey shall be conducted. Rare plant surveys shall be conducted by qualified biologists in accordance with the most current CDFG/USFWS guidelines or protocols and shall be conducted at the time of year when the plants in question are identifiable.	page]	page]						
(b)	Based on the results of the survey, prior to design approval, FMFCD shall coordinate with CDFG and/or implement a Section 7 consultation with USFWS, shall determine whether the project facility would result in a significant impact to any special status plant species. Evaluation of project impacts shall consider the following:								
	 The status of the species in question (e.g., officially listed by the State or Federal Endangered Species Acts). 								
	 The relative density and distribution of the on-site occurrence versus typical occurrences of the species in question. 								
	(continued on next page)								

B - Mitigated

C - Mitigation in Process

D - Responsible Agency Contacted

E - Part of City-Wide Program

MITIGATION MEASURE	WHEN IMPLEMENTED	COMPLIANCE VERIFIED BY	Α	В	С	D	Ε	F
Utilities and Service Systems - Biological Resources (con	tinued):							
USS-12 (continued from previous two pages)	[see Page 44]	[see Page 44]						
 The habitat quality of the on-site occurrence relative to historic, current or potential distribution of the population. 								
(c) Prior to design approval, and in consultation with the CDFG and/or the USFWS, FMFCD shall prepare as implement a mitigation plan, in accordance with a applicable State and/or federal statutes or laws, the reduces impacts to a less than significant level.	nd ny							
Verification comments:								
USS-13: When FMFCD proposes to provide drainage service outside in areas that support seasonal wetlands or vern pools:	al design and prior to initiation of	CDFW and USFWS						X
(a) During facility design and prior to initiation of groun disturbing activities in areas that support season wetlands or vernal pools, FMFCD shall conduct preliminary survey to determine the presence of liste vernal pool crustaceans. (continued on next page)	al activities in areas that support seasonal wetlands or							

B - Mitigated

C - Mitigation in Process

D - Responsible Agency Contacted

E - Part of City-Wide Program

	MITIGATION MEASURE	WHEN IMPLEMENTED	COMPLIANCE VERIFIED BY	Α	В	С	D	Е	F
Utiliti	es and Service Systems - Biological Resources (continue	ed):							
(b)	If potential habitat (vernal pools, seasonally inundated areas) or fairy shrimp exist within areas proposed to be disturbed, FMFCD shall complete the first and second phase of fairy shrimp presence or absence surveys. If an absence finding is determined and accepted by the USFWS, then no further mitigation shall be required for fairy shrimp.	[see previous page]	[see previous page]						
(c)	If fairy shrimp are found to be present within vernal pools or other areas of inundation to be impacted by the implementation of storm drainage facilities, FMFCD shall mitigate impacts on fairy shrimp habitat in accordance with the USFWS requirements of the Programmatic Biological Opinion. This shall include on-site or off-site creation and/or preservation of fairy shrimp habitat at ratios ranging from 3:1 to 5:1 depending on the habitat impacted and the choice of on-site or off-site mitigation. Or mitigation shall be the purchase of mitigation credit through an accredited mitigation bank.								
Veri	fication comments:								

B - Mitigated

C - Mitigation in Process

D - Responsible Agency Contacted

E - Part of City-Wide Program

MITIGATION MEASURE	WHEN IMPLEMENTED	COMPLIANCE VERIFIED BY	Α	В	С	D	Е	F	
Utilities and Service Systems - Biological Resources (continu	ilities and Service Systems - Biological Resources (continued):								
 USS-14: When FMFCD proposes to construct drainage facilities in an area where elderberry bushes may occur: (a) During facility design and prior to initiation of construction activities, FMFCD shall conduct a project-specific survey for all potential Valley Elderberry Longhorn Beetle (VELB) habitats (elderberry shrubs), including a stem count and an assessment of historic or current VELB habitat. (b) FMFCD shall avoid and protect all potential identified VELB habitat where feasible. (c) Where avoidance is infeasible, develop and implement a VELB mitigation plan in accordance with the most current USFWS mitigation guidelines for unavoidable take of VELB habitat pursuant to either Section 7 or Section 10(a) of the Federal Endangered Species Act. The mitigation plan shall include, but might not be limited to, relocation of elderberry shrubs, planting of elderberry shrubs, and monitoring of relocated and planted elderberry shrubs. Verification comments: 	During facility design and prior to initiation of construction activities	CDFW and USFWS						X	

B - Mitigated

C - Mitigation in Process

D - Responsible Agency Contacted

E - Part of City-Wide Program

E - Part of City-Wide Program

F - Not Applicable

MITIGATION MEASURE	WHEN IMPLEMENTED	COMPLIANCE VERIFIED BY	Α	В	С	D	Е	F
Utilities and Service Systems - Biological Resources (continue	ed):							
USS-15: Prior to ground disturbing activities during nesting season (March through July) for a project that supports bird nesting habitat, FMFCD shall conduct a survey of trees. If nests are found during the survey, a qualified biologist shall assess the nesting activity on the project site. If active nests are located, no construction activities shall be allowed within 250 feet of the nest until the young have fledged. If construction activities are planned during the no n-breeding period (August through February), a nest survey is not necessary. Verification comments:	Prior to ground disturbing activities during nesting season (March through July) for a project that supports bird nesting habitat	CDFW and USFWS						X
 USS-16: When FMFCD proposes to construct drainage facilities in an area that supports bird nesting habitat: (a) FMFCD shall conduct a pre-construction breeding-season survey (approximately February 1 through August 31) of proposed project sites in suitable habitat (levee and canal berms, open grasslands with suitable burrows) during the same calendar year that construction is planned to begin. If phased construction procedures are planned for the proposed project, the results of the above survey shall be valid only for the season when it is conducted. (continued on next page) 	Prior to ground disturbing activities during nesting season (March through July) for a project that supports bird nesting habitat	CDFW and USFWS						X

D - Responsible Agency Contacted

C - Mitigation in Process

A - Incorporated into Project

B - Mitigated

MITIGATION MEASURE	WHEN IMPLEMENTED	COMPLIANCE VERIFIED BY	Α	В	С	D	E	F
Utilities and Service Systems - Biological Resources (continue	ed):							
 (b) During the construction stage, FMFCD shall avoid all burrowing owl nest sites potentially disturbed by project construction during the breeding season while the nest is occupied with adults and/or young. The occupied nest site shall be monitored by a qualified biologist to determine when the nest is no longer used. Avoidance shall include the establishment of a 160-foot diameter non-disturbance buffer zone around the nest site. Disturbance of any nest sites shall only occur outside of the breeding season and when the nests are unoccupied based on monitoring by a qualified biologist. The buffer zone shall be delineated by highly visible temporary construction fencing. 	[see previous page]	[see previous page]						
Based on approval by CDFG, pre-construction and pre- breeding season exclusion measures may be implemented to preclude burrowing owl occupation of the project site prior to project-related disturbance. Burrowing owls can be passively excluded from potential nest sites in the construction area, either by closing the burrows or placing one-way doors in the burrows according to current CDFG protocol. Burrows shall be examined not more than 30 days before construction to ensure that no owls have recolonized the area of construction.								

B - Mitigated

C - Mitigation in Process

(continued on next page)

D - Responsible Agency Contacted

E - Part of City-Wide Program

MITIGATION MEASURE	WHEN IMPLEMENTED	COMPLIANCE VERIFIED BY	Α	В	С	D	Ε	F
Utilities and Service Systems - Biological Resources (continue	ed):							
USS-16 (continued from previous two pages)	[see Page 49]	[see Page 49]						
For each burrow destroyed, a new burrow shall be created (by installing artificial burrows at a ratio of 2:1 on protected lands nearby.								
Verification comments:								
 USS-17: When FMFCD proposes to construct drainage facilities in the San Joaquin River corridor: (a) FMFCD shall not conduct instream activities in the San Joaquin River between October 15 and April 15. If this is not feasible, FMFCD shall consult with the National Marine Fisheries Service and CDFW on the appropriate measures to be implemented in order to protect listed salmonids in the San Joaquin River. (b) Riparian vegetation shading the main—channel that is removed or damaged shall be replaced at a ratio and quantity sufficient to maintain the existing shading of the channel. The location of replacement trees on or within 	During instream activities conducted between October 15 and April 15	National Marine Fisheries Service (NMFS), CDFW, and Central Valley Flood Protection Board (CVFPB)						x
(continued on next page)								

B - Mitigated

C - Mitigation in Process

D - Responsible Agency Contacted

E - Part of City-Wide Program

F - Not Applicable

MITIGATION MEASURE	WHEN IMPLEMENTED	COMPLIANCE VERIFIED BY	Α	В	С	D	Е	F
Utilities and Service Systems / Biological Resources (continue	ed):							
USS-17 (continued from previous page) FMFCD berms, detention ponds or river channels shall be approved by FMFCD and the Central Valley Flood Protection Board. Verification comments:	[see previous page]	[see previous page]						
USS-18: When FMFCD updates its District Service Plan: Prior to final design approval of all elements of the District Services Plan, FMFCD shall consult with Fresno County, City of Fresno, and City of Clovis to determine if any element would temporarily disrupt or permanently displace adopted existing or planned trails and associated recreational facilities as a result of the proposed District Services Plan. If the proposed project would not temporarily disrupt or permanently displace adopted existing or planned trails, no further mitigation is necessary. If the proposed project would have an effect on the trails and associated facilities, FMFCD shall implement the following:	Prior to final design approval of all elements of the District Services Plan	DARM, PW, City of Clovis, and County of Fresno						X

D - Responsible Agency Contacted

E - Part of City-Wide Program

MITIGATION MEASURE	WHEN IMPLEMENTED	COMPLIANCE VERIFIED BY	Α	В	С	D	Ε	F
Utilities and Service Systems - Recreation / Trails (continued):								
USS-18 (continued from previous page)	[see previous	[see previous						
(a) If short-term disruption of adopted existing or planned trails and associated recreational facilities occur, FMFCD shall consult and coordinate with Fresno County, City of Fresno, and City of Clovis to temporarily re-route the trails and associated facilities.	page]	page]						
(b) If permanent displacement of the adopted existing or planned trails and associated recreational facilities occur, the appropriate design modifications to prevent permanent displacement shall be implemented in the final project design or FMFCD shall replace these facilities.								
Verification comments:								
Utilities and Service Systems – Air Quality:								
USS-19: When District drainage facilities are constructed, FMFCD shall:	During storm water drainage	Fresno Metropolitan					X	
(a) Minimize idling time of construction equipment vehicles to no more than ten minutes, or require that engines be shut off when not in use.	construction activities							
(continued on next page)								

B - Mitigated

C - Mitigation in Process

D - Responsible Agency Contacted

E - Part of City-Wide Program

	MITIGATION MEASURE	WHEN IMPLEMENTED	COMPLIANCE VERIFIED BY	Α	В	С	D	E	F
Utilit	ties and Service Systems – Air Quality (continued):								
US	S-19 (continued from previous page)	[see previous	[see previous						
(b)	Construction shall be curtailed as much as possible when the Air Quality Index (AQI) is above 150. AQI forecasts can be found on the SJVAPCD web site.	page]	page]						
(c)	Off-road trucks should be equipped with on-road engines if possible.								
(d)	Construction equipment should have engines that meet the current off-road engine emission standard (as certified by CARB), or be re-powered with an engine that meets this standard.								
Ve	rification comments:								
Utilit	ties and Service Systems – Adequacy of Storm Water Dra	inage Facilities:							
wa to app sto	S-20: Prior to exceeding capacity within the existing storm ter drainage facilities, the City shall coordinate with FMFCD evaluate the storm water drainage system and shall not prove additional development that would convey additional rm water to a facility that would experience an exceedance capacity until the necessary additional capacity is provided.	Prior to exceeding capacity within the existing storm water drainage facilities	FMFCD, PW, and DARM					X	
Ve	rification comments:								

B - Mitigated

C - Mitigation in Process

D - Responsible Agency Contacted

E - Part of City-Wide Program

MITIGATION MEASURE	WHEN IMPLEMENTED	COMPLIANCE VERIFIED BY	Α	В	С	D	Е	F
Utilities and Service Systems – Adequacy of Water Supply Ca	pacity:							
USS-21: Prior to exceeding existing water supply capacity, the City shall evaluate the water supply system and shall not approve additional development that demand additional water until additional capacity is provided. By approximately the year 2025, the City shall construct an approximately 25,000 AF/year tertiary recycled water expansion to the Fresno-Clovis Regional Wastewater Reclamation Facility in accordance with the 2013 Recycled Water Master Plan and the 2014 City of Fresno Metropolitan Water Resources Management Plan update. Implementation of Mitigation Measure USS-5 is also required prior to approximately the year 2025. Verification comments:	Prior to exceeding existing water supply capacity	DPU and DARM					X	
Utilities and Service Systems – Adequacy of Landfill Capacity USS-22: Prior to exceeding landfill capacity, the City shall evaluate additional landfill locations and shall not approve additional development that could contribute solid waste to a landfill that is at capacity until additional capacity is provided.	Prior to exceeding landfill capacity	DPU and DARM					X	
Verification comments:								

B - Mitigated

C - Mitigation in Process

D - Responsible Agency Contacted

E - Part of City-Wide Program

Chapter Five

List of Preparers and Persons Consulted

LIST OF PREPARERS AND CONSULTATIONS

List of Preparers

Crawford & Bowen Planning, Inc.

- Travis Crawford, AICP, Principal Environmental Planner
- Emily Bowen, LEED AP, Principal Environmental Planner

Persons and Agencies Consulted

City of Fresno

• Will Tackett, Planning Manager