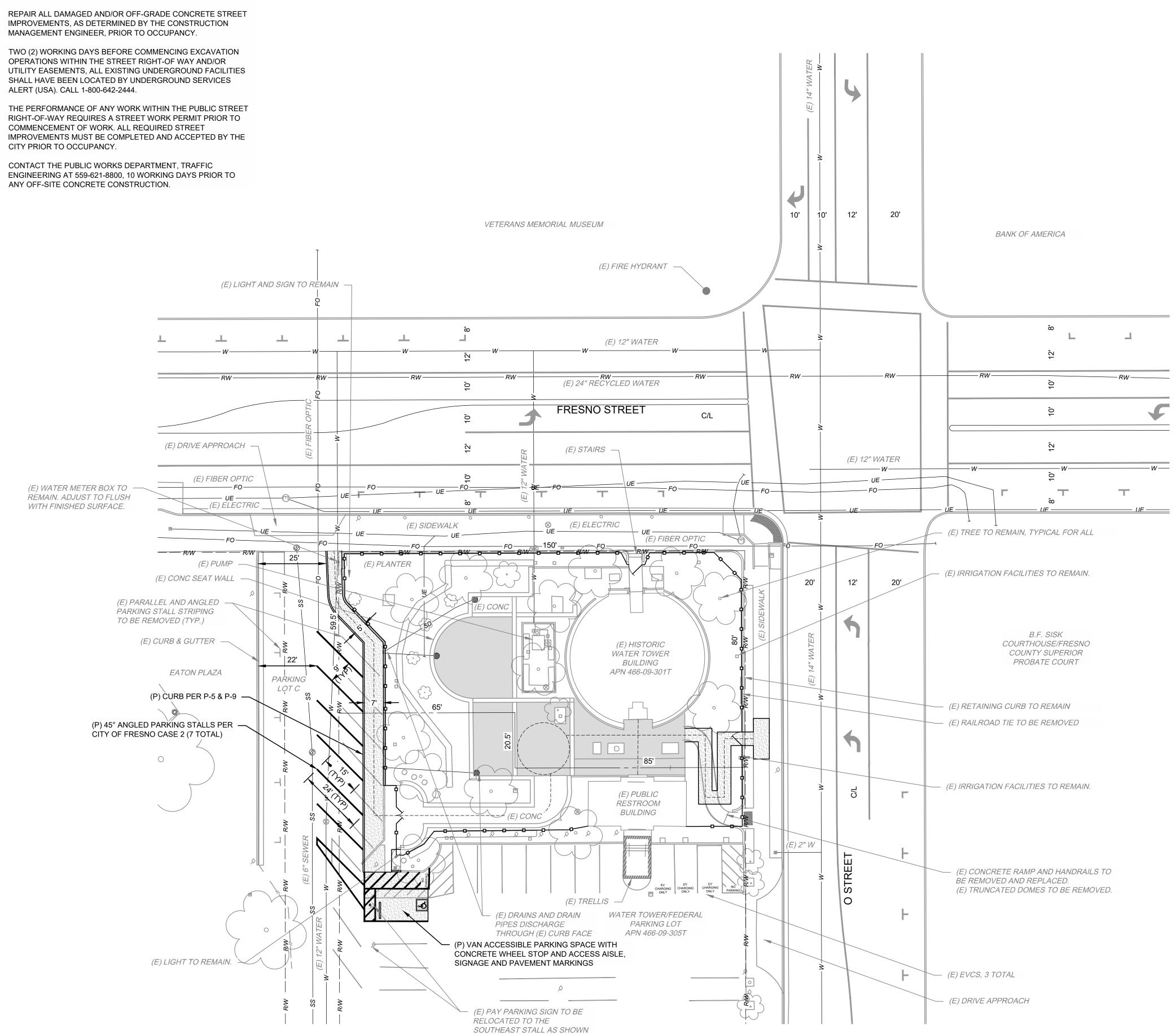
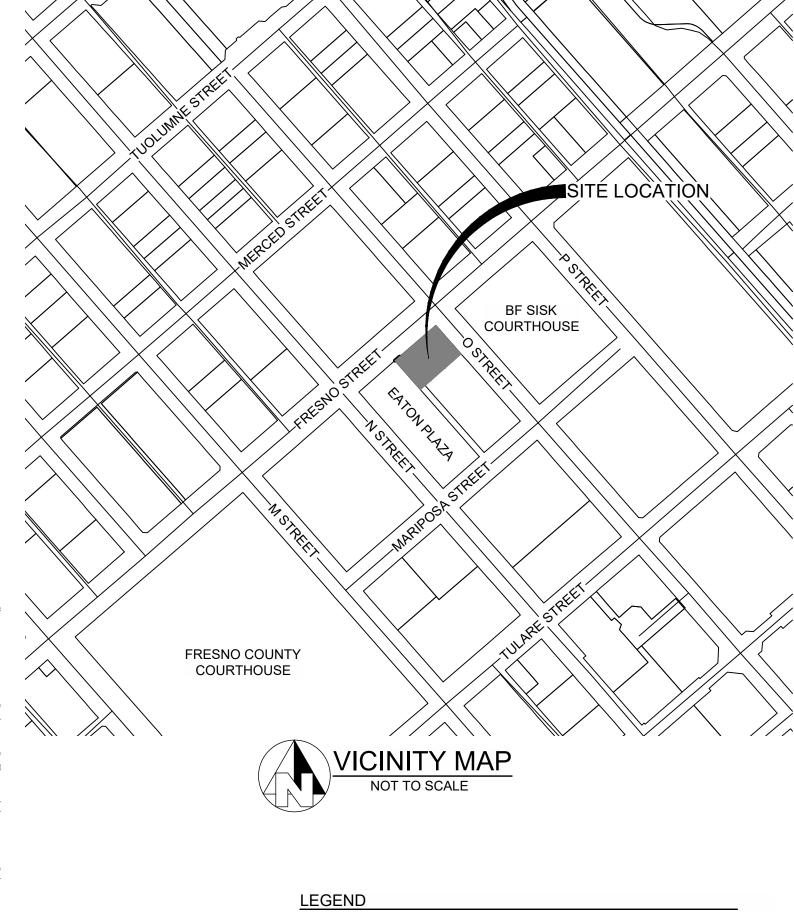


WARNING POWER LINES OVERHEAD

TRAFFIC PLANNING NOTES

- ANY SURVEY MONUMENTS WITHIN THE AREA OF CONSTRUCTION SHALL BE PRESERVED OR RESET BY A PERSON LICENSED TO PRACTICE LAND SURVEYING IN THE STATE OF CALIFORNIA.
- IMPROVEMENTS, AS DETERMINED BY THE CONSTRUCTION
- 3. TWO (2) WORKING DAYS BEFORE COMMENCING EXCAVATION OPERATIONS WITHIN THE STREET RIGHT-OF WAY AND/OR UTILITY EASEMENTS, ALL EXISTING UNDERGROUND FACILITIES SHALL HAVE BEEN LOCATED BY UNDERGROUND SERVICES
- 4. THE PERFORMANCE OF ANY WORK WITHIN THE PUBLIC STREET RIGHT-OF-WAY REQUIRES A STREET WORK PERMIT PRIOR TO COMMENCEMENT OF WORK. ALL REQUIRED STREET IMPROVEMENTS MUST BE COMPLETED AND ACCEPTED BY THE
- 5. CONTACT THE PUBLIC WORKS DEPARTMENT, TRAFFIC ENGINEERING AT 559-621-8800, 10 WORKING DAYS PRIOR TO





PROPOSED REPLACEMENT OF STAMPED AND COLORED CONCRETE PLAZA FLATWORK (MAY INCLUDE ADJACENT CONCRETE BANDS)



PROPOSED CONCRETE WALKWAY OR ACCESSIBLE PARKING STALL PER P-5 & P-9

— - - — PARCEL LINE ----- ACCESSIBLE ROUTE

EXISTING

PROPOSED

- 1. ALL PEDESTRIAN GATES ARE INTENDED TO BE HELD IN THE OPEN POSITION WHEN THE FACILITY IS OPEN TO THE PUBLIC.
- 2. PEDESTRIAN GATES THAT ARE PART OF AN ACCESSIBLE ROUTE SHALL COMPLY WITH SECTION 11B-404 OF THE 2019 CBC.

SITE INFORMATION

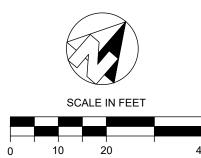
ADDRESS: 2444 FRESNO STREET, FRESNO, CA 93721


A.P.N.: 466-09-301T & PORTION OF 466-09-305T

ZONING & LAND USE: DTG, DOWNTOWN GENERAL

PROPERTY OWNER/APPLICANT: CITY OF FRESNO/PARCS DEPT.

DESIGN CONSULTANT: PROVOST & PRITCHARD CONSULTING GROUP ATTN: MICHAEL OSBORN, P.E. MOSBORN@PPENG.COM













2600 FRESNO ST. FRESNO, CALIFORNIA 93721 (559) 621-8650



CITY OF FRESNO DEPARTMENT OF PUBLIC WORKS HISTORIC WATER TOWER ACCESSIBILITY UPGRADES

DPA SITE PLAN