

TRUCK PARKING N. CONTESSA AVE. & W. BARSTOW AVE. FRESNO, CALIFORNIA

GENERAL NOTES:

- 1. APPROVAL OF THIS SPECIAL PERMIT MAY BECOME NULL AND VOID IN THE EVENT THAT DEVELOPMENT IS NOT COMPLETED IN ACCORDANCE WITH ALL THE CONDITIONS AND REQUIREMENTS IMPOSED ON THIS SPECIAL PERMIT, THE ZONING ORDINANCE, AND ALL PUBLIC WORKS STANDARDS AND SPECIFICATIONS. THIS SPECIAL PERMIT IS GRANTED, AND THE CONDITIONS IMPOSED, BASED UPON THE OPERATION STATEMENT PROVIDED BY THE APPLICANT. THE OPERATION STATEMENT IS MATERIAL TO THE ISSUANCE OF THIS SPECIAL PERMIT. UNLESS THE CONDITIONS OF APPROVAL SPECIFICALLY REQUIRE OPERATION INCONSISTENT WITH THE OPERATION STATEMENT, A NEW OR REVISED SPECIAL PERMIT IS REQUIRED IF THE OPERATION OF THIS ESTABLISHMENT CHANGES OR BECOMES INCONSISTENT WITH THE OPERATION STATEMENT. FAILURE TO OPERATE IN ACCORDANCE WITH THE CONDITIONS AND REQUIREMENTS IMPOSED MAY RESULT IN REVOCATION OF THE SPECIAL PERMIT OR ANY OTHER
- ENFORCEMENT REMEDY AVAILABLE UNDER THE LAW. THE DEVELOPMENT AND RESOURCE MANAGEMENT DEPARTMENT SHALL NOT ASSUME RESPONSIBILITY FOR ANY DELETIONS OR OMISSIONS RESULTING FROM THE SPECIAL PERMIT REVIEW PROCESS OR FOR ADDITIONS OR ALTERATIONS TO CONSTRUCTION PLANS NOT SPECIFICALLY SUBMITTED AND REVIEWED AND APPROVED 33. PURSUANT TO THIS SPECIAL PERMIT OR SUBSEQUENT AMENDMENTS OR REVISIONS.
- 2. NO USES OF LAND, BUILDINGS, OR STRUCTURES OTHER THAN THOSE SPECIFICALLY APPROVED PURSUANT TO THIS SITE PLAN SHALL BE PERMITTED.
- 3. DEVELOPMENT SHALL TAKE PLACE IN ACCORDANCE WITH THE STANDARDS, SPECIFICATIONS, AND STANDARD DRAWINGS OF THE CITY OF FRESNO PUBLIC WORKS DEPARTMENT.
- 4. DEVELOPMENT SHALL TAKE PLACE IN ACCORDANCE WITH ALL CITY, COUNTY, STATE AND FEDERAL LAWS AND REGULATIONS.
- 5. OWNERS AND PERSONS HAVING OWNERSHIP INTEREST IN BUSINESSES OPERATING IN THE CITY OF FRESNO (INCLUDING LEASING OUT ANY COMMERCIAL OR INDUSTRIAL PROPERTY, OR RENTING OUT FOUR OR MORE DWELLING UNITS) ARE

REQUIRED BY THE FRESNO MUNICIPAL CODE TO OBTAIN A BUSINESS TAX CERTIFICATE. CONTACT THE CITY OF FRESNO

6. ALL PROPOSED BUILDING(S) OR STRUCTURE(S) CONSTRUCTED ON THE PROPERTY MUST COMPLY WITH THE PREVAILING CALIFORNIA BUILDING CODE STANDARDS.

FINANCE DEPARTMENT'S BUSINESS TAX DIVISION AT (559) 621-6880 FOR MORE INFORMATION.

- 7. ANY BUILDING MODIFICATIONS AND/OR ADDITIONS NOT INCLUDED WITH THIS APPLICATION ARE NOT APPROVED WITH THIS SPECIAL PERMIT AND WOULD BE SUBJECT TO A NEW SPECIAL PERMIT.
- 8. FOR PROJECTS INITIATED IN RESPONSE TO CODE ENFORCEMENT ACTION, THE EXERCISE OF RIGHTS GRANTED BY THIS SPECIAL PERMIT MUST BE COMMENCED BY SIX MONTHS. COMPLETION OF THE PROJECT, INCLUDING IMPROVEMENTS, SHALL
- 9. TEMPORARY FENCES TO SECURE PROJECTS UNDER CONSTRUCTION ARE ALLOWED. ANY TEMPORARY FENCE SHALL BE ADEQUATELY SECURED AND CONSTRUCTED TO PREVENT OVERTURNING DUE TO WIND, VANDALISM, AND/OR CASUAL CONTACT BY THE GENERAL PUBLIC. THE CONSTRUCTION SHALL BE PERFORMED IN SUCH A MANNER AS TO MINIMIZE ANY POTENTIAL SAFETY HAZARD, WHICH MAY OCCUR AS A RESULT OF IMPROPER FENCE INSTALLATION OR DAMAGE TO THE FENCE.
- 10. FUTURE FENCES SHALL BE REVIEWED AND APPROVED BY THE DEVELOPMENT AND RESOURCE MANAGEMENT DEPARTMENT
- 11. NO STRUCTURES OF ANY KIND (INCLUDING SIGNS AND/OR FENCES) MAY BE INSTALLED OR MAINTAINED WITHIN THE REQUIRED-LANDSCAPED AREAS. NO EXPOSED UTILITY BOXES, TRANSFORMERS, METERS, PIPING (EXCEPTING THE BACKFLOW PREVENTION DEVICE), ETC., ARE ALLOWED TO BE LOCATED IN THE LANDSCAPE AREAS OR SETBACKS OR ON THE STREET FRONTAGES OF THE BUILDINGS. ALL TRANSFORMERS, ETC., SHALL BE SHOWN ON THE SITE PLAN. THE BACKFLOW DEVICE SHALL BE SCREENED BY LANDSCAPING OR SUCH OTHER MEANS AS 40. MAY BE APPROVED.
- 12. PROVIDE SHADE CALCULATIONS ON THE LANDSCAPE PLAN FOR PARKING LOT SHADING IN ACCORDANCE WITH THE ATTACHED DEVELOPMENT DEPARTMENT, PERFORMANCE STANDARDS FOR PARKING LOT SHADING, INCLUDING TREE SPECIES AND TREE COUNTS.
- 13. DISPERSE TREES OVER THE PARKING LOT AREA TO PROVIDE 50 PERCENT SHADING OF THE PARKING AREA SURFACE WITHIN 15 YEARS. (THIS REQUIREMENT MAY BE REDUCED TO 40 PERCENT FOR EXISTING DEVELOPMENT IF IT IS DEMONSTRATED THAT THE CONSTRAINTS OF AN EXISTING SITE WOULD MAKE IT IMPOSSIBLE TO MEET THE NORMAL STANDARDS.) TREES SHALL ALSO BE PLANTED IN THE REQUIRED LANDSCAPED AREA ALONG THE PERIPHERY OF THE DEVELOPMENT IN ORDER TO SHADE AND ENHANCE ADJACENT PROPERTY AND PUBLIC RIGHTS-OF-WAY. REFER TO THE ATTACHED "PERFORMANCE STANDARDS FOR PARKING LOT SHADING," FOR THE TREE LIST AND FURTHER DETAILS.
- 14. TREES SHALL BE MAINTAINED IN GOOD HEALTH. HOWEVER, TREES MAY NOT BE TRIMMED OR PRUNED TO REDUCE THE NATURAL HEIGHT OR OVERALL CROWN OF THE TREE, EXCEPT AS NECESSARY FOR THE HEALTH OF THE TREE AND PUBLIC SAFETY; OR AS MAY OTHERWISE BE APPROVED BY THE DEVELOPMENT AND RESOURCE MANAGEMENT 44.
- 15. LANDSCAPING MUST BE IN PLACE BEFORE ISSUANCE OF THE CERTIFICATE OF OCCUPANCY. A HOLD ON OCCUPANCY SHALL BE PLACED ON THE PROPOSED DEVELOPMENT UNTIL SUCH TIME THAT LANDSCAPING HAS BEEN APPROVED AND VERIFIED FOR PROPER INSTALLATION BY THE DEVELOPMENT SERVICES DIVISION. (INCLUDE THIS NOTE ON THE SITE AND LANDSCAPE PLANS.)
- 16. LANDSCAPING MUST BE IN PLACE BEFORE ISSUANCE OF THE CERTIFICATE OF OCCUPANCY. A HOLD ON OCCUPANCY SHALL BE PLACED ON THE PROPOSED DEVELOPMENT UNTIL SUCH TIME THAT LANDSCAPING HAS BEEN APPROVED AND VERIFIED FOR PROPER INSTALLATION BY THE DEVELOPMENT SERVICES DIVISION.
- 17. PRIOR TO FINAL INSPECTION, A WRITTEN CERTIFICATION, SIGNED BY A LANDSCAPE PROFESSIONAL APPROVED BY THE DIRECTOR, SHALL BE SUBMITTED STATING THAT THE REQUIRED LANDSCAPING AND IRRIGATION SYSTEM WAS INSTALLED IN ACCORDANCE WITH THE LANDSCAPING AND IRRIGATION PLANS APPROVED BY THE DEVELOPMENT SERVICES DIVISION,
- 18. FUTURE TENANT IMPROVEMENTS SHALL BE REVIEWED AND APPROVED BY THE DEVELOPMENT AND RESOURCE MANAGEMENT DEPARTMENT TO ENSURE THAT ADEQUATE OFF-STREET PARKING IS PROVIDED.
- 19. THE PARKING LOT DESIGN MUST ACCOMMODATE THE PROVISION OF TREES IN ACCORDANCE WITH THE ATTACHED
- 20. A MINIMUM NUMBER OF ACCESSIBLE PARKING STALLS ARE REQUIRED FOR THE PROPOSED PROJECT PER STATE OF
- CALIFORNIA BUILDING CODE, "DEVELOPMENT REQUIREMENTS FOR HANDICAPPED ACCESSIBILITY." ALL ACCESSIBLE STALLS SHALL BE MARKED WITH THE INTERNATIONAL SYMBOL OF SPACES AND A WARNING THAT VEHICLES IN VIOLATION OF SECTION 10-1017 OF THE MUNICIPAL CODE SHALL BE TOWED AWAY. THE INTERNATIONAL

SYMBOL AND TOW-AWAY WARNING SHALL BE POSTED CONSPICUOUSLY ON SEVEN-FOOT POLES. (INCLUDE THIS NOTE ON

- ALL ACCESSIBLE PARKING STALLS SHALL BE PLACED ADJACENT TO FACILITY ACCESS RAMPS OR IN STRATEGIC AREAS WHERE THE HANDICAPPED SHALL NOT HAVE TO WHEEL OR WALK BEHIND PARKED VEHICLES WHILE TRAVELING TO OR FROM ACCESSIBLE PARKING STALLS AND RAMPS. (INCLUDE THIS NOTE ON THE SITE PLAN.)
- LIGHTING WHERE PROVIDED TO ILLUMINATE PARKING, SALES OR DISPLAY AREAS SHALL BE HOODED AND SO ARRANGED AND CONTROLLED SO AS NOT TO CAUSE A NUISANCE EITHER TO HIGHWAY TRAFFIC OR TO THE LIVING ENVIRONMENT. THE AMOUNT OF LIGHT SHALL BE PROVIDED ACCORDING TO THE STANDARDS OF THE DEPARTMENT OF PUBLIC WORKS. DEPICT ALL PROPOSED LIGHTS ON THE SITE PLAN.
- BICYCLE PARKING SPACES SHALL BE SUPPLIED AT A RATE OF 10% OF THE AUTOMOBILE SPACES PROVIDED PURSUANT TO SECTION 12-306-I-2.1C OF THE FRESNO MUNICIPAL CODE (FMC). BICYCLE PARKING SPACES SHALL EACH CONSIST OF ONE SLOT IN A BIKE RACK. THEY SHALL BE GROUPED IN RACKS WHICH ALLOW FOUR FEET OF CLEARANCE ON ALL SIDES. THERE SHALL BE ADEQUATE SPACE BETWEEN RACK SLOTS TO PARK, LOCK, AND REMOVE BICYCLES. BICYCLE PARKING SPACES AND THE REQUIRED FOUR-FOOT CLEARANCE SHALL BE PROTECTED FROM MOTOR VEHICLE ENCROACHMENT BY MEANS OF FIXED BARRIERS NOT LESS THAN SIX INCHES OR MORE THAN THREE IN HEIGHT. BICYCLE PARKING SPACES SHALL NOT ENCROACH INTO PEDESTRIAN WAYS, LANDSCAPED AREAS, OR OTHER REQUIRED OPEN SPACES, AND SHALL BE LOCATED PROXIMAL TO STRUCTURES.
- 25. ALL GENERAL PROVISIONS OF SECTION 12-306-I OF THE FMC SHALL APPLY TO ALL PARKING AREAS.
- ALL FUTURE SIGNS SHALL BE ARCHITECTURALLY COMPATIBLE WITH THE PROPOSED BUILDING(S). PROVIDE A SET OF DRAWINGS, WITH DESCRIPTIVE INFORMATION, INCLUDING, MATERIALS, DESIGN AND COLORS TO ALLOW FOR A PRELIMINARY ASSESSMENT OF THE FUTURE SIGNAGE. IT IS RECOMMENDED THAT YOU PROVIDE A COPY OF THE SIGNAGE EARLY IN THE PROJECT PROCESS TO ALLOW FOR STAFF COMMENT.
- SIGNS, OTHER THAN DIRECTIONAL SIGNS, IF APPLICABLE, ARE NOT APPROVED FOR INSTALLATION AS PART OF THIS SPECIAL PERMIT. (INCLUDE THIS NOTE ON THE SITE PLAN.)
- 28. ALL PROPOSED SIGNS SHALL CONFORM TO THE CURRENT SIGN ORDINANCE. APPLICATIONS FOR A SIGN PERMIT AND REQUIREMENTS FOR SUBMITTAL ARE AVAILABLE AT THE DEVELOPMENT AND RESOURCE MANAGEMENT DEPARTMENT'S PUBLIC
- WINDOW SIGNS ARE LIMITED TO FOUR SQUARE FEET IN AREA, PROVIDING INFORMATION ABOUT HOURS OF OPERATION AND EMERGENCY, SALE OR RENTAL INFORMATION ONLY, EXTERIOR SIGNAGE SUCH AS BANNERS, FLAGS AND PENNANTS ARE PROHIBITED. HOWEVER, SPECIAL EVENT BANNER SIGNS ARE PERMITTED FOR 30 DAYS IF APPROVED BY THE DEVELOPMENT AND RESOURCE MANAGEMENT DEPARTMENT, ATTACHED TO THE BUILDING, AND NOT EXCEEDING 32 SQUARE FEET IN AREA.

- PERMANENT WINDOW SIGNS OVER SIX SQUARE FEET IN AREA CAN BE SUBMITTED FOR APPROVAL UNDER A SIGN
- NOISE LEVELS SHALL NOT EXCEED THE DECIBEL LEVELS DESCRIBED IN SECTION 10-102.B OF THE FMC AT ANYTIME, 52. SCHOOL FEES MEASURED AT THE NEAREST SUBJECT PROPERTY LINE.
- THERE SHALL BE ADEQUATE VEHICULAR ACCESS FROM A DEDICATED AND IMPROVED STREET OR ALLEY TO OFF-STREET PARKING AND LOADING FACILITIES ON THE PROPERTY REQUIRING OFF-STREET PARKING AND LOADING. VEHICULAR AND/OR PEDESTRIAN ACCESS SHALL BE PROVIDED AND SHALL REMAIN CLEAR AT ALL TIMES.
- THE ADDRESS LISTED IN THE CONDITIONS OF APPROVAL IS THE 'OFFICIAL ADDRESS' GIVEN TO THE BUILDING. IF YOU WOULD LIKE SEPARATE SUITE OR UNIT NUMBERS FOR A BUILDING, PROVIDE A FLOOR PLAN AND CONTACT THE CITY OF FRESNO DEVELOPMENT AND RESOURCE MANAGEMENT DEPARTMENT FOR 'OFFICIAL ADDRESSES'. ONLY THOSE ADDRESSES ASSIGNED BY THE CITY OF FRESNO WILL BE RECOGNIZED AS 'OFFICIAL ADDRESSES'. THE UNITED STATES POST OFFICE WILL ONLY RECOGNIZE ADDRESSES ASSIGNED BY THE CITY OF FRESNO. IF A NON-OFFICIAL ADDRESS IS GIVEN TO A BUILDING AND OR/SEPARATE SUITES, THE CITY OF FRESNO HAS THE AUTHORITY TO CHARGE A FEE AND HAVE THOSE ADDRESSES CORRECTED. IN ADDITION, THE UNITED STATES POST OFFICE WILL CEASE MAIL DELIVERY TO THOSE ADDRESSES THAT ARE NOT 'OFFICIAL ADDRESSES'
- ALL PROJECTS, INCLUDING PROJECTS THAT INVOLVE LESS THAN ONE ACRE OF PROPERTY, ARE REQUIRED TO COMPLY WITH THE CITY OF FRESNO'S URBAN STORM WATER QUALITY MANAGEMENT AND DISCHARGE CONTROL ORDINANCE, FMC CHAPTER 6, ARTICLE 7 (FMC SECTIONS 6-701 ET SEQ.)
- SCREEN ALL ROOF-MOUNTED EQUIPMENT FROM THE VIEW OF PUBLIC RIGHTS-OF-WAY. DEPICT ALL MECHANICAL EQUIPMENT ON SITE PLAN AND ELEVATIONS.
- IF ARCHAEOLOGICAL AND/OR ANIMAL FOSSIL MATERIAL IS ENCOUNTERED DURING PROJECT SURVEYING, GRADING, EXCAVATING, OR CONSTRUCTION, WORK SHALL STOP IMMEDIATELY. (INCLUDE THIS NOTE ON THE SITE PLAN.)
- IF THERE ARE SUSPECTED HUMAN REMAINS, THE FRESNO COUNTY CORONER SHALL BE IMMEDIATELY CONTACTED. IF THE REMAINS OR OTHER ARCHAEOLOGICAL MATERIAL IS POSSIBLY NATIVE AMERICAN IN ORIGIN, THE NATIVE AMERICAN HERITAGE COMMISSION (PHONE: (916) 653-4082) SHALL BE IMMEDIATELY CONTACTED, AND THE CALIFORNIA ARCHAEOLOGICAL INVENTORY/SOUTHERN SAN JOAQUIN VALLEY INFORMATION CENTER (PHONE: (805) 644-2289)
- SHALL BE CONTACTED TO OBTAIN A REFERRAL LIST OF RECOGNIZED ARCHAEOLOGISTS. AN ARCHEOLOGICAL ASSESSMENT SHALL BE CONDUCTED FOR THE PROJECT, THE SITE SHALL BE FORMALLY RECORDED, AND RECOMMENDATIONS MADE TO THE CITY AS TO ANY FURTHER SITE INVESTIGATION OR SITE AVOIDANCE/PRESERVATION. (INCLUDE THIS NOTE ON THE SITE PLAN.)
- 38. IF ANIMAL FOSSILS ARE UNCOVERED, THE MUSEUM OF PALEONTOLOGY, U.C. BERKELEY SHALL BE CONTACTED TO OBTAIN A REFERRAL LIST OF RECOGNIZED PALEONTOLOGISTS. AN ASSESSMENT SHALL BE CONDUCTED BY A PALEONTOLOGIST AND, IF THE PALEONTOLOGIST DETERMINES THE MATERIAL TO BE SIGNIFICANT, IT SHALL BE PRESERVED. (INCLUDE THIS NOTE ON
- CONNECTION TO A MUNICIPAL WATER SYSTEM IS REQUIRED UNLESS APPROVED MEASURES ARE INCLUDED IN THE PROJECT CONDITIONS OF APPROVAL FOR AN ALTERNATIVE WATER SUPPLY.
- CONNECTION TO A MUNICIPAL CITY OF FRESNO SEWER SYSTEM IS REQUIRED UNLESS APPROVED MEASURES ARE INCLUDED IN THE PROJECT CONDITIONS FOR ALTERNATIVE WASTEWATER TREATMENT FACILITIES.
- CITY OF FRESNO WATER AND SEWER CONNECTION CHARGE OBLIGATIONS APPLICABLE TO THIS PROJECT WILL BE COMPUTED DURING THE BUILDING CONSTRUCTION PLAN CHECK PROCESS AND SHALL BE PAYABLE AT TIME OF ISSUANCE OF BUILDING PERMIT UNLESS OTHER ARRANGEMENTS HAVE BEEN APPROVED TO DEFER SUCH PAYMENTS TO A LATER DATE. FOR INFORMATION RELATING TO WATER AND SEWER SERVICE REQUIREMENTS AND CONNECTION CHARGES, CONTACT FRANK
- 42. OPEN STREET CUTS ARE NOT PERMITTED; ALL UTILITY CONNECTIONS MUST BE BORED.
- CROSS-CONNECTION CONTROL. A BACKFLOW PREVENTION DEVICE MAY BE REQUIRED ON THE WATER SERVICE. CONTACT THE DEPARTMENT OF PUBLIC UTILITIES, WATER DIVISION (559) 621-5300 FOR REQUIREMENTS RELATING TO APPROVED DEVICES, LOCATIONS, TESTING AND ACCEPTANCE. THIS REQUIREMENT MUST BE SATISFIED PRIOR TO 58. UNDERGROUND ALL EXISTING OFFSITE OVERHEAD UTILITIES WITHIN THE LIMITS OF THIS SITE/MAP AS PER FMC SECTION
- HYDRANTS, AND FIRE APPARATUS ACCESS TO THE BUILDING(S) ON SITE. REVIEW FOR COMPLIANCE WITH FIRE AND LIFE SAFETY REQUIREMENTS FOR THE BUILDING OF THE DEVELOPMENT AND RESOURCE MANAGEMENT WHEN A SUBMITTAL FOR BUILDING PLAN REVIEW IS MADE AS REQUIRED PRACTICE LAND SURVEYING IN THE STATE OF CALIFORNIA BY THE CALIFORNIA BUILDING CODE BY THE ARCHITECT OR ENGINEER OF RECORD FOR THE BUILDING.
- 45. OUTDOOR STORAGE OF MATERIALS, INCLUDING ISO CONTAINERS, IS PROHIBITED. ALL MATERIALS SHALL BE STORED WITHIN A COMPLETELY ENCLOSED BUILDING, UNLESS APPROVED BY THE DEVELOPMENT AND RESOURCE MANAGEMENT DEPARTMENT. (INCLUDE THIS NOTE ON THE SITE
- IF VIDEO SURVEILLANCE CAMERAS ARE REQUIRED OR INSTALLED, PROVIDE SIGNS UNDER THE SURVEILLANCE CAMERAS WHICH NOTIFY THE PUBLIC THAT THE SUBJECT PROPERTY IS MONITORED BY VIDEO SURVEILLANCE.
- 47. NOTICE TO PROJECT APPLICANT: IN ACCORDANCE WITH THE PROVISIONS OF GOVERNMENT CODE SECTION 66020(D)(1), THE IMPOSITION OF FEES, DEDICATION, RESERVATIONS OR EXACTIONS FOR THIS PROJECT ARE SUBJECT TO PROTEST BY THE PROJECT APPLICANT AT THE TIME OF APPROVAL OR CONDITIONAL APPROVAL OF THE DEVELOPMENT OR WITHIN 90 DAYS AFTER THE DATE OF IMPOSITION OF FEES, DEDICATIONS, RESERVATION, OR EXACTIONS IMPOSED ON THE DEVELOPMENT PROJECT. THIS NOTICE DOES NOT APPLY TO THOSE FEES, DEDICATIONS, RESERVATIONS, OR EXACTIONS WHICH WERE PREVIOUSLY IMPOSED AND DULY NOTICED; OR, WHERE NO NOTICE WAS PREVIOUSLY REQUIRED UNDER THE PROVISIONS OF GOVERNMENT CODE SECTION 66020(D)(1) IN EFFECT BEFORE JANUARY
- 48. CITYWIDE DEVELOPMENT IMPACT FEES
- A) TRAFFIC SIGNAL CHARGE (FMC SECTION 12-4.1101 TO 12-4.1103) THIS PROJECT SHALL PAY ITS TRAFFIC SIGNAL MITIGATION IMPACT FEE AT THE TIME OF BUILDING PERMIT BASED ON THE TRIP GENERATION RATE(S) AS SET FORTH IN THE LATEST EDITION OF THE ITE GENERATION MANUAL. REFER TO THE ADOPTED MASTER FEE SCHEDULE FOR FEE RATE. THIS FEE SHALL BE PAID AT TIME OF BUILDING PERMIT B) FIRE FACILITIES FEE (FMC SECTION 12-4.901 TO 12-4.906) (BASED ON BUILDING SQUARE FOOTAGE, OR RESIDENTIAL C) POLICE FACILITIES FEE (FMC SECTION 12-4.801 TO 12-4.806) (BASED ON BUILDING
- SQUARE FOOTAGE, OR RESIDENTIAL UNITS) D) PARKS FACILITIES FEE (FMC SECTION 12-4.701 TO 12-4.706) (BASED ON THE NUMBER OF RESIDENTIAL UNITS)
- 49. CITYWIDE REGIONAL AND NEW GROWTH MAJOR STREET IMPACT FEES (FMC SECTION 12-4.1006)
- A) STREET IMPACT FEES SHALL BE DUE AND PAYABLE AT THE TIME OF BUILDING PERMIT ISSUANCE UNLESS OTHERWISE REQUIRED BY STATE LAW. B) STREET IMPACT FEES WILL BE A CONDITION ON ALL DEVELOPMENT ENTITLEMENTS GRANTED C) NEW CONSTRUCTION ON VACANT PARCELS SHALL BE CALCULATED ON A NET ACREAGE (ADJUSTED ACRE BASIS) OF THE ENTIRE PROPERTY SUBJECT TO THE DEVELOPMENT ENTITLEMENT BASED UPON PLANNED LAND USE. NOTWITHSTANDING, FEES SHALL BE BASED UPON ACTUAL LAND USE FOR DEVELOPMENTS IN THE C-M ZONE DISTRICT AND FOR DEVELOPMENT PROJECTS DEVELOPED INCONSISTENT WITH THE PLAN LAND USE. D) NEW CONSTRUCTION ON PROPERTY THAT IS PARTIALLY DEVELOPED, STREET IMPACT FEES WILL BE APPLIED TO THE INCREMENTAL INCREASE PROPORTIONATE TO THE RESPECTIVE FLOOR TO AREA RATIOS (25% FOR COMMERCIAL AND 40% FOR INDUSTRIAL). IN NO CASE SHALL ANYONE PAY MORE THAN THE AMOUNT OF THE TOTAL NET ACREAGE OF THE PARCEL MULTIPLIED BY THE APPLICABLE FEE RATE. E) REUSE BEING MORE INTENSIVE THAT THE ORIGINAL USE, THE DEVELOPER SHALL BE REQUIRED TO PAY THE DIFFERENCE
- OF THE STREET IMPACT FEE OBLIGATION FOR THE NEW USE.

BETWEEN THE CURRENT AMOUNT OF THE STREET IMPACT FEE OBLIGATION FOR THE OLD USE AND THE CURRENT AMOUNT

- 50. FRESNO COUNTY FACILITY IMPACT FEE
- FRESNO COUNTY ADOPTED A FACILITIES IMPACT FEE, BUT THE REQUIREMENT TO PAY THIS FEE WAS SUBSEQUENTLY SUSPENDED BY FRESNO COUNTY. IF THE FEE HAS BEEN REINSTATED AT THE TIME OF ISSUANCE OF BUILDING PERMITS FOR THIS PROJECT, OR AN ALTERNATIVE FEE SYSTEM HAS BEEN ADOPTED BY FRESNO COUNTY, PROOF OF PAYMENT OR PAYMENT OF THIS FEE WILL BE REQUIRED FOR ISSUANCE OF BUILDING PERMITS.
- 51. REGIONAL TRANSPORTATION MITIGATION FEE (RTMF)

PAY THE RTMF FEE TO THE JOINT POWERS AGENCY LOCATED AT 2035 TULARE STREET, SUITE 201, FRESNO, CA 93721; (559) 233-4148, EXT. 200; WWW.FRESNOCOG.ORG. PROVIDE PROOF OF PAYMENT OR EXEMPTION PRIOR TO ISSUANCE OF BUILDING PERMITS.

A) A FMFCD DEVELOPMENT FEE IS REQUIRED FOR REVIEW OF PROPOSED DEVELOPMENT

SCHOOL FEES MUST BE PAID, IF REQUIRED, PRIOR TO THE ISSUANCE OF BUILDING PERMITS. CONTACT CENTRAL UNIFIED SCHOOL DISTRICT. PROVIDE PROOF OF PAYMENT (OR NO FEE REQUIRED) PRIOR TO THE ISSUANCE OF BUILDING PERMITS.

- FRESNO METROPOLITAN FLOOD CONTROL DISTRICT (FMFCD) FEES
- PROJECTS, INCLUDING APPLICATIONS FOR PLAN AMENDMENTS. REZONES. SPECIAL PERMITS. SURDIVISIONS AND GRADING PLANS THIS FFF IS BASED ON PROJECT ACREAGE AND MUST BE PAID DIRECTLY TO FMFCD IN ORDER FOR THAT AGENCY TO REVIEW PROJECTS AND PROVIDE A NOTICE OF REQUIREMENTS. FOR MORE INFORMATION, CONTACT FRESNO METROPOLITAN FLOOD CONTROL DISTRICT AT (559) 456-3292. B) FMFCD DRAINAGE FEES ARE DUE, IF REQUIRED, PRIOR TO ISSUANCE OF BUILDING PERMITS AND ARE PAYABLE AT THE RATE IN PLACE AT THE TIME OF BUILDING PERMIT ISSUANCE.
- UNPAID DRAINAGE FEE OBLIGATIONS THAT WERE UNPAID FOR A PRIOR PROJECT AT THE SITE OF A NEW PROJECT MUST BE SATISFIED BY THE DEVELOPER OF THE NEW PROJECT. DRAINAGE FEES MAY BE PAID AT THE DEVELOPMENT AND RESOURCE MANAGEMENT DEPARTMENT PRIOR TO, OR AT THE TIME OF BUILDING PERMIT ISSUANCE, THEY MAY ALSO BE PAID DIRECTLY TO FMFCD, AND PROOF OF PAYMENT PROVIDED TO THE CITY, IN ORDER TO OBTAIN CONSTRUCTION PERMITS.
- SEWER CONNECTION CHARGES (FMC SECTION 6-304(A)). THE FOLLOWING SEWER CONNECTION CHARGES MAY BE REQUIRED AND WILL BE PAYABLE AT THE FEE RATE LISTED IN THE MASTER FEE SCHEDULE AT THE TIME PAYMENT IS DUE. NEW SEWER CONNECTION CHARGES ADOPTED BY THE COUNCIL PRIOR TO THE ISSUANCE OF BUILDING PERMITS MAY ALSO BE APPLIED.
- A) LATERAL SEWER CHARGE (BASED ON PROPERTY FRONTAGE TO A DEPTH OF 100') B) OVERSIZE SEWER CHARGE (BASED ON PROPERTY FRONTAGE TO A DEPTH OF 100')
- EFFECTIVE JANUARY 9, 1999, ORDINANCE NO. 98-97 ALSO AMENDED CERTAIN SEWER CONNECTION CHARGES. FRESNO MUNICIPAL CODE ARTICLE 15, SECTION 12 PROVIDES PROPERTY OWNERS THE INCENTIVES AND DELETES CERTAIN SEWER CONNECTION CHARGES PURSUANT TO THE SIMPLE TIERED EQUITY PROGRAM (STEP) AND THE EMPLOYMENT DEVELOPMENT PROGRAM (EDP). FOR ADDITIONAL INFORMATION ON THE STEP AND EDP, CONTACT THE DEPARTMENT OF PUBLIC UTILITIES, ADMINISTRATION DIVISION AT (559) 621-8600.
- 55. WATER CONNECTION CHARGES: (FMC SECTIONS 6-507 TO 6-513). THE FOLLOWING WATER CONNECTION CHARGES MAY BE REQUIRED AND WILL BE PAYABLE AT THE FEE RATE LISTED IN THE MASTER FEE SCHEDULE AT THE TIME PAYMENT IS DUE. NEW WATER CONNECTION CHARGES ADOPTED BY THE COUNCIL PRIOR TO ISSUANCE OF BUILDING PERMITS MAY ALSO BE APPLIED.
- A) FRONTAGE CHARGE (BASED ON PROPERTY FRONTAGE)
- B) TRANSMISSION GRID MAIN CHARGE (BASED ON ACREAGE)
- C) TRANSMISSION GRID MAIN BOND DEBT SERVICES CHARGE (BASED ON ACREAGE)
- D) UGM WATER SUPPLY FEE (BASED ON LIVING UNITS, LIVING UNIT EQUIVALENTS OR ACREAGE) E) WELLHEAD TREATMENT FEE (BASED ON LIVING UNITS OR LIVING UNIT EQUIVALENTS)
- F) RECHARGE FEE (BASED ON LIVING UNITS OR LIVING UNIT EQUIVALENTS)
- G) 1994 BOND DEBT SERVICE CHARGE (BASED ON LIVING UNITS OR LIVING UNIT EQUIVALENTS) H) SERVICE CHARGES (BASED ON SERVICE SIZE REQUIRED BY APPLICANT) I) METER CHARGES (BASED ON SERVICE NEED)
- DEFERMENT OF THE PAYMENT OF CITYWIDE DEVELOPMENT IMPACT FEES FOR FIRE. POLICE, PARKS, STREETS, AND TRAFFIC SIGNALS IS AVAILABLE FOR PROJECTS LOCATED WITHIN THE DOWNTOWN PRIORITY AREAS IN ACCORDANCE WITH THE ROVISIONS OF CITY OF FRESNO RESOLUTIONS NOS. 2009-265 AND 2010-19.
- 57. 2 WORKING DAYS BEFORE COMMENCING EXCAVATION OPERATIONS WITHIN THE STREET RIGHT-OF-WAY AND/OR UTILITY EASEMENTS. ALL EXISTING UNDERGROUND FACILITIES SHALL HAVE BEEN LOCATED BY UNDERGROUND SERVICES ALERT (USA).
- 15-2017, AND RES. NO. 78-522/88-229
- THIS PROJECT WAS REVIEWED BY THE FIRE DEPARTMENT ONLY FOR REQUIREMENTS RELATED TO WATER SUPPLY, FIRE 59. REPAIR ALL DAMAGED AND/OR OFF-GRADE CONCRETE STREET IMPROVEMENTS AS DETERMINED BY THE CONSTRUCTION MANAGEMENT ENGINEER PRIOR TO OCCUPANCY
- INTERIOR AND ITS INTENDED USE ARE REVIEWED BY BOTH THE FIRE DEPARTMENT AND THE BUILDING AND SAFETY SECTION 60. ANY SURVEY MONUMENTS WITHIN THE AREA OF CONSTRUCTION SHALL BE PRESERVED OR RESET BY A PERSON LICENSE TO
 - 61. DEED(S) OF EASEMENT(S) FOR THE REQUIRED DEDICATION(S) SHALL BE PREPARED BY THE OWNER/DEVELOPER'S ENGINEER AND SUBMITTED TO THE CITY WITH VERIFICATION OF OWNERSHIP PRIOR TO ISSUANCE OF BUILDING PERMITS AND/OR

LEGAL DESCRIPTION

THOSE PORTIONS OF THE SOUTH HALF OF THE NORTHEAST QUARTER OF SECTION 9, AND THE SOUTH HALF OF THE NORTHWEST QUARTER OF SECTION 10, TOWNSHIP 13 SOUTH, RANGE 19 EAST, MOUNT DIABLO BASE AND MERIDIAN, IN THE CITY OF FRESNO, COUNTY OF FRESNO, STATE OF CALIFORNIA, BEING MORE PARTICULARLY DESCRIBED AS FOLLOWS:

BEGINNING AT THE EAST QUARTER CORNER OF SAID SECTION 9; THENCE SOUTH 89° 21'13" WEST, ALONG THE SOUTH LINE OF THE NORTHEAST QUARTER OF SAID SECTION 9, A DISTANCE OF 521.80 FEET; THENCE NORTH 00° 38'47" WEST, PERPENDICULAR TO LAST DESCRIBED LINE, A DISTANCE OF 47.00 FEET; THENCE SOUTH 89° 21'13" WEST PARALLEL WITH AND 47.00 FEET NORTH OF THE SOUTH LINE OF THE NORTHEAST QUARTER OF SAID SECTION 9, A DISTANCE OF 105.00 FEET; THENCE NORTH 45° 35'02" WEST, A DISTANCE OF 16.53 FEET; THENCE NORTH 00° 31'17" WEST, A DISTANCE OF 326.79 FEET TO THE POINT OF CURVATURE OF A TANGENT CURVE CONCAVE WESTERLY AND HAVING

A RADIUS OF 278.00 FEET; THENCE NORTHERLY ALONG SAID TANGENT CURVE, THROUGH A CENTRAL ANGLE OF 10° 15' 47", AN ARC DISTANCE OF 49.80 FEET TO THE POINT OF CURVATURE OF A REVERSE CURVE CONCAVE EASTERLY AND HAVING A RADIUS OF 222.00 FEET; THENCE NORTHERLY ALONG SAID REVERSE CURVE, THROUGH A CENTRAL ANGLE OF 10° 15'47", AN ARC DISTANCE OF 39.77 FEET; THENCE NORTH 00° 31'17" WEST, A DISTANCE OF 120.22 FEET TO THE POINT OF CURVATURE OF A TANGENT CURVE CONCAVE SOUTHWESTERLY AND HAVING A RADIUS OF 178.00 FEET; THENCE NORTHWESTERLY ALONG SAID TANGENT CURVE, THROUGH A CENTRAL ANGLE OF 60° 27'27", AN ARC

DISTANCE OF 187.82 FEET; THENCE NORTH 60° 58'44" WEST, A DISTANCE OF 63.82 FEET TO THE POINT OF CURVATURE OF A TANGENT CURVE CONCAVE NORTHEASTERLY AND HAVING A RADIUS OF 372.00 FEET; THENCE NORTHWESTERLY ALONG SAID TANGENT CURVE, THROUGH A CENTRAL ANGLE OF 28° 34'26", AN ARC DISTANCE OF 185.52 FEET; THENCE NORTH 32° 24'18" WEST, A DISTANCE OF 55.04 FEET TO THE POINT OF CURVATURE OF A TANGENT CURVE CONCAVE SOUTHWESTERLY AND HAVING A RADIUS OF 178.00 FEET; THENCE NORTHWESTERLY ALONG SAID TANGENT CURVE, THROUGH A CENTRAL ANGLE OF 58° 14'29", AN ARC DISTANCE OF 180.94 FEET; THENCE SOUTH 89° 21'13" WEST, A DISTANCE OF 166.46 FEET; THENCE NORTH 45° 38'47" WEST, A DISTANCE OF 12.30 FEET; THENCE NORTH 00° 38'47" WEST, A DISTANCE OF 152.42 FEET TO THE POINT OF CURVATURE OF A TANGENT CURVE CONCAVE SOUTHEASTERLY AND HAVING A RADIUS OF 50.00 FEET; THENCE NORTHEASTERLY ALONG SAID TANGENT CURVE, THROUGH A CENTRAL ANGLE OF 38' 44'22", AN ARC DISTANCE OF 33.81 FEET TO THE POINT OF CURVATURE OF A REVERSE CURVE CONCAVE WESTERLY AND HAVING A RADIUS OF 50.00 FEET; THENCE NORTHERLY AND WESTERLY ALONG SAID REVERSE CURVE, THROUGH A CENTRAL ANGLE OF 111° 16'55", AN ARC DISTANCE OF 97.11 FEET; THENCE NORTH 00° 38'47" WEST, A DISTANCE OF 4.36 FEET TO A POINT ON THE NORTH LINE OF THE SOUTH HALF OF THE NORTHEAST QUARTER OF SAID SECTION 9: THENCE NORTH 89° 28'02" EAST. ALONG SAID NORTH LINE, A DISTANCE OF 517.05 FEET TO THE POINT OF INTERSECTION OF SAID NORTH LINE WITH THE SOUTHWESTERLY BOUNDARY OF THAT CERTAIN STRIP OF LAND GRANTED TO THE STATE OF CALIFORNIA FOR FREEWAY, BY DEED RECORDED

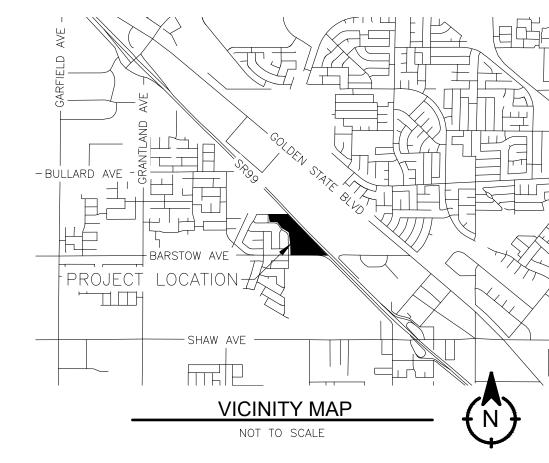
NOVEMBER 7, 1958 IN BOOK 4134, PAGE 44 OF OFFICIAL RECORDS; THENCE SOUTH 45° 13'15" EAST, ALONG SAID SOUTHWESTERLY BOUNDARY, A DISTANCE OF 1852.90 FEET TO A POINT ON THE SOUTH LINE OF THE NORTHWEST QUARTER OF SAID SECTION 10; THENCE SOUTH 89° 51'35" WEST, ALONG SAID SOUTH LINE, A DISTANCE OF 526.19 FEET TO THE POINT OF EXCEPTING THEREFROM THAT PORTION OF THE PARCEL AS DESCRIBED TO THE CITY OF FRESNO, A MUNICIPAL CORPORATION, IN

THAT CERTAIN GRANT DEED RECORDED OCTOBER 03, 2007 AS INSTRUMENT NO. 2007-0184364, OFFICIAL RECORDS OF FRESNO

COUNTY. SAID PARCEL BEING WITHIN THE NORTHEAST QUARTER OF SECTION 9 AND THE NORTHWEST QUARTER OF SECTION 10 OF TOWNSHIP 13 SOUTH, RANGE 19 EST, MOUNT DIABLO BASE AND MERIDIAN, SAID PORTION BEING MORE PARTICULARLY DESCRIBED AS FOLLOWS: BEGINNING AT THE POINT OF INTERSECTION OF A LINE PARALLEL WITH AND 30.00 FEET NORTH OF THE SOUTH LINE OF SAID NORTHWEST QUARTER OF SECTION 10. ALSO BEING THE NORTH RIGHT—OF WAY LINE OF WEST BARSTOW AVENUE AS CONVEYED. FOR A PUBLIC ROAD, RECORDED NOVEMBER 05, 1904 IN VOLUME 328 OF DEEDS AT PAGE 11, RECORDS OF FRESNO COUNTY,

WITH THE SOUTHWESTERLY RIGHT-OF-WAY OF STATE ROUTE 99, AS DESCRIBED IN THE INDIVIDUAL GRANT DEED RECORDED NOVEMBER 07, 1958 IN BOOK 4134 AT PAGES 44 THROUGH 47, RECORDS OF FRESNO COUNTY; THENCE ALONG SAID PARALLEL LINE, NORTH 89°40'38" WEST, 24.77 FEET; THENCE DEPARTING SAID PARALLEL LINE. NORTH 44°44'52" WEST. 782.71 FEET: THENCE NORTH 46°55'01" WEST. 1.067.78 FEET TO THE NORTH LINE OF THE SOUTH HALF OF THE NORTHEAST QUARTER OF SECTION 9; THENCE ALONG SAID NORTH LINE, NORTH 89°52'14" EAST, 81.02 FEET TO SAID SOUTHWESTERLY RIGHT-OF WAY LINE; THENCE ALONG SAID SOUTHWESTERLY RIGHT-OF-WAY LINE, SOUTH 44°45'19" EAST, 1,810.35 FEET TO THE POINT OF BEGINNING.

SAID PARCEL IS A PORTION OF THE REMEMBER LOT OF TRACT MAP NO. 5224, RECORDED MAY 20, 2005 IN VOLUME 72 OF PLATS AT PAGES 66 THROUGH 69, FRESNO COUNTY RECORDS.



PROJECT INFO:

PROJECT LOCATION: NORTHEAST CORNER OF BARSTOW AVE AND CONTESSA

PROJECT OWNER: INDY SANGHA

A.P.N. #: 505-070-44

GENERAL PLAN DESIGNATION: COMMERCIAL BUSINESS PARK (CBP) ZONING: BP PROJECT SITE AREA = 18.87 AC

FRESNO, CA 93728

SANGHA CARRIERS

FRESNO, CA 93722

PHASE 1 INFO:

PHASE 1 AREA TO BE DEVELOPED: 7.61 ACRES PARKING SPACES PROVIDED= 9 STALLS EV STALLS PROVIDED= 2 STALLS EV STALLS REQUIRED = 0 STALLS HANDICAP PARKING SPACES PROVIDED = 1 STALLS HANDICAP PARKING SPACES REQUIRED = 1 STALLS TRUCK/TRACTOR PARKING STALLS PROVIDED= 132 STALLS

NET ACREAGE AFTER ROW DEDICATION = 18.31 AC

PHASE 2 INFO: PHASE 2 AREA TO BE DEVELOPED: 5.0 ACRES PARKING SPACES PROVIDED = 5 STALLS TOTAL VEHICLE PARKING STALLS PROVIDED = 9 + 5 = 14 STALLS HANDICAP PARKING SPACES PROVIDED= 1 STALLS HANDICAP PARKING SPACES REQUIRED= 1 STALLS TRUCK/TRACTOR PARKING STALLS PROVIDED= 138 STALLS TOTAL STALLS PROVIDED= 138 + 132= 270 STALLS

PARKING CALCULATION (PHASE 3):

PHASE 3 AREA TO BE DEVELOPED: 5.7 ACRES PARKING SPACES PROVIDED= 39 STALLS TOTAL VEHICLE PARKING STALLS PROVIDED= 14 + 39 = 53 STALLS HANDICAP PARKING SPACES PROVIDED= 3 STALLS HANDICAP PARKING SPACES REQUIRED = 3 STALLS

TRUCK/TRACTOR PARKING STALLS PROVIDED= 122 STALLS

TOTAL STALLS PROVIDED= 138 + 132 + 122 = 392 STALLS

PHASE 4 INFO:

PHASE 4 AREA TO BE RE-DEVELOPED: 1.3 ACRES BUILDING 1 (OFFICE/TRUCK REPAIR) = 5,400 SF BUILDING 1 OFFICE SPACE = 1,800 SF SHOP REPAIR (4 BAY) = 3,600 SF

BUILDING 2 (TRUCK WASH 2 - TUNNEL) = 5,400 SFREQUIRED PARKING STALLS = 1,800 SF / 250 SF = 7.2 STALLS VEHICLE STALLS PROVIDED = 6 STALLS TOTAL VEHICLE STALLS PROVIDED = 53 + 6 = 59 STALLS EV STALLS PROVIDED= 2 STALLS TOTAL EV STALLS PROVIDED= 2 + 2 = 4EV STALLS REQUIRED= 4 STALLS TRUCK/TRACTOR PARKING STALLS REMOVED= 18 STALLS TOTAL STALLS PROVIDED= 391 - 18 = 374 STALLS

BUILDING COVERAGE = 10,800 SF / 797,583.6 SF = 1.3%PAVED AREA = 693,195.1623 SF / 797,583.6 SF = 86.9% LANSCAPED AREA = 110,180.7411 SF / 797,583.6 SF = 13.8%

APPL. NO. P21-01833	_EXHIBIT_A-1	DATE 08/02/2021
PLANNING REVIEW BY_		_DATE
TRAFFIC ENG		_DATE
APPROVED BY		DATE

CITY OF FRESNO DARM DEPT




DATE: 5/6/2021

PROJ. MNGR: KYV

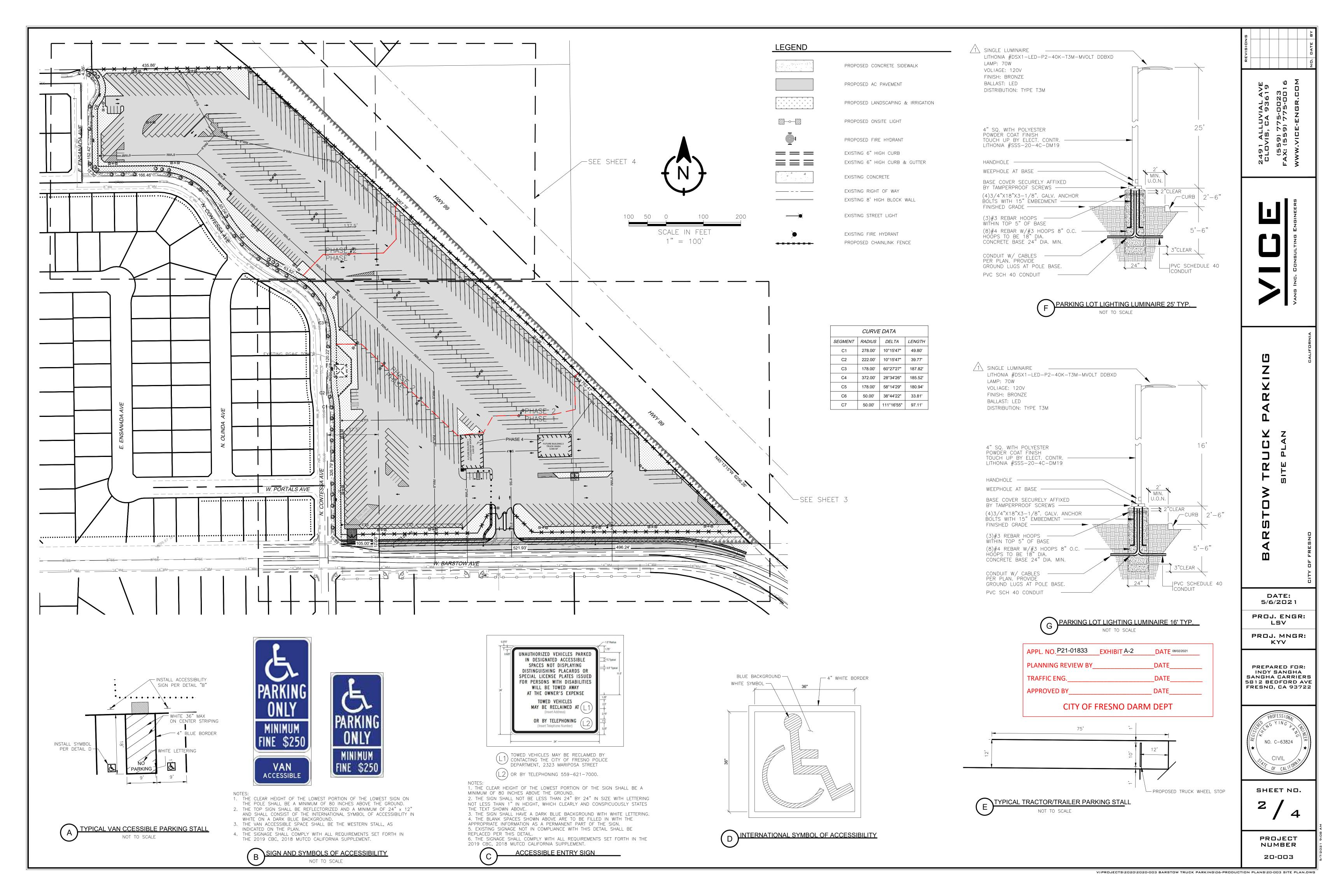
PROJ. ENGR:

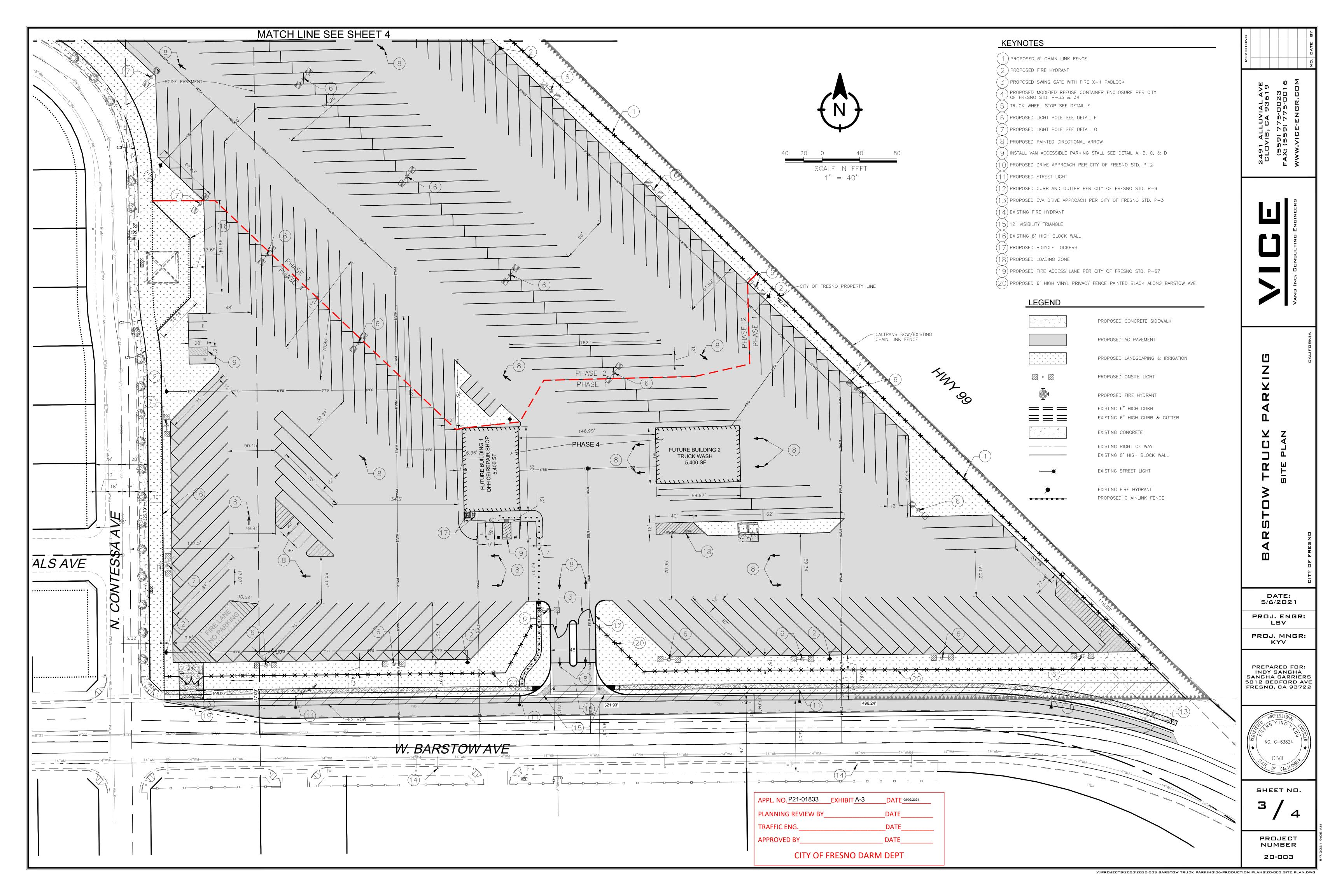
PREPARED FOR: INDY SANGHA SANGHA CARRIERS 5812 BEDFORD AVE FRESNO, CA 93722

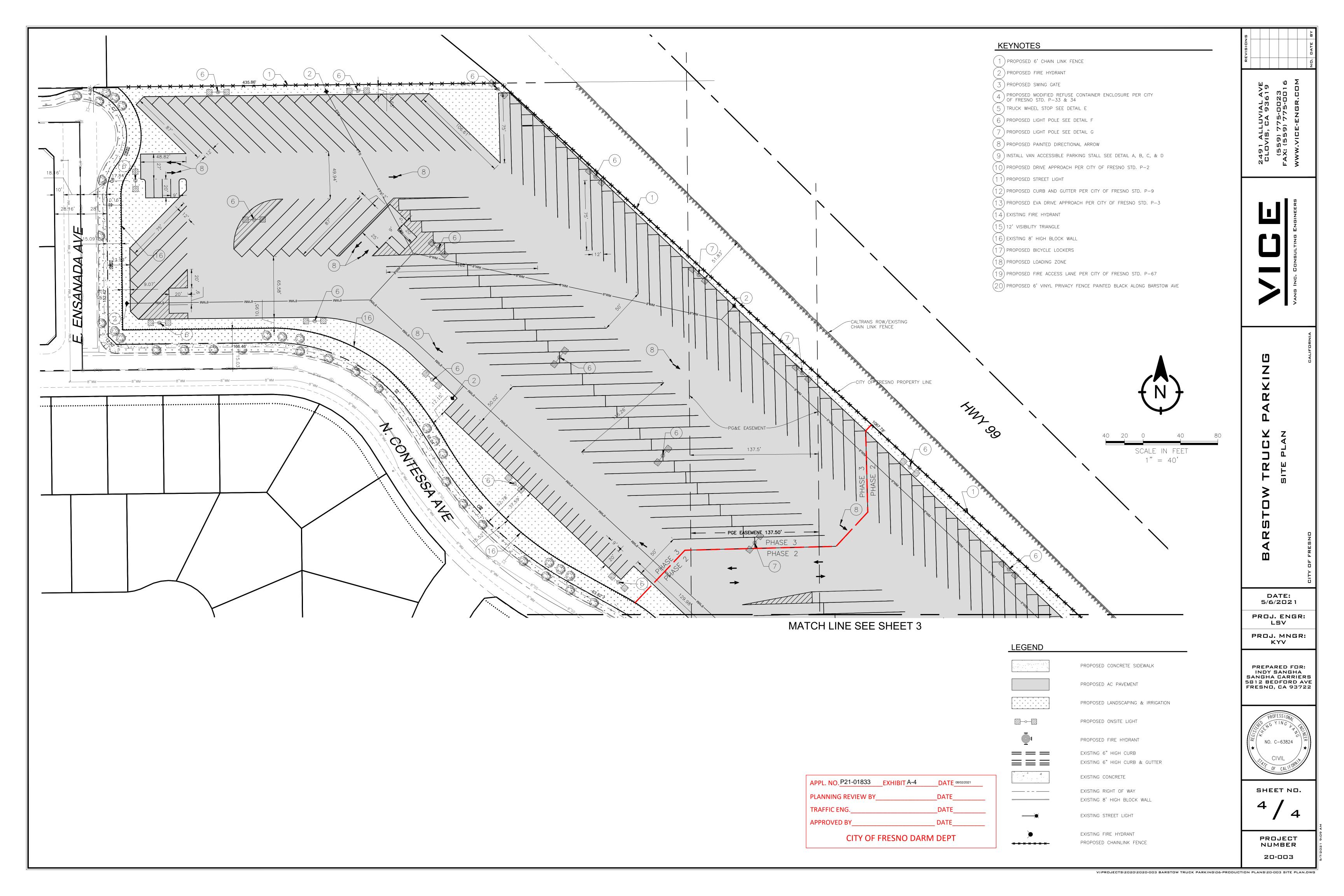


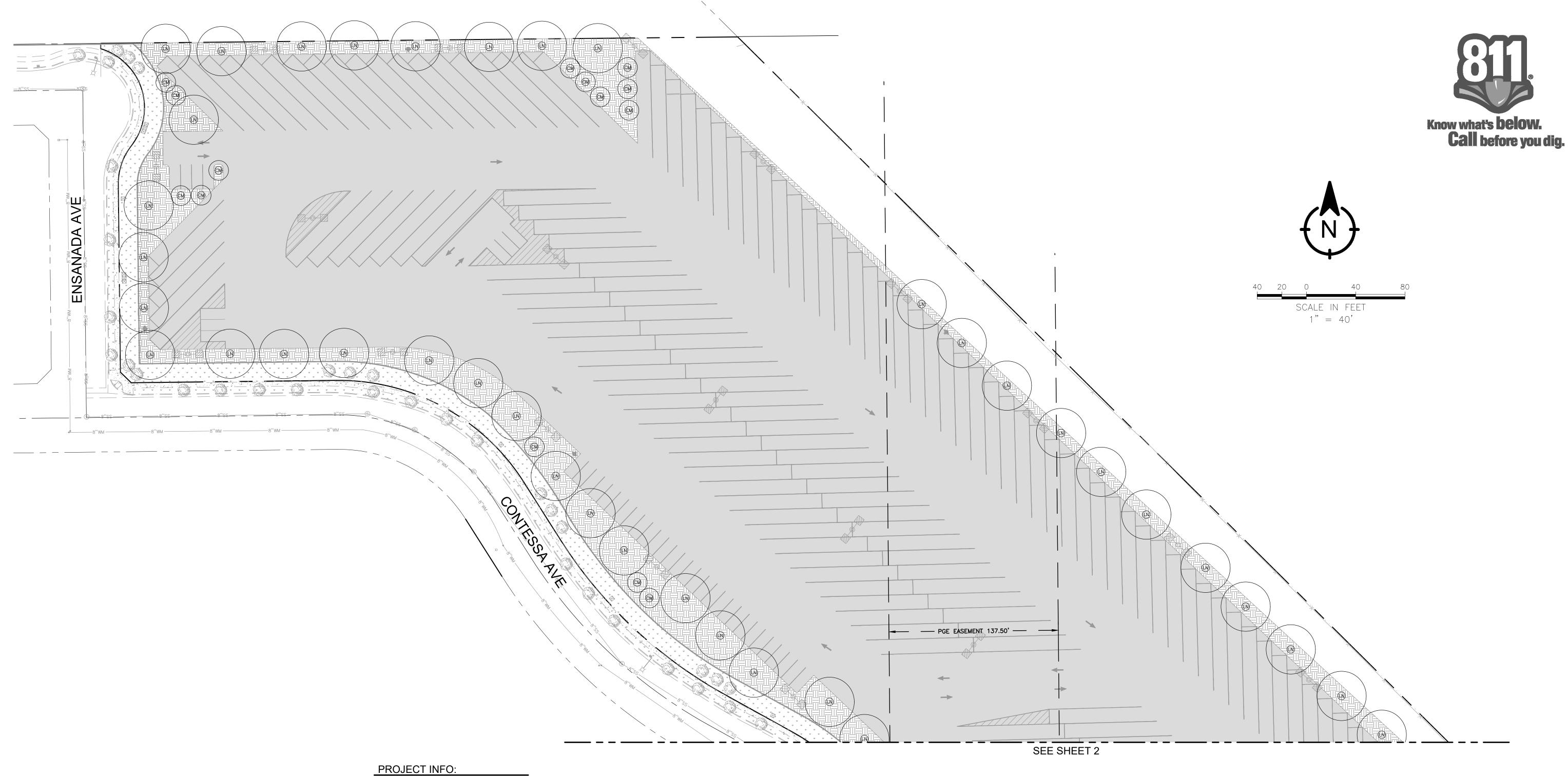
PROJECT NUMBER 20-003

V:\PROJECTS\2020\2020-003 BARSTOW TRUCK PARKING\06-PRODUCTION PLANS\20-003 SITE PLAN.DW(









PROJECT LOCATION: NORTHEAST CORNER OF BARSTOW AVE AND CONTESSA

FRESNO, CA 93728 505-070-44 PROJECT OWNER: INDY SANGHA SANGHA CARRIERS FRESNO, CA 93722

A.P.N. #: 505-070-44 GENERAL PLAN DESIGNATION: COMMERCIAL BUSINESS PARK (CBP) ZONING: BP

PROJECT SITE AREA = 18.87 AC NET ACREAGE AFTER ROW DEDICATION = 18.31 AC

SHADE REQUIREMENT

THE PARKING LOT SURFACE SHALL BE 50% SHADED WITHIN 15 YEARS

PARKING LOT AREA: 765,164 SF± 50% TO BE SHADED: 382,582 SF±

SHADE PROVIDED:

PROJECT LOCATION 7

VICINITY MAP

NOT TO SCALE

LAURUS NOBILIS / SWEET BAY 94 @ 1257 SF± 0 @ 1257 SF± PISTACIA CHINENSIS / CHINESE PISTACHE LAGERSTROEMIA / CREPE MYRTLE 21 @ 201 SF±

TOTAL SHADE PROVIDED: 122,379 SF±

PERCENT OF SHADE PROVIDED: 16% (REQUIRED 50%)

PLANT LEGEND

SYMBOL	SCIENTIFIC NAME / COMMON NAME	WUCOLS	SIZE	QTY			
TREES							
(LN)	LAURUS NOBILIS / SWEET BAY		15 GAL	96			
PC	PISTACIA CHINENSIS / CHINESE PISTACHE		15 GAL	22			
(CM)	LAGERSTROEMIA / CREPE MYRTLE		15 GAL	34			
GROUND COVER							
	3" THICK LANDSCAPE MULCH			±110,181 SF			

OBSERVATION SCHEDULES.

1. ALL PLANT MATERIAL SHALL BE APPROVED BY THE CITY'S AUTHORIZED REPRESENTATIVE PRIOR TO INSTALLATION. PRIOR TO ANY PLANTING, A SOILS ANALYSIS SHALL BE PREPARED BY A CERTIFIED SOILS TESTING LAB AND SUBMITTED TO THE CITY'S PUBLIC UTILITIES DEPARTMENT PARKS MANAGER. THE SOILS REPORT SHALL INCLUDE A CHEMICAL AND PERCENT ORGANICS ANALYSIS.

2. FINAL LOCATION OF ALL PLANT MATERIALS SHALL BE SUBJECT TO THE APPROVAL OF THE CITY'S AUTHORIZED REPRESENTATIVE. FOR RESIDENTIAL SUBDIVISIONS, THE DEVELOPER/CONTRACTOR SHALL FURNISH AND PLANT TWO 15-GALLON TREES FOR EACH FRONT YARD, SELECTED BY THE LOT OWNER FROM THE CITY'S APPROVED STREET TREE LIST. WHERE PARK STRIPS EXIST, ONE OF THE TREES SHALL BE LOCATED IN THE STRIP; TREES ARE TO BE 3. STREET TREES SHALL BE LOCATED A MINIMUM OF 10 FEET FROM DRIVE APPROACHES, WATER AND SEWER SERVICES, STREET FURNITURE SUCH AS FIRE

HYDRANTS AND UTILITY BOXES, AND 20 FEET FROM STREET LIGHTS. STREET TREES SHALL BE SPACED ALONG STREETS AS UNIFORMLY AS POSSIBLE. 4. NO PLANTING SHALL BE DONE UNTIL INSTALLATION OF THE IRRIGATION SYSTEM IS COMPLETED, FINAL GRADES HAVE BEEN ESTABLISHED, PLANTING AREAS HAVE BEEN PROPERLY GRADED AND SOIL PREPARED, AND THE WORK APPROVED BY THE CITY OF CLOVIS. 5. THE CONTRACTOR SHALL NOTIFY THE CITY'S AUTHORIZED REPRESENTATIVE ONE WEEK PRIOR TO COMMENCEMENT OF WORK TO COORDINATE PROJECT

6. THE CONTRACTOR SHALL TAKE NOTE OF EXISTING UNDERGROUND UTILITIES IN CONFLICT AND SHALL TAKE ALL PRECAUTIONS NECESSARY DURING TREE PLANTING OPERATIONS SO AS NOT TO DAMAGE SAID UTILITIES. COORDINATE UNDERGROUND UTILITY INSPECTION PRIOR TO TREE PLANTING. 7. THE CONTRACTOR SHALL BE RESPONSIBLE FOR ANY COORDINATION WITH SUB-CONTRACTORS AS REQUIRED TO ACCOMPLISH PLANTING OPERATIONS. 8. THE CONTRACTOR SHALL NOT WILLFULLY PROCEED WITH CONSTRUCTION AS DESIGNED WHEN IT IS OBVIOUS THAT UNKNOWN OBSTRUCTIONS AND/OR GRADE DIFFERENCES EXIST THAT MAY NOT HAVE BEEN KNOWN DURING DESIGN. SUCH CONDITION SHALL BE IMMEDIATELY BROUGHT TO THE ATTENTION OF THE CITY.

THE CONTRACTOR SHALL ASSUME FULL RESPONSIBILITY FOR ALL NECESSARY REVISIONS DUE TO FAILURE TO GIVE SUCH NOTIFICATION. 9. IF CONFLICTS ARISE BETWEEN SIZE OF AREAS AND PLANS, THE CONTRACTOR SHALL CONTACT THE CITY FOR RESOLUTION. FAILURE TO MAKE SUCH CONFLICTS KNOWN TO THE CITY WILL RESULT IN CONTRACTOR'S LIABILITY TO RELOCATE ANY MATERIALS AS DIRECTED. 10. THE CONTRACTOR SHALL CONFORM TO THE CITY STANDARD SPECIFICATIONS FOR PLANTING REQUIREMENTS, MATERIALS AND EXECUTION, STAKING METHOD,

PLANT PIT DIMENSION AND BACKFILL REQUIREMENTS. 11. ALL GROUND COVER SHALL EXTEND BENEATH TALLER PLANT MATERIAL.

12. PROVIDE ROOT BARRIERS FOR ALL PROPOSED TREES INDICATED ON THE PLANS. 13. ALL TREES SHALL BE PLANTED THREE (3) FEET AWAY FROM THE CENTER OF SWALES

14. ALL TREES IN TURF AREAS SHALL RÈCÉIVE ARBOR GUARDS UPON INSTALLATION. REFER TO THE STANDARD SPECIFICATIONS, STANDARD PLANS, AND THE PROJECT PLANS.


15. QUANTITIES ARE LANDSCAPE ESTIMATES ONLY. THE CONTRACTOR SHALL BE RESPONSIBLE FOR THE INSTALLATION OF ALL MATERIAL APPEARING ON PLAN. 16. SOIL AMENDMENT. UNLESS OTHERWISE NOTED ON THE PLANS OR SPECIFICATIONS, THE FOLLOWING SOIL AMENDMENT STANDARDS SHALL APPLY: OPTION 1 -A) ROTOTILL SOIL AMENDMENT MIX INTO THE SOIL TO A DEPTH OF 8 TO 12 INCHES. APPLY TO ALL SOIL TYPES. B) SOIL AMENDMENT COMPONENTS/APPLICATION RATE: BLACK HUMUS - 20 CUBIC YARDS PER ACRE; POWDERED AGRICULTURAL GRADE GYPSUM (15% CALCIUM MIN.) - 2000 POUND PER ACRE. NUTRISMART 0-5-0 (150 SGN) - 400 POUNDS PER ACRE (AVAILABLE AT WILBUR/ELLIS CO); M-ROOTS (ROOTS, INC.) - 435 POUNDS PER ACRE. C) PRE-MIX ALL SOIL AMENDMENTS PRIOR TO APPLICATION AND TILLING. D) NOTIFY CITY INSPECTOR FOR OBSERVATION OF APPLICATION AND INCORPORATION OF SOIL AMENDMENT; OPTION 2 - A) COLLECT REPRESENTATIVE SOIL SAMPLES (APPROVED BY CITY INSPECTOR). B) PERFORM ANALYSIS ON SAMPLES BY CERTIFIED SOIL TESTING LAB: CHEMICAL ANALYSIS AND PERCENT ORGANICS ANALYSIS. C) BASED ON SOILS LAB RESULTS, SUBMIT SOIL AMENDMENT RECOMMENDATION FROM CERTIFIED CROP ADVISOR TO THE PUBLIC UTILITIES DEPARTMENT PARKS MAINTENANCE MANAGER FOR APPROVAL PRIOR TO APPLICATION. D) NOTIFY CITY INSPECTOR FOR OBSERVATION OF APPLICATION AND INCORPORATION OF SOIL AMENDMENT

DATE: 3/25/2021

PROJ. ENGR: LSV

PROJ. MNGR: KYV

PREPARED FOR: INDY SANGHA SANGHA CARRIERS 5812 BEDFORD AVE FRESNO, CA 93722



SHEET NO.

PROJECT NUMBER 20-003

V:\PROJECT5\2020\2020-003 BARSTOW TRUCK PARKING\06-PRODUCTION PLANS\20-003 CONCEPTUAL LANDSCAPE PLAN.DWG




PLANT LEGEND

SCIENTIFIC NAME / COMMON NAME	WUCOLS	SIZE	QTY
LAURUS NOBILIS / SWEET BAY		15 GAL	96
PISTACIA CHINENSIS / CHINESE PISTACHE		15 GAL	22
LAGERSTROEMIA / CREPE MYRTLE		15 GAL	34
OVER			
3" THICK LANDSCAPE MULCH			±110,181 S
	LAURUS NOBILIS / SWEET BAY PISTACIA CHINENSIS / CHINESE PISTACHE LAGERSTROEMIA / CREPE MYRTLE OVER	LAURUS NOBILIS / SWEET BAY PISTACIA CHINENSIS / CHINESE PISTACHE LAGERSTROEMIA / CREPE MYRTLE OVER	LAURUS NOBILIS / SWEET BAY 15 GAL PISTACIA CHINENSIS / CHINESE PISTACHE 15 GAL LAGERSTROEMIA / CREPE MYRTLE 15 GAL OVER

DATE: 3/25/2021

PROJ. ENGR: LSV PROJ. MNGR: KYV

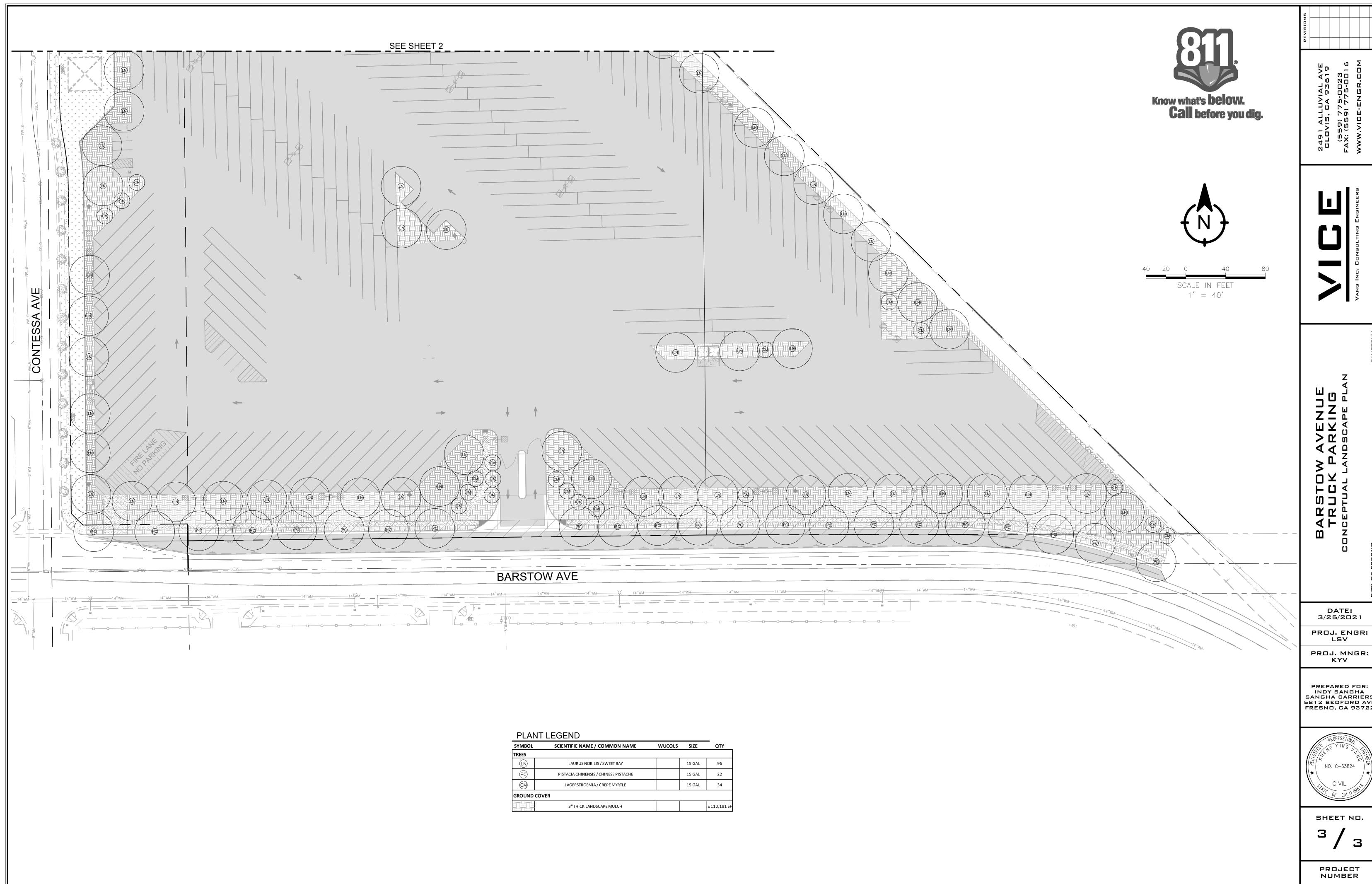
PREPARED FOR: INDY SANGHA SANGHA CARRIERS 5812 BEDFORD AVE FRESNO, CA 93722



SHEET NO.

PROJECT NUMBER 20-003

V:\PROJECTS\Z020\Z020-003 BARSTOW TRUCK PARKING\06-PRODUCTION PLANS\Z0-003 CONCEPTUAL LANDSCAPE PLAN.DWG



W AVENUE


C PARKING

LANDSCAPE PLA

> DATE: 3/25/2021

PROJ. MNGR: KYV

PREPARED FOR: INDY SANGHA SANGHA CARRIERS 5812 BEDFORD AVE FRESNO, CA 93722



SHEET NO.

PROJECT NUMBER 20-003

V:\PROJECTS\Z020\2020-003 BARSTOW TRUCK PARKING\06-PRODUCTION PLANS\Z0-003 CONCEPTUAL LANDSCAPE PLAN.DWG